


DAHLONEGA CONSOLIDATED GOLD MINE 1 of 10 Dahlonega, Lumpkin County, Georgia Photographer: David J. Kaminsky Date: October, 1976 Negative filed: Georgia Department of Natural Resources Description: Assay building, southwest facade; photographer facing northeast.



Photographer: David J. Kaminsky Date: October, 1976 FEB 2 7 1980 Negative filed: Georgia Department of Natural Resources Description: Assay building, northwest facade; photographer facing southeast.

DAHLONEGA CONSOLIDATED GOLD MINE 2 of 10


Dahlonega, Lumpkin County, Georgia



DAHLONEGA CONSOLIDATED GOLD MINE 3 of 10 Dahlonega, Lumpkin County, Georgia Photographer: David J. Kaminsky Date: October, 1976 Negative filed: Georgia Department of

Natural Resources Description: Flue chamber, smokestack in

background; photographer facing northwest. FFB 2 7 1980



```
DAHLONEGA CONSOLIDATED GOLD MINE 4 of 10
Dahlonega, Lumpkin County, Georgia
Photographer: David J. Kaminsky
Date: October, 1976
Negative filed: Georgia Department of
  Natural Resources
Description: Detail of flue chamber:
  photographer facing northeast.
                            FEB 27 1980
```



DAHLONEGA CONSOLIDATED GOLD MINE 5 of 10 Dahlonega, Lumpkin County, Georgia Photographer: David J. Kaminsky
Date: October 1976 FEB 27 1980 Date: October, 1976 Negative filed: Georgia Department of Natural Resources

Natural Resources

Description: Smokestack: flue chamber is underground in foreground; photographer facing northwest.

AN 4 1980



DAHLONEGA CONSOLIDATED GOLD MINE 6 of 10 Dahlonega, Lumpkin County, Georgia Photographer: David J. Kaminsky Date: October, 1976 FB 27 1980 Negatives filed: Georgia Department of Natural Resources Description: Stamp mill foundation walls; photographer facing northwest.


JAN 4 1980




DAHLONEGA CONSOLIDATED GOLD MINE 7 of 10 Dahlonega, Lumpkin County, Georgia Photographer: James R. Lockhart Date: May, 1979 Negatives filed: Georgia Department of Natural Resources Description: Tunneled entrance to northeast end of mine; photographer facing southwest. FEB 27 1980 JAN 4 1980



DAHLONEGA CONSOLIDATED GOLD MINE & of 10 Dahlonega, Lumpkin County, Georgia Photographer: James R. Lockhart
Poto: May 1979 FEB 2 7 1980 Negatives filed: Georgia Department of Natural Resources Description: Tunneled entrance to northeast end of mine; photographer facing northwest.



DAHLONEGA CONSOLIDATED GOLD MINE 9 of 10 Dahlonega · Lumpkin County, Georgia Original photograph, early 20th century; reproduced December, 1979 FEB 2 7 1980 Negative filed: Georgia Department of Natural Resources Description: Early-20th-century view of Dahlonega Consolidated Gold Mine: chlorination plant (center); and assay building (under construction, extreme left); Yahoola Creek in mid-ground. Photographer facing west.



DAHLONEGA CONSOLIDATED GOLD MINE 10 of 10 Dahlonega, Lumpkin County, Georgia Original photograph, early 20th century; reproduced December, 1979 Negative filed: Georgia Department of Natural Resources

Description: Early-20th-century view of Dahlonega Consolidated Gold Mine: Stamp mill (center); smokestack (under construction, background), chlorination plant (right). Photographer facing northeast.