

Form No.	10-301a
(7 /70)	

UNITED STATES DEPARTMENT OF THE INTERIOR NATIONAL PARK SERVICE

NAIL	
Massachuset	tts

TIONAL	DECISTED	OF	HISTORIC	PI	ACES

Nantucket

COUNTY

PROPERTY PHOTOGRAPH FORM

FOR NPS USE ONLY

ENTRY NUMBER

DATE

1. NAME	ic District	
	Historic District	
AND/OR HISTORIC: Nantucket	HISCOITE DISCITE	-
2. LOCATION		
STREET AND NUMBER:		
CITY OR TOWN:		
Nantucket		
Nancackee	CODE COUNTY:	CODE
STATE.		
STATE:	2002	019
Massachusetts	25 Nantucket	019
Massachusetts 3. PHOTO REFERENCE	25 Nantucket	019
Massachusetts RHOTO REFERENCE PHOTO CREDIT: Patricia He	25 Nantucket Fintzelman	[019
Massachusetts PHOTO REFERENCE	25 Nantucket Fintzelman	[019
Massachusetts PHOTO REFERENCE PHOTO CREDIT: Patricia He	25 Nantucket Fintzelman	[019

DESCRIBE VIEW, DIRECTION, ETC.

View from Straight Wharf, looking toward Old South Wharf, Nantucket, Mass.



S

UNITED STATES DEPARTMENT OF THE INTERIOR NATIONAL PARK SERVICE


PROPERTY PHOTOGRAPH FORM

Massachusetts
COUNTY
Nantucket
FOR NPS USE ONLY
ENTRY NUMBER DATE

(Type all entries - attach to or enclose with photograph)

	COMMON: Nantucket Historic Distric	t		
	AND/ORHISTORIC: Nantucket Historic D	istrict		
2. 1	LOCATION			
	STREET AND NUMBER:			
	CITY OR TOWN:			
	Nantucket			
	STATE:	CODE	COUNTY:	COD
	Massachusetts	25	Nantucket	019
3. F	PHOTO REFERENCE			
	рното скеріт: Patricia Heintzelman		1	
	DATE OF PHOTO: October 1974			
	NEGATIVE FILED AT:			
	Historic Sites Survey, N	PS		
	IDENTIFICATION			

Orange Street looking toward Main Street, Nantucket, Mass.



SZO

U

2

Z

SEE

UNITED STATES DEPARTMENT OF THE INTERIOR NATIONAL PARK SERVICE

SIAIL		
Massachuse	tt	

60	_	_	_	_	_	_	_
	_	_	_	_			

Nantucket

FOR	NPS	USE	ONLY

ENTRY NUMBER DATE

PROPERTY PHOTOGRAPH FORM

(Type all entries - attach to or enclose with photograph)

COMMON: Nantucket Historic Distric	t		
AND/OR HISTORIC: Nantucket Historic Di	strict		
LOCATION	362200		
STREET AND NUMBER:			
CITY OR TOWN:			
Nantucket			
STATE:	CODE	COUNTY:	COD
Massachusetts	25	Nantucket	019
			UCCONONANAVUO O O O O O O O O O O O O O O O O O O
HOTO REFERENCE			
PHOTO REFERENCE PHOTO CREDIT: Patricia Heintzelman			
PHOTO REFERENCE PHOTO CREDIT: Patricia Heintzelman		<u> </u>	
PHOTO REFERENCE PHOTO CREDIT: Patricia Heintzelman DATE OF PHOTO: October 1974			

DESCRIBE VIEW, DIRECTION, ETC.

Thomas Macy Warehouse, 1847, on left and the corner of the Benjamin Gardner Store, 1849, on right.



UNITED STATES DEPARTMENT OF THE INTERIOR NATIONAL PARK SERVICE

NATIONAL REGISTER OF HISTORIC PLACES PROPERTY PHOTOGRAPH FORM

(Type all entries - attach to or enclose with photograph)

1. NAME		
COMMON	AND/OR HISTORIC	NUMERIC CODE (Assigned by NPS)
Nantucket Historic District	Nantucket Historic District	Massachusetts (25) Nantucket (019)
2. LOCATION	.	
STATE	COUNTY	TOWN
Massachusetts	Nantucket	Nantucket
3. PHOTO REFERENCE		
PHOTO CREDIT	DATE .	NEGATIVE FILED AT
Patricia Heintzelman	October 1974	Historic Sites Survey, NPS
4. IDENTIFICATION		

Road to Madaket

DESCRIBE VIEW, DIRECTION, ETC.



UNITED STATES DEPARTMENT OF THE INTERIOR NATIONAL PARK SERVICE

PROPERTY PHOTOGRAPH FORM

STATE	
Massachusetts	
COUNTY	
Nantucket	
FOR NPS USE ONLY	

DATE

ENTRY NUMBER

(Type all entries - attach to or enclose with photograph)

CC	оммом: Nantucket Historic District			
1A	ND/OR HISTORIC: Nantucket Historic Di	strict		
2. LO	CATION			
S T	TREET AND NUMBER:			
CI	TY OR TOWN:			
				·
1	Nantucket			
<u> </u>	Nantucket	CODE	COUNTY:	СО
<u> </u>		25	county: Nantucket	
ST	TATE:			019
3. PH	Massachusetts			
3. PH	Massachusetts OTO REFERENCE			
3. PH	Massachusetts OTO REFERENCE HOTO CREDIT: Patricia Heintzelman			

Salem Street looking east to wharf, Nantucket, Mass.



UNITED STATES DEPARTMENT OF THE INTERIOR NATIONAL PARK SERVICE

NATIONAL REGISTER OF HISTORIC PLACES PROPERTY PHOTOGRAPH FORM

(Type all entries - attach to or enclose with photograph)

STATE	
Massachusetts	
COUNTY	
Nantucket	
FOR NPS USE ONL	Υ .
ENTRY NUMBER	DATE

AND/OR HISTORIC: Nantucket Hist	LOTIC DISTRICT	
2. LOCATION		
STREET AND NUMBER:		
CITY OR TOWN:		
Nantucket Nantucket		
STATE:	CODE COUNTY:	COD
Massachusetts	25 Nantucket	019
3. PHOTO REFERENCE		
рното скеріт: Patricia Heintze	elman	
DATE OF PHOTO: October 1974		
NEGATIVE FILED AT:		
Historic Sites Surv	vey, NPS	
4. IDENTIFICATION		
DESCRIBE VIEW, DIRECTION, ETC.		
	er Street, Nantucket, Mass.	



S

UNITED STATES DEPARTMENT OF THE INTERIOR NATIONAL PARK SERVICE

NATIONAL REGISTER OF HISTORIC PLACES PROPERTY PHOTOGRAPH FORM

(Type all entries - attach to or enclose with photograph)

STATE	
Massachusetts	
COUNTY	
Nantucket	
FOR NPS USE ON	LY
ENTRY NUMBER	DATE

	COMMON: Nantucket Historic Dis			
******	AND/OR HISTORIC: Nantucket Histor	ic District		
2.	LOCATION			
	STREET AND NUMBER:			
		-		
	CITY OR TOWN:			
	Nantucket			
	STATE:	CODE	COUNTY:	co
	Massachusetts	25	Nantucket	01
3.	PHOTO REFERENCE			
	PHOTO CREDIT: Patricia Heintzel	man		
	DATE OF PHOTO: October 1974			
	NEGATIVE FILED AT: Historic Sites Surve	y, NPS		

View of harbor from around Brant Point on the ferry, Nantucket, Mass.



UNITED STATES DEPARTMENT OF THE INTERIOR NATIONAL PARK SERVICE

NATIONAL REGISTER OF HISTORIC PLACES PROPERTY PHOTOGRAPH FORM

(Type all entries - attach to or en close with photograph)

COMMON	AND/OR HISTORIC	NUMERIC CODE (Assigned by NPS)
Nantucket Historic District	Nantucket Historic District	Massachusetts (25)
		Nantucket (019)
2. LOCATION		
STATE	COUNTY	TOWN
Massachusetts	Nontrealest	Nantucket
STREET AND NUMBER	Nantucket	Nantucket
	Nantucket	Nantucket
STREET AND NUMBER	DATE	NEGATIVE FILED AT

DESCRIBE VIEW, DIRECTION, ETC.

Beach on south side of the island.



UNITED STATES DEPARTMENT OF THE INTERIOR NATIONAL PARK SERVICE

STATE
Massachusetts
COUNTY
Nantucket
FOR NPS USE ONLY
ENTEN

PROPERTY PHOTOGRAPH FORM

(Type all entries - attach to or enclose with photograph)

оммом: Nantucket Historic I	District		
ND/OR HISTORIC: Nantucket Histo	ric District		
CATION			
TREET AND NUMBER:			
ITY OR TOWN:			
Nantucket			
TATE:	CODE	COUNTY:	CODE
Massachusetts	25	Nantucket	019
IOTO REFERENCE		9 9	
ното сперіт: Patricia Heintze	1man	\ \ \ \ \ \ \ \ \ \ \ \ \ \ \ \ \ \ \	
ATE OF PHOTO: October 1974			
EGATIVE FILED AT:			
Historic Sites Survey			

Main Street, north side looking southwest, Nantucket, Mass.



UNITED STATES DEPARTMENT OF THE INTERIOR NATIONAL PARK SERVICE

NATIONAL REGISTER OF HISTORIC PLACES PROPERTY PHOTOGRAPH FORM

(Type all entries - attach to or enclose with photograph)

1. NAME		
СОММОН	AND/OR HISTORIC	Massachusetts (25)
Nantucket Historic District	Nantucket Historic District	Nantucket (019)
2. LOCATION		
Massachusetts	Nantucket	Nantucket
3. PHOTO REFERENCE		
PHOTO CREDIT	DATE	NEGATIVE FILED AT
Patricia Heintzelman	October 1974	Historic Sites Survey, NPS
4. IDENTIFICATION		
DESCRIBE VIEW, DIRECTION, ETC.		

View down Broadway, Siasconset, Nantucket, Mass.



FORM 10-301 A (6/72)

DESCRIBE VIEW, DIRECTION, ETC.

UNITED STATES DEPARTMENT OF THE INTERIOR NATIONAL PARK SERVICE

NATIONAL REGISTER OF HISTORIC PLACES PROPERTY PHOTOGRAPH FORM

(Type all entries - attach to or en close with photograph)

COMMON		
	AND/OR HISTORIC	NUMERIC CODE (Assigned by NPS)
37		Massachusetts (25)
Nantucket Historic District	Nantucket Historic District	Nantucket (019)
2. LOCATION		
STATE	COUNTY	TOWN
Massachusetts	Nantucket	Nantucket
STREET AND NUMBER		
3. PHOTO REFERENCE		
PHOTO CREDIT	DATE	
	DATE	NEGATIVE FILED AT
	October 1974	TTJ in and Company
Patricia Heintzelman	octobel 1974	H istori c Sites Survey, NPS

Dionis Beach off Capaum Pond



S

UNITED STATES DEPARTMENT OF THE INTERIOR NATIONAL PARK SERVICE

NATIONAL REGISTER OF HISTORIC PLACES PROPERTY PHOTOGRAPH FORM

(Type all entries - attach to or enclose with photograph)

STATE	
Massachusetts	
COUNTY	
Nantucket	
FOR NPS USE ONI	_Y
ENTRY NUMBER	DATE
, , , ,	

d - Dd - b - d - d		
ic District		
CODE	COUNTY:	CODE
25	Nantucket	019
n	N. Committee of the com	
PS		
PS		
1	25 n	25 Nantucket

Looking down Center Street from Main Street, Nantucket, Mass.



UNITED STATES DEPARTMENT OF THE INTERIOR NATIONAL PARK SERVICE

PROPERTY PHOTOGRAPH FORM

STATE	
Massachusetts	
COUNTY	
1	
Nantucket	
FOR NPS USE ON	LY
ENTRY NUMBER	DATE
1	

(Type all entries - attach to or enclose with photograph) 1. NAME COMMON: Nantucket Historic District AND/OR HISTORIC: Nantucket Historic District 2. LOCATION STREET AND NUMBER: CITY OR TOWN: Nantucket STATE: CODE COUNTY:	
COMMON: Nantucket Historic District AND/OR HISTORIC: Nantucket Historic District 2. LOCATION STREET AND NUMBER: CITY OR TOWN: Nantucket	
AND/OR HISTORIC: Nantucket Historic District LOCATION STREET AND NUMBER: CITY OR TOWN: Nantucket	
CITY OR TOWN: Nantucket	
STREET AND NUMBER: CITY OR TOWN: Nantucket	
CITY OR TOWN: Nantucket	
Nantucket	
Nantucket	
STATE: CODE COUNTY:	
	COL
Massachusetts 25 Nantucket	019
3. PHOTO REFERENCE	
рното скерит: Patricia Heintzelman	
DATE OF PHOTO: October 1974	
NEGATIVE FILED AT:	
Historic Sites Survey, NPS	
DESCRIBE VIEW, DIRECTION, ETC.	
4 IDENTIFICATION DESCRIBE VIEW, DIRECTION, ETC.	

Looking north on Center Street, Nantucket, Mass.



S S

2

Z

SEE

UNITED STATES DEPARTMENT OF THE INTERIOR NATIONAL PARK SERVICE

NATIONAL REGISTER OF HISTORIC PLACES PROPERTY PHOTOGRAPH FORM

(Type all entries - attach to or enclose with photograph)

STATE	
Massachusetts	
COUNTY	
Nantucket	
FOR NPS USE ON	LY
ENTRY NUMBER	DATE

STREET AND NUMBER:		
CITY OR TOWN:		
Nantucket		
STATE:	CODE COUNTY:	C
Massachusetts HOTO REFERENCE	25 Nantucket	0:
DATE OF PHOTO: 1901	Nantucket, Picturesque and Histori	
DENTIFICATION	tes Survey, NPS	
DESCRIBE VIEW, DIRECTION, ETC.		



Form No.	10-301a
/7 /72\	

UNITED STATES DEPARTMENT OF THE INTERIOR NATIONAL PARK SERVICE

NATIONAL REGISTER OF HISTORIC PLACES

PROPERTY PHOTOGRAPH FORM

STATE	
Massachusetts	
OUNTY	
Nantucket	
FOR NPS USE ON	LY
ENTRY NUMBER	DATE

	I KOI EKII I HOIOOKAI		L		
	(Type all entries - attach to or enclose	with pho	tograph)	ENTRY NUMBER	DATE
1, 1	NAME .				
	COMMON: Nantucket Historic District				
	AND/OR HISTORIC: Nantucket Historic Dis	strict			
2.	LOCATION				
<u> </u>	STREET AND NUMBER:				
	·				
	CITY OR TOWN:				
	Nantucket				
	STATE:	CODE	COUNTY:		COD
	Massachusetts	25	Nantucket		019
3. 1	PHOTO REFERENCE				
20000000	рното credit: Henry S. Wyer, Nantucket	t. Pic	turesque and	Historic, 1903	L
	DATE OF PHOTO: mndated	,	`		
	NEGATIVE FILED AT:				
	Historic Sites Survey, M	PS			
4	IDENTIFICATION			- 74	
	DESCRIBE VIEW, DIRECTION, ETC.				
	Old Main Street looking nor	theast			
	OTO MATIL Spreed Tooking Hor	OLLO GD O			



S

UNITED STATES DEPARTMENT OF THE INTERIOR NATIONAL PARK SERVICE

PROPERTY PHOTOGRAPH FORM

(Type all entries - attach to or enclose with photograph)

STATE	
Massachusetts	
COUNTY	
Nantucket	
FOR NPS USE ON	LY
ENTRY NUMBER	DATE
	

*************	AND/ORHISTORIC: Nantucket Historic	c District	
************	LOCATION		
ľ	STREET AND NUMBER:		
	CITY OR TOWN:		
	Nantucket		
	STATE:	CODE COUNTY:	
	Massachusetts	25 Nantucket	
3. P	HOTO REFERENCE		
	_{Рното скеріт: Samuel Chamberlain, Na}	ntucket. A Camera Impression	
	DATE OF PHOTO: undated		
	NEGATIVE FILED AT:		
4. 1	Historic Sites Surv	ey, NPS	
— T	DESCRIBE VIEW, DIRECTION, ETC.		



UNITED STATES DEPARTMENT OF THE INTERIOR. NATIONAL PARK SERVICE

NATIONAL REGISTER OF HISTORIC PLACES PROPERTY PHOTOGRAPH FORM

(Type all entries - attach to or enclose with photograph)

1. NAME		
Nantucket Historic Distri	et Nantucket Historic District	Mumeric code (Assigned by NPS) Massachusetts (25) Nantucket (019)
2. LOCATION		
Massachusetts	Nantucket	Nantucket
STREET AND NUMBER		
3. PHOTO REFERENCE		
Patricia Heintzelman	October 1974	NEGATIVE FILED AT Historic Sites Survey, NPS
4. IDENTIFICATION		
DESCRIBE VIEW, DIRECTION, ETC.		

View of Brant Point from Jetties Beach



UNITED STATES DEPARTMENT OF THE INTERIOR NATIONAL PARK SERVICE

NATIONAL REGISTER OF HISTORIC PLACES PROPERTY PHOTOGRAPH FORM

(Type all entries - attach to or enclose with photograph)

1. NAME		
Nantucket Historic District	AND/OR HISTORIC Nantucket Historic District	Numeric code (Aseigned by NPS) Massachusetts (25) Nantucket (019)
2. LOCATION		
Massachusetts	Nantucket	TOWN Nantucket
STREET AND NUMBER		
3. PHOTO REFERENCE	DATE	NEGATIVE FILED AT
3. PHOTO REFERENCE PHOTO CREDIT Patricia Heintzelman	October 1974	NEGATIVE FILED AT Historic Sites Survey, NPS

View of open moors or commons from Siasconset Road.



FORM 10-301 A (6/72)

UNITED STATES DEPARTMENT OF THE INTERIOR NATIONAL PARK SERVICE

PROPERTY PHOTOGRAPH FORM

(Type all entries - attach to or enclose with photograph)

I. NAME		
COMMON	AND/OR HISTORIC	NUMERIC CODE (Assigned by NPS) Massachusetts (25)
Nantucket Historic District	Nantucket Historic District	Nantucket (019)
2. LOCATION		
STATE	COUNTY	TOWN
Massachusetts	Nantucket	Nantucket
3. PHOTO REFERENCE		
PHOTO CREDIT	DATE	NEGATIVE FILED AT
Patricia Heintzelman	October 1974	Historic Sites Survey, NPS
4. IDENTIFICATION		
DESCRIBE VIEW, DIRECTION, ETC.		

Auld Lang Syne, Siasconset, Nantucket, Mass.



Form No. 10-301a (7/72)

N S

0

2

Z

Ш

UNITED STATES DEPARTMENT OF THE INTERIOR NATIONAL PARK SERVICE

NATIONAL REGISTER OF HISTORIC PLACES PROPERTY PHOTOGRAPH FORM

Massachusetts
county
Nantucket

FOR NPS USE ONLY
ENTRY NUMBER DATE

(Type all entries - attach to or enclose with photograph)

common: Nantucket Historic Distric	t		
AND/OR HISTORIC: Nantucket Historic Di	strict		
LOCATION			
STREET AND NUMBER:			
CITY OR TOWN:			
Nantucket			
STATE:	CODE	COUNTY:	co
Massachusetts	25	Nantucket	01
PHOTO REFERENCE			1. 3
РНОТО CREDIT: Patricia Heintzelman			
DATE OF PHOTO: October 1974			
NEGATIVE FILED AT:			
Historic Sites Survey, NPS			
IDENTIFICATION			

Looking west on New Street, Nantucket, Mass.



Form No. 10-301a (7/72)

UNITED STATES DEPARTMENT OF THE INTERIOR NATIONAL PARK SERVICE

NATIONAL	REGISTER	OF	HISTORIC	PLACES
PPOPE	TV PHOTO	CDA	DH EODM	

STATE	
Massachusetts	
COUNTY	
Nantucket	
FOR NPS USE ON	LY
ENTRY NUMBER	DATE
	1

(Type all entries - attach to or enclose with photograph)

1.	NAME				
	COMMON: Nantucket Historic District				
	AND/OR HISTORIC: Nantucket Historic Di	istrict			
2.	LOCATION				
	STREET AND NUMBER:				
	+				
	CITY OR TOWN:				
	Nantucket				
	STATE:	CODE	COUNTY:	COD	
	Massachusetts	25	Nantucket	019	
3.	PHOTO REFERENCE				
	рното сверит: Patricia Heintzelman		`		
	DATE OF PHOTO: October 1974				
	NEGATIVE FILED AT: Historic Sites Survey				
	Historic Sites Survey				
4	IDENTIFICATION				

Main Street, South side, looking southwest, Nantucket, Mass.



1. NAME

UNITED STATES DEPARTMENT OF THE INTERIOR

NATIONAL REGISTER OF HISTORIC PLACES PROPERTY PHOTOGRAPH FORM

(Type all entries - attach to or enclose with photograph)

COMMON	AND/OR HISTORIC	NUMERIC CODE (Assigned by NPS)	
Nantucket Historic District	Nantucket Historic District	Massachusetts (25) Nantucket (019)	
2. LOCATION			
STATE	COUNTY	TOWN	
Massachusetts	Nantucket	Nantucket	
STREET AND NUMBER	Hairedekee		
STREET AND NUMBER	Nanedekee		
	DATE	NEGATIVE FILED AT	

DESCRIBE VIEW, DIRECTION, ETC.

4. IDENTIFICATION

Looking east on Main Street towards Rotch Warehouse, now the Pacific Club, Nantucket, Mass.



UNITED STATES DEPARTMENT OF THE INTERIOR NATIONAL PARK SERVICE

NATIONAL REGISTER OF HISTORIC PLACES PROPERTY PHOTOGRAPH FORM

(Type all entries - attach to or enclose with photograph)

1. NAME		
COMMON	AND/OR HISTORIC	NUMERIC CODE (Assigned by NPS)
Nantucket Historic District	Nantucket Historic District	Massachusetts (25) Nantucket (019)
2. LOCATION		
STATE	COUNTY	TOWN
Massachusetts	Nantucket	Nantucket
·		
3. PHOTO REFERENCE		
PHOTO CREDIT	DATE	NEGATIVE FILED AT
National Park Service	1967 verified 1974	Historic Sites Survey, NPS
4. IDENTIFICATION		
DESCRIBE VIEW, DIRECTION, ETC.		

Mid-eighteenth century houses on Main Street, Nantucket, Mass.



UNITED STATES DEPARTMENT OF THE INTERIOR NATIONAL PARK SERVICE

NATIONAL REGISTER OF HISTORIC PLACES PROPERTY PHOTOGRAPH FORM

(Type all entries - attach to or enclose with photograph)

1. NAME		
COMMON	AND/OR HISTORIC	NUMERIC CODE (Assigned by NPS)
Nantucket Historic District	Nantucket Historic Distric	Massachusetts (25) Nantucket (019)
2. LOCATION		
STATE	COUNTY	TOWN
Massachusetts	Nantucket	Nantucket
3. PHOTO REFERENCE		
PHOTO CREDIT	DATE	NEGATIVE FILED AT
National Park Service	1967 verified 1974	Historic Sites Survey, NPS
4. IDENTIFICATION		
DESCRIBE VIEW, DIRECTION, ETC.		


Eighteenth-century Houses on West Chester Street, Nantucket, Mass.



Wallace Hall, number 72 Main Street, Nantucket, Massachusetts.

NPS photo, 1964 1820

nantraket Historia District,



DESCRIBE VIEW, DIRECTION, ETC.

UNITED STATES DEPARTMENT OF THE INTERIOR NATIONAL PARK SERVICE

NATIONAL REGISTER OF HISTORIC PLACES PROPERTY PHOTOGRAPH FORM

(Type all entries - attach to or enclose with photograph)

1. NAME		
COMMON	AND/OR HISTORIC	NUMERIC CODE (Assigned by NPS)
Nantucket Historic District	Nantucket Historic District	Massachusetts (25) Nantucket (019)
2. LOCATION		
STATE .	COUNTY	TOWN
Massachusetts	Nantucket	Nantucket
3. PHOTO REFERENCE		
PHOTO CREDIT	DATE	NEGATIVE FILED AT
National Park Service	1967 verified 1974	Historic Sites Survey, NPS
4. IDENTIFICATION	1	

Eighteenth-century Houses in Monument Square area, Nantucket, Mass.



25. (312) - 4536 Folger Mansion, 1765 Center Street Nantucket, Mass.



26. (313) - 4543 18th Cnetury Houses on West Chester Street Nantucket, Mass.



28. (315) - 4537 18th Century Houses on Chester Street
Nantucket, Mass.



29. (316) - 4540 18th Century Houses in the Pine Street area Nantucket, Mass.



30. (317) - 4544 18th Century Houses in Nantucket, Mass.



```
31. (318) - 4545 18th Century Houses on Main Street Nantucket, Mass.
```



```
35. (322) - 4546 18th Century House in Monument Square area Nantucket, Mass.
```



```
36. (323) - 4541 18th Century Houses in
Monument Square Area
Nantucket, Mass.
```



FORM 10-301 A (6/72)

UNITED STATES DEPARTMENT OF THE INTERIOR NATIONAL PARK SERVICE

NATIONAL REGISTER OF HISTORIC PLACES PROPERTY PHOTOGRAPH FORM

(Type all entries - attach to or enclose with photograph)

1. NAME		
COMMON	AND/OR HISTORIC	NUMERIC CODE (Assigned by NPS)
The Steamship NOBSKA	NOBSKA, Nantucket II	MAY 2 197
2. LOCATION		
STATE	COUNTY	томи
Massachusetts	Nantucket	Nantucket
STREET AND NUMBER		
Steamboat Wharf, Nantucket	Harbor	
3. PHOTO REFERENCE		
PHOTO CREDIT	DATE	NEGATIVE FILED AT
Bernard Kearse	7/73	Joseph Morin,Box 622, Nantucket
4. IDENTIFICATION		(11118)
DESCRIBE VIEW, DIRECTION, ETC.	- ::	RECEIVED .O. APR 1 6 1974
#2 PROPERTY (OF THE NATIONAL REGI	



FORM 10-301 A (6/72)

DESCRIBE VIEW, DIRECTION, ETC.

UNITED STATES DEPARTMENT OF THE INTERIOR NATIONAL PARK SERVICE



NATIONAL REGISTER OF HISTORIC PLACES PROPERTY PHOTOGRAPH FORM

(Type all entries - attach to or enclose with photograph)

1. NAME		
COMMON	AND/OR HISTORIC	NUMERIC CODE (Assigned by NPS)
Nantucket Historic District	Nantucket Historic District	Massachusetts (25) Nantucket (019)
2. LOCATION		
STATE	COUNTY	TOWN
Massachusetts	Nantucket	Nantucket
3. PHOTO REFERENCE		
PHOTO CREDIT	DATE	NEGATIVE FILED AT
		7
National Park Service	1967 verified 1974	Historic Sites Survey, NPS
4. IDENTIFICATION		· · · · · · · · · · · · · · · · · · ·

Eighteenth-century Houses on Milk Street, Nantucket, Mass.



FORM 10-301 A (6/72)

UNITED STATES DEPARTMENT OF THE INTERIOR NATIONAL PARK SERVICE

NATIONAL REGISTER OF HISTORIC PLACES PROPERTY PHOTOGRAPH FORM

(Type all entries - attach to or enclose with photograph)

1. NAME	the second secon	
COMMON	AND/OR HISTORIC	NUMERIC CODE (Assigned by NPS)
Nantucket Historic District	Nantucket Historic District	Massachusetts (25) Nantucket (019)
2. LOCATION		
STATE	COUNTY	TOWN
Massachusetts	Nantucket	Nantucket
3 PHOTO DEFEDENCE		
3. PHOTO REFERENCE	Toate	
3. PHOTO REFERENCE PHOTO CREDIT	DATE	NEGATIVE FILED AT
	1967 verified 1974	NEGATIVE FILED AT Historic Sites Survey, NPS

DESCRIBE VIEW, DIRECTION, ETC.

The William Hadwen Houses, numbers 94 and 96, Main Street, Nantucket, Mass.



Nantucket Historic District: William Hadwen
House Development Project
Nantucket, Massachusetts
Project No. 25-75-00315-00
Attachment 3 of 6





FORM 10-301 A

UNITED STATES DEPARTMENT OF THE INTERIOR NATIONAL PARK SERVICE

PROPERTY PHOTOGRAPH FORM

(Type all entries - attach to or enclose with photograph)

соммон	AND/OR HISTORIC	NUMERIC CODE (Assigned by NPS)
Nantucket Historic District	Nantucket Historic District	Massachusetts (25) Nantucket (019)
2. LOCATION		
STATE	COUNTY	TOWN
Massachusetts	Nantucket	Nantucket
STREET AND NUMBER		

1967 verified 1974

3. PHOTO REFERENCE		
PHOTO CREDIT	. DATE	NEGATIVE FILED AT

Historic Sites Survey, NPS

4. IDENTIFICATION

DESCRIBE VIEW, DIRECTION, ETC.

National Park Service

Thomas Macy House, 99 Main Street, Nantucket, Mass.



FORM 10-391 A (6/72)

UNITED STATES DEPARTMENT OF THE INTERIOR NATIONAL PARK SERVICE

NATIONAL REGISTER OF HISTORIC PLACES PROPERTY PHOTOGRAPH FORM

(Type all entries - attach to or en close with photograph)

1. NAME		
COMMON	AND/OR HISTORIC	NUMERIC CODE (Assigned by NPS)
		Massachusetts (25)
Nantucket Historic District	Nantucket Historic District	Nantucket (019)
2. LOCATION		
STATE	COUNTY	TOWN
Massachusetts	Nantucket	Nantucket
3. PHOTO REFERENCE		
PHOTO CREDIT	DATE	NEGATIVE FILED AT
National Park Service	1967 verified 1974	Historic Sites Survey, NPS

DESCRIBE VIEW, DIRECTION, ETC.

The Three Bricks, numbers 93, 95, and 97 Main Street, Nantucket, Mass.




Photograph #1: Typical 1920's bungalow at Brandt Point



Photograph #2: Fire Station (1930)



Photograph #3: Fire Station with distinctive Georgian Revival proportions and cupola.



Photograph #4: U. S. Post Office (1932)





Photograph #6: Wing Block on Main Street