
NPS Form 10-900 (Oct. 1990)

United States Department of the Interior National Park Service

#### National Register of Historic Places Registration Form



This form is for use in nominating or requesting determinations for individual properties and districts. See instructions in Character the National Register of Historic Places Registration Form (National Register Bulletin 16A). Complete each item by marking "x" in the appropriate box or by entering the information requested. If an item does not apply to the property being documented, enter "N/A" for "not applicable." For functions, architectural classification, materials, and areas of significance, enter only categories and subcategories from the instructions. Place additional entries and narrative items on continuation sheets (NPS Form 10-900a). Use a typewriter, word processor, or computer, to complete all items.

Name of Property	
nistoric name Bermuda Hill	
ther names/site number Liver, N. L., House	
Location	
treet & numberHale County Road 7, west of Alabam	na Highway69 N/A not for publication
ity or townPrairieville	
tate Alabama code AL county Hale	code 065 zip code 36742
State/Federal Agency Certification	
Historic Places and meets the procedural and professional requirements is meets does not meet the National Register criteria. I recommend to nationally statewide locally See continuation sheet for add Signature of certifying official/Title Date  Alabama Historical Commission (State Historical State of Federal agency and bureau	that this property be considered significant ditional comments.) e 1, 1994
In my opinion, the property meets does not meet the National Reg	gister criteria. ( See continuation sheet for additional
In my opinion, the property meets does not meet the National Reg comments.)  Signature of certifying official/Title	gister criteria. ( See continuation sheet for additional
comments.)	gister criteria. ( See continuation sheet for additional
Signature of certifying official/Title  State or Federal agency and bureau  National Park Service Certification	
Signature of certifying official/Title  State or Federal agency and bureau  National Park Service Certification	gister criteria. ( See continuation sheet for additional  The Keeper Entered in the Date of Action National Register 7.7.9
Signature of certifying official/Title  State or Federal agency and bureau  National Park Service Certification Pereby certify that the property is:  See continuation Sheet.  I determined eligible for the National Register	The Keeper / Entered in the Date of Action
Signature of certifying official/Title  State or Federal agency and bureau  National Park Service Certification  Dereby certify that the property is:  Official/Title  State or Federal agency and bureau  National Park Service Certification  Description of Signature of Signature of See continuation sheet.  Official/Title  Date  Signature of certifying official/Title  Signature of Signature of Certification  Description of Signature of Signature of Signature of See continuation sheet.  Official/Title  Date	The Keeper / Entered in the Date of Action
Signature of certifying official/Title  State or Federal agency and bureau  National Park Service Certification  nereby certify that the property is:  entered in the National Register.  See continuation sheet.  determined eligible for the National Register  See continuation sheet.	The Keeper / Entered in the Date of Action

Bermuda Hill
Name of Property
5. Classification
Ownership of Property

Hale	County,	Alabama
	and Charles	

5. Classification				
Ownership of Property (Check as many boxes as apply)	Category of Property (Check only of Property	Number of Re (Do not include pr	esources within Pro eviously listed resources	perty in the count.)
private	building(s)	Contributing	Noncontributing	· -
public-local	☐ district	1	. 0	buildings
public-State	☐ site	ŧ	<del></del>	
☐ public-Federal	□ structure □ object			sites
				structures
		·		objects
•		1	0	Total
Name of related multiple p (Enter "N/A" if property is not part Plantations Houses of Associated Outbuildin	the Alabama Canebrake	in the Nationa	ntributing resources	
6. Function or Use				•
Historic Functions (Enter categories from instructions)	•	Current Function (Enter categories from		
Domestic/single dwell	ing	Vacant/Not in	Use	
* * * * * * * * * * * * * * * * * * *	_			
147.7				
**************************************				
			· · · · · · · · · · · · · · · · · · ·	
			<del></del>	
7. Description				
Architectural Classification (Enter categories from instructions)		Materials (Enter categories from	n instructions)	•
Greek Revival		foundation Brid	k	
		wallsWood	<u> </u>	
		roofAsph	nalt	
		other	•	<del></del>
	•	20101		

Narrative Description (Describe the historic and current condition of the property on one or more continuation sheets.)

Hale	County,	Alabama
	C1-1-	

County and State

8. St	atement of Significance	
(Mark	cable National Register Criteria "x" in one or more boxes for the criteria qualifying the property ional Register listing.)	Areas of Significance (Enter categories from instructions) Architecture
□ A	Property is associated with events that have made	
	a significant contribution to the broad patterns of	
	our history.	
Пя	Property is associated with the lives of persons	
	significant in our past.	
	Property embodies the distinctive characteristics	· · · · · · · · · · · · · · · · · · ·
	of a type, period, or method of construction or	
	represents the work of a master, or possesses	
	high artistic values, or represents a significant and distinguishable entity whose components lack	Period of Significance
	individual distinction.	ca. 1845
$\Box$ D	Property has yielded, or is likely to yield,	
	information important in prehistory or history.	
	ria Considerations "x" in all the boxes that apply.)	Significant Dates
(,,,,	A in all the control that oppryry	ca. 1845
Prope	erty is:	
_		
	owned by a religious institution or used for	
	religious purposes.	Significant Person
□ R	removed from its original location.	(Complete if Criterion B is marked above)
	Temoved nom no original results.	N/A
□с	a birthplace or grave.	****
		Cultural Affiliation
	a cemetery.	N/A
	a reconstructed building chiest, or structure	•
	a reconstructed building, object, or structure.	
□F	a commemorative property.	
	and a series of the series of	
□G	less than 50 years of age or achieved significance	Architect/Builder
	within the past 50 years.	Unknown
N1	Alice Obshament of O'contract	
(Explai	tive Statement of Significance not the significance of the property on one or more continuation sheets.)	
	ajor Bibliographical References	
· · · · · · · · · · · · · · · · · · ·	graphy	
(Cite th	e books, articles, and other sources used in preparing this form on one	e or more continuation sheets.)
Previ	ous documentation on file (NPS): N/A	Primary location of additional data:
	preliminary determination of individual listing (36	☑ State Historic Preservation Office
	CFR 67) has been requested	Other State agency
	previously listed in the National Register	☐ Federal agency
انا	previously determined eligible by the National  Register	<ul><li>☐ Local government</li><li>☐ University</li></ul>
Πt	designated a National Historic Landmark	☐ Other .
	recorded by Historic American Buildings Survey	Name of repository:
	Ŧ	
. 🗆 :	recorded by Historic American Engineering	
	Record #	-

Bermuda Hill	Hale County, Alabama
Name of Property	County and State
10. Geographical Data	
Acreage of Property	
Acreage of Property	the participation of the second
UTM References	e de la companya del companya de la companya de la companya del companya de la co
(Place additional UTM references on a continuation sheet.)	• 201
1 116 4 3 4 8 2 0 3 5 9 9 2 0 0	3   1     1   1   1   1   1   1   1   1
Zone Easting Northing	Zone Easting Northing
2   1   1   1   1   1   1   1   1   1	4   1   1   1   1   1   1   1   1   1
•	See continuation sheet
Verbal Boundary Description (Describe the boundaries of the property on a continuation sheet.)	
(Describe the boundaries of the property of a continuation sheet.)	
Boundary Justification	
(Explain why the boundaries were selected on a continuation sheet.)	
11. Form Prepared By	
name/titleJeff Mansell	¥
organization Cahaba Trace Commission	date _August 23, 1993
street & numberRoute 1, Box 147	telephone (205) 665-7982
city or townBrierfield	state Alabama zip code
Additional Documentation	
Submit the following items with the completed form:	
Continuation Sheets	
Mana	
Maps	
A USGS map (7.5 or 15 minute series) indicating the	property's location.
A Sketch map for historic districts and properties have	ving large acreage or numerous resources.
Photographs	
Representative black and white photographs of the	property.
Additional items	
(Check with the SHPO or FPO for any additional items)	
Property Owner  (Confident this item at the request of SHBO or EBO)	
(Complete this item at the request of SHPO or FPO.)	- **
name Mrs. N. L. Liver	
street & numberRoute 2, Box 82	telephone (205) 289-3025
city or townGallion	state Alabama zip code36742

Paperwork Reduction Act Statement: This information is being collected for applications to the National Register of Historic Places to nominate properties for listing or determine eligibility for listing, to list propenies, and to amend existing listings. Response to this request is required to obtain a benefit in accordance with the National Historic Preservation Act, as amended (16 U.S.C. 470 et seq.).

Estimated Burden Statement: Public reporting burden for this form is estimated to average 18.1 hours per response including time for reviewing instructions, gathering and maintaining data, and completing and reviewing the form. Direct comments regarding this burden estimate or any aspect of this form to the Chief. Administrative Services Division. National Park Service, P.O. Box 37127. Washington, DC 20013-7127; and the Office of Management and Budget. Paperwork Reductions Provides (1024-0015). Washington, DC 2053-7127.

# National Register of Historic Places Continuation Sheet

		7		1
Section	number		Page	

Bermuda Hill Prairieville Vicinity Hale County, Alabama

Bermuda Hill, also known as the Liver house, is located atop a small hill off Hale County Road 2, just west of Alabama State Highway 69. Facing west, the house originally was located on the old Prairieville to Greensboro Road. When State Highway 69 was constructed in 1962, the old road bed was abandoned and the new road was constructed just west of Bermuda Hill. Today, one approaches the house along the remnants of the old Prairieville to Greensboro Road. The house is presently unoccupied and the surrounding lawns and gardens are somewhat overgrown.

The main house at Bermuda Hill, ca. 1845, is a two story frame, I-house form dwelling with a hipped roof composed of asphalt shingles and featuring interior end chimneys. The house is covered with clapboarding exterior wall material. The facade is dominated by a full height pedimented portico with a louvered vent located in the tympanum. The portico is supported by four paneled columns embellished with sawnwork brackets. On the first floor, a double leaf entrance with full transom and sidelights is located in the center of the five bay facade. The multi-pane transom and sidelights feature frosted glass panes while the sidelights are located above double paneled spandrels. The second floor features a double leaf entrance with a similar transom; a balustrade is placed across the opening. The facade features flush boarding wall material on the facade behind the portico. Windows across the facade are 9/6 on the lower floor and 12/8 on the upper floor. A one story porch shed roof porch is located in front of the entrance on the rear facade; the porch roof is supported by two boxed supports.

The interior of Bermuda Hill is simple in regard to decoration. The house follows the typical central hall plan common to some I-house forms with a single room flanking the hall on each side. The staircase is located in the central hall, rises along the south wall and turns along the (rear) east wall. The interior features simple flush boarding wall material. Bathrooms have been added to the southern room on both floors and the northern first floor room incorporates a kitchen. A glassed in utility porch has been attached to the northern elevation.

One contributing building is located on the Bermuda Hill property. The boundaries include the one acre immediately surrounding the property.

### National Register of Historic Places Continuation Sheet

Section	numher	8	Page	2
360000	HUHHDOL		raye	

Bermuda Hill Prairieville vicinity Hale County, Alabama

#### Criterion A: Architecture

Bermuda Hill, ca. 1845, is a significant example of a Canebrake plantation house based upon the I-house form. The house yields information regarding the styles, form, construction methods, techniques, and craftsmanship utilized by the residents of the Canebrake from 1830-1942. The house retains its integrity in regard to design, materials, workmanship, feeling and setting.

**Historical Summary** 

According to deed information, the tract of land upon which Bermuda Hill is located, once belonged to William W. Manning. The Manning family were early settlers and prominent planters in the Prairieville area owning large tracts of land throughout the original French grants of the Vine and Olive colony. In July of 1845, Manning sold the tract of land to William Weeder of Madison County, Alabama; the deed notes that the lands lie "in the portion of the County of Marengo aforesaid which is known as the French grant and composing together the plantation on which said Manning now resides." The present Bermuda Hill may incorporate the Manning dwelling or may have been built by William Weeder upon his purchase of the plantation. The Greensboro to Prairieville road served as a post and stage road and local accounts of midnineteenth century travel in the area mention stagecoaches topping "Weeder's Hill" before stopping in Prairieville. According to Snedecor's Map of Hale County (1870), Bermuda Hill was owned at one time by J. Harry Johnson but was soon acquired by Charles Collins. Collins in turn gave the plantation to his son John Wood Collins and his wife Alice Ashley Jeter. The property today is owned by Mrs. N. L. Liver, a descendent of Charles Collins.

Archeological Component

Although no formal archeological survey has been made at Bermuda Hill, the potential for subsurface remains may be high. Properties of this type were sited with a constellation of dependencies including kitchens and outbuildings. Buried portions may contain significant information that may be useful in interpreting the entire property.

<sup>&</sup>lt;sup>1</sup>Alice Adele Hooton Jones, "This is the Line of Charles Wood Collins." private paper, 1984; W. Gayle Snedecor, "Snedecor's Map of Hale County, Alabama 1870, Boston: Walling & Gray; Various deed records located in Office of Probate, Marengo County Courthouse, Linden, Alabama.

# National Register of Historic Places Continuation Sheet

		9,10		3
Section	number		Page	

Bermuda Hill Prairieville vicinity Hale County, Alabama

#### **Bibliography**

Jones, Alice Adele Hooton. "This is the Line of Charles Wood Collins." private paper, n. d.

Office of Probate, Marengo County. Various deed and tract books. Marengo County Courthouse, Linden, Alabama.

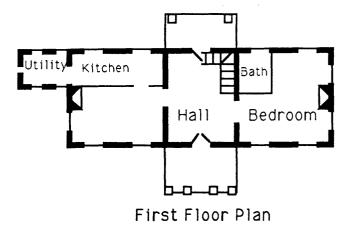
Snedecor, V. Gayle. "Sendecor's Map of Hale County, 1870." Boston: Walling and Gray, 1870.

#### **Verbal Boundary Description**

That tract of land, comprising one acre, being described as lying in Section 16, Township 18 North, Range 4 East and being part of the property owned by Mrs. N. L. Liver. For exact boundaries, please refer to tax map.

#### **Boundary Justification**

The boundaries were drawn to include the contributing resources of the place known as Bermuda Hill.



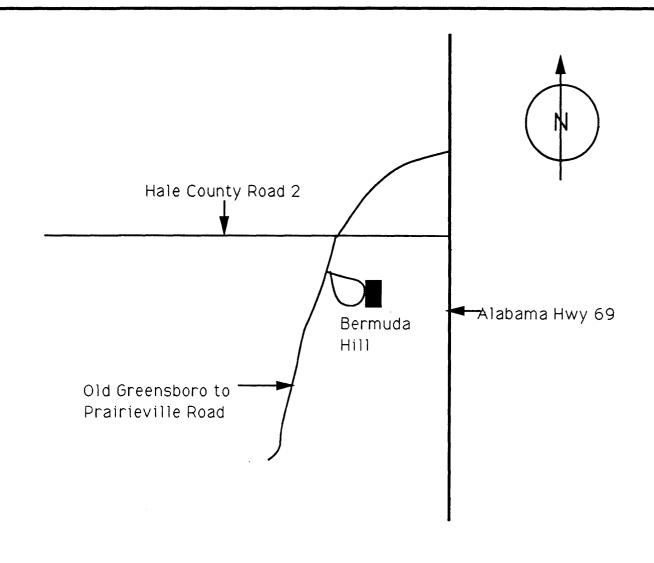
Bermuda Hill The Liver house ca. 1845 Prairieville vicinity Hale County, Alabama

 $|\Phi(x)| = |\Phi(x)| + |$ 

Site and Floorplan



Second Floor Plan



### National Register of Historic Places Continuation Sheet

		Photographs	
Section	number	Page	4

Bermuda Hill Prairieville vicinity Hale County, Alabama

#### **Photographs**

The information contained in items #1-5 is the same for all photographs.

- 1. Bermuda Hill
- 2. Prairieville vicinity
- 3. Hale County, Alabama
- 4. Jeff Mansell, Photographer negatives on file with the Alabama Historical Commission
- 5. Summer, 1993. No change has been made to the structure since a site visit on June 23, 1993

Photograph #1, front facade, camera facing east

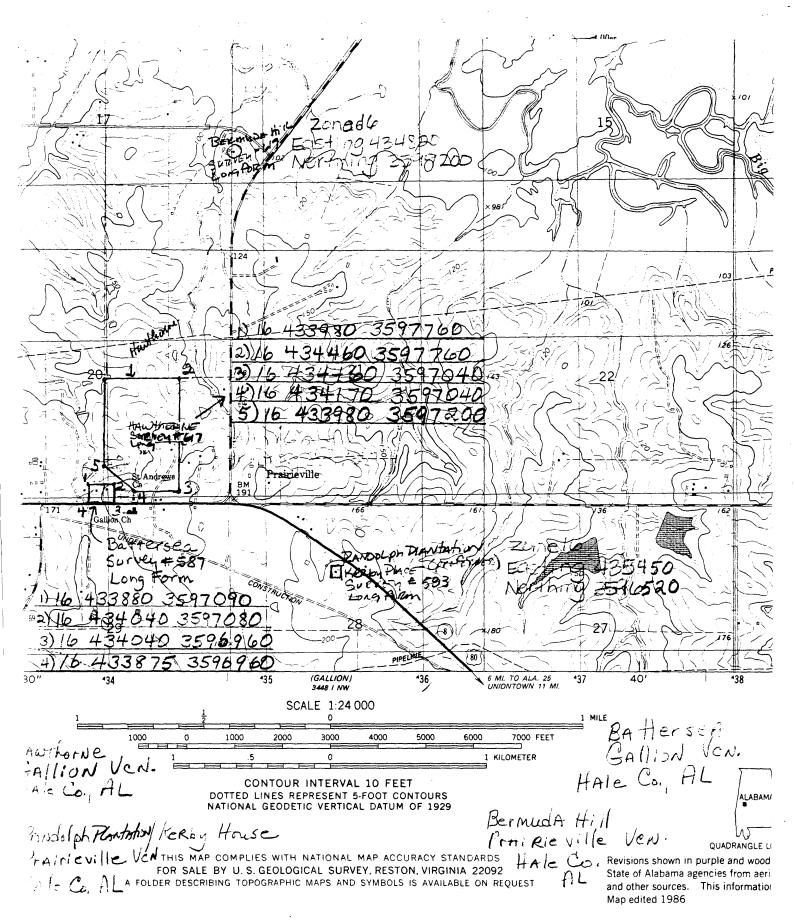
Photograph #2, corner showing facade and south elevation.

Photograph #3, Rear facade, east elevation

Photograph #4, detail of front entrance

Photograph #5, detail of decorative brackets

Photograph #6, detail of second floor window



See property "Battersea" for original map.