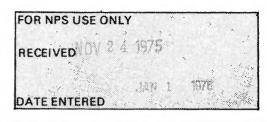


UNITED STATES DEPARTMENT OF THE INTERIOR
NATIONAL PARK SERVICE

NATIONAL REGISTER OF HISTORIC PLACES PROPERTY PHOTOGRAPH FORM



SEE INSTRUCTIONS IN HOW TO COMPLETE NATIONAL REGISTER FORMS
TYPE ALL ENTRIES ENCLOSE WITH PHOTOGRAPH

1 NAMI	3
--------	---

HISTORIC

H.P. Bottom House

AND/OR COMMON Same

2 LOCATION

CITY, TOWN Perryville __VICINITY OF

COUNTY Boyle

STATE Kentucky

3 PHOTO REFERENCE

PHOTO CREDIT Public Information

DATE OF PHOTO

NEGATIVE FILED AT

Public Information . Frankfort

1970

4 IDENTIFICATION

DESCRIBE VIEW, DIRECTION, ETC. IF DISTRICT, GIVE BUILDING NAME & STREET

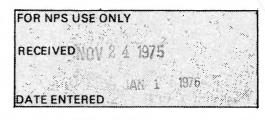
PHOTO NO. 1 46

Photo taken from the south.



UNITED STATES DEPARTMENT OF THE INTERIOR NATIONAL PARK SERVICE

NATIONAL REGISTER OF HISTORIC PLACES PROPERTY PHOTOGRAPH FORM



SEE INSTRUCTIONS IN HOW TO COMPLETE NATIONAL REGISTER FORMS

TYPE ALL ENTRIES -- ENCLOSE WITH PHOTOGRAPH

1 NAME

HISTORIC

H. P. Bottom House

AND/OR COMMON

Same

2 LOCATION

CITY, TOWN Perryville

__VICINITY OF

Boyle

STATE Kentucky

3 PHOTO REFERENCE

PHOTO CREDIT Public Information

1970

NEGATIVE FILED AT

Public Information

IDENTIFICATION

DESCRIBE VIEW, DIRECTION, ETC. IF DISTRICT, GIVE BUILDING NAME & STREET

Photo taken from the northeast.

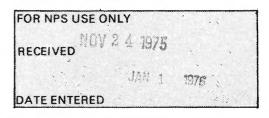
PHOTO NO.

3 4/6



UNITED STATES DEPARTMENT OF THE INTERIOR NATIONAL PARK SERVICE

NATIONAL REGISTER OF HISTORIC PLACES PROPERTY PHOTOGRAPH FORM



SEE INSTRUCTIONS IN HOW TO COMPLETE NATIONAL REGISTER FORMS

TYPE ALL ENTRIES -- ENCLOSE WITH PHOTOGRAPH

1	NAN	ИE
	- 4 × 4×	

HISTORIC

H.P. Bottom House

AND/OR COMMON Same

2 LOCATION

city, town Perryville __VICINITY OF

COUNTY Bovle STATE Kentucky

3 PHOTO REFERENCE

PHOTO CREDIT Mary Cronan

DATE OF PHOTO 1975

NEGATIVE FILED AT

Kentucky Heritage Commission Frankfort, Kentucky

4 IDENTIFICATION

DESCRIBE VIEW, DIRECTION, ETC. IF DISTRICT, GIVE BUILDING NAME & STREET

рното по. 4

Photo of the facade (southeast elevation) of the H.P. Bottom House.

Notice the boxed-in log above the roof line of the porch.



UNITED STATES DEPARTMENT OF THE INTERIOR NATIONAL PARK SERVICE

NATIONAL REGISTER OF HISTORIC PLACES PROPERTY PHOTOGRAPH FORM

FOR NPS USE OF	NLY	
RECEIVED NO	2 4 1975	
	1651 1 1076	
DATE ENTERED	MANY T 1910	100

SEE INSTRUCTIONS IN HOW TO COMPLETE NATIONAL REGISTER FORMS

TYPE ALL ENTRIES -- ENCLOSE WITH PHOTOGRAPH

1013	NAME	
1421		

HISTORIC

H.P. Bottom House

AND/OR COMMON

Same

2 LOCATION

CITY. TOWN Perryville __VICINITY OF

COUNTY

Boyle

STATE

Kentucky

3 PHOTO REFERENCE

PHOTO CREDIT

Mary Cronan

DATE OF PHOTO

1975

NEGATIVE FILED AT

Kentucky Heritage Commission Frankfort, Kentucky

4 IDENTIFICATION

DESCRIBE VIEW, DIRECTION, ETC. IF DISTRICT, GIVE BUILDING NAME & STREET

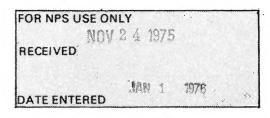
PHOTO NO.

5 of 6

Photo taken from the northwest. Notice that the top of the stone chimney has been replaced with brick.

UNITED STATES DEPARTMENT OF THE INTERIOR
NATIONAL PARK SERVICE

NATIONAL REGISTER OF HISTORIC PLACES PROPERTY PHOTOGRAPH FORM



SEE INSTRUCTIONS IN HOW TO COMPLETE NATIONAL REGISTER FORMS

TYPE ALL ENTRIES -- ENCLOSE WITH PHOTOGRAPH

1 NAME

HISTORIC

H.P. Bottom House

AND/OR COMMON

Same

2 LOCATION

city. town Perryville ___VICINITY OF

COUNTY Boyle STATE

Kentucky

3 PHOTO REFERENCE

PHOTO CREDIT

Mary Cronan

DATE OF PHOTO

1975

NEGATIVE FILED AT

Kentucky Heritage Commission

4 IDENTIFICATION

DESCRIBE VIEW, DIRECTION, ETC. IF DISTRICT, GIVE BUILDING NAME & STREET

PHOTO NO. 6 46

Photo taken from the northwest, showing the vertical stone fence southeast of the house following the course of Doctor's Creek.

INT: 2983-75