United States Department of the Interior Heritage Conservation and Recreation Service

National Register of Historic Places Inventory—Nomination Form

	HO-14	1
For HGRS	40.2 F (40.2)	
E Mark to	use only	
received	SEP	4 1984
date enter	5 0	
	A Park Day	

	complete applica	able sections		
1. Nam	le			!
historic	The Lawn			1
and/or common	The Lawn			4
	ation			, , , ''
Z. LUCA	6036			
street & number		wyers Hill Road,	n_/	a not for publication
city, town	Elkridge	n/a_ vicinity of	congressional district	Sixth
state	Maryland	code 24 county	Howard	code 027
3. Clas	sification			
Category districtX building(s) structure site object	Ownership public both Public Acquisitio in process being consider X not applica	yes: restricted ed yes: unrestricted	Present Use agriculture commercial educational entertainment government industrial military	museum park X private residence religious scientific transportation other:
4. Own	er of Pro	perty		
name	Mrs	. Joseph A. Cobb		
street & number	5388 Old La	wyers Hill Road		
city, town	Elkridge	$\frac{\mathrm{n}/\mathrm{a}}{\mathrm{vicinity}}$ of	state	Maryland 21227
5. Loca	ation of L	egal Descripti	on	
courthouse, regis	stry of deeds, etc.	Howard County Cour	thouse	
street & number				
city, town		Ellicott City	state	Maryland 21043
	resentatio	n in Existing	Surveys	. (
Maryla	nd Historical T			
title Histor	ric Sites Survey	has this pr	operty been determined ele	gible? yes _X no
date 1978		141, 200, 191, 191, 191, 191, 191, 191, 191, 1	federal X state	countylocal
depository for su	rvey records M	aryland Historical Tru	st, 21 State Circle	
city, town	A	nnapolis	state	Maryland 21401

Description HO-141 Condition Check one Check one ... excellent deteriorated X unaltered _ original site \underline{X} good ruins _ altered moved date . fair unexposed

Describe the present and original (if known) physical appearance

DESCRIPTION SUMMARY

The Lawn is a 19th century frame house with five outbuildings, three of which date from the 19th century (two cottages and a barn) and contribute to the significance, and two of which do not (20th century garage and greenhouse). The Lawn was constructed in three phases (c. 1842, c. 1845, c. 1860). This complicated building embodies both the eclecticism of the 19th century and the changing and varied interests of the owner/builder, George Washington Dobbin. The Phase I house was a simple rectangular building built as a summer retreat. In the mid-1840's when Dobbin retired for health reasons, he doubled the size of the building. He converted the original house to a library and stair hall and constructed a two story addition to the west containing a double parlor, dining room, back hall and porch on the first floor and bedrooms above. A one story porch surrounded the Phase I building on the north, east and south. Fifteen years later, Dobbin made the final additions: (1) extending the southern double parlor to the south which became the base of the three story observatory tower, (2) added a two story kitchen wing to the west and (3) enclosed part of the Phase II western porch. The asbestos siding was added in the 1970's. The outbuildings are located to the west and south. A mid-20th century garage exists to the west adjacent to a mid-20th century greenhouse. These two buildings do not contribute to the significance of The Lawn. The 19th century barn is located south and west of the house. The two 19th century cottages were moved to avoid demolition by the Harbor Tunnel Thruway to the south side of The Lawn just east of the house.

GENERAL DESCRIPTION

I. The Lawn

The Lawn is a rambling, complex structure built over a period of two decades in the middle of the 19th century as the private residence of a man of manifold interests. It reflects the romantic and eclectic architectural tastes of the time as well as the diverse intellectual interests of the builder, George Washington Dobbin (1809-1894). A lawyer, and at one time a member of the Supreme Bench of the City of Baltimore, Judge Dobbin began the The Lawn as a summer country retreat but soon turned it into a year-round residence by adding to it in several stages. Although modifications have been made to the complex throughout its existence (most obviously the addition of asbestos siding in 1979), its development can be attributed to three basic building periods or phases. For convenience, these phases can be addressed as Phase I: The Cottage, Phase II: The Cottage Enlarged, and Phase III: The "Super" Cottage.

A. Phase I: The Cottage

In 1842 Judge Dobbin purchased 9 acres of land on the prominence south and west of the Patapsco River now known as Lawyers Hill. Here he proceeded to build a cottage to be used as a summer retreat from the heat of Baltimore City. Although the interior was subsequently modified, the exterior has persisted largely unchanged from its original appearance and shows that the cottage was intended to be the quintessence of the small, romantic and rustic retreat then at the height of fashion and championed by A. J. Downing.

1500–1599 1600–1699 1700–1799	Areas of Significance—C archeology-prehistoric agricultureX architecture art commerce communications	community planning conservation economics X education engineering exploration/settlement	literature military music philosophy politics/government	religion science sculpture social/ humanitarian theater transportation
Specific dates	1842-early 1900's	Builder/Architect	unknown	•

Statement of Significance (in one paragraph)

Applicable Criteria:

B . C

SIGNIFICANCE SUMMARY

The significance of The Lawn derives primarily from association with George Washington Dobbin, 1809-1894, a lawyer for whom the house was erected as a residence. Admitted to the bar at the age of 21, Dobbin rose to the position of judge on the Supreme Bench of Baltimore in 1867. A graduate of the University of Maryland School of Law, Dobbin became Dean of the law faculty of that institution. He was also a founder of the Maryland Historical Society and member at various times of the board of directors or trustees of the University of Maryland, Johns Hopkins University, the Peabody Institute, Baltimore Library Company, Maryland Hospital for the Insane, and Johns Hopkins Hospital. The house has further significance from the architectural character. The Lawn underwent three major changes for Dobbin in adapting the building to meet his tastes, and needs, and interests. Although several architectural influences are visible in the decorative detailing, the architectural significance comes from the personal quality that is reflected in the assemblage to accommodate the owner's use rather than fashion.

HISTORY AND SUPPORT

George Washington Dobbin, 1809-1894, was admitted to the bar at the age of 21 and, as a lawyer, made his mark in the practice of that profession, ultimately becoming a judge on the Supreme Bench of Baltimore and, for 14 years, Dean of the University of Maryland School of Law. In addition, he was a founder of the Maryland Historical Society and served as a Director of the Baltimore and Ohio Railroad, a Trustee of the Johns Hopkins University and a Trustee of the Peabody Institute. A philanthropist in his own community, he donated land near his home in Lawyer's Hill for the construction of a neighborhood community center.

As an example of the esteem in which he was held, the Mayor of Baltimore chose him as one of the delegation of three to make representations to President Lincoln to order a cessation of Union troop movements through Baltimore subsequent to the bloodshed of April 19, 1861, when the Sixth Massachusetts Regiment was attacked by Baltimore mobs.

His intellectual nature apparently caused him to take an interest in science and technology as well as the arts. His fascination with gadgetry (e.g., his remote-reading weathervane), his tinkering in his workshop, his pursuit of photography, and his serious study of astronomy, as well as his accomplishments in the fields of law, history and education mark him as a "Renaissance Man."

See Continuation Sheet # 9

10. Geo	graphical	Data			
Acreage of nomina	ated property 7.935 Relay, Maryland	acres		1	Quadrangle scale _1:24000
Zone Easting C 1 8 3 5 1 E	description and just adaries are delin	4 2 0	B 1 8 Zone D 1 8 H	Easting 3 511	7 4 0 4 3 4 2 4 8 0 Northing 4 3 0 4 3 4 2 6 2 0
see Con	tinuation Sheet #	5.		-	
List all states a	nd counties for prop	erties overlap	ping state or c	ounty bo	undaries
state n/a		code	county		code
state	,	code	county		code
11. Form	n Prepare	d By	-		
name/title	Philip Reitzel	and Cleora	Thompson a	nd Nancy	y Miller Schamu
organization			d	late 19	983
street & number	8814 Guilford	Road	t	elephone	301-730-2927
city or town	Columbia		s	tate	Maryland 21046
12. Stat	e Historic	Presei	vation	Offic	er Certification
The evaluated sign	ificance of this propert	y within the stat	e is:		
	nationals	tate <u>X</u>	_ local		
665), i hereby nomi		nclusion in the I	lational Register Ieritage Conserv	and certify ation and	vation Act of 1966 (Public Law 89– y that it has been evaluated Recreation Service.
State Historic Pres	ervation Officer signatu	ire C	JW A		8-27-84
title	STATE HISTORIC	PRESERVATION	N OFFICER		date
For HCRS use on	fy that this property is	included in the	National Registe		date 10-29-84
Keeper of the Nat Attest: Chief of Registrat					date

HO - 141

United States Department of the Interior National Park Service

National Register of Historic Places Inventory—Nomination Form

The Lawn

Continuation sheet Howard County, Maryland

Item number

received date entered

For NPS use only

7

Page

1 |

GENERAL DESCRIPTION (Continued)

This is a one and one-half story, rectangular frame structure (see floor plan and roof plan) with a shingled, gable roof running east-west intersected by a subordinate north-south gable roof. It rests on a fieldstone foundation (unexcavated), and is sheathed with wide weatherboarding, now covered with asbestos shingle as mentioned above. Beside panelled double doors at the west end of both the north and south facades, the first floor apertures are large-paned casement windows and a pair of large-paned French doors. Second floor windows, in the existing three gables, are small-paned casements, with the east gable featuring a projecting polygonal bay window, or oriel, supported by scrolled brackets. Scalloped bargeboards outline all the gables and rustic stick-like modillions project from the cornice line. Although no longer extant, a large wooden finial of fleur-de-lys shape originally surmounted the peak of each of the four gables.

Although the interior was subsequently altered during Phase II, it is said to have consisted of five rooms (parlor, dining room, two bedrooms, and "spare" room) on the first floor. There is no indication of the existence of chimneys, fireplaces or cooking facilities; a detached kitchen and servants quarters, located some distance westward, are no longer extant.

B. Phase II: The Cottage Enlarged

Not long after construction of Phase I, Judge Dobbin was advised, for reasons of health, to give up city living and reside in the country. Thus, in order to provide for the amenities required for winter comfort and to provide space for his growing family, modification and enlargement of the cottage was undertaken c.1845. The result was the addition of a large block along the west wall of the cottage.

The "enlargement" also of frame construction with brick nogging and clapboard, consisted basically of two wings, each two stories high and covered with a moderately steep jerkin-head gable roof. The roof ridges of the wings are at right angles to each other (see roof plan), and the western-most wing is subordinate to the other in height, width and ornamentation; only the north and south gables, for instance, are trimmed in scalloped bargeboards. Two massive brick chimneys pierce the standing-seam tin (originally, wood shingle) roofs of the block, and each is ornamented with tapered caps and two belt course-like projecting bands. The principal, central chimney divides into three separate flues, a pseudo-Tudor innovation.

A one-story pent-roofed open veranda was constructed around all three exposed sides of the original cottage, during Phase II, thus tying the two sections together. A similar open veranda (later enclosed and enlarged) runs along the extreme west side of the new block. Both verandas utilize unfinished sapling logs as columnar supports for the roofs, adding a further touch of sophisticated rusticity to the composition.

HO-141

United States Department of the Interior **National Park Service**

National Register of Historic Places Inventory—Nomination Form

For NPS use only received date entered

The Lawn Continuation sheet

Howard County, Maryland

Item number

Page

GENERAL DESCRIPTION (Continued)

As if to underscore the bucolic setting of this idealized "country cottage," a farm bell is housed in a pyramidial-roofed belfry astride the main roof ridge of the original cottage.

The fenestration of the Phase II block was characterized by an assortment of large-paned and small-paned double-hung sash windows. In some cases, the windows are grouped two and four together giving a "mullioned" effect reminiscent of Elizabethan-style window treatments. (The fenestration of the north elevation was repeated in the south elevation prior to the latter's subsequent extension.) All the windows are flanked by louvered external shutters; the shutter dogs are of scallop shell design. The principal, multiple-window groupings are surmounted by a bracketed projecting cornice-like motif which tends to introduce an Italianesque element into what is predominantly an "English cottage" style with its steep roofs, clipped gables, scalloped bargeboards, multiple-flue chimneys, and grouped "mullioned" windows.

With the construction of the west block, the interior of the original cottage wing to its east was altered to its present configuration and function: to provide a central entrance and stair hall as well as a large and elegant library. The stair is open string and ascends in a single flight, winding through a right-angle turn midway to the second-floor. A rounded handrail with ramps and easements is supported by straight-sided rectangular balusters and terminates at a slim, tapered colonnette newel. (A stairway of identical style, but rising in a single straight run, is located along the extreme west wall of the west block.) At either end of the hall are glazed and panelled double entrance doors.

The library, however, dominates the wing, not only in size, but in decor as well showing Gothic influence. Glass-doored bookcases with heavy overhanging lancet-arched cornices line all four walls of the room. The flat plaster ceiling is ornamented with heavily moulded ribbing forming an intricate pattern of interlocking geometric shapes suggestive of vaulting and evocative of the elaborate moulded ceilings of the Tudor era. A four-light transom over the central doorway bears colorful heraldic devices in mock "stained glass" and adds to the Gothic effect. The floor of this room is laid in narrow hardwood strips of alternating light and dark hues. (Downing urges this treatment of floors in entrances and parlors.)

HO - 141

United States Department of the Interior **National Park Service**

National Register of Historic Places Inventory—Nomination Form

For NPS use only received date entered

The Lawn

Continuation sheet Howard County, Maryland Item number

Page

GENERAL DESCRIPTION (Continued)

Phase III: The "Super" Cottage

After the 1845 enlargement, further modifications and additions were made to the complex, probably in the period c. 1855-1865, yielding not only the rambling effect present today, but also certain stylistic alterations.

The most extensive addition was an attached kitchen. This wing was butted against the open veranda of the westernmost wing of the Phase II addition. The two-story frame wing has a gable roof (running east-west and shingled, see roof plan) and sits on an unexcavated fieldstone foundation. A single, wide gable is centered on the north roof face and two narrow gables are situated at either extreme of the south face. Windows are all double-hung sash of varying sizes (both 4/4 light and 6/6 light) and are flanked by external louvered shutters. An external square brick chimney is centered on the west wall and rises from a fireplace structure featuring a sloped weathering on one side and an unusual wide, horizontal pent-roofed brick wood shed on the other. The first floor of the wing is a single kitchen room with a brick hearth and tall, arched fireplace opening. Several servants' rooms occupy the second floor.

The formerly open veranda between the kitchen and the house was partially enclosed during Phase III to provide a larder and pantry.

The other modifications of Phase III came about as a result of the varied interests in science and technology of Judge Dobbin. An inveterate thinker and admirer of gadgetry, Dobbin created work areas in which to pursue his several hobbies. One of these was photography, and the west veranda, now partially enclosed and joining the kitchen to the main house, was raised to its present two-story height, with the north end being used as a darkroom. (Its window is the only one of the house to have light-tight panelled shutters.) The south end of this enlargement was utilized as a workshop and a farther square projection westward served as a metal-working shop (complete with anvil). An un-roofed gallery outside this work area provided a drying porch for photographic plates.

The final refinement to the cottage complex also came about as a result of the owner's pursuit of science and, stylistically, profoundly altered its composition and feeling. A 12-foot extension southward of the parlor wing was topped by a rectangular pavilion-like structure emerging from the gabled roof, and evoking a tower-like effect. A basically flat roof is outlined with scalloped bargeboard-like appendages. Casement windows on the long sides of the pavilion and a projecting gallery or balcony at its south end, bracketed on the underside and canopied by an overhanging roof, interject an Italianate feeling, which effect is heightened by the inclusion of elongated sash windows, surmounted by bracketed projecting cornices in the lower stories of the extension. Stylistically, this eclectic intrusion of Italianesque detailing into what might otherwise be taken for Steamboat Gothic makes for a hybrid, and curious blend of Mediterranean and Mississippi.

OMB No. 1024-0018

United States Department of the Interior National Park Service

National Register of Historic Places Inventory—Nomination Form

HO-141
For NPS use only
received
date entered

Continuation sheet

The Lawn
Howard County, Maryland

Item number

7

Page

4

GENERAL DESCRIPTION (Continued)

Irrespective of the style, however, the roof top pavilion is not solely decorative; it once functioned as an astronomical observatory, complete with an 8-foot diameter circular opening in its ceiling (under a shallow gabled-roof square covering) for the mounting of a telescope. Bookshelves for works on astronomy line the walls. A large wooden weather vane atop the roof serves not only as a decorative element but also gives evidence of the owner's Jeffersonian fascination with gadgetry as well; its shaft descends to the first floor parlor window where it pierces the frame at right angles and terminates in an indoor readout on a compass rose.

Apart from the Gothic treatment of the library, the south parlor contains perhaps the most significant surviving interior decor and would appear to date from the above-described extension of the wing in the early 1860's. A notable, deep plaster cornice, picture moulding and ceiling moulding enhance the elegant, large proportions of the 18' x 30' room as well as emphasize the broad and deep chimney breast. The mantelpiece, of possibly unique design, consists of a deep shelf topped by a tall, panelled backrail and supported by a pair of wooden, voluted consoles, each of which is richly carved in deep relief and capped by a fox's head. Over the arched marble fireplace opening a similarly carved boss featuring an owl's head is located as if a keystone. The hearth is of glazed tile laid in a geometric pattern and incorporating an arabesque motif. The doors of this room, as are virtually all the doors of the house, are four-panelled with broad lock rail fitted with rectangular rim locks, brass knobs, and brass keyhole escutcheons. Architraves are mitered and moulded.

II. The Outbuildings

In its heyday, The Lawn embraced an area in excess of 240 acres which afforded not only an adequate "lawn" for the principal house but also permitted the estate to be practically self-sustaining. It boasted not only fields, pastures and woods, but also barns, stables, an ice house, smoke house, tenant houses and other ancillary buildings necessary for comfortable country living in the mid-nineteenth century. Time, of course, has taken its toll of both acreage and structures, and only three of the early outbuildings survive; (and only because they were snatched from their original sites in the path of the present interstate highway system and relocated on the remaining acres of the Lawn in 1970). They consist of a barn and two tenant cottages.

A. The Barn

Resting on a modern cinder block foundation in its new location just southwest of the main house, the late 19th century barn is a rectangular frame structure covered with a gabled roof (running east-west) and intersected by a subordinate gabled roof on the northeast corner, the gable of which is dominated by a large loft door. A wide, deep shed projection (probably not original) occupies the remainder of the north elevation. Siding on the north side is a very narrow shiplap; siding on the other three sides is the vertical board and batten commonly found on 19th century barns in Howard County. A large rectangluar, gable-roofed, louvered ventilator is centered on the ridge line of the main roof.

United States Department of the Interior National Park Service

National Register of Historic Places Inventory—Nomination Form

For NPS use only received date entered

Continuation sheet

The Lawn

Howard County, Maryland

Item number

7 and 10

Page

5

GENERAL DESCRIPTION (Continued)

B. Tenant Cottage #1 (Rose Cottage)

This cottage which, stylistically, would appear to date from circa 1850, is located southeast of the main house and is one and one-half story "L"-shaped frame structure featuring five roof gables, each outlined by broad scalloped bargeboards cut in distinctive Gothic, or lancet, arch pattern. Typical mid-19th century six over six double-hung sash windows predominate. Because of the necessity to relocate the cottage, it now rests on a modern concrete foundation and is sheathed in asbestos siding. The original framing has not been disturbed. The south wing is of recent construction.

A particularly noteworthy feature is a small porch containing its own scalloped bargeboarded gable, echoing the slightly larger bargeboard gable from which the porch projects.

Considering the rather large size and extensive ornamentation of this structure, speculation concerning its original function becomes intriguing.

C. Tenant Cottage #2 (Lilac Cottage)

This is a small, mid-19th century, two story frame cottage of basically rectangular floor plan and consists of two intersecting gabled roof wings and a one-story shed roof extension. (The intermediate wing is of recent construction.) Fenestration is irregular, but typical 19th century six over six double-hung sash. Gable ends overhang generously and originally were ornamented with Gothic-arched bargeboards. Because of the necessity to relocate the structure, it also rests on a modern concrete foundation and is sheathed in asbestos siding. But the original framing is intact.

D. Other outbuildings

Also included on the property are a $\min -20$ th century pre-fabricated greenhouse, and a garage of similar date, which do not contribute to the significance of the resource.

BOUNDARY JUSTIFICATION

The Lawn is situated on the top of a high ridgeline, on the west side of the Patapsco River. The land is gently undulating and features a heavy growth of trees and shrubs. The boundaries are delineated sharply on the northeast by a hill sloping north to the Patapsco, on the northwest by the Harbor Tunnel Thruway and on the east and west by a dense, old growth of trees and shrubs which create a natural boundary between The Lawn and its neighbors.

6

HO-141

United States Department of the Interior National Park Service

National Register of Historic Places Inventory—Nomination Form

The Lawn

Continuation sheet Howard County, Maryland

Item number

For NPS use only received date entered

Page

8

HISTORY AND SUPPORT (Continued)

Dobbin built the first section of the house (1842) on a hill west of the town of Elkridge, accessibility from Baltimore having been made possible by the 1835 construction of the Thomas Viaduct and the Baltimore and Ohio Railroad (Metropolitan Branch). Within a few years several other Baltimore lawyers built their summer houses nearby causing the area to be named "Lawyer's Hill."

The resident families of Lawyers Hill became a homogenous and relatively isolated group. Diversions consisted mainly of mutual visiting, much of it at The Lawn. According to the 1914 reminiscences of one of Dobbin's daughters, Rebecca Pue Penniman, the house was the scene of perpetual activity. Mrs. Penniman's reflections add to the significance of The Lawn by creating an animated picture of its use. She wrote, "We had a very gay house and constant company - plenty of horses and carriages and everything that could add to our pleasure." Choir practice was held every Friday night at The Lawn followed by a generous supper "...which insured the attendance not only of the choir, but of some neighbors who came for the social end."

Plentiful though the luxuries may have been, life at The Lawn was not one of indolence. Judge Dobbin was a man of precision and punctuality, and he expected similar virtues in his children. Their education was conducted at home by tutors "... till they were old enough to need school training and discipline." Music lessons began as early as 5:00 a.m. Breakfast was at 6:30 a.m. year round, by candlelight if necessary. No child was ever late for this family gathering. "We were so used to it that we never felt it a hardship, but I cannot say as much for our guests."

The Civil War years saw the otherwise unified community equally divided in its sympathies. Although feelings ran high, the families were sagacious enough never to let the subject of sympathy be discussed among them — a most wise decision, which left us at the end of the war as good friends as ever." The Dobbins were apparently sympathetic to the Southern cause. A Union Regiment always encamped near The Lawn, apparently in connection with General Butler's control of the Thomas Viaduct (c. 1,000 yards away, National Register) and the railroad between Baltimore and Washington. According to Mrs. Penniman, "The (Union) soldiers from the North were rude and insolent to all suspected of Southern sympathies. They took our horses, stole our fruit and vegetables. The Western regiments were composed of much more decent men." She further describes the family's actually welcoming the possible arrival of Confederate troops.

United States Department of the Interior National Park Service

National Register of Historic Places Inventory—Nomination Form

HO-141 For NPS use only received date entered

OMB No. 1024-0018

Exp. 10-31-84

Continuation sheet

The Lawn Howard County, Maryland

Item number

Page

HISTORY AND SUPPORT (Continued)

When General Lee entered Pennsylvania a rumor reached us that a part of the army was in Maryland not far from us. Father went to meet them and Mother looked into the resources of the store room and meat house to feed the hungry men. General Ben Butler threatened to cut down all our trees to clear the way for guns, which were . . . across the (Patapsco) River, and it was proposed to move me and my two day old baby to the cellar for comparative safety. But our hopes were in vain; Gettysburg had made Maryland impossible, and our only cheer was that our trees were spared.

The re-uniting of the neighborhood in the post-war years was furthered by Judge Dobbin who, in 1869, provided land upon which to build "The Assembly Room," a community center for dances, plays, readings, etc., "a kind of neighborhood parlor," as he expressed it.

The close-knitness of the Dobbin family was not diminished as the children grew up and married. They did not move away: land was made available to them from The Lawn acreage for the building of their own cottages. (Four of these survive today.) Thus, parents, children and grandchildren were in close proximity to one another and The Lawn continued as a scene of bustling activity, remaining the focus for one large, extended family.

A. J. Downing in his The Architecture of Country Houses (1850) offers his concept of what the American "true home" of the time should be.

The beautiful, rural unostentatious, moderate home of the country gentleman, large enough to minister to all the wants, necessities and luxuries of a republican, and not too large or too luxurious to warp the life or manners of his children.

The Lawn measures up to this description.

Architecturally, The Lawn is a well-preserved example of a private residence constructed in several phases during the middle of the 19th century (c.1840-c. 1865) and reflecting the range of prevailing tastes and styles of that era. It exhibits the early Victorian fascination with the romantic and the rustic, as evidenced in Phase I (see Description). A one and onehalf story frame cottage (with a detached kitchen) nestled on a wooded nineacre site and adorned with roof finials, scalloped bargeboards and oriel window bespeaks an attempt to present a picturesque and rustic country cottage with simple ornamentation, in the highly romantic Gothic Revival style. In this, the cottage is Downing-esque, if not actually inspired by his published works, and gives evidence of the far-reaching influence of fashion on the domestic architecture of the time. This is an indication of the change from localized vernacular traditions toward a uniform, national architecture - from published sources.

United States Department of the Interior National Park Service

National Register of Historic Places Inventory—Nomination Form

HO-141
For NPS use only
received
date entered

Continuation sheet

The Lawn
Howard County, Maryland

Item number

8

Page

8

HISTORY AND SUPPORT (Continued)

The additions of Phase II (see Description) further attest to the near-universal prevailing tastes of the period. By this time, however, pretense to a diminutive cottage has been dropped; a large mass of blocks, topped by steep roofs and chimneys bespeaks the conversion from summer cottage to year-round residence, and a country house of near-villa proportions results. English rural style ornamentation, in the form of scalloped bargeboards, truncated gables, and grouped mullioned windows, continues to prevail, but with restraint. The theme continues to be Gothic, as evidenced by the interior treatment of the library. The open verandas, however, with their sapling-log posts, contribute a feeling of rural rusticity. The additions and modifications of the Phase III era (see Description) further add to the mass and decoratively contribute elements of the Italianate style (particularly in the observatory pavillion), thus adding to the eclectic nature of the total composition.

Of further architectural significance is the reflection of the owner's interests and hobbies in the building. The solid external shutters disclosing the location of the darkroom, the several protrusions forming the workshop areas, and, most strikingly of all, the astronomical observatory dominating the south elevation all make a strong statement of the owner's personality and demonstrate that form does indeed follow function. Furthermore, The Lawn possesses a very rare example of an astronomical observatory in a private residence. (No other Maryland example is known.)

United States Department of the Interior National Park Service

National Register of Historic Places Inventory—Nomination Form

For NPS use only received date entered

OMB No. 1024-0018 Exp. 10-31-84 HO-141

The Lawn

Continuation sheet Howard County, Maryland

Item number

9

Page

9

MAJOR BIBLIOGRAPHICAL REFERENCES

Andrews, Matthew Page. Tercentenary History of Maryland. 1925

Downing, A. J. <u>The Architecture of Country Houses</u>. Reprint of 1850 ed. New York: Dover, 1969.

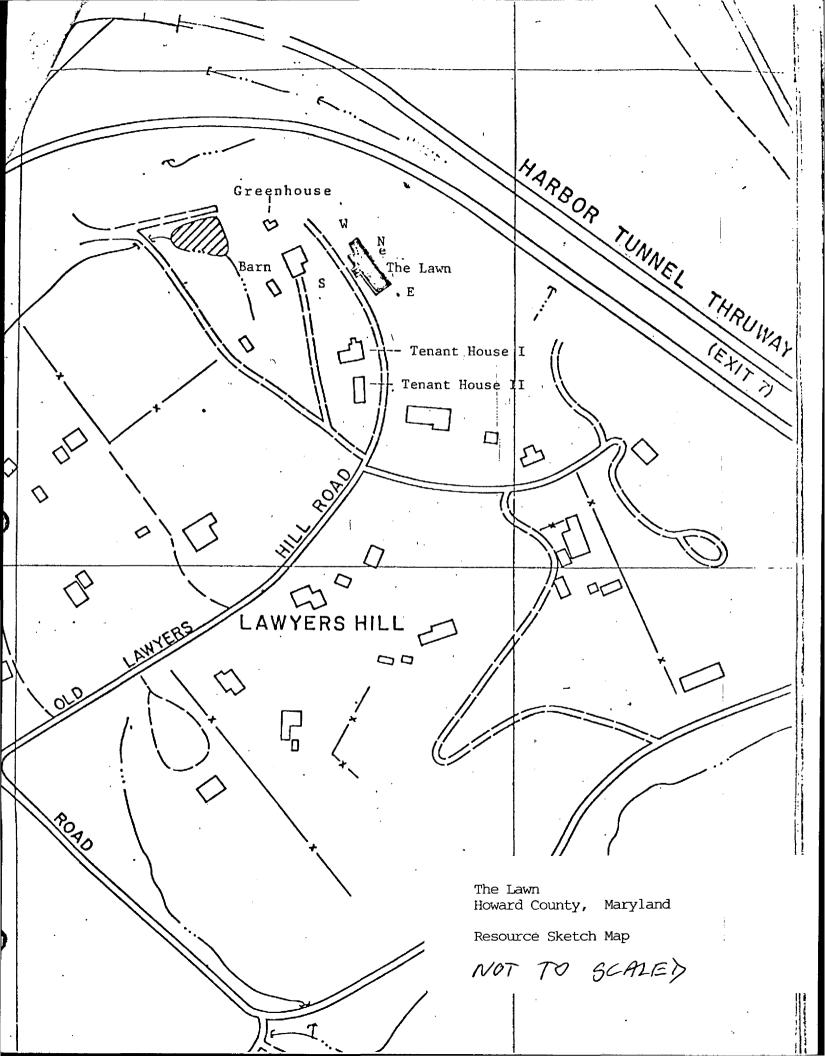
Howard County Land Records, Howard County Courthouse, Ellicott City, Maryland.

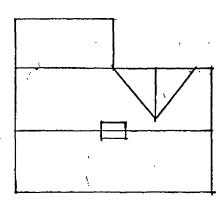
Interview with Mr. and Mrs. Joseph A. Cobb, July and August 1982.

Maryland Historical Trust Historic Sites Inventory: Howard County (HO-141), Cleora Thompson, surveyor.

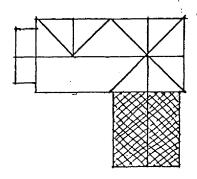
Penniman, Rebecca Pue. "The Lawn" manuscript, Mr. and Mrs. Joseph A. Cobb, April 1914, owners.

Photograph of The Lawn, c. 1850, Collection of Mr. and Mrs. Joseph Cobb, owners.

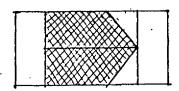




THE BARN



COTTAGE # 1



COTTAGE # 2 "Lilac"

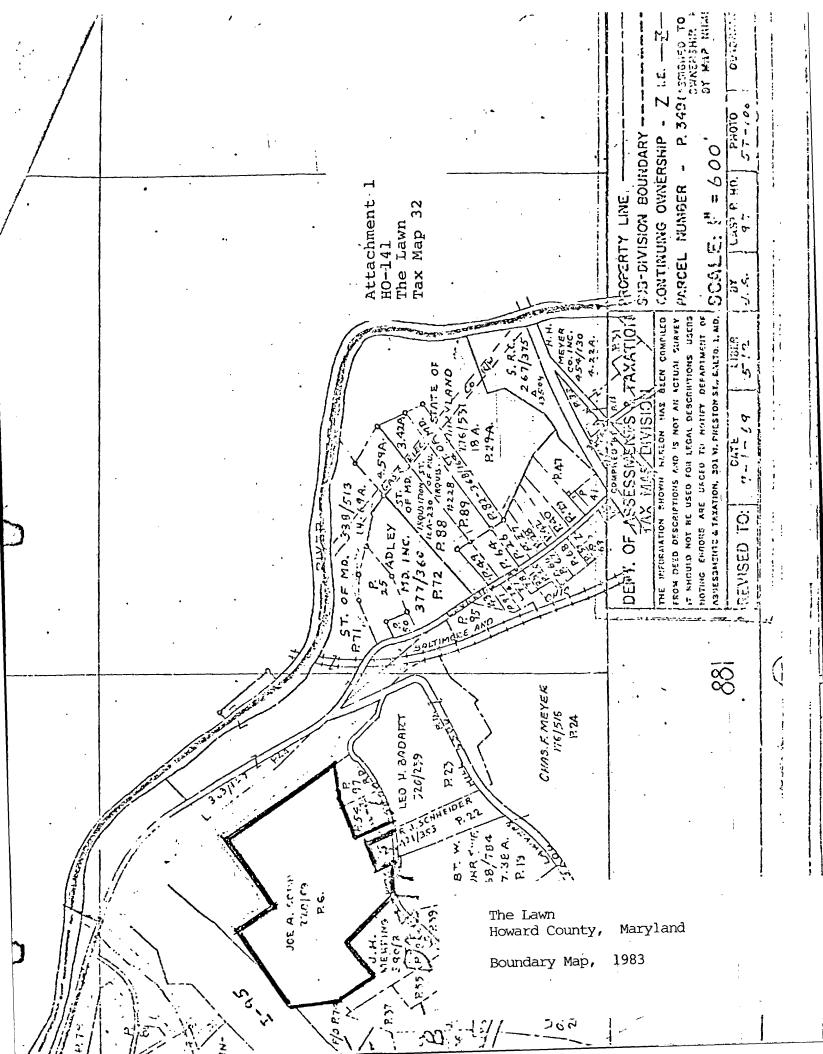
+ North

The Lawn Howard County, Maryland

Roof Plan of Outbuildings

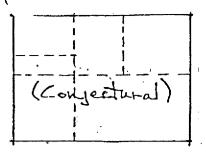
= of recent construction

Not to Scale -



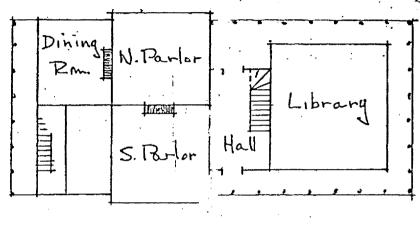
The Lawn Howard County, Maryland

Floor Plan of House

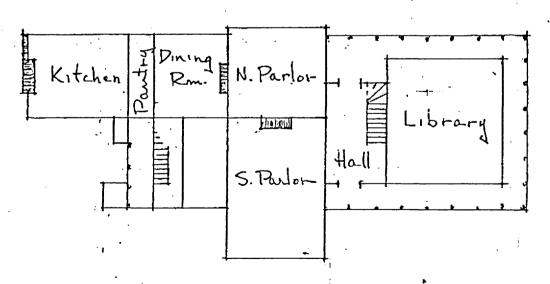


PHASE I C. 1842

North



PHASE II



PHASE III

- Not to Scale -PR