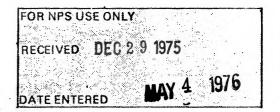


Form No. 10-301a (Pev. 10-7.)

> UNITED STATES DEPARTMENT OF THE INTERIOR NATIONAL PARK SERVICE

NATIONAL REGISTER OF HISTORIC PLACES PROPERTY PHOTOGRAPH FORM

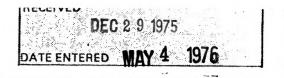


SEE INSTRUCTIONS IN HOW TO COMPLETE NATIONAL REGISTER FORMS TYPE ALL ENTRIES ENCLOSE WITH PHOTOGRAPH


II NAME				
HISTORIC				
River View				
AND/OR COMMON				
River View	and the second data was a state of the second second second state of the second s			
LOCATION	and a set			
CITY, TOWN	_X_VICINITY OF	COUNTY	STATE	
Oakley		St. Mary's	Maryland	
PHOTO REFERENCE				
PHOTO CREDIT Pamela James		DATE OF PHOTO	Nov. 1975	
NEGATIVE FILED AT Maryland His	corical Trust,	Annapolis-, Mary	land 21401	
IDENTIFICATION				ve
DESCRIBE VIEW, DIRECTION, ETC. IF DISTRICT	GIVE BUILDING NAME & S	TREET	рното NO .	
View from Northwest			1 44	



NATIONAL REGISTER OF HISTORIC PLACES PROPERTY PHOTOGRAPH FORM




		SEE INS			APLETE NATIONAL REG		
-	100 T		TYP	E ALL ENTRIES	ENCLOSE WITH PHOTO	GRAPH	
a,	NAME						
	HISTORIC	River					
	AND/OR COMM	¹⁰ River	View				
2	LOCAT	ION			ſſĸŔĸĊĨŔĿĊĸĸĊĬĸŶĊĸĊŔĸĿŔĊĊĸĬŔĸĸŔħĸĬŔŔſŢĔŎţĊŢŔġŎŢŔĸŢŔŔĸĬĬŔĬŔĬŔĸĸĿĸĸĸ		
	CITY, TOWN C	akley			St. Mary's	STATE Maryland	
3	рното	REFER	RENCE	·			
	PHOTO CREDIT				DATE OF PHOTO		
	NEGATIVE FILE	TAC	la James			Nov. 1975	
		Mary	land Hist	orical Trust	, Annapolis, Md.		
	IDENTI	FICATI	ION				
	DESCRIBE VIEW	. DIRECTION.	ETC. IF DISTRICT	GIVE BUILDING NAME &	STREET	РНОТО NO .	
	South	facade	2			2 afx	



Form No. 10-301a (Pev. 10-7.)

> UNITED STATES DEPARTMENT OF THE INTERIOR NATIONAL PARK SERVICE

NATIONAL REGISTER OF HISTORIC PLACES PROPERTY PHOTOGRAPH FORM



SEE INSTRUCTIONS IN HOW TO COMPLETE NATIONAL REGISTER FORMS TYPE ALL ENTRIES ENCLOSE WITH PHOTOGRAPH


NAME		ren : Januar e en tres sittares a disponsa di se si distante da factori di sun disponsa e un estano	-	n - mar en ver maaan en en en en en en een en een en een e
HISTORIC				
	River View			
AND/OR COMMO	River View	ana amang na ang na	annon-enn ou-maad aannaara boqooyoogaanaanayoo yadaa ayaanaa	**************************************
2 LOCATI	ON			
CITY, TOWN	Oakley	VICINITY OF	COUNTY	STATE
tala taring dalam ya dasta yang na manda manana in		St.	Mary's	Maryland
3 PHOTO	REFERENCE		-	
PHOTO CREDIT	Pamela Jam	es	DATE OF PHOTO	Nov. 1975
NEGATIVE FILED	AT Maryland H	istorical Trust, A	nnapolis, Mary	land
IDENTIF	TICATION	an agus ann ann an sun a na an ann ann an sun ann ann ann ann ann ann ann ann ann a		ann a fhair an Suinn ann ann ann ann ann an Suinneach ann ann an Suinneachanna ann ann ann ann ann ann ann ann
DESCRIBE VIEW.	DIRECTION, ETC. IF DISTR	ICT, GIVE BUILDING NAME & STREET		PHOTO NO.
View	from Northea	ast		344



Form No. 10-301a (Pev. 10-7.)

> UNITED STATES DEPARTMENT OF THE INTERIOR NATIONAL PARK SERVICE

NATIONAL REGISTER OF HISTORIC PLACES PROPERTY PHOTOGRAPH FORM



4 01 -

	SE	E INSTRUCT			<i>ATIONAL REGIST</i> E WITH PHOTOGR	
Ĵ.	NAME		NORTHIDING CONTRACTOR IN THE OWNER OF CONTRACTOR			
	HISTORIC	River V	'iew			
	AND/OR COMMON	River V	'iew			
2	LOCATION	N Dakley			COUNTY • Mary's	STATE Maryland
3	PHOTO RE	FERENC	Æ			
	PHOTO CREDIT	Pamela			DATE OF PHOTO	Nov. 1975
	NEGATIVE FILED AT	Maryland	Historical	Trust, Anna	apolis, Md.	
	IDENTIFIC	ATION	allen för den staden av första förstanden av för filmande andra efter av son son son			anna Chur Albraine, air fean a na hadhana an fairtean an tarthan an an tarthan an tarthan an tarthan an tarthan
			STRICT. GIVE BUILDING			PHOTO NO.

from Southeast, smokehouse on left and frame kitchen (c. 1800) joined to house by c. 1900 addition