

NAME: Cass Historic District LOCATION: Cass, Pocahontas County, West Virginia NOV 28 1980 PHOTO CREDIT: C. E. Turley DATE OF PHOTO: 1978 NEGATIVE FILED AT: Historic Preservation Unit, W. Va. Dept. of Culture and History, Cultural Center, Charleston, WV 25305 VIEW: "Cass Country Store" and Back Mountain. DIRECTION: Looking north PHOTO NO.: 1 SEP 12 1978

.



NAME: Cass Historic District LOCATION: Cass, Pocahontas County, West Virginia PHOTO CREDIT: C. E. Turley DATE OF PHOTO: 1978 NEGATIVE FILED AT: Historic Preservation Unit, W. Va. Dept. of Culture and History, Cultural Center, Charleston, WV 25305 VIEW: Old Hotel (Corner of Luke and Front Streets) DIRECTION: Looking northwest PHOTO NO.: 2

SEP 1 2 1978



NAME: Cass Historic District LOCATION: Cass, Pocahontas County, West Virginia PHOTO CREDIT: C. E. Turley NOV 28 1980 DATE OF PHOTO: 1978 NEGATIVE FILED AT: Historic Preservation Unit, W. Va. Dept. of Culture and History, Cultural Center, Charleston, WV 25305 VIEW: Lodge Hall (corner of Luke and Front streets) DIRECTION: Looking northwest PHOTO NO.: T3 SEP 12 1978

£



NAME: Cass Historic District LOCATION: Cass, Pocahontas County, West Virginia PHOTO CREDIT: C. E. Turley NOV 28 1980 DATE OF PHOTO: 1978 NEGATIVE FILED AT: Historic Preservation Unit, W.Va. Dept. of Culture and History, Cultural Center, Charleston, WV 25305 VIEW: Company doctor's house (class-one) DIRECTION: Looking west PHOTO NO.: 4

SEP 1.2 1978



NAME: Cass Historic District LOCATION: Cass, Pocahontas County, West Virginia PHOTO CREDIT: C. E. Turley NOV 28 1980 DATE OF PHOTO: 1978 NEGATIVE FILED AT: Historic Preservation Unit, W. Va. Dept. of Culture and History, Cultural Center, Charleston, West Virginia 25305 VIEW: Class Three house along Main Street DIRECTION: looking east PHOTO NO.: 5 SEP 12 1978



NAME: Cass Historic District LOCATION: Cass, Pocahontas County, West Virginia NOV 28 1980 PHOTO CREDIT: C. E. Turley DATE OF PHOTO: 1978 NEGATIVE FILED AT: Historic Preservation Unit, W. Va. Dept. of Culture and History, Cultural Center, Charleston, WV 25305 VIEW: Houses along Emery Street DIRECTION: Looking northwest PHOTO NO.: 6

SEP 1 2 1978



NAME: Cass Historic District LOCATION: Cass, Pocahontas County, West Virginia NOV 28 1980 PHOTO CREDIT: C. E. Turley DATE OF PHOTO: 1978 NEGATIVE FILED AT: Historic Preservation Unit, W. Va. Dept. of Culture and History, Cultural Center, Charleston, West Virginia 25305 VIEW: Rear of houses facing High Street DIRECTION Looking north PHOTO NO.: 7

SEP 12 1978



Property name: CASS ALLEY SCAPE Location: Between Main & Front Streets CASS, Pocahontas Co., W.V. Photo credit: Col. C.E. Turley Date of photo: 6-78 Negative filed at: W.V. Dept. of Culture & History Description of photo:

Dependencies - coal And wood sheds FEB 1 2 1979 Direction of photo: Looking northeast from Emory St.

> РНОТО 8 0F 20



Property name: CASS STREET SCAPE Location: MAIN ST. , CASS, POCAHONTAS CO., W.V. Photo credit: Col. C.E. TURLEY Date of photo: 6-78 NOV 28 198 Negative filed at: W.V. Dept. of Culture & History Description of photo: CLASS Three & Two houses FEB 1 2 1979 Direction of photo: LOOKING NORTHWEST

РНОТО 9 07 20



Property name: Class Three House Model # 320 Location: Spruce (High) Street, Cass, Pocahentas County, W.V. Photo credit: C.E. Turley Date of photo: 6/78 NOV 28 19 NOV 28 1980 Negative filed at: W.V. Dept. of Culture and History Description of photo: FE FEB 1 2 1979 STREET SCENE; Typical "Company" frame houses at Cass; BOARD SIDEWALK.

Direction of photo: Looking East, SouthEAST

PHOTO 10 of 20



Property name: CASS STREETSCAPE Location: LUKE ST., CASS, Pocahontas Co., W.V. Photo credit: Col. C.E. TURLEY NOV 28 1980 Date of photo: 6-78 Negative filed at: W.V. Dept. of Culture & History Description of photo: FEB 1 2 1979 VIEW OF LUKE ST. , a cross ST. FOR Three N.-S. STREETS. VIEW OF SHADE TREES AND CASS TOWN HALL (Middle ground, left.). Direction of Photo: LOOKING NOPTH (1007 FROM LOOKING NORTH (LUKE-FRONT

PHOTO 11 9 20



Property name: CASS STREET SCAPE Location: SPRUCE (HIGH ST.), CASS, POCAHONTAS. Co., W.V. Photo-credit: Col. C.E. TuRLEY Date of photo: 6-78 Negative filed at: NOV 28 198 W.V. Dept. of Culture & History Description of photo:

COMPANY HOUSES, VACANT And Occupied, poor to fair condition. FEB 1 2 1979

Direction of photo: LOOKING NORTHEAST FROM COENER OF SPRUCE & EMORY

> Рното 12 У 20



Property name: CASS STREETSCAPE , CASS , Location: Pocahontas Co., W.V. MAIN STREET Photo credit: 6-78 NOV 28 1980 Date of photo: Col. C.E. TURLEY Negative filed at: W.V. Dept: of Culture & History Description of photo: FEB 1 2 1979 CLASS Three Hauses showing EXTERIOR Deterioration of vacant properties.

Direction of photo: Looking northwest from Main ST.

> рното 13 4 20



Property name: KANE GENERAL STORE, Location: MAIN ST., CASS, POCAHONTAS CO., W.V. Photo credit: COL. C.E. TURLEY Date of photo: 6-78 Negative filed at: W.V. Dept. of Culture & History Description of photo:

FRAME BLOGS. with "Boomtown" fronts.

FEB 1 2 1979

Direction of photo: LOOKING South FROM MAIN ST.

> PHOTO 14 of 20



Property name: CASS STREET SCAPE Location: SITE OF THREE BURNED HOUSES Photo credit: COL. C.E. TURLEY NOV 28 Date of photo: 6-78 Negative filed at: W.V. Dept. of Culture & History Description of photo: VIEW OF CASS LOOKING EAST FROM SPRUCE STREET. FEB 1 2 1979 Direction of photo:

PHOTO 15 \$ 20



Property name: CASS CLASS | Houses, CASS, Location: POCAHONTAS CO., W.Y. CO. PD. #1, CASS. Photo credit: Col. C.E. TURCEY FEB 1 2 1979 Date of photo: 6-78 Negative filed at: W.V. Dept. of Culture & History Description of photo: VIEW OF REAR OF TWO CLASS # 1 houses ALONG RD. # 1; NO STREET AT THEIR

Direction of photo: LOOKING NORTHEAST FROM. CO. RD #1, CASS. W.V.

FRONTS


РНОТО 16 4 20



Property name: CASS STREET SCAPE Location: MAIN ST., CASS, POCAHONTAS CO., W.V. Photo credit: Col. C.E. TURLEY Date of photo: G-78 NOV 28 1980 Negative filed at: W.V. Dept. of Culture & History FEB 12 197 Description of photo:

View of row of company houses showing condition of "German" siding. After 75 years, the wood is in good condition, though repair is obviously needed. Direction of photo: Looking Northeast

> PHOTO 17 07 20




Property name: CASS STREET SCAPE Location: SPRUCE(HIGH) ST., CASS, POCAHONTAS Ca, W.V. Photo credit: Col. C.E. TURLEY Date of photo: 6-78 NOV 28 1980 Negative filed at:

W.V. Dept. of Culture & History Description of photo:

FRAME CHURCH, SPRUCE ST.

FEB 1 2 1979

Direction of photo: LOOKING SOUTHEAST



Property name: GREENBRIER RIVER BRIDGE Location: County PD.#7, CASS, POCAHONTAS CO., W.V. Photo credit: Col. C.E. TURLEY NOV 28 1980 Date of photo: 6-78 Negative filed at: W.Y. Dept. of Culture & History Description of photo:

SIDE ELEY. AND VILLAGE STORES Beyond FEB 1 2 1979

Direction of photo: LOOKING EAST

Рното 19 4 20



Property name: CASS STREET SCAPE

Location: MAIN ST. CASS, POCAHONTAS CO., W.V. Photo credit: Col. C.E. TURLEY FEB 1 2 1979 Date of photo: 6-78 Negative filed at:

W. V. DEPT. OF CULTURE AND HISTORY Description of photo:

> YIEW OF PRIVATELY OWNED CLASS-TWO HOUSE WITH EARLY PRONT PORCH UPPER TIER ADDITION.

Direction of Photo: LOOKING NORTH FAST

PHOTO 20 0420



Property name: Cass Historic District Location: Cass, Pocahontas County Photo credit: James E. Harding Date of photo: Sept. 1979 Negative filed at: Dept. of Culture and History, Charleston, WV Description of photo: From Front Street Toward wooded hillsides in cluded in district, The timber on These hills the reason for the Town. JAN 291980

Direction of photo: Looking weet

1270-001


Property name: Cass Historic District Location: Cass, Pocahontas County NOV 28 1999 Photo credit: James E. Harding Date of photo: Sept. 1979 Negative filed at: HPU, Dept. of Culture and History, Charleston, WV Description of photo: Deer Creek houses JAN 29 1980

Direction of Photo: Looking northeast



Property name: Cass Historic District Location: Cass, Pocahontas County NOV 28 1980 Photo credit: James E. Harding Date of photo: Sept. 1979 Negative filed at: HPU, Dept. of Culture and History, Charleston, WV Description of photo: Noncanforming infrusion #(2) at Main and "H" streets JAN 29 1980

Direction of photo: Losking northwest



Property name: Cass Historic District Location: Cass, Pocahontas County NOV 28 1980 Photo credit: James E. Harding Date of photo: Sept. 1979 Negative filed at: HPU, Dept. of Culture and History, Charleston, WV Description of photo: Nencenforming infrusion #(3) on "A" Street JAN 291980

Direction of photo: Looking northwest




Property name: Cass Historic District (8) Location: Cass, Pocahontas County NOV 28 1980 Photo credit: James E. Harding Date of photo: Sept. 1979 Negative filed at: HPU, Dept. of Culture and History, Charleston, WV Description of photo: Nencenforming infractions #(4) (right forground), (3), (6) and (8)(left). JAN 29 1980

Direction of Photo: Looking southeast



Property name: Cass Historic District Cass. Pocahontas County Location: Photo credit: James E. Harding Date of photo: Sept. 1979 Negative filed at: HPU, Dept. of Culture and History, Charleston, WV Description of photo: Class Three houses on north side of Main Street east from Emery Street. (That on the lefthas been "restored" by W. U. Dept. of Natural Resources) JAN 29 1980 Direction of photo: Looking north



Property name: Cass Historic District Location: Cass, Pocahontas County NOV 28 1980 Photo credit: James E. Harding Date of photo: Sept. 1979. Negative filed at: Dept. of Culture & History Historic Preservation Unit, The Cultural Cente Capitol Complex, Charleston, WV 25305 Description of photo: Nonconforming intrusion #(7) along County Route 7 JAN 29 1980 Direction of photo: Losking south