

Name Paul Family Residence, Mill, and Outbuildings

Location Paul's Mill Road, Woodford County, Kentucky Photographer Stanley Hensley JUL 2 2 1980

Date Taken <u>May 1980</u>

Negative Location Lynn Cravens, Architect, 314 Old East Vine St., Lexington, Ky.

View Photo 1-The house in its setting from the north-East approach with the modern stone garage at the right; East Fork of Clear Creek off to the left.



Name Paul Family Residence, Mill, and Outbuildings

Location Paul's Mill Road, Woodford County, Kentucky

Photographer Stanley Hensley ____

JUL 2 2 1980

Date Taken May 1980

Negative Location Lynn Cravens, Architect, 314 Old East Vine St., Lexington, Ky.
View Photo 2-The house from the northwest with the former slave quarters in the center masking the <u>open courtyard at the rear of the house between</u> the original ell at the left, with the master

suite (rebuilt from a smokehouse) at the right.



The Kentucky Heritage Commission Complex Name _____Paul Family Residence, Mill, and Outbuildings Location Paul's Mill Road, Woodford County, Kentucky Photographer <u>Stanley Hensley</u> AUL 2 2 1980 Date Taken May 1980 Negative Location _____ Lynn Cravens, Architect, 314 Old East Vine St., Lexington, Ky. View Photo 4-Front (east) entrance:



The Kentucky Heritage Commission Complet Name Paul Famil Residence, Mill, and Outbuildings

Location Paul's Mill Road, Woodford County, Kentucky

Photographer <u>Stanley Hensley</u>

Date Taken May 1980 - JUL 2 2 1990

Negative Location Lynn Cravens, Architect, 314 01d East Vine St., Lexington, Ky. View Photo 5-Mantel and cupboards on south wall of south parlor; note repainted original stencils under chair-rail.



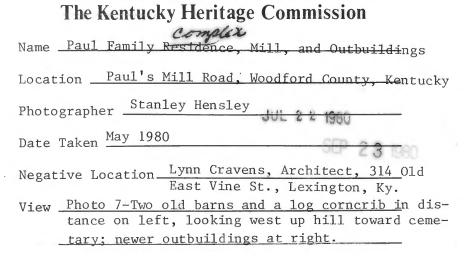


Location _____ Paul's Mill Road, Woodford County, Kentucky

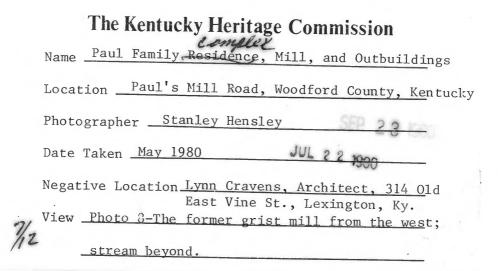
Photographer <u>Stanley Hensley</u> JUL 3-2 500 Date Taken <u>May 1980</u>

Negative Location Lynn Cravens, Architect, 314 Old East Vine St., Lexington, Ky. View Photo 6- Former slave quarters behind the house from the southeast.












Name Paul Family Residence, Mill, and Outbuildings

Location <u>Paul's Mill Road, Woodford County, Ken</u>tucky Photographer <u>Stanley Hensley</u> <u>23</u> JUL 2 2 1980 Date Taken <u>May 1980</u>

Negative Location Lynn Cravens, Architect, 314 Old East Vine St., Lexington, Kentucky View Photo 9-The mill from the southeast, showing former machinery in foreground.



The Kentucky Heritage Commission Complex Name Paul Family Residence, Mill, and Outbuildings Location Paul's Mill Road, Woodford County, Kentucky Photographer <u>Stanley Hensley</u> JUL 2 2 1980 P 23 1990 Date Taken May 1980 Negative Location Lynn Cravens, Architect, 314 01d East Vine St., Lexington, Kentucky View Photo 10-The mill from the northwest, with remains of mill race in foreground; the wheel was probably at the left along the north wall.



Name Paul Family Residence, Mill, and Outbuildings

Location Paul's Mill Road, Woodford County, Kentucky

Photographer Stanley Hensley JUL 2 2 1990

Date Taken <u>May 1980</u>

Negative Location Lynn Cravens, Architect, 314 Old East Vine St., Lexington, Ky. View Photo 11-Remains of wooden mill machinery at the north end of the lower stories; hugh polygonal wood shaft upright at left; millstones barely visible at bottom, left and right. The axle of

the mill wheel may have extended through the n/2 opening at lower left.



The Kentucky Heritage Commission complex Name Paul Family Residence, Mill, and Outbuildings Location ____Paul's Mill Road, Woodford County, Kentucky Photographer <u>Stanley</u> Hensley Date Taken May 1980 Negative Location Lynn Cravens, Architect, 314 01d East Vine Street, Lexington, Ky. View Photo 12-Intact smaller machinery on third level under roof, looking northwest.



Name Paul Family Residence, Mill, and Outbuildings

Location _____ Rentucky Kentucky

Photographer <u>Stanley Hensley</u> JUL 2:2 1990

Date Taken May 1980

Negative Location Lynn Cravens, Architect, 314 Old East Vine St., Lexington, Ky. View Photo 3-The original main block of the house

from the northeast.