

## 02086 3211-1-15 HQFH 76 FAC ENG DIR 17 May 76 Brown Field Parking Lot, Construction

on parking lot, and the Fort Huachuca

Photo by: Harless Av. Div. Phtoo Branch Ft. Huachuca, Az.

Reservoir.



## 02086 3211-1-15 HQFH 76 FAC ENG DIR 17 May 76

Brown Field Parking Lot, Construction on parking lot, and the Fort Huachuca Reservoir.

Photo by: Harless Av. Div. Phtoo Branch Ft. Huachuca, Az.



## 02036 3211-1-15 17 May 76 FAC ENG DIR Brown Field Parking Lot, Construction on parking lot, and the Fort Huachuca

HQFH 76

Photo by; Harless Av. Div. Phtoo Branch Ft. Huachuca, Az.


Reservoir.



#### HOFH 76 FAC ENG DIR 17 May 76 Brown Field Parking Lot, Construction on parking lot, and the Fort Huachuca Reservoir.

02086 3211-1-15

Photo by: Harless Av. Div. Phtoo Branch Pt. Huachuca, Az.



#### 02086 3211-1-15 HQFH 76 FAC ENG DIR 17 May 76 Brown Field Parking Lot, Construction on parking lot, and the Fort Huachuca Reservoir.

Photo by: Harless Av. Div. Phtoo Branch Ft. Huachuca, Az.



# 02086 3211-1-15 HQFH 76 FAC ENG DIR 17 May 76 Brown Field Parking Lot, Construction on parking lot, and the Fort Huachuca

Photo by: Harless Av. Div. Phtoo Branch Ft. Huachuca. Az.

Reservoir.



## O2086 3211-1-15 HQFH 76 FAC ENG DIR 17 May 76 Brown Field Parking Lot, Construction on parking lot, and the Fort Huachuca Reservoir.

Photo by: Harless Av. Div. Phtoo Branch Ft. Huachuca, Az.



#### 02086 3211-1-15 HOFH 76 FAC ENG DIR 17 May 76 Brown Field Parking Lot, Construction on parking lot, and the Fort Huachuca Reservoir. Photo by: Harless

Av. Div. Phtoo Branch Ft. Huachuca, Az.



#### 02086 3211-1-15 HOFH 76 17 May 76 FAC ENG DIR Brown Field Parking Lot, Construction on parking lot, and the Fott Huachuca Reservoir.

Photo by: Harless Av. Div. Phtoo Branch Ft. Huachuca, Az.



02086 3211-1-15 HQFH 76
FAC ENG DIR 17 May 76
Brown Field Parking Lot, Construction on parking lot, and the Fort Huachuca

Photo by: Harless Av. Div. Phtoo Branch Pt. Huschuca, Az.

Reservoir.



## 02086 3211-1-15 HOFH 76 FAC ENG DIR 17 May 76 Brown Field Parking Lot, Construction on parking lot, and the Fort Huachuca Reservoir. Photo by; Harless Av. Div. Phtoo Branch

Ft. Huachuca, Az.




## 02086 3211-1-15 HOFH 76 17 May 76 FAC ENG DIR Brown Field Parking Lot, Construction on parking lot, and the Fort Huachuca Reservoir. Photo by: Harless

Av. Div. Phtoo Branch Ft. Huachuca, Az.



Double Barracks building, rear view, Fort Huachuca, Arizona, in the 1890's. Quartermaster's Photo Album.

National Archives.



Fort Huachuca, Arizona Territory 1886--The Fourth Cavalry Band at attention on parade ground of fort.

Please return to: Robert G. Ferris, Editor Division of History

National Park Service 1100 L Street, NW. Room 4122 Washington, D.C. 20005



General view looking northward at Fort Huachuca. Arizona, in the 1890's. Double barracks building on


Quartermaster's Photo Album. National Archives.



BARRACKS.

Fost Anasma, amona C. 1898-1900 03 forth, eps Administration Building Old Beldg. No. 17, built in 1883, Frame-\$6, 293.00. old Bedg. No. 18. Completed in 1883. adobe - # 6.712.

o so



Form No. 10-301a (Rev. 10-74)

UNITED STATES DEPARTMENT OF THE INTERIOR
NATIONAL PARK SERVICE

## NATIONAL REGISTER OF HISTORIC PLACES PROPERTY PHOTOGRAPH FORM

FOR NPS USE ONLY

RECIEVED

DATE ENTERED

SEE INSTRUCTIONS IN HOW TO COMPLETE NATIONAL REGISTER FORMS

TYPE ALL ENTRIES -- ENCLOSE WITH PHOTOGRAPH

## 1 NAME

HISTORIC

Fort Huachuca

AND/OR COMMON

Fort Huachuca

## 2 LOCATION

CITY, TOWN

Fort Huachuca VICINITY OF

STATE

Arizona County Cochise

## 3 PHOTO REFERENCE

PHOTO CREDIT

George R. Adams, AASLH

DATE OF PHOTO October 1975

NEGATIVE FILED AT Historic Sites Survey, NPS

## **IDENTIFICATION**

DESCRIBE VIEW, DIRECTION, ETC. IF DISTRICT, GIVE BUILDING NAME & STREET

PHOTO NO.

"Old Post Area" View to northwest showing portion of Officers' Row; and beyond, the parade ground; and 892.454 Barracks 22208, 22214, 22216, and 22320.



Form No. 10-301a (Rev. 10-74)

UNITED STATES DEPARTMENT OF THE INTERIOR NATIONAL PARK SERVICE

# NATIONAL REGISTER OF HISTORIC PLACES PROPERTY PHOTOGRAPH FORM

FOR NPS USE ONLY
RECEIVED

DATE ENTERED

SEE INSTRUCTIONS IN HOW TO COMPLETE NATIONAL REGISTER FORMS

TYPE ALL ENTRIES -- ENCLOSE WITH PHOTOGRAPH

1 NAME

HISTORIC

Fort Huachuca

AND/OR COMMON

Fort Huachuca

2 LOCATION

CITY, TOWN

Fort Huachuca

COUNTY

DATE OF PHOTO

STATE

October 1975

Cochise

Arizona

3 PHOTO REFERENCE

PHOTO CREDIT

Robert W. Green

Sierra Vista, Arizona

**NEGATIVE FILED AT** 

Historic Sites Survey, NPS

4. IDENTIFICATION

DESCRIBE VIEW, DIRECTION, ETC. IF DISTRICT, GIVE BUILDING NAME & STREET

**РНОТО NO.** 5

Barracks 41412-41421. Front or southeast facade.

INT: 2983-75



## UNITED STATES DEPARTMENT OF THE INTERIOR NATIONAL PARK SERVICE

# NATIONAL REGISTER OF HISTORIC PLACES PROPERTY PHOTOGRAPH FORM

FOR NPS USE ONLY
RECIEVED
DATE ENTERED

SEE INSTRUCTIONS IN HOW TO COMPLETE NATIONAL REGISTER FORMS

TYPE ALL ENTRIES -- ENCLOSE WITH PHOTOGRAPH

1 NAME

HISTORIC

Fort Huachuca

AND/OR COMMON

Fort Huachuca

Fort Huachuca

2 LOCATION

CITY, TOWN

\_\_\_\_VICINITY OF

STATE

Arizona

Cochise

3 PHOTO REFERENCE

PHOTO CREDIT

Robert W. Green, Sierra Vista, Arizona

DATE OF PHOTO

October 1975

**NEGATIVE FILED AT** 

Historic Sites Survey, NPS

4. IDENTIFICATION

DESCRIBE VIEW, DIRECTION, ETC. IF DISTRICT, GIVE BUILDING NAME & STREET

РНОТО NO.

Barracks 22216 and 22320. Front or southeast facade.

GPO 892-454



## UNITED STATES DEPARTMENT OF THE INTERIOR NATIONAL PARK SERVICE

# NATIONAL REGISTER OF HISTORIC PLACES PROPERTY PHOTOGRAPH FORM

FOR NPS USE ONLY
RECIEVED

DATE ENTERED

SEE INSTRUCTIONS IN HOW TO COMPLETE NATIONAL REGISTER FORMS

TYPE ALL ENTRIES -- ENCLOSE WITH PHOTOGRAPH

## 1 NAME

HISTORIC

Fort Huachuca

AND/OR COMMON

Fort Huachuca

Fort Huachuca

## 2 LOCATION

CITY, TOWN

\_\_\_VICINITY OF

STATE

COUNTY

Cochise

## 3 PHOTO REFERENCE

PHOTO CREDIT

George R. Adams, AASLH

DATE OF PHOTO October 1975

Arizona

NEGATIVE FILED AT

Historic Sites Survey, NPS


## 4 IDENTIFICATION

DESCRIBE VIEW, DIRECTION, ETC. IF DISTRICT, GIVE BUILDING NAME & STREET

PHOTO NO. 2

Crook House. Officers' Quarters 22120. Front and southwest side.

GPO 892-454



Form No. 10-301a (Rev. 10-74)

## UNITED STATES DEPARTMENT OF THE INTERIOR NATIONAL PARK SERVICE

## NATIONAL REGISTER OF HISTORIC PLACES PROPERTY PHOTOGRAPH FORM

FOR NPS USE ONLY

RECIEVED

DATE ENTERED

## SEE INSTRUCTIONS IN HOW TO COMPLETE NATIONAL REGISTER FORMS TYPE ALL ENTRIES -- ENCLOSE WITH PHOTOGRAPH

## 1 NAME

HISTORIC

Fort Huachuca

AND/OR COMMON

Fort Huachuca

## 2 LOCATION

CITY, TOWN

Fort Huachuca \_\_\_\_VICINITY OF

STATE Arizona

Cochise

## **3 PHOTO REFERENCE**

PHOTO CREDIT

George R. Adams, AASLH

DATE OF PHOTO

October 1975

**NEGATIVE FILED AT** 

Historic Sites Survey, NPS

## 4 IDENTIFICATION

DESCRIBE VIEW, DIRECTION, ETC. IF DISTRICT, GIVE BUILDING NAME & STREET

PHOTO NO.

Bernard House. Officers' Quarters 22116. Southwest side and rear.

GPO 892-454

3