UNITED STATES DEPARTMENT OF THE INTERIOR NATIONAL PARK SERVICE

NATIONAL REGISTER OF HISTORIC PLACES INVENTORY -- NOMINATION FORM

H0688231

RECEIVED NOV 2 0 1978

DATE ENTERED

JAN 8 1979

	•			•		
SEE	INSTRUCTIONS IN HOW 7 TYPE ALL ENTRIES			5		
1 NAME	TITE ALL ENTRIES	COMIT LETE ATTEICAL	SEE SECTIONS			
HISTORIC Page Furni	tura Pudldina					
AND/OR COMMON	ture Building		· · · · · · · · · · · · · · · · · · ·			
2 LOCATIO	N					
STREET & NUMBER						
142-150 Mi	142-150 Mitchell Street			NOT FOR PUBLICATION		
CITY, TOWN	CITY, TOWN		CONGRESSIONAL DISTRICT			
Atlanta	-	. VICINITY OF	5th - Wyche F			
STATE		CODE 13	COUNTY Fulton	CODE 121		
Georgia	CATTONI	19	ruiton	121		
3 CLASSIFI	LATION					
CATEGORY	OWNERSHIP	STATUS	PRESI	ENTUSE		
DISTRICT	PUBLIC	X_OCCUPIED	AGRICULTURE	MUSEUM		
X_BUILDING(S)	X.PRIVATE	UNOCCUPIED	X COMMERCIAL	PARK		
STRUCTURE	вотн	WORK IN PROGRESS	EDUCATIONAL	PRIVATE RESIDENC		
SITE	PUBLIC ACQUISITION	ACCESSIBLE	ENTERTAINMENT	RELIGIOUS		
OBJECT	IN PROCESS	YES: RESTRICTED	GOVERNMENT	SCIENTIFIC		
	BEING CONSIDERED	X_YES: UNRESTRICTED	INDUSTRIAL	_TRANSPORTATION		
		NO	MILITARY	OTHER:		
4 OWNER O	F PROPERTY	· · · · · · · · · · · · · · · · · · ·	· · · · · · · · · · · · · · · · · · ·			
NAME				\checkmark		
James With	erspoon					
STREET & NUMBER						
150 Mitche	ll Street					
CITY, TOWN			STATE			
Atlanta		VICINITY OF	Georgia			
5 LOCATIO	N OF LEGAL DESCR	RIPTION				
COURTHOUSE,						
REGISTRY OF DEEDS	SETC. Fulton County Cou	ırthouse				
STREET & NUMBER						
	Street, S. W.					
CITY, TOWN			STATE			
Atlanta	· · · · · · · · · · · · · · · · · · ·		Georgia			
6 REPRESE	NTATION IN EXIST	ING SURVEYS				
TÎTLE	•					
	ral Survey of Fulton Co	ounty				
DATE			¥			
May 1976		FEDERAL	STATE _COUNTY _LOCAL			
DEPOSITORY FOR SURVEY RECORDS	Historic Preservation	Section, Departmen	nt of Natural Resou	rces		
CITY, TOWN		ي سديون	STATE			
Atlanta			Georgia			



CONDITION

CHECK ONE

CHECK ONE

__EXCELLENT X_GOOD

__FAIR

__DETERIORATED

__UNEXPOSED

__UNALTERED

X_ORIGINAL SITE
__MOVED DATE_____

DESCRIBE THE PRESENT AND ORIGINAL (IF KNOWN) PHYSICAL APPEARANCE

The present structure is, in actuality, two buildings. The west section was built in the late 1890's and the east section was built in 1924. The west section contains four levels and a basement; the east section contains three levels.

The facade unifies both buildings. It is done in the Commercial Style of the early 1900's. It is characterized by a vertical rhythm of pilasters with arches connecting the capitals. The rhythm is interrupted only at the joint of the two buildings and in the spacing between the pilasters of the west section and the closer spacing of the east section.

In the early 1950's, the first level was remodeled. It is now finished in aluminum siding and large panes of glazing.

Details of the facade are in fair condition, which restoration can revive. The cornice consists of terra cotta moldings and an inverted pyramidal design in brick. Gargoyles of lion heads are placed at the apex of the pyramids. The terra cotta arches are detailed with Roman ovulo of an egg and dart pattern. The arches on the west section have a greater depth than those of the east section. The capitals contain terra cotta molding trim of a triple acanthus leaf on the lower portion of the egg and dart molding on the upper portion.

In 1924, part of the renovation scheme included the removal of the northwest corner and replacing it with an angled section which extends the full height of the building. In this section, the arch at the top of the pilasters is elliptical rather than circular, as in all other arches. The rear of the building shows the brick work as it was originally built. The only modifications are the brick sealing of windows on the first level and in the area of the shaft of the freight elevator, which was installed in 1950.

The interior is basically the original structure. The first and second floors have undergone some renovation due to a fire in 1913. The central stairway was removed and replaced by an elevator in 1912. The original elevator is still in operation. The original structural elements are exposed in the basement and top floor levels.

8 SIGNIFICANCE

AREAS OF SIGNIFICANCE -- CHECK AND JUSTIFY BELOW

PREHISTORIC	ARCHEOLOGY-PREHISTORIC	COMMUNITY PLANNING	LANDSCAPE ARCHITECTURE	RELIGION
1400-1499	ARCHEOLOGY-HISTORIC	CONSERVATION	LAW	SCIENCE
1500-1599	AGRICULTURE	ECONOMICS	LITERATURE	SCULPTURE
1600-1699	XARCHITECTURE	EDUCATION	MILITARY	_SOCIAL/HUMANITARIAN
1700-1799	ART	ENGINEERING	MUSIC	THEATER
X_1800-1899	COMMERCE	EXPLORATION/SETTLEMENT	PHILOSOPHY	_TRANSPORTATION
<u>X</u> _1900-	COMMUNICATIONS	INDUSTRY	POLITICS/GOVERNMENT	X_OTHER (SPECIFY)
		INVENTION	× C	History

SPECIFIC DATES

1898-1899

BUILDER/ARCHITECT

A. Ten Eyck Brown

STATEMENT OF SIGNIFICANCE

The Bass Furniture Building is significant to both the architectural and historic development of Atlanta. Architect A. Ten Eyck Brown was commissioned to build the east section and design the facade for the east and west section. It is located in an area that, for a century, was considered the social and commercial center for the city; its history and development reflect the growth and change of the City of Atlanta.

In the area below Mitchell Street from Whitehall (Peachtree) to McDaniel Street, between 1837-1864, small shopkeepers lived above their shops, saloons, boarding houses, blacksmith shops, etc. This was a commercial center with grain dealers, machine shops, wagon yard, churches and residences. The original building on 146-150 Mitchell Street served as both shop and residence for its owner in 1854. When Federal forces captured the city in 1864, this structure was one of those burned by Sherman. In 1871, the first free streetcar line ran down Mitchell Street to McPherson Barracks, which provided opportunities for revived commercial development in this area. This area, known as the Old Terminal District, was the city's chief retail shopping area by 1880.

In 1883, Henry C. Sawtell purchased the property "known as house and lot on the East side of Whitehall Street Number One Hundred and eighty" from the estate of John Broad. On April 1, 1892, Sawtell sold the Mitchell Street tract to A. K. Hawkes. Although there appears to have been a house and/or commercial building on the site when he bought it, Hawkes built the present structure in about 1898. In this structure, Hawkes operated a feed and grain store.

In 1906, the store front was remodeled. The May 8, 1908, fire in the Terminal District caused damages in Hawkes' store, which were repaired in 1909. About this time, it housed a publishing company, a boarding house, a millinery shop and the Southern Bell Telephone and Telegraph Warehouse. Apparently a dry goods store in 1913, the extant structure suffered extensive fire damage that year. In 1912, the central stairwell had been removed and an interior elevator installed. The building was largely restored following the fire; the first and second floor levels were completely rebuilt while the basement and top floor required only minor repairs.

9 MAJOR BIBLIOGR	APHICAL REFER	ENCES		
Atlanta and Environs. Historical Publishing Toombs, Amisano and Wel Interview with James Wa Fulton County Deeds and "Historic Preservation"	g Company (New York, lls Report (Atlanta, Witherspoon, May 2 l Mortgages.	1954). 1975). 2, 1977.		
Institute of Technolo		ember 2, 1975, Cit	y Planning Dep	artment, Georgia
10 GEOGRAPHICAL I				
ACREAGE OF NOMINATED PROPER		'2 acre		
QUADRANGLE NAME North	west Atlanta	QUA	DRANGLE SCALE 1	:24000
A 1 1 7 7 4 1 1 5 1 4 1 0 2 0 0 0 0 0 0 0 0 0 0 0 0 0 0 0 0 0	3,7,3,8,3,4,0 NORTHING	B	NORTHIN	G G
E		F	بابا لب	
G VERBAL BOUNDARY DESCR	IPTION	н	ناتا لند	
See Continuation Sheet	Maria d	:		nizet e e
LIST ALL STATES AND	COUNTIES FOR PROPERTIE	ES OVERLAPPING STATE	OR COUNTY BOUND	DARIES
STATE	CODE.	COUNTY		CODE
STATE	CODE	COUNTY		CODE
11 FORM PREPARED NAME/TITLE Christopher Morton R. McInvale, Cor	R. Sherry, Student,	-		y;
Historic Preservation S	Section	Л	une 6, 1977	
STREET & NUMBER	0001011		TELEPHONE	
270 Washington Street,	S. W.		404) 656-2840	
CITY OR TOWN Atlanta		G	eorgia:30334	Ambaja a sa
	DDECEDVATION			
12 STATE HISTORIC	FRESER VALION JATED SIGNIFICANCE OF T			1 1 \$1 L
NATIONAL	STATE		LOCAL X	
As the designated State Historic P hereby nominate this property for criteria and procedures set forth by	inclusion in the National Re			
STATE HISTORIC PRESERVATION OF	FICER SIGNATURE	interth T.	Low	
TITLE Acting State His	Eliz toric Preservation	beth A. Lyon	DATE // //.	5/78
TOR NPS USE ONLY I HEREBY CERTIFY THAT THIS			TER	-71
1 Mark	alle-		DATE / 8	79
ATTEST: KEEP R OF THE MATION A	REGISTER -		DATE	5 15'
-CHEF OF REGISTRATION		_		

UNITED STATES DEPARTMENT OF THE INTERIOR NATIONAL PARK SERVICE

NATIONAL REGISTER OF HISTORIC PLACES INVENTORY -- NOMINATION FORM



CONTINUATION SHEET Significance ITEM NUMBER 8 PAGE 2

J. G. Sterchi purchased the property in the early part of 1919 and used the building as one of a chain of furniture stores he had established. In 1924, Sterchi Furniture Company commissioned A. Ten Eyck Brown to design a new structure adjacent to the old one and remodel the old to give the new four-story structure a unified facade. Brown had begun the practice of architecture in Atlanta in 1907 and had designed the Edwin P. Ansley Realty Trust Company Building on Luckie and Forsyth Streets (1910); the Fulton County Courthouse (1911); Atlanta's Arcade Building on Peachtree and Broad Streets (1916); the Criterion Theater on Peachtree (1916); the Federal Reserve Bank Building (1918); the Transportation (Western Union) Building on Marietta Street (1919). In 1930, Brown was the architect of Atlanta City Hall and in 1931 the Metropolitan Building.

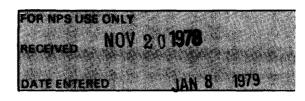
Part of Brown's scheme was to alter the west corner of the building. He removed the corner and created an angled entry which extends the full height of the structure. The facade, as designed by Brown, exists very much as when he renovated it.

On July 4, 1933, Phoenix Mutual Life Insurance bought the property at sale from the estate of Sterchi, as Sterchi had defaulted on his payments since April 1, 1931. M. B. Porter leased the building from Sterchi's estate in 1936 and purchased it on June 13, 1940. On May 28, 1948, Porter sold the site to Bass Furniture Company. A year and a half earlier, Porter had installed a sprinkler system on the interior of the building as a measure to lower the insurance premium. In 1950, owner James W. Witherspoon installed a freight elevator in the rear of the building. Between 1950-1955, Witherspoon also applied store front aluminum and glass renovation to the street level.

In the course of changing ownership, the building reflected the decline of this once-prosperous area. With the beginning of the twentieth century, the viaducts covering the railroad tracks, and the skyscrapers such as the Hurt Building and the Candler Building, drew retail merchants from the Old Terminal District into the area about the five points area. The retail business had begun to decline by the 1930's but commercial hotels serving the Terminal Station and Union Station dotted the area. By the 1960's, both terminals had been demolished and the commercial decline, all too evident, has continued to the present. An area of mixed racial structure and abandoned buildings, it is, nevertheless, extremely significant. The Bass Furniture Company remains as one of the few nineteenth century structures in a city in need of preserving its last vestige of such buildings.

UNITED STATES DEPARTMENT OF THE INTERIOR NATIONAL PARK SERVICE

NATIONAL REGISTER OF HISTORIC PLACES INVENTORY -- NOMINATION FORM



CONTINUATION SHEET Geographical Data ITEM NUMBER 10 PAGE 2

Verbal Boundary Description:

Beginning at a point on the southwest side of Mitchell Street, 87 feet southwest from the intersection of the southwest side of Mitchell Street with the southeast side of Peachtree Street, and extending southeast 102.6 feet; thence southwest 100 feet; thence northwest 34.8 feet; thence southwest 14 feet; thence northwest 50.7 feet; thence northeast 31.1 feet; thence northwest 25.2 feet; thence northeast 65 feet to the point of beginning.



Form No.

BASS FURNITURE BUILDING

Atlanta, Fulton County, Georgia

Source: Fulton County, Georgia, Tax Map

Scale: Not to Scale

NA

FOR NPS USE ONLY

RECEIVED NOV 2 0 1978

DATE ENTERED

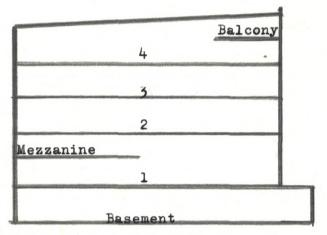
JAN 8 1979

+

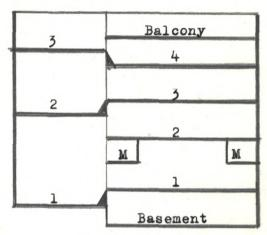
CONTINUATION SHEET

ITEM NUMBER

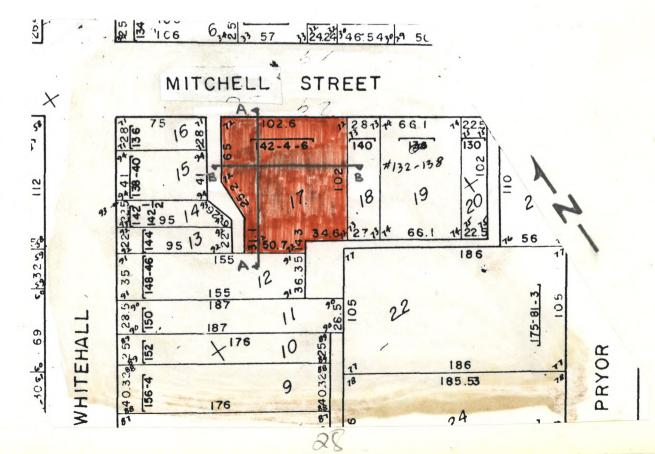
PAGE



Section A-A



Section B-B



75