UNITED STATES DEPARTMENT OF THE INTERIOR NATIONAL PARK SERVICE

NATIONAL REGISTER OF HISTORIC PLACES EVALUATION/RETURN SHEET

REQUESTED ACTION: REMOVAL

PROPERTY Johnson, Thomas, Polygonal Barn NAME:

MULTIPLE Iowa Round Barns: The Sixty Year Experiment TR NAME:

STATE & COUNTY: IOWA, Washington

DATE RECEIVED: 11/07/14 DATE OF PENDING LIST: DATE OF 16TH DAY: DATE OF 45TH DAY: 12/24/14 DATE OF WEEKLY LIST:

REFERENCE NUMBER: 86001451

NOMINATOR: STATE

REASONS FOR REVIEW:

APPEAL:NDATAPROBLEM:NLANDSCAPE:NLESSTHAN 50 YEARS:NOTHER:NPDIL:NPERIOD:NPROGRAM UNAPPROVED:NREQUEST:NSAMPLE:NSLRDRAFT:NNATIONAL:N

COMMEN'T WAIVER: N

ACCEPT RETURN REJECT DATE

ABSTRACT/SUMMARY COMMENTS:

	- J
The State has informed us that this building was moved from original location in 2013 - since the National Register was not	
consulted to give prior approval of the more, the building was	
Consulted to give prior approval of the more, the building was automatically removed from the National Register in accordance National Register regulations. RECOM./CRITERIA Remove from National Register	with
RECOM. / CRITERIA Remove from National Register	
REVIEWER Tatuih Andres DISCIPLINE HISTORIAN	
TELEPHONE DATE 12/19/2014	

DOCUMENTATION see attached comments Y/N see attached SLR Y/N

If a nomination is returned to the nominating authority, the nomination is no longer under consideration by the NPS.

IOWA DEPARTMENT OF CULTURAL AFFAIRS

MARY COWNIE, DIRECTOR CHRIS KRAMER, DEPUTY DIRECTOR

ARTS COUNCIE

PRIDRICE

STATE HISTORICAL SOCIETY OF LOWA

MUSEUM

STATE HISTORICAL LIBRARY & ANCHIVES

STALL HISTORIC SITES

STATE HISTORIC PRESERVATION

UMA HISTORICA FRIINDA LAN October 29, 2014

Paul Loether, Chief National Park Service National Register of Historic Places 1201 Eye Street, N.W.-- 8th Floor Washington, D.C. 20005

Dear Mr. Loether:

The following properties need to be delisted from the National Register. We hope that you will find the enclosed information provides sufficient evidence.

- · Big Stone Mills, 113 N. Main Street, Spillville, Winneshiek County, Iowa
- Boone Bridge, old U.S. Highway 30 over the Des Moines River, Boone, Boone County, Iowa
 - Lend-A-Hand Club, 106 S. Main Street, Davenport, Scott County, Iowa
 - Hancock Savings Bank, 311 Main Street, Hancock, Pottawattamie County, Iowa
 - Schauder Hotel, 126 W. River Drive, Davenport, Scott County, Iowa
 - Petersen, J.H.C., Sons Wholesale Building, 122 W. River Drive, Scott County, Iowa
 - Young, Colonel Joseph, Block, 502 Brady Street, Davenport, Scott County, Iowa
 Thomas Johnson Round Barn, Lime Creek Twp., Sec. 30, T077N-\$08W, Wellman Vicinity, Washington County, Iowa
- Schick's Express and Transfer Co., 118-120 W. River and 126 W. River Drive, Davenport, Scott County, Iowa
- Riepe Drug Store/G. Ott Block, 403 W. 2nd Street now 120 Ripley Street, Davenport, Scott County, Iowa
- Clarissa C. Cook Library/Blue Ribbon News Building, 528 Brady Street, Davenport, Scott County, Iowa

Sincerely,

2.1

Steve King

Deputy State Historic Preservation Officer

STATE HISTORICAL BUILDING + 600 E, LOCUST ST + DES MOINES, 14 50319 + P: 515,281,5111 + CULTURALAFFAIRS.ORG

TERRY E. BRANSTAD, GOVERNOR KIM REYNOLDS, LT. GOVERNOR



East 12th & Grand Avenue Des Moines. Iowa 50319	n nent		Di	e Number strict Name ap Reference #_		
Identification	Johnson					
						n County
2. Village/Town/City_Wel			ownship Lime Cr	eek	_County_W	ashington
3. Street Address Off	F IA 114			DOLL	20	rit oril
4. Legal Location	Urban Rural:	T77N subdivision township		R9W block range	30 parcel section	W농 SW뉴 subparcel % section of % sectio
5. UTM Location: zone			850_northing 4,58	7,970; Acrea	ge <u>less</u> t	han one acre
6. Owner(s) Name			Wellman	Tr	owa 5	2356
7. Owner(s) Address	R. R		(Cuvi	10	(State)	(Zip)
8. Use: Present	Hog		Original_	Hog		
Description						
9. Date of Construction_	early auch 113	Archite	ect/Builder Thom	as Johnso	on	
10. Building Type: single-family dwellin multiple-family dwell		ndustrial educational	□ ot □ pu	ner institutional blic		🗋 religious 🖬 agricultural
□ commercial 11. Exterior Walls: □ clapb ≪other Vertic	oard 🗆 stone cal boar	d siding	board and batten 📋	shingles 📋 stud	co	
12, Structural System: www. masonry load-bearing other	ood frame with g walls 🔲 iro	h interlocking jo n frame 🛛 st	bints 🗌 wood frame w eel frame with curtain	ith light membe walls	rs (balloon fra rced concrete	me)
14. Integrity a ongrides		-if so, when?				
See reversed	dditions (with a d side.		ect, if known) and any			
	dditions (with a d side. Ind Property:	fates and archite	ect, if known) and any			
See reversed 15. Related Outbuildings a other 16. Is the building endange 17. Surroundings of the bu	dditions (with a d side. and Property: ered?	barn Both	ect, if known) and any er farm structures	carriage house	□garage □] privy
See reversed 15. Related Outbuildings a Other 16. Is the building endange	dditions (with d d side. and Property: ered? Ino (ilding: open ntial other	fates and archite	ect, if known) and any er farm structures ny? odland 11 scattered o	carriage house	□garage □] privy
See reversed 15. Related Outbuildings a other 16. Is the building endange 17. Surroundings of the bu	dditions (with d d side. and Property: ered? Ino (ilding: open ntial other	barn Both	ect, if known) and any er farm structures ny? odland 11 scattered o	carriage house	□garage □] privy
See reversed 15. Related Outbuildings a i other 16. Is the building endange 17. Surroundings of the bu industrial i resider 18. Map R-9W	dditions (with d d side. and Property: ered? Ino (ilding: open ntial other	fates and archite	ect, if known) and any er farm structures hy? odland Scattered o 19. Photo Roll	carriage house utbuildings Frame BD: A cir defin of th	☐garage ☐ densely built-u]privy up □commercial in diameter center point
See reversed	dditions (with d d side. and Property: ered? Ino (ilding: open ntial other	ates and archite	ect, if known) and any er farm structures hy? odland Scattered o 19. Photo Roll	carriage house utbuildings Frame BD: A cir defin of th	□garage □ denselv built-u]privy upcommercial in diameter
See reversed	dditions (with d d side. and Property: ered? Ino (ilding: open ntial other	ates and archite	ect, if known) and any er farm structures hy? odland Scattered o 19. Photo Roll	carriage house utbuildings Frame BD: A cir defin of th	□garage □ denselv built-u]privy upcommercial in diameter center point xcluding nearby
See reversed	dditions (with d d side. and Property: ered? Ino (ilding: open ntial other	ates and archite	ect, if known) and any er farm structures hy? odland Scattered o 19. Photo Roll	carriage house utbuildings Frame BD: A cir defin of th	□garage □ denselv built-u]privy up □commercial in diameter center point

Significance

CO (Indicate sources of information for all statements)

20. Architectural significance

a. Key structure individually may qualify for the National Register

b. Contributing structure

C. Not eligible intrusion

N/A

Continuation of 14. Integrity.

16 sided 40' diameter 15 pens (and doorway) around interior. Vertical board siding. Each side 8', straight conical roof with asphalt shingles and metal aerators 2 rows of windows in roof. Non-sel supporting roof.

21. Historical Significance

Themets) Special Function; Hog type.

a. Key structure individually may quality for the National Register

□ b. Contributing structure

C. Not eligible intrusion

Characterized as a hog barn by the fifteen pens built around the perimeter, and by the many windows in both the roof and in the exterior wall. Light and ventilation in hog barns were a concern of this time. The construction, in the early 20th century, of special function barns represented as important experimental shift in the traditional use of the barn.

22. Sources (for primary and secondary sources, give complete facts of publication; author, title, place of publication, date, etc.):

Soike, Lowell J. Without Right Angles. Des Moines, Iowa: Iowa State Historical Department, Office of Historic Preservation, 1983.

Prepared by	Date
Address	Telephone
Organization	

For Office of Historic Preservation Use Only

1. Office Information Sources on this Property	Review and Compliance Project
County Resource File	
Windshield Survey	_ Other
National Register	_ ()ther
C Grants-In-Aid	Cother
Determination of Higibility	
	} Photo Images
2. Subject Traces	
a	
b	
1	
d	
P	


OMB No. 1024-0018 Exp. 10-31-84

United States Department of the Interior National Park Service

National Register of Historic Places Inventory—Nomination Form

Continuation sheet

Item number

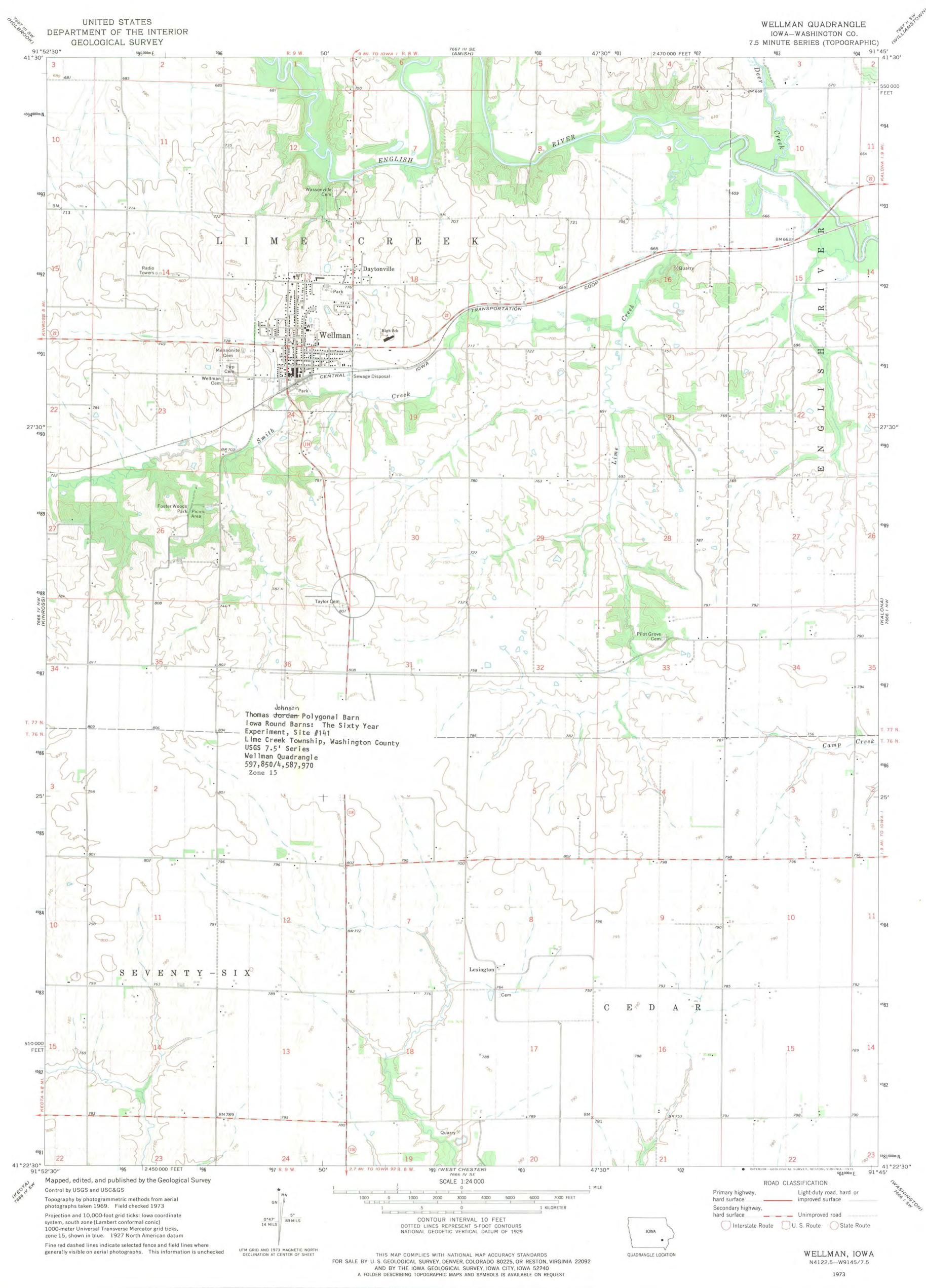


Multiple Resource Area Thematic Group

tate	e Iowa	-		
Iomi	ination/Type of Review		1	Date/Signature
1.	FLAILZ NOUND DATH	Sniered in the National Register	Attest	AleonyByen 61.
2.	Grimes Octagon Barn	aberst is aller 	Keeper	Aleres Byen 6/3
3.	Haner, William, Polygona. Barn	Entered in the National Regis	Freeper Attest	Alema Byen o
4.	Holtkamp Round Barn	Entered in the National Register	f Keeper Attest	Aleris Byen 6,
5.	Jordan, Thomas Polygonal Barn	Enterel II 🗮	Keeper Attest	Allow Byen 6/3
6.	Longbottom Polygonal Barn	n Entored is the Netional Register	Attest	Advers Byen 61
7.	McCoy Polygonal Barn	administration administration	frkeeper Attest	Alours Byen 6,
8.	McKenzie, Ezra, Round Ban	n janu – via	Attest	delour Byen 6/2
9.	McQuilkin, James Greer, Round Barn	De later	Attest	Delvres Byen 6/0
0.	Meier, Fred W., Round Ban	m Enterol in the	frkeeper	DeloresByen 6/3



Johnson Thomas Jordan Polygonal Barn Iowa Round Barns: The Sixty Year Experiment, Site #141 Lime Creek Township, Washington County Photo No. 141 Date: 1982 View: northeast By: Lowell J. Soike



and the second sec

National Register of Historic Places Memo to File

Correspondence

The Correspondence consists of communications from (and possibly to) the nominating authority, notes from the staff of the National Register of Historic Places, and/or other material the National Register of Historic Places received associated with the property.

Correspondence may also include information from other sources, drafts of the nomination, letters of support or objection, memorandums, and ephemera which document the efforts to recognize the property.

dates

boundary selection

UNITED STATES DEPARTMENT OF THE INTERIOR NATIONAL PARK SERVICE 66001451

NATIONAL REGISTER OF HISTORIC PLACES EVALUATION/RETURN SHEET

Johnson,	Delumenal Room	Jawa Bau	nd		
Jordan, Thomasp	Year Experiment	TR)	nd		
Washington Cour		110/		Working N	0. 5-21-86
IOWA				Fed. Reg. [Date: 2/3/87.
20101				Date Due:	6126186 - 7/11/86
÷			Entered in i	Action:	ACCEPT 6-30-55
resubmission	a collected a constant of		National Res		RETURN
nomination by perso	on or local government		They a manager and		REJECT
owner objection appeal				Federal Ag	ency:
Substantive Review:	□ sample	request	appeal	Ó	NR decision
Reviewer's comments:			1.1.1.1.1.1.1		
neviewer's comments.					
					iteria
				Date	continuation sheet
				see t	continuation sneet
Nomination returned for	r: technical corre substantive re				
1. Name					
2. Location					
3. Classification					
Category	Ownership Public Acquisiti	on	Status Accessible	Р	resent Use
4. Owner of Property					
5. Location of Legal De	scription				
6. Representation in Ex	isting Surveys	1			
Has this property been d	letermined eligible?	🗆 yes	🗖 no		
7. Description					
Condition			Check one	c	heck one
- excellent	deteriorated		unaltered	E	original site
🔲 good	🔲 ruins		altered		moved date
🔲 fair					
Describe the present and	l original (if known) ph	ysical appea	rance		
 summary paragraph completeness clarity alterations/integrity 					

8. Significance

Period Areas of Significance–Check and justify	below
--	-------

Specific dates Builder/Architect Statement of Significance (in one paragraph)

	summary paragraph
	completeness
	clarity
	applicable criteria
	justification of areas checked
	relating significance to the resource
-	context
	relationship of integrity to significance
	justification of exception
	other

X

9. Ma	ior Bibl	iographic	al References
-------	----------	-----------	---------------

10. Geographical Data

Acreage of nominated property	/
Quadrangle name	_
UTM References	

Verbal boundary description and justification

11. Form Prepared By

12. State Historic Preservation Officer Certification	
---	--

national	state	local

date

State Historic	Preservation	Officer	signature
----------------	--------------	---------	-----------

13. Other

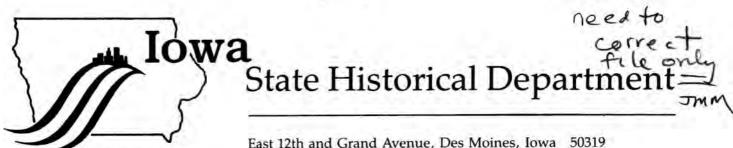
Maps
Photographs
Other

Questions concerning this nomination may be directed to ____

Signed.

Date .

Phone: .



February 2, 1986

East 12th and Grand Avenue, Des Moines, Iowa 50319 (515) 281-5111

Correction

Ms. Joyce Sammons Office of the Keeper of the National Register of Historic Places National Park Service Department of the Interior Washington, D. C. 20240

Dear Ms. Sammons:

This office has discovered a titling error for one of our round barn listings. The incorrect title, submitted by this office was:

> "Thomas Jordan Polygonal Barn, Lime Creek Twp., Washington County"

The correct title should be:

"Thomas Johnson Polygonal Barn, Lime Creek Twp., Washington County."

The nomination is part of the Iowa Round Barns: The Sixty Year Experiment TR. I regret this error on our part. Please amend the nomination and notify this office when the error is corrected.

Sincerely Yours

James E. Jacobsen National Register Coordinator



United States Department of the Interior

NATIONAL PARK SERVICE P.O. BOX 37127 WASHINGTON, D.C. 20013-7127

IN BEFLY BUFER TO.

MAR 20 1887

The Director of the National Park Service is pleased to inform you that the following properties have been entered in the National Register of Historic Places beginning March 5, 1987 and ending March 14, 1987. For further information call (202) 343-9552.

STATE, County, Vicinity, Property, Address, (Date Listed)

ARKANSAS, Hot Spring County, Malvern, Bank of Malvern, 212 S. Main St. (03/13/87) ARKANSAS, Union County, Lisbon, Mt. Moriah Masonic Lodge No. 18, Off AR 172 (03/13/87)

CALIFORNIA, Napa County, Pope Valley, Letna Springs Resort, 1600 Aetna Springs Rd. (03/09/87)

CONNECTICUT, Pairfield County, Redding (also in Wilton), Georgetown Historic District, Roughly bounded by US 7, Portland Ave., CT 107, and Norwalk River (03/09/87)

FLORIDA, Dade County, Miami, Greenwald, L and E., Steam Engine # 1058, 3898 Shipping Ave. (03/12/87)

MAINE, Franklin County, North Jay, Jay-Niles Memorial Library, US 4 (03/13/87) MAINE, Oxford County, Otisfield vicinity, Sargent, Levi, House, Otisfield Gore Rd. (03/13/87) MAINE, Waldo County, Elesboro, Grindle Point Light Station, Ferry Rd. (03/13/87) MAINE, Washington County, Cherryfield, Archibald-Adams House, ME 193 (03/13/87)

MASSACHUSETTS, Bristol County, Fall River, Sacred Heart School (Fall River MRA), 90 Linden St. (03/09/87)

MICHIGAN, Allegan County, City of Allegan, Born, Edward D., House (Allegan MRA), 158 Hill St. (03/12/87) MICHIGAN, Allegan County, City of Allegan, Born, Englebert B., House (Allegan MRA), 128 Hill St. (03/12/87) MICHIGAN, Allegan County, City of Allegan, Downtown Allegan Historic District (Allegan MRA), Roughly bounded by Trowbridge, Locust, Hubbard, Brady, and Water Sts. (03/12/87) MICHIGAN, Allegan County, City of Allegan, Franks, Henry, House (Allegan MRA), 535 Ely St. (03/12/87) MICHIGAN, Allegan County, City of Allegan, Griswold Civic Center Historic District (Allegan MRA), Roughly bounded by Hubbard, Walnut, and Trow bridge Sts. (03/12/87) MICHIGAN, Allegan County, City of Allegan, Lilly, Augustus, House (Allegan MRA), 132 Cora St. (03/12/87) MICHIGAN, Allegan County, City of Allegan, Marshall Street Historic District (Allegan MRA), 231-237. 335-705. 232-630 Marshall St. (03/12/87) MICHIGAN, Allegan County, City of Allegan, Messenger, William C., House (Allegan MRA), 310 River St. (03/12/87) MICHIGAN, Allegan County, City of Allegan, Oakwood Cemetery Chapel (Allegan MRA), Arbor St. (03/12/87)MICHIGAN, Allegan County, City of Allegan, Stedman, Sarah Lowe, House (Allegan MRA), 632 Grand

MICHIGAN, Allegan County, City of Allegan, Stedman, Sarah Lowe, House (Allegan MRA), 032 Grand St. (03/12/87) 200. ORADO, Pitkin County, Aspen, Collins Block-Aspen Lumber and Supply (Aspen MRA), 204 S. Mill (03/06/87) LORADO, Pitkin County, Aspen, Dixon-Markle House (Aspen MRA), 135 E. Cooper Ave. (03/06/87) gLORADO, Pitkin County, Aspen, Frantz, D. E., House (Aspen MRA), 333 W. Bleeker St. (03/06/87) OLORADO, Pitkin County, Aspen, Hallett, Samuel L, House (Aspen MRA), 432 W. Francis St. (03/06/87) COLORADO, Pitkin County, Aspen, Hynes, Thomas, House (Aspen MRA), 303 E. Main St. (03/05/87) COLORADO, Pitkin County, Aspen, La Pave Block (Aspen MRA), 405 S. Hunter St. (03/06/87) COLORADO, Pitkin County, Aspen, New Brick-The Brick Saloon (Aspen MRA), 420 E. Cooper Ave. (03/06/87) COLORADO, Fitkin County, Aspen, Newberry House (Aspen MRA), 206 Lake Ave. (03/06/87) COLORADO, Pitkin County, Aspen, Riede's City Bakery (Aspen MRA), 413 E. Hyman Ave. (03/06/87) COLORADO, Pitkin County, Aspen, Shilling-Lamb House (Aspen MRA), 525 N. Second St. (03/06/87) COLORADO, Pitkin County, Aspen, Waite, Davis, House (Aspen MRA), 234 W. Prancis St. (03/06/87) COLORADO, Pitkin County, Aspen, Webber, Henry, House-Pioneer Park (Aspen MRA), 442 W. Bleeker St. (03/06/87)

UTAH, Washington County, Springdale, East Entrance Residence (Zion National Park MRA), East Entrance 150 ft. N of UT 9 (02/14/87)

The following property has been removed from the National Register effective as follows:

MAINE, Penobscot County, Bradley vicinity, Collins Bridge Site (Main Archaeological Survey Site 74.16), (03/06/87)

The following move has been completed and docum entation has been accepted. The new location is:

OREGON, Jackson County, Central Point vicinity, McCredie, William, House, 2685 Old State Rd. (03/12/87)

CORRECTION: The following name was erroneously listed as:

10 WA, Washington County, Lime Creek Twp., Jordan, Thomas, Polygonal Barn (Iowa Round Barns: The Sixty Year Expariment TR). This listing should read: Johnson, Thomas, Polygonal Barn

CORRECTION: The following property was erroneously listed as being entered in the National Register of Historic Places:

UTAH, Washington County, Springdale, East Entrance Sign (Zion National Park MRA), East Entrance Checking Station on N and S sides of UT 9 (02/14/87)

Multiple Resource Areas are identified by MRA Thematic Resources are identified by TR NHL designates a National Historic Landmark





JI ROME THOMPSON ADMINISTRATOR



MALILIEW HARRIS ADMINISTRATOR

600 E. Locust DES MOINES, IOWA 50319

T. (515) 281-5111 F. (515) 282-0502

CULTURAL AFFAIRS, ORG

「中心」にない。といい HE ADDER SU THA Sence:

TERRY E. BRANSTAD, GOVERNOR KIM REYNOLDS, LT. GOVERNOR

March 28, 2' 12

Carol Shul!, Chief National Park Service National Register of Historic Places 1201 Eye Street, N.W .-- 8th Floor Washington, D.C. 20005

Dear Ms. Shull:

The following properties need to be delisted from the National Register. We hope that you will find the enclosed information provides sufficient evidence. Please delist the following properties at your earliest convenience.

- Clarissa C. Cook Library/Blue Ribbon News Building, 528 Brady Street, Davenport, Scott County, Iowa Confirmation: Email from the Inventory Coordinator of the Iowa SHPO and image from the Davenport GIS of the parking lot that replaced the building.
- JHC Petersen Sons Wholesale Building, 122-124 W River Drive, Davenport, Scott County, Iowa Confirmation: Email from the Inventory Coordinator of the Iowa SHPO and image of the parking ramp that replaced the building from the Davenport City Assessor's Office.
- Schick's Express and Transfer Co., 118-120 W River Drive, Davenport, Scott County, Iowa Confirmation: Email from the Inventory Coordinator of the Iowa SHPO and image of the parking ramp that replaced the building from the Davenport City Assessor's Office. (See image included wi.h the JHC Petersen Building)

Schauder Hotel, 126 W. River Drive, Davenport, Scott County, Iowa Confirmation: Email from the Inventory Coordinator of the Iowa SHPO and image of the parking ramp that replaced the building from the Davenport City Assessor's Office. (See image included with the JHC Petersen Building)

- Riepe Drug Store/G. Ott Block, 403 W. 2nd Street, Davenport, Scott County, Iowa Confirmation: Email from the Inventory Coordinator of the Iowa SHPO and image of the parking lot and new Community Health Care building that replaced the building from the Davenport City Assessor's Office and Googlemaps.
- Lend-A-Hand Club, 105 S. Main Street, Davenport, Scott County, Iowa Confirmation: Confirmation: Email from the Inventory Coordinator of the Iowa SHPO and image of the parking lot from the Davenport City Assessor's Office and Googlemaps.

Big Stone Mills, 113 N. Main Street, Spillville, Winneshiek County, Iowa Confirmation: Email from the Inventory Coordinator of the Iowa SHPO and newspaper articles regarding the demolition.

Round Barn, Bruce Township, Section 6, Benton County, Iowa Confirmation: Email from the Inventory Coordinator of the Iowa SHPO and aerial images of the property showing that the barn has been removed.

Foster, Beth [DCA]

 From:
 Bennett, Berry [DCA]

 Sent:
 Tuesday, March 27, 2012 12:08 PM

 To:
 Foster, Beth [DCA]


Subject: JHC Petersen Sons Wholesale Building

Beth For delisting: JHC Petersen Sons Wholesale Building, 122-124 W River Dr., Davenport, Scott County, NRIS # 83002484

Building is gone from sometime before 2003 when the parking ramp in the image below from the Davenport City Assessor's website was built. (It is the building with 101 on it just above the street name of "W River Dr". The parking ramp's address is 101 Main St due to the facing of the ramp.)

Berry N. Bennett Inventory Coordinator State Historic Preservation Office Historical Building 600 E Locust St Des Moines, IA 50319-0290 515-281-8742 berry.bennett@iowa.gov

If you had to identify, in one word, the reason why the human race has not achieved, and never will achieve, its full potential, that word would be "meetings" - Dave Bar, Cuty of Davenport: Public EIS Viewer - Winders Internet Explored provided to DAS-ITE



Foster, Beth [DCA]

From: Sent: To: Subject: Mohr, Paula [DCA] Wednesday, July 24, 2013 4:16 PM Foster, Beth [DCA] FW: Whom to contact? (92-00122; Thomas Johnson Round Barn)

Beth,

I don't know what is your notification process....

Paula

Paula A. Mohr, Ph.D. Architectural Historian State Historic Preservation Office State Historical Society of Iowa 600 East Locust Street Des Moines, Iowa 50319-0290 (515) 281-6826 (phone) (515) 282-0502 (fax) paula.mohr@iowa.gov

Registration for the 2013 <u>Preserve Iowa Summit</u> is now open at http://www.regonline.com/2013iasummit

From: Mary Patterson [mailto:greenerhouse@iowatelecom.net] Sent: Wednesday, July 24, 2013 4:04 PM To: Mohr, Paula [DCA] Subject: Re: Whom to contact? (92-00122; Thomas Johnson Round Barn)

I suspected that would be the case, knowing it had been moved without consulting SHPO, and with all the new materials.

Will there be a letter delisting the building? If so, please send it to the Chamber of Commerce, 205 W. Main St. Washington IA 53253 as they are the parent organization of the Tourism Committee who organized the move, and that was the group I advised to the extent I felt I could.

The Washington County Fair Board should also be informed since they are the current owners and are still advertising that it is on the NRHP.

I will let them know I can advise them on renominating the building.

thanks, Mary



MARY COWNIE, DIRECTOR CHRIS KRAMER, DEPUTY DIRECTOR

May 15, 2014

Washington County Fair Association 611 Hwy 1 South Washington, Iowa 52353

RE: Delisting of the Thomas Johnson Round Barn, Lime Creek Twp,. Sec. 30, T077N-R08W, Wellman vicinity, Washington County

COP

Dear Friends,

It has come to the attention of the State Historic Preservation Office (SHPO) that the above referenced property was moved from its original location c.a. 2013. Our office is providing notification that a request is being submitted to the National Park Service to have the barn delisted from the National Register of Historic Places.

If you have questions, Beth Foster Hill can be contacted at <u>beth.foster@iowa.gov</u>.

Sincerely,

bett Faster Hill

Elizabeth Foster Hill National Register Coordinator



MARY COWNIE, DIRECTOR CHRIS KRAMER, DEPUTY DIRECTOR

COP

August 25, 2014

Ron Bennett, Supervisor P.O. Box 889 Washington, IA 52353

Re: Thomas Johnson Round Barn, Lime Creek Twp., Sec. 30, T077N-R08W, Wellman vicinity, Washington County

Dear Supervisor Bennett,

It has come to the attention of the State Historic Preservation Office (SHPO) that the above referenced property was moved from its original location c.a. 2013. Our office is providing notification that the SHPO will be requesting that the National Park Service delist/remove the bridge from the National Register of Historic Places. If we do not hear from you within 30 days of the date of this letter we will move forward with the delisting.

If you have questions, Beth Foster Hill can be contacted at beth.foster@iowa.gov.

Sincerely, Elizabeth Foster Hill National Register Coordinator

for

Steve King Deputy State Historic Preservation Officer

- h-