# National Register of Historic Places Inventory—Nomination Form

received MAY 1 2 1987 date entered UN 2 3 1987

See instructions in *How to Complete National Register Forms*Type all entries—complete applicable sections

depository for survey records  Alabama Historical Commission	Type an entires	complete applie	abic occ			
2. Location  Bounded on the North by Springhill Avenue, on the East street & number by Ryan Avenue, on the South by Old Shell Road, and on the West by Levert Avenue (see continuation sheet)  city, town Mobile NA_vicinity of congressional district 1  state Alabama code 01 county Mobile code 097  3. Classification  Category Ownership Status Present Use X occupied agriculture public unoccupied commercial park structure both in progress educational park structure both in progress educational park religious object in process yes: restricted government religious entertainment religious being considered x yes: unrestricted industrial industrial industrial ransportation no military other:  4. Owner of Property  name Multiple owners  street & number  city, town	1. Nam	le				
Bounded on the North by Springhill Avenue, on the East street & number by Ryan Avenue, on the South by Old Shell Road, and NA not for publication on the West by Levert Avenue (see continuation sheet)  city, town Mobile NA vicinity of congressional district 1  state Alabama code 01 county Mobile code 097  3. Classification  Category Ownership Status Present Use Na public Aprivate unoccupied agriculture public Structure building(s) Sprivate unoccupied educational Structure building(s) Sprivate unoccupied entertainment religious site Public Acquisition Accessible entertainment religious Scientific Debig Considered Sprivate unoccupied industrial transportation object in process educational Accessible entertainment religious scientific transportation in process in process entertainment religious scientific debig of the public Acquisition Accessible entertainment religious scientific transportation in process entertainment religious scientific transportation in process entertainment religious scientific transportation entertainment scientific transportation entertainment scientific transportation entertainment religious scientific transportation entertainment scientific transportation entertainment religious scientific transportation entertainment scientific transportation entertainment scientific transportation entertainment scientific entertainment scientific entertainment scientific entertainment	historic	Ashland Plac	e Hist	oric District		
Bounded on the North by Springhill Avenue, on the East street & number by Ryan Avenue, on the South by Old Shell Road, and on the West by Levert Avenue (see continuation sheet) city, town Mobile NA vicinity of congressional district 1  State Alabama code 01 county Mobile code 097  3. Classification  Category Ownership Status Present Use North public Acquisition work in progress educational structure both work in progress educational park private entertainment religious site Public Acquisition Accessible entertainment scientific being considered X yes: unrestricted industrial transportation object Design Considered Na Owner of Property  4. Owner of Property  Multiple owners  Street & number 109 Government Street  City, town Wobile State Alabama  6. Representation in Existing Surveys  depository for survey records Alabama Historical Commission	and/or common					
Bounded on the North by Springhill Avenue, on the East street & number by Ryan Avenue, on the South by Old Shell Road, and on the West by Levert Avenue (see continuation sheet) city, town Mobile NA vicinity of congressional district 1  State Alabama code 01 county Mobile code 097  3. Classification  Category Ownership Status Present Use North Individual Strict 1 work in progress educational park structure building(s) public work in progress educational site Public Acquisition Accessible entertainment religious Scientific NA were unconsidered to the period of the scientific transportation object being considered to the property  4. Owner of Property  Multiple owners  Street & number City, town vicinity of state  Street & number 109 Government Street  City, town Mobile State Alabama  6. Representation in Existing Surveys  Malabama Inventory Alabama Historical Commission		ation		<del></del>		
street & number by Ryan Avenue, on the South by Old Shell Road, and NA not for publication on the West by Levert Avenue (see continuation sheet)  city, town Mobile NA vicinity of congressional district 1  state Alabama code 01 county Mobile code 097  3. Classification  Category Ownership Status Present Use X occupied agriculture unoccupied commercial public Aprivate unoccupied unoccupied commercial private elucational religious site Public Acquisition object in process elucational process elucational religious scientific in process elucational entertainment scientific industrial in mo military other:  4. Owner of Property  A. Owner of Property  Status Present Use X occupied agriculture unoccupied commercial private residen religious entertainment religious scientific in drustrial in process elucational religious scientific in drustrial in process elucational in drustrial in drustrial in drustrial in mo military other:  4. Owner of Property  A. Owner of Property  Street & number Multiple owners  Street & number 109 Government Street  city, town Mobile state Alabama  6. Representation in Existing Surveys  title Alabama Inventory has this property been determined eligible? yes X and the property of the state and the property of deeds and the property been determined eligible? yes X and the property been determined eligible?			North	hy Springhill As	venue on the East	
on the West by Levert Avenue (see continuation sheet)  NA_vicinity of congressional district 1  state Alabama code 01 county Mobile code 097  3. Classification  Category Ownership X district public X occupied agriculture public yorvate unoccupied commercial park structure bottle in process yes: restricted government religious scientific industrial transportation other:  4. Owner of Property  Multiple owners  Street & number  City, town Mobile County Courthouse  Street & number  City, town Mobile State  Alabama Inventory Alabama Historical Commission  depository for survey records  Alabama Historical Commission	street & number					A not for publication
Alabama code 01 county Mobile code 097  3. Classification  Category Ownership X cocupled agriculture museum commercial park yestructure both unoccupled commercial park structure both agriculture more in process educational X private resident entertainment religious object in process yes: restricted government scientific industrial transportation military other:  4. Owner of Property  Alabama Inventory Mobile state Alabama  Alabama Inventory Malabama Historical Commission  Alabama Historical Commission	ottoot a mamber					
3. Classification  Category Ownership X district public X occupied agriculture public X private poth poth work in progress educational X private esident entertainment religious deducational in process period government progress deducational park private resident progress educational X private resident entertainment religious government escientific industrial transportation no military other:  4. Owner of Property  Multiple owners  Street & number  City, town vicinity of state  Street & number  Courthouse, registry of deeds, etc. Mobile County Courthouse  Street & number  109 Government Street  City, town Mobile state Alabama  6. Representation in Existing Surveys  City and Alabama Inventory has this property been determined eligible? yes X date 1970-present federal X state county I depository for survey records  Alabama Historical Commission	city, town	Mobile		NA_ vicinity of	congressional d	istrict 1
Category Ownership X district	state	Alabama	code	01 county	Mobile	<b>code</b> 097
X district	3. Clas	sification	1			
X district	Category	Ownership		Status	Present Use	<u> </u>
structurebothwork in progresseducationalx private residenreligiousstructurebeing consideredyes: restrictedgovernmentreligiousscientifictransportationnomilitaryscientifictransportationnomilitarystatestreet & numbervicinity ofstatestatestreet & numbervicinity ofstatestatestatestreet & numbervicinity ofstatestatestreet & numbervicinity ofstatestatestatestatestate				X occupied	agriculture	museum
site object In process	•	•				•
west restricted government transportation military other:  4. Owner of Property  Multiple owners  Street & number  City, town vicinity of state  5. Location of Legal Description  Courthouse, registry of deeds, etc.  Mobile County Courthouse  Street & number  109 Government Street  City, town Mobile state Alabama  6. Representation in Existing Surveys  City town Mobile State Alabama  Mobile Mobile State Alabama  Mobile Alabama Inventory has this property been determined eligible? yes X-  Mobile State County State County State						•
being considered X yes: unrestricted industrial transportation other:  4. Owner of Property    Multiple owners			n			<del>-</del>
A. Owner of Property  Altiple owners  Alabama Inventory  Alabama Historical Commission  Alabama Historical Commission	object		red	•	•	
4. Owner of Property    Multiple owners			· cu	•		
5. Location of Legal Description  courthouse, registry of deeds, etc. Mobile County Courthouse  street & number 109 Government Street  city, town Mobile state Alabama  6. Representation in Existing Surveys  title Alabama Inventory has this property been determined eligible? — yes X date 1970-present — federal X state — county — indepository for survey records  Alabama Historical Commission		Multiple own	ers			
courthouse, registry of deeds, etc.  Mobile County Courthouse  109 Government Street  City, town Mobile state Alabama  6. Representation in Existing Surveys  Citle Alabama Inventory has this property been determined eligible? — yes X-  City town Mobile state Alabama  109 Government Street	city, town			vicinity of	state	
109 Government Street  City, town Mobile state Alabama  6. Representation in Existing Surveys  Citle Alabama Inventory has this property been determined eligible? — yes X date 1970-presentfederal X statecountyI  depository for survey records Alabama Historical Commission	5. Loca	ation of L	ega	l Descripti	on	
City, town Mobile state Alabama  6. Representation in Existing Surveys  City town Mobile state Alabama  6. Representation in Existing Surveys  City town Mobile state Alabama  Find Surveys  City town Mobile state Alabama  Find Surveys  City town Mobile state Alabama  Find Surveys  F	courthouse, regi	stry of deeds, etc.	Mo	obile County Cour	thouse	
6. Representation in Existing Surveys  title Alabama Inventory has this property been determined eligible?yes _X  date	street & number		10	09 Government Str	eet	
has this property been determined eligible?yes _X	city, town		Mo	Mobile state Alabama		
date 1970-presentfederal X statecounty    depository for survey records Alabama Historical Commission	6. Rep	resentati	on i	n Existing	Surveys	
depository for survey records Alabama Historical Commission	title	Alabama Inver	itory	has this pr	operty been determined elig	gible?yes _Xn
	date	1970-present			federal _X state	e county loca
Washington and the same and the	depository for su	irvey records	A1	labama Historical	Commission	
city, town montgomery state Alabama	city, town	Montgomery			state	Alabama

### 7. Description

Condition  X excellent deteriorated  good ruins  fair unexposed	Check oneX unalteredX altered	Check oneX original site moved date	
---	-------------------------------	-------------------------------------	--

Describe the present and original (if known) physical appearance

Ashland Place is located two and one-half miles west of Mobile's downtown core on Springhill Avenue and is comprised of 81 primary structures covering an area of approximately 40 acres. This district is bounded on the north by Springhill Avenue; bounded on the east by the rear lot lines of properties along the east side of Ryan Avenue and by the rear lot lines of properties along the west side of Woodlands Avenue; bounded on the south by Old Shell Road; and bounded on the west by the rear lot lines of properties along the west side of Levert Avenue.

Ashland Place Historic District (1908-1940) was settled as an early streetcar suburb along the Springhill Avenue trolley line. This district was originally centered and platted around the 1844 raised cottage and 40-acre homestead of Lorenzo M. Wilson (father of Augusta Evans Wilson). Streets in the neighborhood are 60 feet wide, asphalt paved, platted in an irregular grid pattern, concrete curbed and flanked by concrete sidewalks. Also, the blocks have retained their original 15-foot alleyways. The streets are lined with large rectangular lots with a frontage of 75 feet and running between 150 and 200 feet deep. Occasionally, lots have been doubled or resubdivided. Houses along Levert, DeLeon and Ashland Place Avenues are set back 40 to 50 feet while those along Ryan and Lanier Avenues are set back 30 to 40 feet. As the subdivision is slightly rolling, most lots are terraced with low (six inch) masonry retaining walls. All lots are well planted and shaded with numerous live oaks planted on the lots as well as planted along the streets. The subdivision also features a main entrance gate at the head of Lanier Avenue and three smaller entrances off Old Shell Road.

Housing forms and styles throughout the district reflect the range of styles and forms popular between 1900 and 1940. Housing forms found in the neighborhood include T-plans, U-plans, irregularly massed plans, bungalows and Four Squares. These forms appear in a variety of styles and combinations of styles popular during the early 20th century such as Georgian and Federal Revivals, Colonial and Classic Revivals, Craftsman, Mission Revival, Tudor Revival, English Period Revival and suburban Ranch. Most of the houses are architect-designed homes built for upper-class owners.

Ashland Place is comprised of 73 contributing primary structures (90%) and eight noncontributing primary structures (10%). In addition, the district contains 24 contributing outbuildings and three noncontributing outbuildings.

- 73 contributing primary structures
- 8 noncontributing primary structures
- 81 total properties

### NATIONAL REGISTER OF HISTORIC PLACES INVENTORY -- NOMINATION FORM

FOR HCRS USE ONLY
RECEIVED
DATE ENTERED.

**CONTINUATION SHEET** 

ITEM NUMBER

PAGE

#### STREET ADDRESSES:

Ashland Place Avenue--2251 - 2309

DeLeon Avenue----2250 - 2306

Lanier Avenue----100 - 217

Levert Avenue----101 - 213

Ryan Avenue----101 - 124

Springhill Avenue----2205, 2313

### NATIONAL REGISTER OF HISTORIC PLACES INVENTORY -- NOMINATION FORM

FOR HCRS USE ONLY
RECEIVED
DATE ENTERED.

**CONTINUATION SHEET** 

ITEM NUMBER 7

PAGE

1

- I. CONTRIBUTING STRUCTURES (73)
- 1.) Ashland Place Main Entrance Gates
  Lanier Avenue, ca.1907, 297B-15; 297B-34; 297B-35

Two single story stuccoed gate houses flank Lanier—ceramic tile hipped roof, wide eaves with shaped rafter ends exposed—square openings flanked by fluted Doric columns on two facades face Lanier and Springhill Avenues—arched doorway faces subdivision—masonry bench below rect—angular window opening on interior of fourth wall—curva—linear stuccoed wall extends from gatehouse corner to fat, square, paneled gate post—gates missing—masonry benches run along curved walls—masonry urns at top of posts—metal signage "Ashland Place" arched across urns—entrance constricts Lanier Avenue at intersection of Springhill—design attributed to architect George B. Rogers.

2.) Ashland Place Rear Entrance Gate Ryan Avenue, ca.1907, 297A-06

Curvalinear stuccoed entrance flanks Ryan Avenue at intersection of Old Shell Road--entrance constricts intersection-short, fat, square, paneled gate posts--gates missing--"Ashland" and "Place" in panels--low paneled wall with masonry bench extends from gateposts to a small pergola over sidewalk--extremely low retaining wall extends from pergola to a short, square post--design attributed to George B. Rogers.

3.) Ashland Place Rear Entrance Gate Levert Avenue, ca.1907, 297-05

Curvalinear stuccoed entrance flanks Levert Avenue at intersection of Old Shell Road--entrance constricts intersection--design duplicates entrance at Ryan Avenue and Old Shell Road--design attributed to George B. Rogers.

### NATIONAL REGISTER OF HISTORIC PLACES INVENTORY -- NOMINATION FORM

FOR HCRS USE ONLY
RECEIVED
DATE ENTERED.

**CONTINUATION SHEET** 

ITEM NUMBER

PAGE

7

2

4.) Ashland Place Rear Entrance Gate Lanier Avenue, ca.1907, 297-30

Curvalinear stuccoed entrance flanks Lanier Avenue at intersection of Old Shell Road--entrance constricts intersection--short, fat, square, paneled gate posts--gates missing--low paneled walls with masonry benches extend to short, fat, square end posts--design attributed to George B. Rogers.

#### ASHLAND PLACE AVENUE

- 5.) 2251 Ashland Place, 1922, 297A-21
  two story brick--5 bay--Georgian/Federal Revival--gable
  roof--dentilated eaves--gable ends pedimented with dentilated horizontal and raking cornices--pedimented entrance
  with pilasters and five light transom--6/6 windows with
  masonry sills and lintels, louvered shutters--one story
  sun room.
- 6.) 2252 Ashland Place, 1926, 297A-18

  two story frame--wood shingles--Dutch Colonial Revival-gambrel roof with large shed dormer--gabled canopy supported
  by decorative brackets over door--6/6 twin windows with
  louvered shutters--one bay extensions on east and west sides-west extension with small shed dormer.
- 7A.) 2253 Ashland Place, 1933, 297A-22 one story brick--T-plan--Federal Revival--masonry features randomly placed projecting bricks--large interior gable end chimneys--9/9 windows with louvered shutters--contractor was Pat Laurendine.
- 7B.) 2253 Ashland Place, 1933 one story-brick garage-gable roof-design matches house.

#### NATIONAL REGISTER OF HISTORIC PLACES INVENTORY -- NOMINATION FORM

FOR HCRS USE ONLY
RECEIVED
DATE ENTERED.

**CONTINUATION SHEET** 

ITEM NUMBER

PAGE

- 8.) 2254 Ashland Place, 1909, 297A-19
  two story frame--rectangular--Stick/Craftsman--gabled/hipped
  roof--stucco and frame gable end supported by large decorative brackets--wide eaves with shaped rafter ends--one story
  wrap-around porch with large square paneled columns and
  unfluted Tuscan columns--gable over entrance matches roof
  gable--entrance with transom and sidelights--walk-through
  windows on first floor--design attributed to Clarence L.
  Hutchisson, Sr.
- 9.) 2256 Ashland Place, 1926, 297A-20 two story frame--Colonial Revival--gable roof--rectangular five bay --gabled entrance porch with unfluted round columns--entrance with sidelights and fanlight--one story west extension with casement windows--6/6 windows and louvered shutters.
- 10.) 2301 Ashland Place, 1937, 297A-24
  one story brick--English Period Revival--rectangular-irregularly massed--gable roof--projecting gable ends rest
  on corbeling--raised entrance--metal frame casement windows-masonry (painted) features randomly placed projecting brick-contractor was C. Guy Durham.
- 11.) 2305 Ashland Place, 1926, 297A-25 one story stucco-Tudor Revival--gable roof--stucco and "half-timbered" gable end--recessed entrance with Tudor arch and decorative hoodmolding--casement windows--brick chimneys with double stacks rotated 90° and decorative chimney pots--terraced yard with stucco and brick retaining wall.
- 12.) 2308 Ashland Place, 1921, 297A-27 one story frame--Craftsman--narrow weather boarding above window sills--wide weather boarding below windows--raised basement--irregularly massed--gable roof--bracketed gable ends--projecting gabled porch over entrance--narrow square posts--9/1 windows--casement windows--screened projecting porch on west end--low brick retaining wall around yard--designed by Clarence L. Hutchisson, Sr.

### NATIONAL REGISTER OF HISTORIC PLACES INVENTORY -- NOMINATION FORM

FOR HCRS USE ONLY
RECEIVED
DATE ENTERED.

#### CONTINUATION SHEET

**ITEM NUMBER** 

**PAGE** 

\_ 4

- 13A.) 2309 Ashland Place, 1921, 297A-26; 297A-28 one and one-half story--frame--Craftsman bungalow--gable roof with wide eaves and brackets--large gabled dormer--fieldstone (painted) porch piers and blind balustrade--shallow pointed arch porch bays--narrow Craftsman windows.
- 13B.) 2309 Ashland Place, 1921 one and one-half story garage--frame--gabled roof--gabled dormer--original garage stall enclosed--contemporary carport attached to front.

#### DE LEON AVENUE

- 14.) 2250 DeLeon, 1921, 297A-34
  two story frame--Four Square--hipped roof with wide eaves
  and hipped dormers--hipped and bracketed canopy over entrance-8/8 windows with louvered shutters.
- 15.) 2254 DeLeon, 1908, 297A-33
  two story frame--Georgian Revival--gable roof with molded cornice--three gabled dormers with roundheaded windows, molded raking cornices and pilasters--one story full width projecting porch with wide dentilated entablature, round columns and deck balustrade--bay window--entrance with sidelights and fanlight--double leaf French doors with sidelights and fanlight--12/1 windows with louvered shutters--designed by George B. Rogers.
- 16A.) 2256 DeLeon, 1938, 297A-32 two story frame--seven bay--rectangular--shiplapped siding--hipped roof--central three bays recessed to form double tiered porch--windows covered by louvered shutters--brick exterior chimney on south (side) wall--contractor was W.L. Campbell.
- 16B.) 2256 DeLeon, ca.1938 two story frame--guesthouse--hipped roof

# ION AND RECREATION SERVICE FOR HCRS USE ONLY RECEIVED DATE ENTERED.

### NATIONAL REGISTER OF HISTORIC PLACES INVENTORY -- NOMINATION FORM

**CONTINUATION SHEET** 

ITEM NUMBER 7

PAGE

5

- 17A.) 2301 DeLeon, 1913, 297B-01
  two story stucco--Craftsman/Classic Revival--hipped roof
  with three hipped dormers, wide eaves with shaped rafter
  ends--recessed entrance with sidelights--pediment over
  entrance with narrow architrave, wide frieze and triglyphs,
  bracketed raking and horizontal cornices--fluted Doric
  columns--pilasters--9/1 and 12/1 windows--1 story porch
  (openings replaced with windows) with hipped roof off
  east wall--designed by Clarence Hutchisson, Sr.
- 17B.) 2301 DeLeon, ca.1920 two story frame--garage/apartment--hipped asbestos tile roof--swinging doors.
- 18.) 2304 DeLeon, 1909, 297A-30
  two story frame--rectangular--Craftsman/Colonial Revival-hipped roof with exposed rafter ends--SW corner appears
  to have been a porch, now infilled with French doors and
  transoms--cantilevered second story porch over French doors:
  square posts and balustrade, French doors with transom--9/1
  windows with louvered shutters--porte-cochere off east wall-designed by George B. Rogers
- 19.) 2306 DeLeon, 1922, 297A-29

  two story frame--Classic Revival--gable roof with bracketed eaves--three bay--two story gabled projecting portico over central bay: lunette in gable end, bracketed eaves, wide entablature--fluted Ionic columns--narrow full width second floor balcony: supported by fluted Ionic columns, balustrade, wide dentilated entablature--transomed entrance flanked by transomed double leaf French doors--three French doors lead to second floor balcony.

#### LANIER AVENUE

20.) 100 Lanier, 1937, 297-31
two story brick--Federal Revival--gable roof--bracketed and
dentilated cornice--entrance with sidelights and transom:
pilasters support large cornice--one story porch covers

### NATIONAL REGISTER OF HISTORIC PLACES INVENTORY -- NOMINATION FORM

FOR HCRS USE ONLY
RECEIVED
DATE ENTERED.

**CONTINUATION SHEET** 

ITEM NUMBER

PAGE

6

(20 continued)

entrance: wide dentilated entablature supported by narrow fluted columns, pilasters--6/6 windows with brick sills and masonry lintels--twin window lintels have keystone--one story extension off south (side) wall--brick exterior gable end chimney flanked by quarter lunettes--contractor was Brewton Greene.

- 21A.) 103 Lanier, 1917, 297-29

  two story brick/stucco--Tudor Revival--gable roof--stucco
  and "half-timbered" gable ends--first floor brick--second
  floor stucco--roundheaded entrance--recessed corner porch
  with "timber" frame supports--9/1 windows with brick lintels.
- 21B.) 103 Lanier, 1917 two story stucco/"half-timber"--garage/apartment--matches house--gable roof--sliding (?) doors.
- 22A.) 105 Lanier, 1923, 297-28
  two story frame--Dutch Colonial Revival--gambrel roof with
  large shed dormer--entrance with sidelights and fanlight-vaulted porch over entrance with wide entablature supported
  by unfluted round columns and square pilasters--9/1 windows-south (side) extension with casement windows.
- 22B.) 105 Lanier, ca.1923 two story frame--garage/apartment--gable roof
- 23A.) 106 Lanier, 1925, 297-32
  two story stucco--English Period Revival--gable roof-recessed segmental arched entrance in projecting gable
  end--entrance flanked by tile panels--segmental arched
  casement windows--brick "quoin" work surrounds window and
  door openings.
- 23B.) 106 Lanier, ca.1925 one and one-half story--frame--garage/apartment--gable roof.

### NATIONAL REGISTER OF HISTORIC PLACES INVENTORY -- NOMINATION FORM

FOR HCRS USE ONLY
RECEIVED
DATE ENTERED.

CONTINUATION SHEET

ITEM NUMBER

PAGE

- 24.) 108 Lanier, 1937, 297-33
  one story brick--English Period Revival--rectangular-irregularly massed--gable roof--masonry (painted) features
  randomly placed projecting brick--roundheaded door--corner
  porch (infilled) with arched bays--exterior, stepped chimney with roundheaded niche and corbeled top--casement windows--contractor was Brewton Greene.
- 25.) 110 Lanier, 1923, 297-34
  one and one-half story--frame--Craftsman bungalow--gable
  roof with shed dormer--gabled porch over entrance with
  paneled brick piers--transomed entrance--Craftsman casement windows.
- 26.) 111 Lanier, 1935, 297-27
  one and one-half story--brick--English Period Revival-T-plan--gabled asbestos tile roof--small shed dormer-brick herringbone pattern on gable peak--bay windows with
  diamond pane casement windows--recessed, roundheaded
  entrance--metal frame casement windows--contractor was
  J.F. Pate.
- 27.) 112 Lanier, 1937, 297-35
  two story brick--irregular massing--English Period Revival-gabled asbestos tile roof--gabled dormers--decorative brickwork on gable ends--gabled projecting entrance: brick
  recessed surround, segmental arch with stone keystone and
  corner blocks--paneled exterior gable end chimney--6/6
  windows--designed by Clarence L. Hutchisson, Jr.--contractor
  was Everett L. Foster.
- 28A.) 114 Lanier, 1926, 297-36
  two story frame-Colonial Revival/Craftsman--gable roof with
  hipped dormers--entrance with sidelights and fanlight-hipped porch over entrance: entablature supported by two
  unfluted columns--Craftsman casement windows--molded stringcourse.
- 28B.) 114 Lanier, ca.1926 one story --frame--garage--gable roof--two stall--modern roll-up doors.

# FOR HCRS USE ONLY RECEIVED DATE ENTERED

### NATIONAL REGISTER OF HISTORIC PLACES INVENTORY -- NOMINATION FORM

**CONTINUATION SHEET** 

ITEM NUMBER

PAGE

8

- 29.) 200 Lanier, 1921, 297B-20
  one story--frame--Colonial Revival--hipped roof--corner
  porch (enclosed) with square posts and balustrade--entrance
  with sidelights and fanlight--gabled porch over entrance:
  square pilasters, columns support arched architrave, brokenpediment--designed by Clarence L. Hutchisson, Sr.
- 30.) 201 Lanier, 1938, 297B-09

  two story brick--Federal Revival--5 bay--gable roof--sidelighted and transomed entrance--6/6 windows with louvered
  shutters--cantilevered second floor porch over central
  three bays--cast iron supports and railing--contractor was
  Horace A. Fowler--design attributed to Clarence L. Hutchisson,
  Sr.
- 31A.) 204 Lanier, 1909, 297B-19

  two story frame--Classic Revival--gable roof with hipped dormers--one story full width porch: entablature, Ionic columns, square pilasters, low balustrade around central portion of upper deck--sidelighted and transomed entrance flanked by transomed double leaf French doors--pedimented gable over central bay supported by scrolled brackets--three part (6/1, 9/1, 6/1) window crowned by decorative molding--designed by Clarence L. Hutchisson, Sr.
- 31B.) 204 Lanier, ca.1920 one story frame--garage--gable roof--folding doors.
- 32A.) 207 Lanier, 1912, 297B-10

  two story stucco--Craftsman/Mission--hipped ceramic tile
  roof--one story full width porch: square paneled posts,
  cast iron railing, short square paneled posts on upper
  deck--sidelighted entrance--double leaf French doors-walk-through windows to deck--12/1 windows--designed by
  Clarence L. Hutchisson, Sr.
- 32B.) 207 Lanier, 1912 one story stucco--garage--matches house--ceramic tile hipped roof--porte-cochere.

### NATIONAL REGISTER OF HISTORIC PLACES INVENTORY -- NOMINATION FORM

FOR HCRS USE ONLY
RECEIVED
DATE ENTERED.

**CONTINUATION SHEET** 

ITEM NUMBER 7

PAGE

9

- 33A.) 210 Lanier, 1923, 297B-18
  two story frame--Dutch Colonial Revival--gambrel roof
  with shed dormer and small lunette in gable end--one
  story projecting porch (enclosed) wings off north and
  south sides: hipped roof, two part entablature, unfluted columns--entrance with sidelights and fanlight-small gabled entrance porch: vaulted roof, square pilasters, columns--9/9 windows with louvered shutters-repairs designed by Clarence L. Hutchisson, Sr.
  between 1923 and 1930.
- 33B.) 210 Lanier, 1923 two story--frame--garage/apartment--matches house-gambrel roof--folding doors.
  - 34.) 211 Lanier, 1908, 297B-11
    two story stucco--Craftsman/Mission--hipped ceramic tile
    roof with shed dormer--6/1 windows--one story full width
    enclosed(?) porch: flat roof, three roundheaded French
    doors, casement windows--one story enclosed(?) porch off
    south side: hipped roof, casement windows--later alterations
    (after 1911) designed by Clarence L. Hutchisson, Sr.
- 35A.) 213 Lanier, 1919, 297B-12 one story frame--Craftsman bungalow--gable roof--bracketed gable end with projecting vent--full width recessed porch: blind balustrade, square pilasters, square piers--transomed entrance--casement windows--rear gabled projecting addition--designed by Clarence L. Hutchisson, Sr.
- 35B.) 213 Lanier, ca. 1920 two story--frame--garage/apartment--gable roof--synthetic(?) siding.
- 36A.) 214 Lanier, 1927, 297B-17 two story stucco--Tudor Revival--irregular massing--tile shingle gable roof--stone "quoinwork" along chimney and entrance, randomly placed stone on other building edges--recessed roundheaded entrance with sidelights--"half-timbering" on second floor gable end--gabled canopy over side entrance-casement windows.

# FOR HCRS USE ONLY RECEIVED DATE ENTERED.

### NATIONAL REGISTER OF HISTORIC PLACES INVENTORY -- NOMINATION FORM

**CONTINUATION SHEET** 

ITEM NUMBER 7

PAGE 10

- 36B) 214 Lanier, 1927 one and one-half story--stucco--garage--matches house--gable roof with dormer--tile shingle roof
- 37) 217 Lanier, 1921, 297B-13
  one story stucco--Craftsman--hipped ceramic tile roof-projecting gable end--9/1 windows--transomed entrance-gabled porch over entrance supported by square piers-designed by Clarence L. Hutchisson, Sr.

#### LEVERT AVENUE

- 38) 101 Levert, 1919, 297-06
  one story brick--Craftsman bungalow--variegated brick
  (refaced?)--hipped roof--projecting gable end porch:
  bracketed gable end, shaped entablature, brick piers,
  cast iron railing (not original)--6/1 windows
- 39) 102 Levert, 1928, 297B-08
  one story--fieldstone (purportedly salvaged from county
  jail)--English Period Revival--complex hipped/gable roof-irregularly massed--projecting gable ends--segmental
  arched entrance--metal frame casement windows--fieldstone
  chimneys with clay pots
- 40) 103 Levert, 1925, 297-07
  two story frame--Colonial Revival/Craftsman--asbestos tile
  gable roof with shed dormer--9/1 windows with louvered
  shutters--sidelighted entrance--bracketed shed canopy over
  entrance
- 41) 105 Levert, 1920, 297-08
  two story frame--Colonial Revival--hipped roof--recessed/
  projecting double tiered porch: pedimented, full height
  paneled square columns, balustraded second floor--double
  leaf entrance with transom--double leaf French doors on
  second floor--1/1 windows with louvered shutters--designed
  by Clarence L. Hutchisson, Sr.

### NATIONAL REGISTER OF HISTORIC PLACES INVENTORY -- NOMINATION FORM

FOR HCRS USE ONLY
RECEIVED
DATE ENTERED.

CONTINUATION SHEET

ITEM NUMBER 7 PAGE 11

- 42) 106 Levert, 1935, 297B-05
  one story--brick (painted)--Goergian Revival--U-plan-recessed porch with square columns--entrance flanked by
  double leaf French doors--6/6 windows--contractor was
  M.K. Johnson
- 43) 108 Levert, 1927, 297B-04
  one story--variegated brick--English Period Revival-gable roof with roundheaded vents--gabled entrance bay-roundheaded entrance--recessed corner porch (enclosed)
  with arched openings--diamond pane casement windows
- 44) 109 Levert, 1927, 297-09
  two story frame--Colonial Revival--hipped roof--6/6
  windows--entrance with fanlight--vaulted porch over
  entrance--entablature supported by square columns and
  pilasters--one story porch (enclosed) off south side
  with square columns
- 45A) 111 Levert, 1910, 297-10
  two story--Craftsman/Colonial Revival--first floor stucco-second floor frame--hipped ceramic tile roof with gabled
  dormer--one story full width projecting porch: stuccoed
  piers, Ionic columns, balustraded upper deck--double leaf
  transomed entrance and transomed double leafed French
  doors on first floor--two double leaf transomed French
  doors on second floor--porch extends to form double
  tiered porte-cochere (upper tier enclosed)--design attributed
  to Clarence L. Hitchisson, Sr.
- 45B) 111 Levert, 1937
  two story frame--garage/apartment--dropped siding--gable
  asbestos tile roof--contractor was Charles Clements
- 46A) 112 Levert, 1931, 297B-02; 297B-03; 297-26
  two story brick--Tudor Revival--U-plan--gable roof with
  hipped dormers--masonry features randomly placed projecting
  brick--portion of second floor stucco and "half-timber"-recessed porch (enclosed) with arched bays at south end-deck above porch recessed into roof slope with wide brick
  chimney--12/12 windows-- casement windows--arched entrance-roundheaded side entrance

### NATIONAL REGISTER OF HISTORIC PLACES INVENTORY -- NOMINATION FORM

FOR HCRS USE ONLY
RECEIVED
DATE ENTERED.


#### **CONTINUATION SHEET**

ITEM NUMBER 7

PAGE 12

- 46B) 112 Levert, 1931 one story brick--garage--matches house--gable roof--gabled entrance with roundheaded door
- 47A) 151 Levert, 1908, 297-12
  two story frame--Classic Revival--hipped asbestos tile roof-molded cornice with dentils--one story projecting wrap-around
  porch (side portion enclosed): pediment over entrance, molded
  cornice, dentils, Ionic columns, low balustrade--15/1 facade
  windows--1/1 windows--transomed and sidelighted entrance-design attributed to Clarence L. Hutchisson, Sr.
- 47B) 149 Levert, ca. 1908
  one story frame--outbuilding--hipped asbestos tile roof-double leaf French doors--3/1 windows--(with 151 Levert)
- 48) 153 Levert, 1919, 297-13
  two story frame--Dutch Colonial Revival--gambrel roof with
  large shed dormer--sidelighted entrance--gabled canopy over
  entrance--6/6 windows with louvered shutters--one story
  extension with metal frame casement windows--designed by
  Clarence L. Hutchisson, Sr.
- 49) 155 Levert, 1908, 297-14
  two story frame--T-plan--Classic Revival--hipped roof with
  gabled dormer--gabled projecting bay--sidelighted and
  transomed entrance--12/1 windows--one story projecting
  wrap-around porch: entablature, Ionic columns, balustraded
  upper deck--designed by Clarence L. Hutchisson, Sr.
- 50) 159 Levert, 1916, 297-15
  two story frame--Classic Revival/Craftsman--hipped roof-entrance with fanlight--pedimented porch over entrance:
  entablature, square pilasters, round columns--double tiered
  porch (upper tier enclosed) off south side: square pilasters,
  round columns--designed by Clarence L. Hutchisson, Sr.
- 51A) 201 Levert, 1922, 297-17
  two story frame--Classic Revival--hipped roof--one story
  extension off south side--entrance with sidelights and
  fanlight--vaulted porch over entrance: entablature bracketed
  and dentilated, fluted pilasters, fluted columns--6/6 windows-designed by Clarence L. Hutchisson, Sr.--(synthetic siding)

# National Register of Historic Places Inventory—Nomination Form



Continuation sheet


Item number

Page

**ge** 13

- 51B) 201½ Levert, 1922 two story frame--garage/apartment--synthetic siding-hipped roof--6/1 windows
- 52A) 205 Levert, 1923, 297-18
  one and one-half story--frame--Colonial Revival bungalow-gabled roof with shed dormer--entrance with sidelights and
  fanlight--gabled porch over entrance: pedimented, entablature,
  square pilasters, square columns--one story porch off south
  side: entablature, square pilasters, square columns--9/9
  and 6/6 windows
- 52B) 205 Levert, 1923 one story frame--garage--matches house--gable roof--carport added to front
- 53) 208 Levert, 1925, 297-24
  one story stucco--Craftsman--U-plan--gable roof--entrance
  flanked by double leaf French doors--projecting gable ends
  have paired roundheaded double leaf French doors
- 54A) 211 Levert, 1927, 297-20
  two story stucco--Tudor Revival--tile shingle gable roof-recessed entrance--"half-timbered" gable ends--projecting
  gable end has brick "quoins" around window--6/6 windows-casement windows
- 54B) 211 Levert, 1927
  one and one-half story--garage--stucco--matches house-gable roof with gabled dormers--converted to guesthouse-casement windows replace garage door
- 55) 213 Levert, 1935, 297-21
  two story frame--Classic Revival--hipped/gable roof-bracketed cornice--two story portico: square pilasters,
  square columns, bracketed cornice, balustraded upper
  deck--double leaf entrance--6/6 windows--spindled lunette
  in gable ends--floor length windows on first floor facade-contractor (and owner) was Edward L. Robinson

# National Register of Historic Places Inventory—Nomination Form



Continuation sheet


Item number 7

Page 14

#### RYAN AVENUE

- 56A) 101 Ryan, 1923, 297A-05
  one story frame--Craftsman bungalow--gable roof--transomed
  and sidelighted entrance--projecting gable end porch: dentilated
  entablature, low brick blind balustrade, brick piers, paneled
  and battered columns--(half of porch enclosed)
- 56B) 101 Ryan, ca. 1923 one story frame--garage--gable roof
- 57A) 102 Ryan, 1925, 297A-07
  two story frame--Colonial Revival--hipped roof--bracketed
  eaves--entrance with sidelights and fanlight--one story
  hipped porch over entrance with bracketed eaves and square
  columns--6/6 and 9/9 windows--casement windows--one story
  porch off north side with brick piers
- 57B) 102 Ryan, ca. 1925 two story frame--garage/apartment--dropped siding--gable roof
- 58) 103 Ryan, 1923, 297A-04
  one and one-half story--brick--Craftsman bungalow--gable
  roof--large gabled dormer--projecting gable end porch-brick piers--blind brick balustrade
- 59) 106 Ryan, 1922, 297A-08
  one story frame--Craftsman/Colonial Revival--gable roof-entrance with fanlight--enclosed recessed corner porch-small gabled porch over entrance: large entablature, square
  columns--4/4 windows
- 60) 107 Ryan, 1921, 297A-02 one story frame--Craftsman bungalow--gable roof--projecting gable end porch supported by brick piers--6/1 windows
- 61) 108 Ryan, 1938, 297A-09
  two story stucco--Craftsman--hipped roof--entrance under
  recessed arch with decorative hoodmolding--two sets of
  double leaf French doors open onto narrow balconies--8/1
  windows--one story porch (enclosed) on south side

## National Register of Historic Places Inventory—Nomination Form




Continuation sheet

Item number

age 15

- 62A) 109 Ryan, 1922, 297A-01
  two story frame--Colonial Revival--hipped roof--transomed
  and sidelighted entrance--6/1 and 9/1 windows--one story
  projecting porch over entrance: entablature, pilasters,
  round columns, balustraded porch deck and upper deck
- 62B) 109 Ryan, ca. 1922 two story frame--outbuilding--hipped roof--carport addition at front
- 63) 110 Ryan, 1928, 297A-10
  one story frame--English Period Revival--gable roof-roundheaded entrance--6/6 windows--casement windows-enclosed porch (?)--contractor was Hardee and Bost
- 64A) 111 Ryan, 1926, 297A-00
  one and one-half story--stucco--Craftsman/Colonial Revival
  bungalow--gable roof with gabled dormer--sunburst (blind)
  lunette over triple 9/1 windows--projecting porch supported
  by stuccoed piers and round columns
- 64B) 111 Ryan, ca. 1926 one story frame--garage--gable roof--three stall--sliding doors
- 65) 112 Ryan, 1927, 297A-11
  one story frame--Colonial Revival--U-plan--gable asbestos
  tile roof--sidelighted entrance flanked by double leaf
  French doors--recessed porch supported by square pilasters
  and round columns--gable ends have Paladian-type casement
  windows
- 66) 113 Ryan, 1924, 297-37
  two story frame--Federal Revival--gable roof with gabled
  dormers--entrance with sidelights and fanlight--small gabled
  porch over entrance supported by round columns--6/6 windows
  with louvered shutters--one story extension on north side
- 67) 114 Ryan, 1939, 297A-12
  one and one-half story--brick and frame--Colonial Revival tract
  house--gable roof with gabled dormers--dentilated cornice--6/6
  windows with louvered shutters--pilasters and entablature form
  entrance surround--frame wings on north and south sides-contractor was A.H. Cropp--design attributed to Clarence L.
  Hutchisson, Sr.--(frame portions covered with synthetic siding)

# National Register of Historic Places Inventory—Nomination Form




Continuation sheet

Item number 7

**age** 16

- 68) 116 Ryan, 1938, 297A-13
  two story--brick (painted)--Georgian Revival--hipped roof-transomed and sidelighted entrance--small one story porch
  over entrance: entablature with triglyphs, square fluted
  pilasters, fluted round columns, cast iron upper deck
  balustrade--6/6 windows with louvered shutters--contractor
  was Brewton Greene
- 69) 118 Ryan, 1921, 297A-14
  two story frame--Colonial Revival--hipped roof--one story
  extension off south side--transomed entrance--gabled porch
  over entrance supported by square pilasters and round columns-8/8 and 8/12 windows--design attributed to Clarence L.
  Hutchisson, Sr.--(encased in synthetic siding)
- 70) 120 Ryan, 1938, 297A-15
  one and one-half story--brick and frame--Colonial Revival
  tract house--gable roof with gabled dormers--dentilated
  cornice--6/6 windows with louvered shutters--pilasters and
  arched entablature form entrance surround for recessed
  entrance with transom--frame wing on south side--contractor
  was W.L. Campbell
- 71) 122 Ryan, 1931, 297A-16
  one story brick--Craftsman/English Period Revival--masonry
  features randomly placed projecting brick--gable roof-projecting gable end porch--arched porch bays--6/6 windows-contractor was Henry M. Conrad
- 72) 124 Ryan, 1927, 297A-17
  one and one-half story--frame--Colonial Revival--gable roof-second floor windows form gabled dormers--second floor double
  leaf French doors form a vaulted dormer with sunburst (blind)
  lunette--transomed entrance--small one story porch over
  entrance supported by square paneled pilasters and columns-12/12 windows--one story south wing with casement windows

# National Register of Historic Places Inventory—Nomination Form



Continuation sheet

Item number


7

Page 17

#### SPRINGHILL AVENUE

- 73A) 2313 Springhill, 1925, 297-22
  two story stucco--Craftsman/Mission--hipped ceramic tile
  roof--double leaf entrance--hipped canopy supported by
  brackets over entrance--casement windows--one story porch
  wings on east and west sides (enclosed with casement
  windows): bracketed entablatures imitate pergola, square
  paneled columns, balustraded upper decks--1938 alterations
  contracted by Horace A. Fowler--1938 architect may have
  been Clarence L. Hutchisson, Sr.
- 73B) 2313 Springhill, 1925
  one story stucco--garage--hipped ceramic tile roof-three stall: one pair swinging doors, two modern
  roll-up doors

## National Register of Historic Places Inventory—Nomination Form



Continuation sheet

Item number

**age** 18

II. NONCONTRIBUTING STRUCTURES (8)

#### ASHLAND PLACE AVENUE

- 74A) 2255 Ashland Place, 1967, 297A-23 one story brick--Georgian Revival--hipped roof--small projecting gabled porch
- 74B) 2255 Ashland Place, 1967 one story brick--garage--hipped roof--design matches house

#### DE LEON AVENUE

75) 2300 DeLeon, 1948, 297A-31
one story--frame--raised brick basement--hipped roof-double tiered projecting porch--square columns--cast iron
railing--Greek Revival entrance--sidelighted basement
entrance--6/6 windows


#### LANIER AVENUE

- 76A) 216 Lanier, 1958, 297B-16
  one story--brick--Goergian Revival--hipped roof--projecting gabled porch with wreath molding in gable end--four Corinthian columns--Georgian entrance--roundheaded windows--rectangular "hyphens" at north and south ends
- 76B) 216 Lanier, 1958 two story--garage/apartment--brick and frame--hipped roof

#### LEVERT AVENUE

- 77A) 104 Levert, 1948, 297B-06; 297B-07 one story--brick--suburban ranch--gabled asbestos tile roof--metal frame windows
- 77B) 104 Levert, 1948
  one story--brick--garage--gabled asbestos tile roof-design matches house

# National Register of Historic Places Inventory—Nomination Form



Continuation sheet

Item number

Page 11

- 78) 206 Levert, 1925/1986, 297-25
  one and one-half story--frame--hipped/gable roof with
  two gabled dormers--recessed corner porch--three double
  leaf French doors with fanlights--altered beyond historic
  architectural value
- 79) 207 Levert, 1950, 297-19
  one story--frame--raised brick basement--hipped roof-projecting/recessed porch

#### RYAN AVENUE

80) 105 Ryan, 1940, 297A-03
one and one-half story--small Colonial Revival tract
house--brick--gable roof with gabled dormers--12/12
window with louvered shutters--large picture windows
added to north and east walls at northeast corner and
framed with cast iron--cast iron porch added to entrance-altered beyond historic architectural value

#### SPRINGHILL AVENUE

81) 2205 Springhill, 1937/1985
two story--brick T-plan--gable roof--Greek Revival
entrance--molded and bracketed cornice--wrap-around
porch with decorative square posts and bracketed
cornice--floor length windows--cupola--altered
(pseudo-Italianate) beyond historic architectural
value--contractor for original house was Henry M. Conrad

### 8. Significance

1400-1499 1500-1599 1600-1699 1700-1799 1800-1899	Areas of Significance—C  archeology-prehistoric agricultureX architecture art commerce communications	<ul> <li>X community planning</li> <li>conservation</li> <li>economics</li> <li>education</li> <li>engineering</li> <li>exploration/settlement</li> </ul>	Iandscape architecture Iaw Iiterature Iitary Indicates I	e religion science sculpture social/ humanitarian theater transportation other (specify)
Specific dates	1907-1940	Builder/Architect See	inventory	

#### Statement of Significance (in one paragraph)

Most of the buildings in the Ashland Place Historic District were constructed between 1908 and 1940, with the greatest portion built between 1920 and 1938. After 1929, the depression and lot availability caused a decrease in construction activity in the neighborhood. However, building continued following architectural trends established in the subdivision until all the lots were filled. At the same time, Mobile's World War II population boom created a need for additional new suburbs farther to the west and south.

#### CRITERION C - ARCHITECTURE

Ashland Place Historic District boundaries delineate a concentration of structures significant as one of Mobile's first post-Victorian suburbs composed entirely of early 20th-century stylistic trends. Although this neighborhood has made a transition to 20th-century architectural styles, vestiges of 19th-century characteristics typical to the Gulf Coast region remain. These characteristics include continued use of recessed or projecting porches, extensive use of windows and doors for light and ventilation and frequent occurrence of low pitched roofs with wide eaves. Popular styles in the district reflect national taste and include various combinations of Federal, Georgian and Colonial Revivals, Classic Revival, Craftsman, Tudor and English Period Revivals, Mission Revival and suburban Ranch. Many of these homes were designed by George B. Rogers and Clarence L. Hutchisson, Sr., two prominent Mobile architects of the period.

#### CRITERION A - COMMUNITY PLANNING

Ashland Place is also significant as Mobile's first early 20th-century suburban development geared toward the upper class. This area is typical of Mobile's housing boom west of downtown between 1900 and 1940 which was first settled as middle- and upper-class suburbia. Fearnway (1908), Flo-Claire (1908), Monterey Place (1910) and Blacklawn (1914) were contemporary subdivisions, but were developed for middle-class residents. Although no houses were built until 1908, plans for Ashland Place were announced in local newspapers in 1905. Ashland Place developers were the first in Mobile to use large lots, numerous live oaks, an irregular grid plan and entrance gates, all characteristic of the then popular "City Beautiful" concept.

### 9. Major Bibliographical References

See continuation sheet.

		<del></del>		
10. Geographi	cal Data			
Acreage of nominated property	40 <del>-</del> acres			
Quadrangle name <u>Mobile</u>			Quadranç	gle scale <u>1:24000</u>
UT M References				
	3 9 5 8 0 0 orthing	<b>B</b> 1 6 <b>Zone</b>	3 9 5 3 0 0 Easting	3 <sub>1</sub> 3 9 <sub>1</sub> 5 3 <sub>1</sub> 2 <sub>1</sub> 0  Northing
c 1 6 3 9 5 1 3 0 3	3 9 5 3 8 0	ם   1, 6	3  9, 4  9, 8, 0	3, 3  9, 5  4, 6, 0
	3 9 5 9 4 0	F   .		
G L L L		H		
Verbal boundary description	and justification		<del></del>	
See continuation sheet.				
List all states and counties fo	or properties overl	apping state or c	ounty boundaries	<b>.</b>
state NA	code	county		code
state	code	county		code
11. Form Prep	ared By			
Ellen Mertins,	Historian, AHC		ewer	
name/title Kevin Hunter, A	rchitectural Hi	storian, MHDC		
organization Mobile Histori	c Development C	ommission c	late February	1987
street & number P. O. Box	1827	t	elephone 205 43	38-7281
city or town Mobile		s	state Alaban	na 36633
12. State Histo	oric Pres	ervation	Officer C	ertification
The evaluated significance of this	property within the	state is:		
national	state	X local		
As the designated State Historic F 665), I hereby nominate this prope according to the criteria and proce	erty for inclusion in th	ne National Registe	r and certify that it h	
State Historic Preservation Office	r signature	hur men	Like-	
title State Historic Pres	ervation Office	r	date	5/9/20
For NPS use only				1000 -000 -000 -000 -000 -000 -000 -000
I hereby certify that this pro	perty is included in the	ne National Register		
Uny Jo	alaros	2	date	0/23/84
Keeper of the National Registe	er 🧪			
Attest:			date	1404246666666666666666666666666666666666
Chief of Registration				

FHR-8-300A (11/78)

UNITED STATES DEPARTMENT OF THE INTERIOR HERITAGE CONSERVATION AND RECREATION SERVICE

### NATIONAL REGISTER OF HISTORIC PLACES INVENTORY -- NOMINATION FORM

FOR HCRS USE ONLY
RECEIVED
DATE ENTERED.

#### **CONTINUATION SHEET**

ITEM NUMBER 9

PAGE

Mobile County Courthouse, Deeds and Probate Records

Mobile Municipal Archives, Building Permit Applications--- 1905 - 1928, 1934 - 1945

Mobile Municipal Archives, Building Permits--1928 - 1948

Mobile City Directories 1900 - 1970

1911 Mobile Map

1904 and 1925 Mobile Sanborn Maps

Mobile Press - Register--Annual Trade Editions 1900 - 1920

#### NATIONAL REGISTER OF HISTORIC PLACES INVENTORY -- NOMINATION FORM

FOR HCRS USE ONLY
RECEIVED
DATE ENTERED.

CONTINUATION SHEET

ITEM NUMBER 10

PAGE

1

See boundary line on district map. These boundaries include a concentration of architecturally significant residential structures built between 1908 and 1940. Boundary is determined by edges of Ashland Place Subdivision (1907) and Ivah L. Hogg Addition (1909).

Bounded on the north by the northern boundaries of Ashland Place and Hogg Subdivisions along the south side of Springhill Avenue.

Bounded on the east by the eastern boundary of Ashland Place Subdivision which forms the rear lot lines for properties along Ryan and Woodlands Avenues.

Bounded on the south by the southern boundary of Ashland Place Subdivision along the north side of Old Shell Road.

Bounded on the west by the western boundaries of Ashland Place and Hogg Subdivisions which form the rear lot lines for properties along Levert Avenue and Grand Boulevard.