


Form No. 10-301a (Pev. 10-7'+)

> UNITED STATES DEPARTMENT OF The INTERIOR NATIONAL PARK SERVICE

NATIONAL REGISTER OF HISTORIC PLACES PROPERTY PHOTOGRAPH FORM



SEE INSTRUCTIONS IN HOW TO COMPLETE NATIONAL REGISTER FORMS TYPE ALL ENTRIES ENCLOSE WITH PHOTOGRAPH

1 NAME

HISTORIC Douglas Municipal Airport

AND/OR COMMON

2 LOCATI	ON					- <u>n</u>		
CITY, TOWN	Las			;	VICINITY OF	COUNTY Cochise	STATE Arizona	
3 PHOTOI	REF	ERI	ENCE			ALSI SLA		
PHOTO CREDIT	U.	s.	Army	Air	Service	DATE OF PHOTO	3-23-29	

NEGATIVE FILED AT Douglas Municipal Airport

IDENTIFICATION

DESCRIBE VIEW, DIRECTION, ETC. IF DISTRICT, GIVE BUILDING NAME & STREET

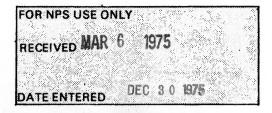
Aerial view looking E S E Camp Jones in the center Douglas in the foreground PHOTO NO , M



Form No. 10-301a (Pev. 10-7.)

> UNITED STATES DEPARTMENT OF THE INTERIOR NATIONAL PARK SERVICE

NATIONAL REGISTER OF HISTORIC PLACES PROPERTY PHOTOGRAPH FORM



SEE INSTRUCTIONS IN HOW TO COMPLETE NATIONAL REGISTER FORMS TYPE ALL ENTRIES ENCLOSE WITH PHOTOGRAPH

1 NAME

HISTORIC

Douglas Municipal Airport

AND/OR COMMON

LOCATION		
CITY, TOWNVICINITY OFVICINITY OF	COUNTY Cochise	state Arizona
PHOTO REFERENCE	State .	
PHOTO CREDIT Arizona State Parks Board	DATE OF PHOTO	1974
NEGATIVE FILED AT Arizona State Parks Board		

IDENTIFICATION

DESCRIBE VIEW, DIRECTION, ETC. IF DISTRICT, GIVE BUILDING NAME & STREET

Looking east

PHOTO NO 2 M



Form No. 10-301a (Pev. 10-7-)


> UNITED STATES DEPARTMENT OF THE INTERIOR NATIONAL PARK SERVICE

NATIONAL REGISTER OF HISTORIC PLACES PROPERTY PHOTOGRAPH FORM

FOR	NPS	JSE O	NLY		· · ·	
REC	EIVED	MAR	6 19	975		
• .						s
DATI	EENT	ERED	DEC	30	1975	i kan

SEE INSTRUCTIONS IN HOW TO COMPLETE NATIONAL REGISTER FORMS TYPE ALL ENTRIES ENCLOSE WITH PHOTOGRAPH


1 NAME HISTORIC DOU	glas Municipal Airport		
AND/OR COMMON	1		
2 LOCATION	I	**************************************	
CITY. TOWN	VICINITY OF	COUNTY Cochise	state 003
PHOTO CREDIT	FERENCE	DATE OF PHOTO	1925 or 1926
NEGATIVE FILED AT	Douglas Municipal Airport		
IDENTIFIC	ATION	in and the second	
Looking Planes	ction.etc.if district.give Building NAME & STREET ; north similar to those used in the ch carried bombs and machine §	border patrol guns	PHOTO NO 3 - 45 AR4 D.



Form No. 10-301a (Pev. 10-7-)

> UNITED STATES DEPARTMENT OF THE INTERIOR NATIONAL PARK SERVICE

NATIONAL REGISTER OF HISTORIC PLACES PROPERTY PHOTOGRAPH FORM



SEE INSTRUCTIONS IN HOW TO COMPLETE NATIONAL REGISTER FORMS TYPE ALL ENTRIES ENCLOSE WITH PHOTOGRAPH

Douglas 1	Municipal Airport		
AND/OR COMMON			
LOCATION			
CITY, TOWN	VICINITY OF	COUNTY	STATE
Douglas		Cochise	Arizona
PHOTO REFER	ENCE	CONST DECOMPTY	
PHOTO CREDIT U.S. A	Army Air Service	DATE OF PHOTO	10-13-36
NEGATIVE FILED AT	ouglas Municipal Airport		

and the second se

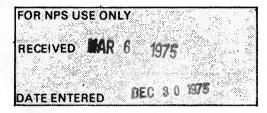
Aerial view looking s.e.



Form No. 10-301a (Pev. 10-7.)

UNITED STATES DEPARTMENT OF THE INTERIOR NATIONAL PARK SERVICE

NATIONAL REGISTER OF HISTORIC PLACES PROPERTY PHOTOGRAPH FORM



SEE INSTRUCTIONS IN HOW TO COMPLETE NATIONAL REGISTER FORMS TYPE ALL ENTRIES ENCLOSE WITH PHOTOGRAPH

1 NAME

HISTORIC	Douglas	Municipal	Airport
----------	---------	-----------	---------

AND/OR COMMON

LOCATION			
CITY, TOWN	VICINITY OF	Cochise	STATE Arizona
PHOTO REFEREN			/
PHOTO CREDIT		DATE OF PHOTO	Spring 1929
NEGATIVE FILED AT Doug	as Municipal Airport		
IDENTIFICATION	J	and the second second	
DESCRIBE VIEW, DIRECTION, ETC.	F DISTRICT, GIVE BUILDING NAME & STREET		PHOTO NO 5-75
Looking south			