# National Register of Historic Places Inventory—Nomination Form

For NPS use only received MAR 1 9 1986 date entered

See instructions in *How to Complete National Register Forms*Type all entries—complete applicable sections

1. Nam	1e				
historic					
and or common	North End	Histo	oric Residential D	istrict	
2. Loca	ation				
Rougstreet & number	east; Hunt Str on the south.			west; Verde Street y and Elm StreetsNy	
	zona	code	04 county	Coconino	<b>code</b> 005
	sification			COCONTINO	
Category  X district building(s) structure site object	Ownership public private both Public Acquisition N/A in process being considered	1	Status  X occupied X unoccupied Work in progress Accessible Yes: restricted Yes: unrestricted no	Present Use agriculture commercial educational entertainment government industrial military	museum park X private residence religious scientific transportation other:
4. Own	er of Prop	ert	У		
name	Multiple Owne	rship			
street & number	see forms				
city, town			vicinity of	state	
5. Loca	ation of Le	gal	Description	n	
courthouse, regi	stry of deeds, etc.	Coconi	ino County Recorde	r's Office	
street & number	Coconin	o Cour	nty Courthouse, E.	Aspen	
city, town	Flagstaff			state	Arizona
		n ir	n Existing S	urveys	
nitie Flagstaf	f Historic Prope	rties	Survey has this prop	erty been determined elig	jible? yes X n
······································	e 1985			federal state	county X loca
depository for su	rvey records Ari	zona S	State Parks Board,	State Historic Pre	servation Office
city, town	Phoenix			state	Arizona

#### 7. Description

Con	dition	
	exceilent	
X	good	
	fair	

\_\_\_ deteriorated
\_\_\_ ruins
\_\_ unexposed

Check one

X unaltered
X altered

Check one

X original site
X moved date

See Inventory Forms

#### Describe the present and original (if known) physical appearance

The North End Historic Residential District includes roughly 10 blocks at the northern edge of the Railroad Additon to the Flagstaff Townsite and includes portions of the Northeast Addition. Its boundaries are of an irregular shape extending south from Hunt Street to Cherry Street and east from Humphreys Street to Verde Street. Within the district the primary north-south streets such as Beaver, Leroux, and San Francisco give a strong visual sense of the historic character of the district with significant large houses from early periods located along the streetscape. Elm Street extends the width of the district with key residences on one end located at its western intersection with Humphreys Street and substantial bungalows and stone Period Revival houses clustered around its eastern intersection with Agassiz and Verde Streets. The irregular shape of its southern boundary results from exclusion of predominantly recent construction of both multi-residential and commercial uses.

Within the boundaries of the North End Historic Residential District are 90 properties. Seventy-six of these properties were built before 1935, which is 82% of the total number of buildings.

Sixty-eight out of those seventy-six historic properties have sufficient architectural integrity to qualify documentation on the "Arizona State Historic Property Inventory Form" and to be considered as contributing to the district.

The remaining 22 buildings were built after 1935 or have suffered a significant loss of architectural integrity. These properties are documented on the "Arizona Building Inventory Short Forms" and represent 20% of the total buildings in the district. These properties are considered non-contributing to the sense of place and time within the district.


Fourteen percent or twelve of the buildings in the district were built prior to 1901. This includes five well-preserved buildings constructed prior to 1892. Another 14% of the properties within the boundaries were built between 1901 and 1910.

By comparison, fifty-four percent of the total number were built during the second and third decades of the 20th century; twenty-four between 1910 and 1916 and twenty-five from 1916 to 1935.

The density of development within the North End Historic District is approximately four houses per acre.

1

# National Register of Historic Places Inventory—Nomination Form



Continuation sheet

Item number

7.

Page


2

#### NORTH END HISTORIC RESIDENTIAL DISTRICT

#### CONTRIBUTING PROPERTIES

INVENTORY NUMBER	NAME	ADDRESS
2–1	W.F. Jagger House	518 N. San Francisco
2–10	J.G. Verkamp House	623 N. San Francisco
2-11	Mrs. P. Callowill House	611 N. San Francisco
2–12	G.W. Jackel Sr. House	603 N. San Francisco
2-13	H.A. Yaeger House	23 E. Fine Avenue
2–15	John Marshall House	516 N. Leroux
2–16	E.A. Sliker House	602 N. Leroux
2–17	J.W. Francis House	612 N. Leroux
2–20	E.A. Baker House	620 N. Leroux
2–26	Lee Vishno House	623 N. Leroux
2-27A	house	619 N. Leroux
5-28A	house	418 N. Beaver
2–29	R.H. Cameron House	515 N. Leroux
2–56	Lewis Benedict House	607 N. Leroux
2-57	W.G. Dickinson House	601 N. Leroux
5–12	Joseph R. Treat House	303 N. Leroux
5-14	Catholic Church	16 W. Cherry

# National Register of Historic Places Inventory—Nomination Form



Continuation sheet 2

Item number


7

Page

3

INVENTORY NUMBER	NAME	ADDRESS
5–15	C.A. Greenlaw House	309 N. Leroux
5–23	David Babbitt House	319 N. Beaver
5–24	house	314 N. Beaver
5–27	C.A. Black House	414 N. Beaver
5-30	house	16 W. Elm
5-31	G.H. Coffin/F.D. Crable House	503 N. Leroux
5-32	house	507 N. Leroux
5–33	duplex	11-13 W. Elm
5-34	Frank Leaming House	421 N. Leroux
5-35	M.I. Powers House	415 N. Leroux
5–36	house	409 N. Leroux
5-37	house	403 N. Leroux
5-39	Al Sanford House	321 N. Leroux
5–40	E.M. Doe House	405 N. Beaver
5–44	H.D. Ross House	421 N. Humphreys
5–47	Episcopal Church of the Epiphany	421 N. Beaver
5–48	house	505 N. Beaver
5–49	house	110 W. Elm
5-50	Edward H. Beale House	114 W. Elm
5-51	E.F. John House	502 N. Humphreys

# National Register of Historic Places Inventory—Nomination Form



Continuation sheet 3 Item number 7 Page 4

INVENTORY NUMBER	NAME	ADDRESS
5-52	J.M. Clark House (NR)	503 N. Humphreys
5-53	house	212 W. Elm
6–4	E.S. Clark T.E. Pollock House	410 N. Leroux
6–5	J.H. Lind House	418 N. Leroux
6-6	Wilson House	422 N. Leroux
6-7	house	504 N. Leroux
6-11	house	413 N. Agassiz
6–12	Moran House	201 E. Elm
6–13	Zaluha House	209 E. Elm
6-14	house	402 N. Verde
6–15	house	4 N. Verde
6–16	house	6 N. Verde
6–17	house .	12 N. Verde
6-18	house	22 N. Verde
6–20	house	222 E. Elm
6–21	house	208 E. Elm
6–22	Alex A. Johnston House	202 E. Elm
6–23	house	124 E. Elm
6–25	J.D. Tissaw House	120 E. Elm
6-26	house	116 E. Elm
6-28	A.J. Diamond House	22 E. Elm
6–33	house	323 N. Agassiz

# National Register of Historic Places Inventory—Nomination Form

For NPS use only
received
Gate entered

Continuation sheet

4

item number

7


Page

**a** 

5

INVENTORY NUMBER	NAME	ADDRESS
6-45	house	318 N. Agassiz
6–46	duplex	322-324 N. Agassiz
6–47	house	202 E. Dale
6-49	house	210 E. Dale
6–50	duplex	203-209 E. Dale
6-51	house	321 N. Verde
6-58	Wilson House	424 N. Leroux
6-59	house	206 E. Dale
6-60	house	6 E. Dale

# National Register of Historic Places Inventory—Nomination Form



Continuation sheet	5	Item number 7	Page	6
		NORTH END HISTORIC RESIDENTIAL DISTRICT		
		NON-CONTRIBUTING PROPERTIES		

	NON-CONTRIBUTING PROPERTIES	
INVENTORY NUMBER	NAME	ADDRESS
2–2	E.M. Robinson House	522 N. San Francisco
2–3	building	604 N. San Francisco
2–19	house	616 N. Leroux
2-27	house	611 N. Leroux
2–28	2 houses	519 N. Leroux
5–13	2 buildings	10-17 W. Cherry
5–25	house	322 N. Beaver
5–26	house	404 N. Beaver
5-26A	house	419 N. Beaver
5–28	building	15-23 W. Elm
5–29	building	500 N. Beaver
5–38	house	10 W. Dale
6-7A	church	510 N. Leroux
6-24	house	507 N. Agassiz
6–27	building	112 E. Elm
6-27A	house	106 E. Elm
6-27B	house	102 E. Elm
2-14	house	25 E. Fine Avenue
2-18	house	614 N. Leroux
2–21	William Grant House	622 N. Leroux
6-8	house	15 E. Elm
6–48	house	410 N. Agassiz

#### 8. Significance

	Areas of Significance—C archeology-prehistoric agriculture architecture art commerce communications	community planning conservation economics	landscape architectur law literature military music philosophy politics/government	religion science sculpture social/ humanitarian theater transportation other (specify)
Specific dates	1882-1935	Builder/Architect Va	arious	

Statement of Significance (in one paragraph)

The North End Historic Residential District represents the history of Flagstaff in the context of community development and architecture. By contrast with the Flagstaff Townsite Historic District, the North End Historic District illustrates the settlement and development trend of the urban community which led to the social distinction between the two neighborhoods. The district encompasses a large collection of Flagstaff's most substantial domestic architecture, built principally by the town's upper-class citizens and ranging from the earliest period of community development in the late 1880s through the end of the historic period. The district contributes significantly to the understanding of Flagstaff's chronological expansion from the 19th century development of residential lots near the town center to the northward extension of the residential area during the early and mid-twentieth century. This chronology can be traced physically through the districts' distinctive architecture which represents all periods of stylistic design including unique local variations which contribute significantly to Flagstaff's architectural heritage.

#### ASSOCIATION WITH SIGNIFICANT INDIVIDUALS

The North End Historic District is also important for its association with a variety of individuals who played prominent roles in the origins and development of the community. The contributions of key individuals are summarized on the accompanying continuation sheets.

### 9. Major Bibliographical References

GPO 911-399

See MRA Nomination, and North End continuation sheet 10, item 9, p.2

10.	Geograp	hical Data				
Acreage of	nominated proper	tv 28 acres				
Quadrangi	e name <u>Flagsta</u>	ff West		(	Quadrangle so	cale $1 - 24,000$
UTM Refer				•		
<b>A</b>			р,			
	4 4 11 51610 Easting	3 18 9 15 5 12 10 Northing	$egin{array}{c} B & \ \ \ \ \ \ \ \ \ \ \ \ \ \ \ \ \ \ $	4 4 10 Easting		8 9 15 7 14 10 rthing
$c \begin{bmatrix} 1 & 2 \end{bmatrix}$	4 4 0 9 0 0	3 8 9 5 5 2 0	D 1 <sub>12</sub>	4 4 0	0,0,0 3	8 9 5 3 0 0
E 112	4 4 1 4 10 10	318 9 15 1 12 10	F			
G L			н		نا لننا	
Verbal bo	undary descript	ion and justification		-		
		See Continuation	Sheet			
List all st	ates and countie	es for properties over	lapping state or c	ounty bou	ındaries	***************************************
state	N/A	code	county			code
state		code	county			code
11. I	Form Pre	epared By				
name/title	Jim Woodwa	_ <del>_</del>			Research	
	Architectu	ral Historian	νe	boran Ho	use, Kesea	rch Associate
organizatio	n Janus	Associates, Inc.		date	July 1985	
street & nu	mber 602 No	rth 7th Street	t	elephone	(602) 254-	-0826
city or towr	Phoeni	x		state	Arizona	Zip 85006
12. \$	State His	storic Pres	ervation	Offic	er Cer	tification
The evaluat	ted significance of	this property within the	state is:			
	national	state	_X local			
665), i herel	by nominate this p	ric Preservation Officer to roperty for inclusion in the procedures set forth by the	he National Registe	r and certify	vation Act of the	1966 (Public Law 89– een evaluated
State Histor	ric Preservation Of	fficer signature	mra In	( el A	a	
title Sta	Attistace	greser at	in Office		date &	6.20, 1886
For NPS	use only	•				,
I here	by certify that this	property is included in the	he National Register	r		
Keeper	of the National Re	<b>XUMAN</b>			date	7/30/86
Attest:					date	
	Registration				VELE	

## National Register of Historic Places Inventory—Nomination Form

For NPS use only
received
date entered

Continuation sheet

6

Item number

8

Page 2

EUGENE A. SLIKER (2-16) (b. N.D., d. N.D.)

The son of pioneer Cincinnati family, E.A. Sliker moved to Flagstaff in 1890. There he affiliated with the Arizona Lumber and Timber Company and worked as administrator for the company for most of his adult life. In 1906 he married Frances Bury, one of the first teachers at the Northern Arizona Normal School.

Major Contributions: Sliker was a life-long Republican and held many administrative positions within that party. As Secretary of the Board of Education of the Northern Arizona Normal School, he helped place that institution on firm financial grounds. His name is most closely associated, however, with the Arizona Lumber and Timber Company, for which he was cashier and director for many years.

RALPH CAMERON (2-29) (b. 1863, d. 1953)

Cameron was born in Maine and moved to Arizona Territory at age 20. He worked first as a woodsman, then operated a store in Flagstaff. He was active in livestock transactions, mercantile business, and mining. As an entrepreneur and politician, Ralph Cameron gained national prominence in his efforts to develop private interests in the Grand Canyon and to block designation of that area as a national park.

Major Contributions: Cameron owned and operated one of Flagstaff's earliest general stores, sold to the Babbitt Brothers in the late 1880s. Cameron was one of the first to realize the advantages of brick and stone in rebuilding the fire-plagued town, and promoted such materials in speeches and editorials. He played an active role in the formation of Coconino County, separated from Yavapai County in 1891. He served as county sheriff from 1891 to 1892 and from 1894 to 1898. Elected a county supervisor from 1905 to 1907, Cameron served as chairman of that body. From 1909 to 1912 he was a delegate to the 61st and 62nd Congresses, during which time he successfully sponsored a bill to grant land to the Lowell Observatory. His political career culminated in 1920 with his election to the United States Senate, where he served from 1921 to 1927.

Cameron engaged in mica mining in North Carolina and Georgia, and in gold mining in Arizona and California. He held mines in the Grand Canyon and constructed the Bright Angel Trail. Fearing that federal development of the canyon would erode private interests, he led Senate opposition to its designation as a national park.

## National Register of Historic Places Inventory—Nomination Form

For NPS use only received date entered

Continuation sheet

7

Item number

8

Page 3

#### CHARLES A. GREENLAW (5-15) (b. 1855, d. 1920)

A native of New Brunswick, C.A. Greenlaw moved at an early age to Maine. Growing up in a timber company, he learned every aspect of the lumber business. While in his twenties, he lumbered in Minnesota and Colorado. He moved to Flagstaff in 1882, six months before the arrival of the railroad, and worked for the Ayer Lumber Company while homesteading a claim east of town. In 1883, he married Ella Lamport, daughter of surveyor James Lamport. With brother Edward, Charles in 1886 formed the Greenlaw Brothers, lumber merchants. His major accomplishment lies in the development of the lumber industry in northern Arizona.


Major Contributions: As senior partner and manager of Greenlaw Brothers (later the Greenlaw Lumber Company), Charles operated mills in Flagstaff and at the Upper Lake Mary dam site southeast of town. Around the turn of the century he constructed a sawmill at Cliffs, east of Flagstaff; the mill set national records for production in the early twentieth century. He promoted oil development locally and in California, and was a major stockholder in the Flagstaff Oil Company. A Republican, Charles Greenlaw was appointed to the Coconino County Board of Supervisors in 1898 and served for two years.

#### DAVID BABBITT (5-23) (b. 1858, d. 1922)

Born in Cincinnati, Ohio, David Babbitt was the eldest son of David and Catherine Babbitt. He was educated in public schools and later attended St. Xavier's College in Cincinnati. In 1882 he opened a grocery store in that city, and was soon joined in the enterprise by his brothers, George, William and Charles. In 1886, the brothers disposed of their Cincinnati interests and relocated to Flagstaff, where they founded the C O Bar Ranch. A decline in cattle prices encouraged the brothers to diversify. Backed by his father-in-law, David Babbitt opened a hardware store and quickly expanded into the general mercantile business. The brothers pooled their funds in 1889 to form the Babbitt Brothers Trading Company. David Babbitt became one of the outstandingly successful businessmen in the history of northern Arizona.

Major Contributions: David Babbitt and brothers founded the C O Bar Ranch in 1886; it grew to the the largest ranch in northern Arizona. The Babbitt mercantile store also expanded to become the largest business of its kind in the area, with branches in seven towns and several trading posts on the Navajo and Hopi Reservations. David was the first president

## National Register of Historic Places Inventory—Nomination Form



Continuation sheet 8 Item number 8 Page 4

of the Babbitt Brothers Trading Company. He started the family car sales dealership in 1909; in the 1920s the dealership was split from the trading company at the request of the Ford Motor Company. Circa 1911, David Babbitt bought all unsold railroad lots east of Agassiz Street and in Section 15 at Flagstaff and began to subdivide, thereby expanding the residential area of the town. In 1921, with R.E. Taylor, Babbitt purchased a large tract of land north of the city and created another subdivision. He held mining interests in the Grand Canyon and in the Copper King mine. A former mayor of Flagstaff, David Babbitt also served as city councilman.

#### M.I. POWERS (5-35) (b. N.D., d. N.D.)

M.I. Powers was born in Iowa and earned a degree in civil engineering from the University of Iowa. Moving to Flagstaff in 1900, he soon found employment at the Arizona Central Bank. In 1905 he resigned, organized a bank in Nevada, then purchased the Gosney-Perkins Bank in Flagstaff, changing its name to the Citizens Bank. Citizens Bank merged with the Arizona Central Bank in the 1920s, and Powers was named general manager of the consolidation. He was a prominent Flagstaff banker and a successful sheep and cattleman.

Major Contributions: As banker, businessman, and concerned citizen, M.I. Powers held many offices. In 1919 he was president of the Arizona State Bankers' Association. He was also vice president of the National Wool Growers' Association and president of the American Bankers' Association. He chaired both the Coconino County Highway Commission and the county chapter of the American Red Cross. A member of the Northern Arizona Normal School Board, Powers was vice president, treasurer, and principal stockholder of the Atlas Fire Brick Company of Los Angeles.

#### THOMAS E. POLLOCK, SR. (6-4) ) (b.1868, d. 1938)

Thomas Pollock was born in Lafayette County, Wisconsin, son of Thomas J. and Martha V. Pollock. As a young man, he engaged in mercantile business in Zearing, Iowa. Moving to Flagstaff in 1895, he soon became owner and president of the Arizona Central Bank. In 1909, he married Mary Morton, then a teacher at the Northern Arizona Normal School. A former Flagstaff mayor and champion of many civic causes, Pollock achieved recognition as one of the ablest financiers in the Southwest.

## National Register of Historic Places Inventory—Nomination Form

For NPS use only
received
date entered

Continuation sheet

9

Item number

8

Page

5

Major Contributions: Pollock early distinguished himself as a leading spirit in representing the interersts of bank depositors. When the Arizona Bank failed in the 1890s, Pollock sought restoration of certain assets; stockholders received 51% from a defunct institution which, before Pollock's intervention, was predicted to return not more than 20%. As president and owner of the Arizona Central Bank of Flagstaff, Pollock at one time operated branches at Kingman, Williams, Chloride, and McNary. In the 1920s, the Arizona Central Bank meged with the Citizens Bank, and M.I. Powers was placed in charge of the consolidation.

Pollock was elected mayor in 1900 and served in that capacity from 1901 to 1903. He was one of the original members of the Board of Education of the Northern Arizona Normal School, and served several terms as commissioner for the state fair. An advocate of better transportation, Pollock was a member of the Northern Arizona Good Roads Association, which in the 1910s successfully lobbied for the construction of a transcontinental highway through northern Arizona.

During World War I Pollock held controlling interest in British Columbia coal mines and operated a steamship line to transport the coal to world markets. He also owned coal mines in Utah and was president of the Diamond Coal Company of Gallup, New Mexico.

In 1917 he established the Apache Lumber Company, built its sawmill at McNary, and constructed the 72-mile Apache Railroad to connect the mill with the Santa Fe Railroad at Holbrook. This \$6-7 million enterprise further extended the lumber industry in northern Arizona. With Joe C. Dolan, Pollock later organized the Flagstaff Lumber Company.

Pollock was also a wool grower, cattleman, racehorse breeder, and investment counselor. In 1913, he was vice president of the Red River Land and Cattle Company. He owned a stable and private track near Flagstaff, and for a time was considered one of the most successful racehorse breeders in the state. At the time of his death, he was president of the Chino Valley Land and Cattle Company, the Grapevine Land and Sheep Company, The Willaha Sheep Company, and the T.E. Pollock Investment Company. He was also a director of the Arizona State Wool Growers' Association and a member of the executive board of the National Wool Growers' Association.

### United States Department of the Interior Heritage Conservation and Recreation Service

## National Register of Historic Places Inventory—Nomination Form



Continuation sheet Bibliographical References

Page 2

- Parker, Bud, Representative of Four Corners Pipeline Company to Don Abbe. Oral Interview 5-27-80.
- Price, William N. and Martin, Toney to John V. Young, August 5, 1968. Manuscript letter, 2 lvs. "Antique Bridges" File, Structures Section, Arizona Department of Transportation, Phoenix, Arizona.
- Wesch, W.P., "Little Colorado Bridge at Cameron," October 3, 1941. 2 lvs. "Antique Bridges" File, Structures Section, Arizona Department of Transportation, Phoenix, Arizona.

Item number 9

- Wesch, W.P., et al, to W.R. Hutchins, et al, December 1, 1941. Manuscript report on Cameron Bridge. 6 lvs. "Antique Bridges" File, Structures Section, Arizona Department of Transportation, Phoenix, Arizona.
- Wesch, W.P. and F.D. Hartford, "Report on Cameron Bridge," Phoenix: Arizona Department of Transportation, 1941. 10 p.

## National Register of Historic Places Inventory—Nomination Form

For NIPS use certs
received
date entered

Continuation sheet

11

Item number

10.

Page

1


#### NORTH END HISTORIC RESIDENTIAL DISTRICT

Beginning at the SW corner of Block 44 then N along W line of said block to the NW corner of Lot 14, Block 44, then W along the N line of Lot 23, Block 45 a distance of 100 feet from the NE corner of said lot, then N along a line parallel with the Beaver Street R.O.W. to the NW corner of Lot 4, Block 55, then W to the NW corner of Lot 6 then N along the centerline of the N-S alley of Block 55 to the N line of said block, then W to the NW corner of said block then S along the W line of said block to the SW corner of Lot 15, then W to the SW corner of Lot 22, Block 5B, then N along the E line of the N-S alley of said block, to the centerline of the E-W alley of Block 6B then E along said centerline to its intersection with the centerline of the N-S alley of Block 64 then N along said centerline to the N line of Block 74 then E along the N line of said block to the NE corner of Block 73, then S to the SE corner of Lot 21, Block 73, then E along the N line of Lot 15, Block 62 to its intersection with the centerline of the N-S alley of Block 62 then S along said centerline to a point 64 feet south of the NW corner of Lot 6, Block 62, then E along a line parallel with the Elm street R.O.W. line to the E line of Lot 1, Block 61 then S along said E line to the SE corner of Lot 7, Block 51-A, then E 50' then S 125 feet, then W to the SE corner of Lot 12, Block 51-A, then S to the SW corner of Lot 13, Block 40, then W to the SW corner of Lot 2, Block 41, then S to the SW corner of Lot 5, Block 41, then W to the SW corner of Lot 20, then N to the NW corner of Lot 20, then W to a point along the S line of Lot 22, Block 42, 92 feet W of the E line of said block then N along a line parallel with the E line of said block to the N line of said block, then E to the NE corner of said block, then N to the NE corner of Lot 1, Block 52, then W to the NW corner of Lot 6, Block 52, then N along the centerline of the N-S alley of said block to the N line of said block, then W along said N line to a point 92 feet W of the NE corner of Lot 19, Block 53, then S along a line parallel with the E R.O.W. line of San Francisco Street to a point 61 feet N of the S line of Block 53, then W along a line parallel with the S line of said block, to the W line of said block, then S along said W block to the SW corner of Block 43, then W along the S line of Block 44 to the Point of Beginning.

# NORTH END HISTORIC RESIDENTIAL DISTRICT CONTRIBUTING PROPERTIES

IDENTIFICATION Flagstaff Multiple SURVEY AREA NAME: Resource Area	COUNTY:Coconino SURVEY SITE: 2-1 USGS QUAD:
HISTORIC NAME: Walter F. Jagger House	T R S / ¼ OF THE ¼
ADDRESS/LOCATION: 518 N. San Francisco	итм
CITY/TOWN: Flagstaff	Description (contd.)
TAX PARCEL NUMBER: 101-10-15	ROOF TYPE: gable with jerkinheads
OWNER: Steel, Wm. J. & Dorothy	ROOF SHEATHING: asphalt shingles
OWNER ADDRESS: 516 N. San Fransico	
Flagstaff, AZ 86001	EAVES TREATMENT: exposed rafters
HISTORIC USE: residence	
PRESENT USE: residence	WINDOWS: 1/1 double hung wood; fixed
BUILDING TYPE: house	sash
STYLE: Bungalow	ENTRY: offset/recessed - 1 lite wood
CONSTRUCTION DATE: 1910-1916	door, original
ARCHITECT/BUILDER:	PORCHES: recessed entry porch
INTEGRITY: altered minor	
CONDITION: good	STOREFRONTS: Not Applicable
DESCRIPTION	
STORIES: 1 DIMENSIONS: (1)35 (w) 30	NOTABLE INTERIOR: Unknown
STRUCTURAL MATERIAL: unknown	
	OUTBUILDINGS: garage
FOUNDATION MATERIAL: unknown	
	ALTERATIONS:
WALL SHEATHING: stucco	
	PHOTOGRAPH
APPLIED ORNAMENT:	PHOTOGRAPHER: Woodward
	5일 / .
SKETCH MAP:	12.

See Attached Survey Map



ADDITIONAL DESCRIPTION/ANALYSIS (annotated form):
CTONTETONNOE
SIGNIFICANCE:
AREAS OF SIGNIFICANCE: COMMERCE COMMUNITY PLANNING ECONOMICS  EXPLORATION/SETTLEMENT X GOVERNMENTAL MILITARY RELIGION SCIENCE
THEATRETRANSPORTATIONTOURISMOTHER(specify) INDUSTRYARCHITECTURE_X
HISTORIC ASSOCIATIONS (be concise):
PROMINENT OCCUPANT/HISTORIC ASSOCIATION(S) Built as a residence for Walter F. Jagger,
prominent businessman and president of the Flagstaff Mercantile Company.
RELATIONSHIP TO LOCAL DEVELOPMENT <u>during Flagstaff's second major building boom.</u>
CULTURAL AFFILIATIONS
ARCHITECTURAL MERIT A good representative of a large Bungalow style house.
MAJOR ARCH. FORM/MATERIAL Illustrates popular local use of malpais rock in residential architectural detailing.
ENGINEERING/STRUCTURAL
DISTRICT/STREETSCAPE CONTRIBUTION
DISCUSSION AS REQUIRED:
CONTEXT: ISOLATED/RURAL RESIDENTIAL STREET X COMMERCIAL CENTRAL SQUARE
CBD: OTHER:
BIBLIOGRAPHY/SOURCES: SEE SURVEY REPORT BIBLIOGRAPHY
LISTING IN OTHER SURVEYS:
NATIONAL REGISTER STATUS:
LISTED DETERMINED ELIGIBLE DETERMINED NOT ELIGIBLE NOT EVALUATED
DETERMINED ELIGIBLE DETERMINED NOT ELIGIBLE NOT EVALUATED
COMMENTS/DEVELOPMENT PLANS/THREATS:
SURVEYOR Woodward SURVEY DATE 1985 DATE FORM COMPLETED 6/85

والمراب	
IDENTIFICATION Flagstaff Multiple	COUNTY: Coconino SURVEY SITE: 2-10
SURVEY AREA NAME: Resource Area	USGS QUAD:
HISTORIC NAME: J.G. Verkamp House	T R S / ¼ OF THE ¼
ADDRESS/LOCATION: 623 N. San Francisco	UTM
CITY/TOWN: Flagstaff	Description (contd.)
TAX PARCEL NUMBER: 101-8-9	ROOF TYPE: gable
OWNER: McDonald, Walter & Marjorie	ROOF SHEATHING: asphalt shingles
OWNER ADDRESS: 623 N. San Franciso	
Flagstaff, AZ 86001	EAVES TREATMENT: exposed rafters
HISTORIC USE: residence	
PRESENT USE: residence	WINDOWS: 6/6 double hung wood
BUILDING TYPE: house	
STYLE: Bungalow	ENTRY: offset - recessed - wood door
CONSTRUCTION DATE: 1916	
ARCHITECT/BUILDER:	PORCHES: offset - recessed entry porch
INTEGRITY: altered minor	with two piers - possibly later modification
CONDITION: good	STOREFRONTS: Not Applicable
DESCRIPTION	
STORIES: 13 DIMENSIONS: (1) 50 (w) 40	NOTABLE INTERIOR: Unknown
STRUCTURAL MATERIAL: wood	
	OUTBUILDINGS: garage
FOUNDATION MATERIAL: stone	,
	ALTERATIONS: later modifications to
WALL SHEATHING: clapboard	second story - Period Revival style
	PHOTOGRAPH
APPLIED ORNAMENT: half timbering at second	PHOTOGRAPHER: Woodward
level dormer	
SKETCH MAP:	
See Attached	
Survey Map	
The second secon	
	Tomas and the second

ADDITIONAL DESCRIPTION/ANALYSIS (annotated form):
CICNIEICANCE.
SIGNIFICANCE:
AREAS OF SIGNIFICANCE: COMMERCE COMMUNITY PLANNING ECONOMICS
EXPLORATION/SETTLEMENT X GOVERNMENTAL MILITARY RELIGION SCIENCE
THEATRE TRANSPORTATION TOURISM OTHER(specify) INDUSTRY ARCHITECTURE X
HISTORIC ASSOCIATIONS (be concise):
PROMINENT OCCUPANT/HISTORIC ASSOCIATION(S) Built as residence of J.G. Verkamp, important
Flagstaff businessman and regional stockman.
RELATIONSHIP TO LOCAL DEVELOPMENT Illustrates expansion of residential district during Flagstaff's second major building boom. CULTURAL AFFILIATIONS
ARCHITECTURAL MERIT A good representative of the large Bungalow style.
MAJOR ARCH. FORM/MATERIAL Style to conform to changing stylistic tastes of the Period
Revival style.
ENGINEERING/STRUCTURAL
DISTRICT/STREETSCAPE CONTRIBUTION
DISCUSSION AS REQUIRED:
territoria de la companya de la com La companya de la co
CONTEXT: ISOLATED/RURAL RESIDENTIAL STREETX COMMERCIAL CENTRAL SQUARE
CBD: OTHER:
BIBLIOGRAPHY/SOURCES: SEE SURVEY REPORT BIBLIOGRAPHY
LISTING IN OTHER SURVEYS:
NATIONAL REGISTER STATUS:
LISTED DETERMINED ELIGIBLE DETERMINED NOT ELIGIBLE NOT EVALUATED
COMMENTS/DEVELOPMENT PLANS/THREATS:
our and perseonnent removing them.
CUDVEYOD Woodward CUDVEY DATE 1000 DOTT
SURVEYOR Woodward SURVEY DATE 1985 DATE FORM COMPLETED 6/85

	2-11
IDENTIFICATION Flagstaff Multiple	COUNTY: Coconino SURVEY SITE: 2-11
SURVEY AREA NAME: Resource Area	USGS QUAD:
HISTORIC NAME: House	TRS/
ADDRESS/LOCATION: 611 N. San Francisco	UTM
CITY/TOWN: Flagstaff	Description (contd.)
TAX PARCEL NUMBER: 101-8-10	ROOF TYPE: hip
OWNER: Geolitz, Harry G. & Valerie	ROOF SHEATHING: asphalt shingles
OWNER ADDRESS: 611 N. San Fransico	
Flagstaff, AZ 86001	EAVES TREATMENT: exposed rafters with
HISTORIC USE: residence	facia
PRESENT USE: residence	WINDOWS: multi-lite/l double hung wood
BUILDING TYPE: house	
STYLE: Bungalow	ENTRY: central - 6 lite/3 panel Mission
CONSTRUCTION DATE: 1910-1916	style door, original
ARCHITECT/BUILDER:	PORCHES: central hip roof entry porch
INTEGRITY: altered minor	with shingled columns
CONDITION: good	STOREFRONTS: Not Applicable
DESCRIPTION	
STORIES: 1 DIMENSIONS: (1) 30 (w) 40	NOTABLE INTERIOR: <u>Unknown</u>
STRUCTURAL MATERIAL: wood	
	OUTBUILDINGS: garage
FOUNDATION MATERIAL: stone	
	ALTERATIONS:
WALL SHEATHING: wood shingles	
	PHOTOGRAPH
APPLIED ORNAMENT:	PHOTOGRAPHER: Woodward
SKETCH MAP:	
See Attached Survey Map	
	,

ADDITIONAL DESCRIPTION/ANALYSIS (annotated form):
SIGNIFICANCE:  AREAS OF SIGNIFICANCE: COMMERCE COMMUNITY PLANNING ECONOMICS  EXPLORATION/SETTLEMENT X GOVERNMENTAL MILITARY RELIGION SCIENCE  THEATRE TRANSPORTATION TOURISM OTHER(specify)
INDUSTRY ARCHITECTURE X
HISTORIC ASSOCIATIONS (be concise):  PROMINENT OCCUPANT/HISTORIC ASSOCIATION(S) Occupied in 1916 by Mrs. P. Caldwell and in 1929 was the residence of G.W. Jackel.  RELATIONSHIP TO LOCAL DEVELOPMENT during flagstaff specific building boom.  CULTURAL AFFILIATIONS  ARCHITECTURAL MERIT A good representative of the Bungalow style with variation of "California" and "Craitsman" Bungalow influence seen in (cont.)  MAJOR ARCH. FORM/MATERIAL A good illustration of the popular local use of wood shingle walls in wood frame residential construction.  ENGINEERING/STRUCTURAL  DISTRICT/STREETSCAPE CONTRIBUTION  DISCUSSION AS REQUIRED:  shingled walls and hipped roof forms.
CONTEXT: ISOLATED/RURAL RESIDENTIAL STREET X COMMERCIAL CENTRAL SQUARE CBD: OTHER:
BIBLIOGRAPHY/SOURCES: SEE SURVEY REPORT BIBLIOGRAPHY
LISTING IN OTHER SURVEYS:
NATIONAL REGISTER STATUS:
LISTED DETERMINED ELIGIBLE DETERMINED NOT ELIGIBLE NOT EVALUATED
COMMENTS/DEVELOPMENT PLANS/THREATS:
SURVEYOR_ Woodward SURVEY DATE 1985 DATE FORM COMPLETED 6/85

ARIZONA STATE HISTORIC	TIOL DILL I II V DI VI OILI
IDENTIFICATION Flagstaff Multiple SURVEY AREA NAME: Resource Area	COUNTY:Coconino SURVEY SITE: 2-12 USGS QUAD:
HISTORIC NAME: Gus W. Jackel, Sr. House	
ADDRESS/LOCATION: 603 N. San Francisco	UTM
CITY/TOWN: Flagstaff	Description (contd.)
TAX PARCEL NUMBER: 101-8-11	ROOF TYPE: gable
OWNER: Wolfe, Ruth F.	ROOF SHEATHING: asphalt shingles
OWNER ADDRESS: 603 N. San Fransico	
Flagstaff, AZ 86001	EAVES TREATMENT: exposed rafters
HISTORIC USE: residence	
PRESENT USE: residence	WINDOWS: multi-lite/1 double hung wood -
BUILDING TYPE: house	(Mission style)
STYLE: Bungalow	ENTRY: central - 1 lite/3 panel Mission
CONSTRUCTION DATE: 1913	style door - original
ARCHITECT/BUILDER: John Wester, builder	PORCHES: central entry porch with gable
INTEGRITY: altered minor	roof
CONDITION: good	STOREFRONTS: Not Applicable
DESCRIPTION	<b>-</b>
STORIES: 1 DIMENSIONS: (1) 50 (w) 40	NOTABLE INTERIOR: Unknown
STRUCTURAL MATERIAL: wood	
	OUTBUILDINGS: garage and residential
FOUNDATION MATERIAL: stone	
the contract of the contract o	ALTERATIONS:
WALL SHEATHING: asbestos tile	
W/ILL 3/14/11/2/10	PHOTOGRAPH
APPLIED ORNAMENT: stained glass windows	PHOTOGRAPHER: Woodward
at front facade	
SKETCH MAP:	
See Attached Survey Map	

ADDITIONAL DESCRIPTION/ANALYSIS (annotated form):
SIGNIFICANCE:
AREAS OF SIGNIFICANCE: COMMERCE COMMUNITY PLANNING ECONOMICS
EXPLORATION/SETTLEMENT_X GOVERNMENTAL MILITARY RELIGION SCIENCE
THEATRE TRANSPORTATION TOURISM OTHER(specify) INDUSTRY ARCHITECTURE X
HISTORIC ASSOCIATIONS (be concise):
PROMINENT OCCUPANT/HISTORIC ASSOCIATION(S) Built as a residence for G.W. Jackel,
long-time cashier for the Babbitt Brothers Trading Company.
RELATIONSHIP TO LOCAL DEVELOPMENT Illustrates the expansion of the residential distric
CULTURAL AFFILIATIONS  A combigation to describe the large Burgelow study
ARCHITECTURAL MERIT A sophisticated representative of the large Bungalow style.
MAJOR ARCH. FORM/MATERIAL architectural details.
ENGINEERING/STRUCTURAL
DISTRICT/STREETSCAPE CONTRIBUTION
DISCUSSION AS REQUIRED:
CONTEXT: ISOLATED/RURAL RESIDENTIAL STREETX COMMERCIAL CENTRAL SQUARE CBD: OTHER:
BIBLIOGRAPHY/SOURCES: SEE SURVEY REPORT BIBLIOGRAPHY
LISTING IN OTHER SURVEYS:
NATIONAL REGISTER STATUS:
LISTED DETERMINED ELIGIBLE DETERMINED NOT ELIGIBLE NOT EVALUATED
COMMENTS/DEVELOPMENT PLANS/THREATS:
COMPLETED DE VELOTIMENT - FEMILY TIMENTS.
CUDUCYOD Hoodmand CUDUCY DATE 1005
SURVEYOR Woodward SURVEY DATE 1985 DATE FORM COMPLETED 6/85

والمراب	والتراكي والمراجع والم
IDENTIFICATION Flagstaff Multiple SURVEY AREA NAME: Resource Area	COUNTY: Coconino SURVEY SITE: 2-13 USGS QUAD:
HISTORIC NAME: House	T R S /_ ½ OF THE ½
ADDRESS/LOCATION: 23 E. Fine Avenue	UTM
	Description (contd.)
CITY/TOWN: Flagstaff TAX PARCEL NUMBER: 101-9-6	ROOF TYPE: hip
OWNER: Barnes, Inis I.	ROOF SHEATHING: asphalt shingles
OWNER ADDRESS: 929 W. Palm Lane	
Phoenix, AZ 85007	EAVES TREATMENT: box cornice
HISTORIC USE: residence	
PRESENT USE: residence	WINDOWS: 1/1 double hung wood with shutters
BUILDING TYPE: house	
STYLE: Georgian Revival	ENTRY: central, pedimented with sidelights
CONSTRUCTION DATE: 1916-1918	door - non-original
ARCHITECT/BUILDER:	PORCHES:
INTEGRITY: altered minor	
CONDITION: good	STOREFRONTS: Not Applicable
DESCRIPTION	
STORIES: 2 DIMENSIONS: (1) 50 (w) 30	NOTABLE INTERIOR: Unknown
STRUCTURAL MATERIAL: brick/wood	
	OUTBUILDINGS: garage and residential
FOUNDATION MATERIAL: unknown	outbuilding
	ALTERATIONS: flagstone at entry
WALL SHEATHING: brick/stucco	
	PHOTOGRAPH
APPLIED ORNAMENT: 2 corbelled chimneys	PHOTOGRAPHER: Woodward

SKETCH MAP:

See Attached Survey Map



ADDITIONAL DESCRIPTION/ANALYSIS (annotated form):
SIGNIFICANCE: AREAS OF SIGNIFICANCE: COMMERCE COMMUNITY PLANNING ECONOMICS  EXPLORATION/SETTLEMENT X GOVERNMENTAL MILITARY RELIGION SCIENCE  THEATRE TRANSPORTATION TOURISM OTHER(specify)  INDUSTRY ARCHITECTURE X
HISTORIC ASSOCIATIONS (be concise):  PROMINENT OCCUPANT/HISTORIC ASSOCIATION(S) Occupied in 1929 by area stockman, Harlow Yaeger.  RELATIONSHIP TO LOCAL DEVELOPMENT Illustrates the continued growth of the district CULTURAL AFFILIATIONS  ARCHITECTURAL MERIT Unique local representative of the Georgian Revival style, built MAJOR ARCH. FORM/MATERIAL In the style's period of popularity.  ENGINEERING/STRUCTURAL DISTRICT/STREETSCAPE CONTRIBUTION Dominant visual location at major street intersection DISCUSSION AS REQUIRED:
CONTEXT: ISOLATED/RURAL RESIDENTIAL STREET X COMMERCIAL CENTRAL SQUARE CBD: OTHER:
BIBLIOGRAPHY/SOURCES: SEE SURVEY REPORT BIBLIOGRAPHY
LISTING IN OTHER SURVEYS:  NATIONAL REGISTER STATUS:  LISTED DETERMINED ELIGIBLE DETERMINED NOT ELIGIBLE NOT EVALUATED
COMMENTS/DEVELOPMENT PLANS/THREATS:  SURVEYOR Woodward SURVEY DATE 1985 DATE FORM COMPLETED 6/85
SURVEYOR Woodward SURVEY DATE 1985 DATE FORM COMPLETED 6/85

.

THEIL THE THE	THOI DIEL T THE DIEL OF
IDENTIFICATION Flagstaff Multiple SURVEY AREA NAME: Resource Area	COUNTY Coconino SURVEY SITE: 2-15 USGS QUAD:
HISTORIC NAME: John Marshall House	TRS/¼ OF THE¾
ADDRESS/LOCATION: 516 N. Leroux	ÚTM
CITY/TOWN: Flagstaff	Description (contd.)
TAX PARCEL NUMBER: 101-9-4	ROOF TYPE: gable
OWNER: Barnes, Inis I.	ROOF SHEATHING: asphalt shingles
OWNER ADDRESS: 929 W. Palm Lane	
Phoenix, AZ 85007	EAVES TREATMENT: box cornice
HISTORIC USE: residence	
PRESENT USE: residence	WINDOWS: leaded glass/1 double hung wood
BUILDING TYPE: house	and 1/1 double hung wood
STYLE: Neo-Colonial	ENTRY: offset/recessed - 2 doors -
CONSTRUCTION DATE: * built 1901	1 lite/8 panel original; wood Classical columns
ARCHITECT/BUILDER:	PORCHES: wraparound
INTEGRITY: altered minor	
CONDITION: good	STOREFRONTS: Not Applicable
DESCRIPTION	
STORIES: 1 DIMENSIONS: (1) 50 (w) 30	NOTABLE INTERIOR: Unknown
STRUCTURAL MATERIAL: wood	
	OUTBUILDINGS:
FOUNDATION MATERIAL: stone .	·
	ALTERATIONS:
WALL SHEATHING: shiplap	
	PHOTOGRAPH
APPLIED ORNAMENT: denticulation at porch	PHOTOGRAPHER: Woodward
	-
SKETCH MAP:	

See Attached Survey Map




SIGNIFICAN	VCE:	ヿ
AREAS OF S	SIGNIFICANCE: COMMERCE COMMUNITY PLANNING ECONOMICS	_
EXPLO	RATION/SETTLEMENT X GOVERNMENTAL MILITARY RELIGION SCIENCE	
	RETRANSPORTATIONTOURISMOTHER(specify) JSTRYARCHITECTURE_X	_
HISTORIC /	ASSOCIATIONS (be concise):	
PROMIN	NENT OCCUPANT/HISTORIC ASSOCIATION(S)	_
	Illustrates the character of residential developme	nt
	Illustrates the character of residential developme IONSHIP TO LOCAL DEVELOPMENT in district during the first decade of the 20th ce	nt
	RAL AFFILIATIONS	-
MA 10D	TECTURAL MERIT A good representative of the architectural transition from the Queen Anne to the Neo-Colonial.	
FNGTNI	ARCH. FORM/MATERIAL Illustrates popular local use of shiplap siding in wood fra residential construction in 19th century.	<u>e</u>
	ICT/STREETSCAPE CONTRIBUTION	-
	SSION AS REQUIRED:	-
D10000		
8 - 4 •		
CONTEXT:	ISOLATED/RURAL RESIDENTIAL STREETX COMMERCIAL CENTRAL SQUARE CBD: OTHER:	_
en de la companya de		
BIBLIOGRAF	PHY/SOURCES: SEE SURVEY REPORT BIBLIOGRAPHY	
I ISTING IN	N OTHER SURVEYS:	
	REGISTER STATUS:	-
	DETERMINED ELIGIBLE DETERMINED NOT ELIGIBLE NOT EVALUATED	
		-
COMMENTS/D	DEVELOPMENT PLANS/THREATS:	
•		
		,

IDENTIFICATION  SURVEY AREA NAME:  HISTORIC NAME:  ADDRESS/LOCATION:  602 N. Leroux	COUNTY:Coconino SURVEY SITE: 2-16  USGS QUAD:  T R_ S_ /_ ½ OF THE ½  UTM
CITY/TOWN: Flagstaff	Description (contd.)
TAX PARCEL NUMBER: 101-8-12	ROOF TYPE: gable
OWNER: Herring, Pearl M.	ROOF SHEATHING: asbestos tile
OWNER ADDRESS: 602 N. Leroux	
Flagstaff, AZ 86001	EAVES TREATMENT: exposed rafters
HISTORIC USE: residence	·
PRESENT USE: residence	WINDOWS: 1/1 double hung wood - in triplet
BUILDING TYPE: house	at front facade
STYLE: Bungalow	ENTRY: offset - wood door - non-origina
CONSTRUCTION DATE: 1914	
ARCHITECT/BUILDER: Everett Hanna, builder	PORCHES: offset/recessed - infilled with
INTEGRITY: altered minor	wood siding and aluminum windows
CONDITION: good	STOREFRONTS: Not Applicable
DESCRIPTION	
STORIES: $1\frac{1}{2}$ DIMENSIONS: (1) $30$ (w) $40$	NOTABLE INTERIOR: Unknown
STRUCTURAL MATERIAL: wood .	
	OUTBUILDINGS: garage and residential
FOUNDATION MATERIAL: stone	Outbuilding
	ALTERATIONS:
WALL SHEATHING: asbestos tile	
	PHOTOGRAPH
APPLIED ORNAMENT:	PHOTOGRAPHER: Woodward

SKETCH MAP:

See Attached Survey Map



ADDITIONAL DESCRIPTION/ANALYSIS (annotated form):
SIGNIFICANCE:
AREAS OF SIGNIFICANCE: COMMERCE COMMUNITY PLANNING ECONOMICS
EXPLORATION/SETTLEMENT X GOVERNMENTAL MILITARY RELIGION SCIENCE
THEATRE TRANSPORTATION TOURISM OTHER(specify)
INDUSTRY ARCHITECTURE X
HISTORIC ASSOCIATIONS (be concise):
PROMINENT OCCUPANT/HISTORIC ASSOCIATION(S) Built as residence of E.A. Sliker, important
for his association with the Arizona Lumber and Timber Co. for thirty years from 1890 to 1920, as casher and director. Also served as Secretary of the Board of Education
for his association with the Arizona Lumber and Timber Co. for thirty years from 1890 to 1920, as cashier and director. Also served as Secretary of the Board of Education for Northern Arizona Normal School.  RELATIONSHIP TO LOCAL DEVELOPMENT Illustrates the expansion of the residential district during Flagstaff's second major mining boom.  CULTURAL AFFILIATIONS
ARCHITECTURAL MERIT A good representative of the large Bungalow style.
MAJOR ARCH. FORM/MATERIAL
ENGINEER ING/STRUCTURAL
DISTRICT/STREETSCAPE CONTRIBUTION
DISCUSSION AS REQUIRED:
Location of third official weather station in Flagstaff (1919-1943).
CONTEXT: ISOLATED/RURAL RESIDENTIAL STREETX COMMERCIAL CENTRAL SQUARE CBD: OTHER:
and the state of t
BIBLIOGRAPHY/SOURCES: SEE SURVEY REPORT BIBLIOGRAPHY
I TOTING IN OTHER CHRISTS.
LISTING IN OTHER SURVEYS:
LISTED DETERMINED ELIGIBLE DETERMINED NOT ELIGIBLE NOT EVALUATED
COMMENTS/DEVELOPMENT PLANS/THREATS:
Contract of Develor Health of Children Contract of Con
SURVEYOR Woodward SURVEY DATE 1985 DATE FORM COMPLETED 6/85
DATE FORM COMPLETED 0703

	والمراجع والمراجع والمراجع والمراجع والمستقيل والمستقيل والمستون والمستون والمستون والمستقيل والمستقيل والمستون
IDENTIFICATION Flagstaff Multiple SURVEY AREA NAME: Resource Area	COUNTY: Coconino SURVEY SITE: 2-17 USGS QUAD:
HISTORIC NAME: John W. Francis House	T R S / ¼ OF THE ¼
ADDRESS/LOCATION: 612 N. Leroux	UTM
CITY/TOWN: Flagstaff	Description (contd.)
TAX PARCEL NUMBER: 101-8-13	ROOF TYPE: gable
OWNER: Bledsoe, Kristy M; Brown, Joe H.	ROOF SHEATHING: asphalt shingles
OWNER ADDRESS: 1607 N. Sunset	
Flagstaff, AZ 86001	EAVES TREATMENT: exposed rafters
HISTORIC USE: residence	
PRESENT USE: residence	WINDOWS: diamond pane/1 double hung wood
BUILDING TYPE: house	
STYLE: Bungalow	ENTRY: offset/recessed - 8 lite/3 panel
CONSTRUCTION DATE: 1910-1916	Mission style door - original
ARCHITECT/BUILDER:	PORCHES: offset/recessed - with pergola
INTEGRITY: altered minor	
CONDITION: good	STOREFRONTS: Not Applicable
DESCRIPTION	
STORIES: $1\frac{1}{2}$ DIMENSIONS: (1) $30$ (w) $30$	NOTABLE INTERIOR: Unknown
STRUCTURAL MATERIAL: wood	
	OUTBUILDINGS: garage
FOUNDATION MATERIAL: concrete	
	ALTERATIONS: flagstone at part of front
WALL SHEATHING: clapboard	facade
	PHOTOGRAPH
APPLIED ORNAMENT: wood shingles at gable walls	PHOTOGRAPHER: Woodward

SKETCH MAP:

See Attached Survey Map



ADDITIONAL DESCRIPTION/ANALYSIS (annotated form):
CICHIEICANCE
SIGNIFICANCE: AREAS OF SIGNIFICANCE: COMMERCE COMMUNITY PLANNING ECONOMICS
EXPLORATION/SETTLEMENT X GOVERNMENTAL MILITARY RELIGION SCIENCE
THEATRE TRANSPORTATION TOURISM OTHER(specify)
INDUSTRY ARCHITECTURE X
HISTORIC ASSOCIATIONS (be concise):
PROMINENT OCCUPANT/HISTORIC ASSOCIATION(S) Built as residence for John W. Francis
pioneer Flagstaff resident and long-time law officer.
RELATIONSHIP TO LOCAL DEVELOPMENT during Flagstaff's second major mining boom.
CULTURAL AFFILIATIONS
ARCHITECTURAL MERIT A good representative of the large Bungalow style.
MAJOR ARCH. FORM/MATERIALIllustrates the popular local use of clapboard siding in wood frame residential construction.
ENGINEERING/STRUCTURAL
DISTRICT/STREETSCAPE CONTRIBUTION
DISCUSSION AS REQUIRED:
CONTEXT: ISOLATED/RURAL RESIDENTIAL STREETX COMMERCIAL CENTRAL SQUARE
CBD: OTHER:
BIBLIOGRAPHY/SOURCES: SEE SURVEY REPORT BIBLIOGRAPHY
LISTING IN OTHER SURVEYS:
NATIONAL REGISTER STATUS:
LISTED DETERMINED ELIGIBLE DETERMINED NOT ELIGIBLE NOT EVALUATED
COMMENTS/DEVELOPMENT PLANS/THREATS:
SURVEYOR Woodward SURVEY DATE 1985 DATE FORM COMPLETED 6/85

IDENTIFICATION Flagstaff Multiple	COUNTY: Coconino SURVEY SITE: 2-20
SURVEY AREA NAME: Resource Area	USGS QUAD:
HISTORIC NAME: House	T R S /_ ¼ OF THE ¼
ADDRESS/LOCATION: 620 N. Leroux	UTM
CITY/TOWN: Flagstaff	Description (contd.)
TAX PARCEL NUMBER: 101-8-16	ROOF TYPE: hip
OWNER: Bliss, Ruth & Arthur	ROOF SHEATHING: asphalt shingles
OWNER ADDRESS: 620 N. Leroux	
Flagstaff, AZ 86001	EAVES TREATMENT: box cornice
HISTORIC USE: residence	
PRESENT USE: residence	WINDOWS: 1/1 double hung wood
BUILDING TYPE: house	
STYLE: Neo-Colonial	ENTRY: central - 1 lite/3 panel Mission
CONSTRUCTION DATE: 1901-1910	style door
ARCHITECT/BUILDER:	PORCHES: gable roof canopy at entry
INTEGRITY: altered minor	
CONDITION: good	STOREFRONTS: Not Applicable
DESCRIPTION	
STORIES: 1 DIMENSIONS: (1) 30 (w) 30	NOTABLE INTERIOR: Unknown
STRUCTURAL MATERIAL: wood	
	OUTBUILDINGS: garage
FOUNDATION MATERIAL: unknown	
	ALTERATIONS:
WALL SHEATHING: asbestos tile	TE LEATH 20110.
	PHOTOGRAPH
APPLIED ORNAMENT:	
AFFETED ORNAMENT.	PHOTOGRAPHER: Woodward
SKETCH MAP:	
SKETCH MAP:	
See Attached	
Survey Map	
A Section of the sect	
10 mm	

	FICANCE: COMMERCE COMMUNITY PLANNING ECONOMICS
	N/SETTLEMENT COVERNMENTAL MILITARY RELIGION SCIENCE
THEATRE	TRANSPORTATION TOURISM OTHER(specify) ARCHITECTURE X
	IATIONS (be concise):
	OCCUPANT/HISTORIC ASSOCIATION(S) Residence of E.A. Baker in 1910; occupied Loon in 1929.
	IP TO LOCAL DEVELOPMENT Illustrates the character of the residential develop of the district during the first decade of the 20th FFILIATIONS
ARCHITECT	RAL MERIT A good representative of the Neo-Colonial style.
	. FORM/MATERIAL
ENG I NEER I	G/STRUCTURAL
DISTRICT	TREETSCAPE CONTRIBUTION
DISCUSSIO	AS REQUIRED:
	ATED/RURAL RESIDENTIAL STREETX COMMERCIAL CENTRAL SQUARE OTHER:
CBE	OTHER:
CBE	OTHER:
CBE	OTHER: OURCES: SEE SURVEY REPORT BIBLIOGRAPHY
CBEBLIOGRAPHY/	OTHER: OURCES: SEE SURVEY REPORT BIBLIOGRAPHY  ER SURVEYS:
CBE BIBLIOGRAPHY/ LISTING IN OT	OTHER: OURCES: SEE SURVEY REPORT BIBLIOGRAPHY  ER SURVEYS:

IDENTIFICATION Flagstaff Multiple SURVEY AREA NAME: Resource Area	COUNTY: Coconino SURVEY SITE: 2-26 USGS QUAD:
HISTORIC NAME: Lee Vishno House	TRS/¼ OF THE¼
ADDRESS/LOCATION: 623 N. Leroux	UTM
CITY/TOWN: Flagstaff	Description (contd.)
TAX PARCEL NUMBER: 101-8-18	ROOF TYPE: gable
OWNER: Stoker, W.L. & Roberta	ROOF SHEATHING: <u>asphalt shingles</u>
OWNER ADDRESS: 623 N. Leroux	
Flagstaff, AZ 86001	EAVES TREATMENT: box cornice
HISTORIC USE: residence	
PRESENT USE: residence	WINDOWS: 1/1 double hung wood
BUILDING TYPE: house	
STYLE: <u>Indigenous</u>	ENTRY: offset/recessed - 1 lite/3 panel
CONSTRUCTION DATE: 1901-1910	wood door
ARCHITECT/BUILDER:	PORCHES: recessed shed roof - infilled
INTEGRITY: altered minor	with 1/1 double hung and French door
CONDITION: good	STOREFRONTS: Not Applicable
DESCRIPTION	
STORIES: 1 DIMENSIONS: (1) 50 (w) 25	NOTABLE INTERIOR: Unknown
STRUCTURAL MATERIAL: wood	
	OUTBUILDINGS: garage
FOUNDATION MATERIAL: unknown	
	ALTERATIONS:
WALL SHEATHING: asbestos tile	
and the second s	PHOTOGRAPH
APPLIED ORNAMENT:	PHOTOGRAPHER: Woodward
SKETCH MAP:	

See Attached Survey Map



ADDITIONAL DESCRIPTION/ANALYSIS (annotated form):
the second se
SIGNIFICANCE:
AREAS OF SIGNIFICANCE: COMMERCE COMMUNITY PLANNING ECONOMICS
EXPLORATION/SETTLEMENT X GOVERNMENTAL MILITARY RELIGION SCIENCE
THEATRE TRANSPORTATION TOURISM OTHER(specify) INDUSTRY ARCHITECTURE X
HISTORIC ASSOCIATIONS (be concise):
PROMINENT OCCUPANT/HISTORIC ASSOCIATION(S) Built as the residence of pioneer
Flagstaff resident and master stonemason Lee Vishno. Among his best local work is the Nativity Church and the Commercial Hotel.
the Nativity Church and the Commercial Hotel. RELATIONSHIP TO LOCAL DEVELOPMENT Illustrates the character of the district during the first decade of the 20th century. CULTURAL AFFILIATIONS
ARCHITECTURAL MERIT Representative of the local vernacular cottage.
MAJOR ARCH. FORM/MATERIAL
ENGINEER ING/STRUCTURAL
DISTRICT/STREETSCAPE CONTRIBUTION
DISCUSSION AS REQUIRED:
CONTEXT. ICOLATED/DUDAL DECIDENTIAL CIDET V COMMEDIAL CONTEXT
CONTEXT: ISOLATED/RURAL RESIDENTIAL STREET_X COMMERCIAL CENTRAL SQUARE
CBD: OTHER:
DIRLINCRADILY (COURCES.
BIBLIOGRAPHY/SOURCES: SEE SURVEY REPORT BIBLIOGRAPHY
LICTING IN OTHER CHRYEYS.
LISTING IN OTHER SURVEYS:
NATIONAL REGISTER STATUS:
LISTED DETERMINED ELIGIBLE DETERMINED NOT ELIGIBLE NOT EVALUATED
COMMENTS/DEVELOPMENT PLANS/THREATS:
SURVEYOR Woodward SURVEY DATE 1985 DATE FORM COMPLETED 6/85

IDENTIFICATION Flagstaff Multiple SURVEY AREA NAME: Resource Area	COUNTY: Coconino SURVEY SITE: 2-27A USGS QUAD:
HISTORIC NAME: House	T R S /_ ¼ OF THE ¼
ADDRESS/LOCATION: 619 N. Leroux	UTM
CITY/TOWN: Flagstaff	<pre>Description (contd.)</pre>
TAX PARCEL NUMBER: 101-8-19	ROOF TYPE: hip
OWNER: Strickland, William and Genese	ROOF SHEATHING: asphalt shingles
OWNER ADDRESS: 619 N. Leroux, Flagstaff, AZ	
86001	EAVES TREATMENT: exposed rafters
HISTORIC USE: residence	
PRESENT USE: residence	WINDOWS: 1/1 double hung, wood; aluminum
BUILDING TYPE: house	sliders
STYLE: Neo-Colonial	ENTRY: offset, recessed, wood door
CONSTRUCTION DATE: 1910-1916	
ARCHITECT/BUILDER:	PORCHES: recessed corner entry porch
INTEGRITY: altered minor	
CONDITION: good	STOREFRONTS: Not Applicable
DESCRIPTION	
STORIES: 1 DIMENSIONS: (1) 20 (w) 25	NOTABLE INTERIOR: Unknown
STRUCTURAL MATERIAL: wood	
	OUTBUILDINGS:
FOUNDATION MATERIAL: concrete	
	ALTERATIONS:
WALL SHEATHING: asbestos tile	
	PHOTOGRAPH
	PHOTOGRAPHER: Woodward

SKETCH MAP:



SIGNIFICANCE:  AREAS OF SIGNIFICANCE: COMMERCE COMMUNITY PLANNING ECONOMICS  EXPLORATION/SETTLEMENT X GOVERNMENTAL MILITARY RELIGION SCIENCE  THEATRE TRANSPORTATION TOURISM OTHER(specify)  INDUSTRY ARCHITECTURE X  HISTORIC ASSOCIATIONS (be concise):
PROMINENT OCCUPANT/HISTORIC ASSOCIATION(S)
RELATIONSHIP TO LOCAL DEVELOPMENT Illustrates the growth of the residential district during CULTURAL AFFILIATIONS Flagstaff's second major building boom.  ARCHITECTURAL MERIT Representative of the Neo-Co.onial style in transition.  MAJOR ARCH. FORM/MATERIAL ENGINEERING/STRUCTURAL DISTRICT/STREETSCAPE CONTRIBUTION
DISCUSSION AS REQUIRED:  CONTEXT: ISOLATED/RURAL RESIDENTIAL STREET x COMMERCIAL CENTRAL SQUARE
CBD: OTHER:
BIBLIOGRAPHY/SOURCES: SEE SURVEY REPORT BIBLIOGRAPHY
LISTING IN OTHER SURVEYS:
NATIONAL REGISTER STATUS: LISTED DETERMINED NOT ELIGIBLE NOT EVALUATED
COMMENTS/DEVELOPMENT PLANS/THREATS:
SURVEYOR

THEIDOTHI DITTID THOT OFFICE	
IDENTIFICATION Flagstaff Multiple SURVEY AREA NAME: Resource Area	COUNTY: Coconino SURVEY SITE: 2-29 USGS QUAD:
HISTORIC NAME: Ralph H. Cameron House	T R S / ¼ OF THE ¼
ADDRESS/LOCATION: 515 N. Leroux	UTM
CITY/TOWN: Flagstaff	Description (contd.)
TAX PARCEL NUMBER: 101-9-14	ROOF TYPE: gable
OWNER: Babbitt, J.R. & Viola	ROOF SHEATHING: asphalt shingles
OWNER ADDRESS: P.O. Box 1328	, Kool Olizania.
Flagstaff, AZ 86002	EAVES TREATMENT: box cornice
HISTORIC USE: residence	
PRESENT USE: residence	WINDOWS: 1/1 double hung wood - in pairs
BUILDING TYPE: house	
STYLE: Indigenous	ENTRY: offset/recessed - wood door -
CONSTRUCTION DATE: 1901-1910	non-original
ARCHITECT/BUILDER:	PORCHES: recessed entry porch - columns
INTEGRITY: altered minor	stuccoed
CONDITION: good	STOREFRONTS: Not Applicable
DESCRIPTION	
STORIES: 1 DIMENSIONS: (1) 30 (w) 30	NOTABLE INTERIOR: Unknown
STRUCTURAL MATERIAL: wood	
	OUTBUILDINGS: garage
FOUNDATION MATERIAL: stone	Adrage
<u> </u>	ALTERATIONS: stucco /original
WALL SHEATHING: stucco	bay window remodeled
<u> </u>	PHOTOGRAPH
APPLIED ORNAMENT:	PHOTOGRAPHER: Woodward
Sketch MAP:  See Attached Survey Map	

ADDITIONAL DESCRIPTION/ANALYSIS (annotated form):
to the contract of the contrac
SIGNIFICANCE:
AREAS OF SIGNIFICANCE: COMMERCE COMMUNITY PLANNING ECONOMICS
EXPLORATION/SETTLEMENT_X GOVERNMENTAL MILITARY RELIGION SCIENCE
THEATRE TRANSPORTATION TOURISM OTHER(specify)
INDUSTRY ARCHITECTURE X
HISTORIC ASSOCIATIONS (be concise):
PROMINENT OCCUPANT/HISTORIC ASSOCIATION(S) Built as the residence of important
Flagstaff pioneer, stockman, mining investor, and politician, Ralph Henry Cameron.
RELATIONSHIP TO LOCAL DEVELOPMENT Illustrates the character of the residential district
RELATIONSHIP TO LOCAL DEVELOPMENT Illustrates the character of the residential district during the first decade of the 20th century.  CULTURAL AFFILIATIONS
ARCHITECTURAL MERIT A good representative of the local vernacular cottage.
MAJOR ARCH. FORM/MATERIAL
ENGINEERING/STRUCTURAL
DISTRICT/STREETSCAPE CONTRIBUTION
DISCUSSION AS REQUIRED:
Processon up urderure.
CONTEXT. ICOLATED (DUDA) DECIDENTIAL OTREET TO ACCUSE OF
CONTEXT: ISOLATED/RURAL RESIDENTIAL STREET_X COMMERCIAL CENTRAL SQUARE
CBD: OTHER:
DIDLI TOODADUV (COUDETS
BIBLIOGRAPHY/SOURCES: SEE SURVEY REPORT BIBLIOGRAPHY
LISTING IN OTHER SURVEYS.
LISTING IN OTHER SURVEYS:
NATIONAL REGISTER STATUS:
LISTED DETERMINED ELIGIBLE DETERMINED NOT ELIGIBLE NOT EVALUATED
COMMENTS (DEVEL ODMENT DI ANG/TUDGATO
COMMENTS/DEVELOPMENT PLANS/THREATS:
SURVEYOR Woodward SURVEY DATE 1985 DATE FORM COMPLETED 6/85

IDENTIFICATION Flagstaff Multiple SURVEY AREA NAME: Resource Area	COUNTY:Coconino SURVEY SITE: 2-56 USGS QUAD:
HISTORIC NAME: Lewis Benedict House	T R S / ¼ OF THE ¼
ADDRESS/LOCATION: 607 N. Leroux	UTM
CITY/TOWN: Flagstaff	Description (contd.)
TAX PARCEL NUMBER: 101-8-21	ROOF TYPE: gable
OWNER: Rigg, P.E.	ROOF SHEATHING: asphalt shingles
OWNER ADDRESS: 607 N. Leroux St.	
Flagstaff, AZ 86001	EAVES TREATMENT: exposed rafters
HISTORIC USE: residence	
PRESENT USE: residence	WINDOWS: 1/1 double hung wood
BUILDING TYPE: house	
STYLE: Bungalow	ENTRY: central - 1 lite/3 panel wood
CONSTRUCTION DATE: 1910-1916	door
ARCHITECT/BUILDER:	PORCHES: enclosed veranda with 1/1
INTEGRITY: altered minor	double hung wood windows
CONDITION: fair	STOREFRONTS: Not Applicable
DESCRIPTION	
STORIES: 1½ DIMENSIONS: (1)30 (w) 30	NOTABLE INTERIOR: Unknown
STRUCTURAL MATERIAL: wood	
	OUTBUILDINGS: garage
FOUNDATION MATERIAL: stone	
	ALTERATIONS: addition to north
WALL SHEATHING: clapboard	
	PHOTOGRAPH
APPLIED ORNAMENT:	PHOTOGRAPHER: Woodward
SKETCH MAP.	



ADDITIONAL DESCRIPTION/ANALYSIS (annotated form):
and the state of t
SIGNIFICANCE:
AREAS OF SIGNIFICANCE: COMMERCE COMMUNITY PLANNING ECONOMICS
EXPLORATION/SETTLEMENT X GOVERNMENTAL MILITARY RELIGION SCIENCE
THEATRE TRANSPORTATION TOURISM OTHER(specify) INDUSTRY ARCHITECTURE X
HISTORIC ASSOCIATIONS (be concise):
PROMINENT OCCUPANT/HISTORIC ASSOCIATION(S) Built as the residence of important regional sheepman, Lewis Benedict.
RELATIONSHIP TO LOCAL DEVELOPMENT Illustrates the expansion of the residential district during Flagstaff's second major building boom.  CULTURAL AFFILIATIONS
ARCHITECTURAL MERIT A very good representative of the large Bungalow style house.
MAJOR ARCH. FORM/MATERIAL Illustrates the popular local use of clapboard siding on wood frame residential construction.
ENGINEERING/STRUCTURAL
DISTRICT/STREETSCAPE CONTRIBUTION
DISCUSSION AS REQUIRED:
CONTEXT: ISOLATED/RURAL RESIDENTIAL STREET_ x COMMERCIAL CENTRAL SQUARE CBD: OTHER:
BIBLIOGRAPHY/SOURCES: SEE SURVEY REPORT BIBLIOGRAPHY
LISTING IN OTHER SURVEYS:
NATIONAL REGISTER STATUS:
LISTED DETERMINED ELIGIBLE DETERMINED NOT ELIGIBLE NOT EVALUATED
COMMENTS/DEVELOPMENT PLANS/THREATS:
SURVEYOR Woodward SURVEY DATE 1985 DATE FORM COMPLETED 6/85

IDENTIFICATION Flagstaff Multiple SURVEY AREA NAME: Resource Area HISTORIC NAME: W.G. Dickinson House ADDRESS/LOCATION: 601 N. Leroux	COUNTY:Coconino SURVEY SITE: 2-57 USGS QUAD:  T R S_ /_ ½ OF THE ½ UTM_
CITY/TOWN: Flagstaff	Description (contd.)
TAX PARCEL NUMBER: 101-8-22	ROOF TYPE: gable
OWNER: Rawlinson, Steven M.	ROOF SHEATHING: asphalt shingles
OWNER ADDRESS: 601 N. Leroux	
Flagstaff, AZ 86001	EAVES TREATMENT: exposed rafters
HISTORIC USE: residence	
PRESENT USE: residence	WINDOWS: 1/1 double hung wood and
BUILDING TYPE: house	multi-lite wood
STYLE: Bungalow	ENTRY: central/recessed - splayed wood
CONSTRUCTION DATE: 4 1911	door - non-original
ARCHITECT/BUILDER: V.P. Wyland, builder	PORCHES: projecting gable roof entry
INTEGRITY: altered minor	porch
CONDITION: good	STOREFRONTS: Not Applicable
DESCRIPTION	
STORIES: $1\frac{1}{2}$ DIMENSIONS: (1) $30$ (w) $35$	NOTABLE INTERIOR: Unknown
STRUCTURAL MATERIAL: wood	
	OUTBUILDINGS: garage and residential
FOUNDATION MATERIAL: unknown	outbuilding
	ALTERATIONS:
WALL SHEATHING: aluminum siding	
· · · · · · · · · · · · · · · · · · ·	PHOTOGRAPH
APPLIED ORNAMENT: stone chimney	PHOTOGRAPHER: Woodward

SKETCH MAP:



ADDITIONAL DESCRIPTION/ANALYSIS (annotated form):
SIGNIFICANCE:
AREAS OF SIGNIFICANCE: COMMERCE COMMUNITY PLANNING ECONOMICS
EXPLORATION/SETTLEMENT X GOVERNMENTAL MILITARY RELIGION SCIENCE
THEATRETRANSPORTATIONTOURISMOTHER(specify)
INDUSTRY ARCHITECTURE X
HISTORIC ASSOCIATIONS (be concise):
PROMINENT OCCUPANT/HISTORIC ASSOCIATION(S) Built as residence for W.G. Dickinson,
prominent early 20th century local and county politician. His political (cont. below)
RELATIONSHIP TO LOCAL DEVELOPMENT Illustrates the expansion of the residential district during Flagstaff's second major building boom: CULTURAL AFFILIATIONS
ARCHITECTURAL MERIT A good example of the large Bungalow style house.
MAJOR ARCH. FORM/MATERIAL
ENGINEER ING/STRUCTURAL
DISTRICT/STREETSCAPE CONTRIBUTION
DISCUSSION AS REQUIRED:
career included serving as a member of the County Board of Supervisors from 1908
to 1912, serving three terms as County Deputh Sheriff, and two terms as
County Sheriff.
CONTEXT: ISOLATED/RURAL RESIDENTIAL STREET X COMMERCIAL CENTRAL SQUARE
CBD:OTHER:
BIBLIOGRAPHY/SOURCES: SEE SURVEY REPORT BIBLIOGRAPHY
LISTING IN OTHER SURVEYS:
NATIONAL REGISTER STATUS:
LISTED DETERMINED ELIGIBLE DETERMINED NOT ELIGIBLE NOT EVALUATED
COMMENTS/DEVELOPMENT PLANS/THREATS:
SURVEYOR Woodward SURVEY DATE 1985 DATE FORM COMPLETED 6/85

IDENTIFICATION SURVEY AREA NAME: HISTORIC NAME:  ADDRESS/LOCATION:  1 Flagstaff Multiple Resource Area  Joseph R. Treat House  303 N. Leroux	COUNTY:Coconino SURVEY SITE: 5-12 USGS QUAD:  T R S / 4 OF THE 4 UTM
CITY/TOWN: Flagstaff	Description (contd.)
TAX PARCEL NUMBER: 101-13-1	ROOF TYPE: gable
OWNER: Flagstaff Mission to Navajos	ROOF SHEATHING: asphalt shingles
OWNER ADDRESS: 309 N. Leroux	
Flagstaff, AZ 86001	EAVES TREATMENT: box cornice
HISTORIC USE: residence	
PRESENT USE: residence	WINDOWS: 1/1 double hung wood; also
BUILDING TYPE: house	bay window
STYLE: Queen Anne	ENTRY: offset - wood door - non-origina
CONSTRUCTION DATE: 1890-1892	
ARCHITECT/BUILDER:	PORCHES: infilled corner recessed
INTEGRITY: altered minor	entry porch
CONDITION: good	STOREFRONTS: Not Applicable
DESCRIPTION	
STORIES: $1\frac{1}{2}$ DIMENSIONS: (1) 40 (w) 40	NOTABLE INTERIOR: Unknown
STRUCTURAL MATERIAL: wood	
·	OUTBUILDINGS:
FOUNDATION MATERIAL: stone	
	ALTERATIONS:
WALL SHEATHING: asbestos tile	
and the second s	PHOTOGRAPH
APPLIED ORNAMENT:	PHOTOGRAPHER: Woodward


SKETCH MAP:



ADDITIONAL DESCRIPTION/ANALYSIS (annotated form):
SIGNIFICANCE:  AREAS OF SIGNIFICANCE: COMMERCE COMMUNITY PLANNING ECONOMICS  EXPLORATION/SETTLEMENT X GOVERNMENTAL MILITARY RELIGION SCIENCE  THEATRE TRANSPORTATION TOURISM OTHER(specify)  INDUSTRY ARCHITECTURE X
HISTORIC ASSOCIATIONS (be concise):  PROMINENT OCCUPANT/HISTORIC ASSOCIATION(S) Built as residence of Joseph R. Treat,  Flagstaff pioneer businessman, and mayor of Flagstaff in 1913.  RELATIONSHIP TO LOCAL DEVELOPMENT Illustrates the development of the residential district during the first decade of its existence.  CULTURAL AFFILIATIONS  ARCHITECTURAL MERIT A good representative of the large Queen Anne Cottage.  MAJOR ARCH. FORM/MATERIAL  ENGINEERING/STRUCTURAL  DISTRICT/STREETSCAPE CONTRIBUTION  DISCUSSION AS REQUIRED:
CONTEXT: ISOLATED/RURAL RESIDENTIAL STREETX COMMERCIAL CENTRAL SQUARE CBD: OTHER:
BIBLIOGRAPHY/SOURCES: SEE SURVEY REPORT BIBLIOGRAPHY
LISTING IN OTHER SURVEYS:  NATIONAL REGISTER STATUS:  LISTED DETERMINED ELIGIBLE DETERMINED NOT ELIGIBLE NOT EVALUATED
COMMENTS/DEVELOPMENT PLANS/THREATS:
SURVEYOR Woodward SURVEY DATE 1985 DATE FORM COMPLETED 6/85

	والمراب
IDENTIFICATION Flagstaff Multiple SURVEY AREA NAME: Resource Area	COUNTY: Coconino SURVEY SITE: 5-14 USGS QUAD:
HISTORIC NAME: Catholic Church	TRS/¼ OF THE¼
ADDRESS/LOCATION: 16 W. Cherry	UTM
CITY/TOWN: Flagstaff	Description (contd.)
TAX PARCEL NUMBER: 101-13-4	ROOF TYPE: gable
OWNER: Bishop of R.C. Church, Phx Diocese	ROOF SHEATHING: asphalt shingles
OWNER ADDRESS:	
Phoenix, AZ 85006	EAVES TREATMENT: parapet at gable ends
HISTORIC USE: church	
PRESENT USE: church	WINDOWS: pointed arched stained glass
BUILDING TYPE: church	
STYLE: Gothic Revival	ENTRY: central, arched doorway
CONSTRUCTION DATE: 1916	
ARCHITECT/BUILDER:	PORCHES: N/A
INTEGRITY: altered minor	
CONDITION: good	STOREFRONTS: Not Applicable
DESCRIPTION	
STORIES: $2\frac{1}{2}$ DIMENSIONS: (1) (w)	NOTABLE INTERIOR: Unknown
STRUCTURAL MATERIAL: uncoursed malapais	
rubble stone	OUTBUILDINGS:
FOUNDATION MATERIAL: stone	
	ALTERATIONS:
WALL SHEATHING: stone	1
	PHOTOGRAPH
APPLIED ORNAMENT: cast stone sculpture	PHOTOGRAPHER: Woodward
	<b>4</b>
	•

SKETCH MAP:



ADDITIONAL DESCRIPTION/ANALYSIS (annotated form):
SIGNIFICANCE:
AREAS OF SIGNIFICANCE: COMMERCE COMMUNITY PLANNING ECONOMICS
EXPLORATION/SETTLEMENT SOVERNMENTAL MILITARY RELIGION SCIENCE
THEATRE TRANSPORTATION TOURISM OTHER(specify) INDUSTRY ARCHITECTURE X
HISTORIC ASSOCIATIONS (be concise):
PROMINENT OCCUPANT/HISTORIC ASSOCIATION(S)
RELATIONSHIP TO LOCAL DEVELOPMENT Illustrates the integration of social and communi components in the development of residential district.  CULTURAL AFFILIATIONS
ARCHITECTURAL MERIT Exemplary of the Revival of Gothic Style during the early 20th
century.  MAJOR ARCH. FORM/MATERIAL Unusual local use of cast stone detailing and illustrative
ENGINEERING/STRUCTURAL popular local use of malpais stone; of high artistic value
DISTRICT/STREETSCAPE CONTRIBUTION Visually prominent landmark along streetscape.
DISCUSSION AS REQUIRED:
CONTEXT: ISOLATED/RURAL RESIDENTIAL STREETX COMMERCIAL CENTRAL SQUARE CBD: OTHER:
and the control of th
BIBLIOGRAPHY/SOURCES: SEE SURVEY REPORT BIBLIOGRAPHY
LISTING IN OTHER SURVEYS:
NATIONAL REGISTER STATUS:
LISTED DETERMINED ELIGIBLE DETERMINED NOT ELIGIBLE NOT EVALUATED
COMMENTS/DEVELOPMENT PLANS/THREATS:
SURVEYOR Woodward SURVEY DATE 1985 DATE FORM COMPLETED 6/85


IDENTIFICATION Flagstaff Multiple SURVEY AREA NAME: Resource Area	COUNTY: Coconino SURVEY SITE: 5-15 USGS QUAD:
HISTORIC NAME: Charles A. Greenlaw House	T R S / ¼ OF THE ¼
	material control of the control of t
ADDRESS/LOCATION: 309 N. Leroux	UTM
CITY/TOWN: Flagstaff	Description (contd.)
TAX PARCEL NUMBER: 101-13-2	ROOF TYPE: gable
OWNER: Beamer, Brian C.	ROOF SHEATHING: asphalt shingles
OWNER ADDRESS: 309 N. Leroux	
Flagstaff, AZ 86001	EAVES TREATMENT: box cornice with returns
HISTORIC USE: residence	
PRESENT USE: residence	WINDOWS: 1/1 double hung wood
BUILDING TYPE: house	
STYLE: Queen Anne	ENTRY: offset/recessed - wood door
CONSTRUCTION DATE: 1890-1892	χ
ARCHITECT/BUILDER:	PORCHES: recessed entry porch
INTEGRITY: altered minor	
CONDITION: good	STOREFRONTS: Not Applicable
DESCRIPTION	
STORIES: $1\frac{1}{2}$ DIMENSIONS: (1) 50 (w) 40	NOTABLE INTERIOR: Unknown
STRUCTURAL MATERIAL: wood	
	OUTBUILDINGS: garage
FOUNDATION MATERIAL: stone	
	ALTERATIONS:
WALL SHEATHING: asbestos tile	
A CONTRACTOR OF THE CONTRACTOR	PHOTOGRAPH
	PHOTOGRAPHER: Moodward
Springle work at gable head	

SKETCH MAP:



ADDITIONAL DESCRIPTION/ANALYSIS (annotated form):	•
entre de la composition della	
SIGNIFICANCE:  AREAS OF SIGNIFICANCE: COMMERCE COMMUNITY PLANNING ECONOMICS  EXPLORATION/SETTLEMENT X GOVERNMENTAL MILITARY RELIGION SCIENCE  THEATRE TRANSPORTATION TOURISM OTHER(specify)  INDUSTRY ARCHITECTURE X  HISTORIC ASSOCIATIONS (be concise):  PROMINENT OCCUPANT/HISTORIC ASSOCIATION(S) Built as the residence of prominent in mill operator, C.A. Greenlaw. Worked as superintendent for the Ayer Lumber RELATIONSHIP TO LOCAL DEVELOPMENT Illustrates the development of residential discultural AFFILIATIONS  ARCHITECTURAL MERIT A very good representative of the Queen Anne Cottage.  MAJOR ARCH. FORM/MATERIAL  ENGINEERING/STRUCTURAL  DISTRICT/STREETSCAPE CONTRIBUTION  DISCUSSION AS REQUIRED:  Company from 1882–1886. Operated Greenlaw Lumber Company at Cliffs (east Flagsts)	(cont.
CONTEXT: ISOLATED/RURAL RESIDENTIAL STREETX COMMERCIAL CENTRAL SQUARE CBD: OTHER:	
CDD. OTHER.	
BIBLIOGRAPHY/SOURCES: SEE SURVEY REPORT BIBLIOGRAPHY	
LISTING IN OTHER SURVEYS:  NATIONAL REGISTER STATUS:  LISTED DETERMINED ELIGIBLE DETERMINED NOT ELIGIBLE NOT EVALUATED	
COMMENTS/DEVELOPMENT PLANS/THREATS:	
SURVEYOR Woodward SURVEY DATE 1985 DATE FORM COMPLETED 6/	85

	المراز والمراجع والمراجع والمراز والمراز والمراجع والمراجع والمراجع والمراجع والمراجع والمراجع والمراجع
IDENTIFICATION Flagstaff Multiple SURVEY AREA NAME: Resource Area	COUNTY:Coconino SURVEY SITE: 5-23 USGS QUAD:
HISTORIC NAME: David Babbitt, Sr. House	
ADDRESS/LOCATION: 319 N. Beaver	UTM
CITY/TOWN: Flagstaff	Description (contd.)
TAX PARCEL NUMBER: 101-13-3	ROOF TYPE: gable
OWNER: Bishop of R.C. Church, Phx Diocese	ROOF SHEATHING: asphalt shingles
OWNER ADDRESS:	
Phoenix, AZ 85006	EAVES TREATMENT: box cornice
HISTORIC USE: residence	
PRESENT USE: residence	WINDOWS: 1/1 double hung wood
BUILDING TYPE: house	
STYLE: Queen Anne	ENTRY: central recessed - 1 lite/3 panel
CONSTRUCTION DATE: 1890-1892	original door
ARCHITECT/BUILDER:	PORCHES: wraparound veranda infilled
INTEGRITY: altered minor	with windows
CONDITION: good	STOREFRONTS: Not Applicable
DESCRIPTION	
STORIES: $1\frac{1}{2}$ DIMENSIONS: $(1)^{55}$ (w)60	NOTABLE INTERIOR: Unknown
STRUCTURAL MATERIAL: wood	
	OUTBUILDINGS:
FOUNDATION MATERIAL: stone	
	ALTERATIONS:
WALL SHEATHING:asbestos tile/shiplap	
	PHOTOGRAPH
APPLIED ORNAMENT: decorative shingles in gable	PHOTOGRAPHER: Woodward
SKETCH MAP:	




SIGNIFICANCE:
AREAS OF SIGNIFICANCE: COMMERCECOMMUNITY PLANNINGECONOMICS
EXPLORATION/SETTLEMENT X GOVERNMENTAL MILITARY RELIGION SCIENCE
THEATRETRANSPORTATIONTOURISMOTHER(specify) INDUSTRY ARCHITECTURE X
HISTORIC ASSOCIATIONS (be concise):
PROMINENT OCCUPANT/HISTORIC ASSOCIATION(S) Built as the residence of one of
Flagstaff's most important businessmen and community leaders, David Babbitt, Sr. (c
RELATIONSHIP TO LOCAL DEVELOPMENT Illustrates the development of the residential dist during the first decade of its existence.
ARCHITECTURAL MERIT A substantial representative of the large Queen Anne Cottage.
MAJOR ARCH. FORM/MATERIAL
ENGINEER ING/STRUCTURAL
DISTRICT/STREETSCAPE CONTRIBUTION
DISCUSSION AS REQUIRED:
Founder of the Babbitt Brothers Trading Company, largest mercantile dealers in northern Arizona. Occupied house until 1949.
CONTEXT: ISOLATED/RURAL RESIDENTIAL STREETX COMMERCIAL CENTRAL SQUARE CBD: OTHER:
and the company of the first of the company of the
BIBLIOGRAPHY/SOURCES: SEE SURVEY REPORT BIBLIOGRAPHY
LISTING IN OTHER SURVEYS:
NATIONAL REGISTER STATUS:
LISTED DETERMINED ELIGIBLE DETERMINED NOT ELIGIBLE NOT EVALUATED
COMMENTS/DEVELOPMENT PLANS/THREATS:

IDENTIFICATION Flagstaff Multiple	COUNTY:Coconino SURVEY SITE: 5-24
SURVEY AREA NAME: Resource Area	USGS QUAD:
HISTORIC NAME: House	T R S /_ ¼ OF THE ¼
ADDRESS/LOCATION: 314 N. Beaver	UTM
CITY/TOWN: Flagstaff	Description (contd.)
TAX PARCEL NUMBER: 101-13-5	ROOF TYPE: gable
OWNER: Varnell, J.B.; Varming, J.P.	ROOF SHEATHING: asphalt shingles
OWNER ADDRESS: P.O. Box 606	
Flagstaff, AZ 86002	EAVES TREATMENT: exposed rafters
HISTORIC USE: residence	
PRESENT USE: residence	WINDOWS: 1/1; multi-lite/1 double hung
BUILDING TYPE: house	wood
STYLE: Bungalow	ENTRY: central - 4 lite/3 panel Mission
CONSTRUCTION DATE: 1910-1916	style door
ARCHITECT/BUILDER:	PORCHES: recessed veranda
INTEGRITY: altered minor	
CONDITION: good	STOREFRONTS: Not Applicable
DESCRIPTION	
STORIES: 1 DIMENSIONS: (1) 30 (w) 40	NOTABLE INTERIOR: Unknown
STRUCTURAL MATERIAL: wood	
	OUTBUILDINGS: garage
FOUNDATION MATERIAL: stone	
	ALTERATIONS:
WALL SHEATHING: asbestos tile	
	PHOTOGRAPH
APPLIED ORNAMENT:	PHOTOGRAPHER: Woodward
SKETCH MAP:	
See Attached Survey Map	
	730.00
<ul> <li>The state of the s</li></ul>	

ADDITIONAL DESCRIPTION/ANALYSIS (annotated form):
SIGNIFICANCE:  AREAS OF SIGNIFICANCE: COMMERCE COMMUNITY PLANNING ECONOMICS  EXPLORATION/SETTLEMENT X GOVERNMENTAL MILITARY RELIGION SCIENCE  THEATRE TRANSPORTATION TOURISM OTHER(specify)  INDUSTRY ARCHITECTURE X
HISTORIC ASSOCIATIONS (be concise):  PROMINENT OCCUPANT/HISTORIC ASSOCIATION(S) Occupied in 1929 by Fred Merkle, assistant logging engineer for the Coconino National Forest.
RELATIONSHIP TO LOCAL DEVELOPMENT Illustrates the expansion of the residential district during Flagstaff's second major building boom.  A good representative of the Bungalow Style Cottage.
ARCHITECTURAL MERIT A good representative of the Bungalow Style Cottage.  MAJOR ARCH. FORM/MATERIAL  ENGINEERING/STRUCTURAL  DISTRICT/STREETSCAPE CONTRIBUTION
DISCUSSION AS REQUIRED:
CONTEXT: ISOLATED/RURAL RESIDENTIAL STREETX COMMERCIAL CENTRAL SQUARE CBD: OTHER:
BIBLIOGRAPHY/SOURCES: SEE SURVEY REPORT BIBLIOGRAPHY
LISTING IN OTHER SURVEYS:  NATIONAL REGISTER STATUS:  LISTED DETERMINED ELIGIBLE DETERMINED NOT ELIGIBLE NOT EVALUATED
COMMENTS/DEVELOPMENT PLANS/THREATS:
SURVEYOR Woodward SURVEY DATE 1985 DATE FORM COMPLETED 6/85

t

والمرابع والمرابع والمرابع والمنابع	الماري و المراجع المراجع و المراجع المراجع المراجع المراجع و المراجع المراجع و المراجع و المراجع و المراجع و ا
IDENTIFICATION Flagstaff Multiple SURVEY AREA NAME: Resource Area	COUNTY:Coconino SURVEY SITE: 5-27 USGS QUAD:
HISTORIC NAME: House	TRS/¼ OF THE¼
ADDRESS/LOCATION: 414 N. Beaver	UTM
CITY/TOWN: Flagstaff	Description (contd.)
TAX PARCEL NUMBER: 101-12-15	ROOF TYPE: gable
OWNER: Wilson, Woodrow & Harriet	ROOF SHEATHING: asphalt shingles
OWNER ADDRESS: 414 N. Beaver	
Flagstaff, AZ 86001	EAVES TREATMENT: exposed rafters
HISTORIC USE: residence	
PRESENT USE: residence	WINDOWS: 2/2 double hung wood
BUILDING TYPE: house	
STYLE: Bungalow	ENTRY: central - 5 lite French door
CONSTRUCTION DATE: 1901-1916	with sidelights
ARCHITECT/BUILDER:	PORCHES:
INTEGRITY: altered minor	
CONDITION: good	STOREFRONTS: Not Applicable
DESCRIPTION	
STORIES: 1 DIMENSIONS: (1) 30 (w) 40	NOTABLE INTERIOR: Unknown
STRUCTURAL MATERIAL: wood	
	OUTBUILDINGS:
FOUNDATION MATERIAL: unknown	
	ALTERATIONS: stucco
WALL SHEATHING: stucco	
	PHOTOGRAPH
APPLIED ORNAMENT:	PHOTOGRAPHER: Woodward
SKETCH MAP:	



ADDITIONAL DESCRIPTION/ANALYSIS (annotated form):
the first of the second of
SIGNIFICANCE:
AREAS OF SIGNIFICANCE: COMMERCE COMMUNITY PLANNING ECONOMICS
EXPLORATION/SETTLEMENTX GOVERNMENTAL MILITARY RELIGION SCIENCE
THEATRETRANSPORTATIONTOURISMOTHER(specify)
INDUSTRY ARCHITECTURE X
HISTORIC ASSOCIATIONS (be concise):
PROMINENT OCCUPANT/HISTORIC ASSOCIATION(S) House owned in 1910 by C.A. Black;
occupied in 1929 by Edward A. Haight, vice president of the Arizona Central Bank.
RELATIONSHIP TO LOCAL DEVELOPMENT <u>Illustrates the expansion of the district during</u> Flagstaff's second major building boom.
ARCHITECTURAL MERIT A good representative of the large Bungalow style house.
MAJOR ARCH. FORM/MATERIAL
ENGINEER ING/STRUCTURAL
DISTRICT/STREETSCAPE CONTRIBUTION
DISCUSSION AS REQUIRED:
CONTEXT: ISOLATED/RURAL RESIDENTIAL STREETx COMMERCIAL CENTRAL SQUARE
CBD:OTHER:
· · · · · · · · · · · · · · · · · · ·
BIBLIOGRAPHY/SOURCES: SEE SURVEY REPORT BIBLIOGRAPHY
LISTING IN OTHER SURVEYS:
NATIONAL REGISTER STATUS:
LISTED DETERMINED ELIGIBLE DETERMINED NOT ELIGIBLE NOT EVALUATED
COMMENTS/DEVELOPMENT PLANS/THREATS:
SURVEYOR Woodward SURVEY DATE 1985 DATE FORM COMPLETED 6/85

IDENTIFICATION Flagstaff Multiple SURVEY AREA NAME: Resource Area	COUNTY: Coconino SURVEY SITE: 5-28A USGS QUAD:
HISTORIC NAME: House	T R S /_ ¼ OF THE ¼
ADDRESS/LOCATION: 418 N. Beaver	UTM
CITY/TOWN: Flagstaff	Description (contd.)
TAX PARCEL NUMBER: 101-12-16	ROOF TYPE: hip
OWNER: Jensen, Theodore D.	ROOF SHEATHING: asphalt shingles
OWNER ADDRESS: 700 E. Santa Fe	Nooi Silentina.
Flagstaff, AZ 86001	EAVES TREATMENT: exposed rafters
HISTORIC USE: residence	
PRESENT USE: residence	WINDOWS: multi/1 double hung, wood
BUILDING TYPE: house	
STYLE: Bungalow	ENTRY: offset, paired doors to enclosed
CONSTRUCTION DATE: 1916-1935	porch
ARCHITECT/BUILDER:	PORCHES: offset, recessed, enclosed
INTEGRITY: altered minor	
CONDITION: good	STOREFRONTS: Not Applicable
DESCRIPTION	
STORIES: 1 DIMENSIONS: (1) 20 (w) 30	NOTABLE INTERIOR: Unknown
STRUCTURAL MATERIAL: wood	
	OUTBUILDINGS:
FOUNDATION MATERIAL: stone	
	ALTERATIONS: porch enclosed
WALL SHEATHING: clapboard siding	
and the state of t	PHOTOGRAPH_
APPLIED ORNAMENT:	PHOTOGRAPHER: Woodward
SKETCH MAP:	



ADDITIONAL DESCRIPTION/ANALYSIS (annotated form):
en e
SIGNIFICANCE:
AREAS OF SIGNIFICANCE: COMMERCE COMMUNITY PLANNING ECONOMICS
EXPLORATION/SETTLEMENTX GOVERNMENTAL MILITARY RELIGION SCIENCE
THEATRE TRANSPORTATION TOURISM OTHER(specify)
INDUSTRY ARCHITECTURE X
HISTORIC ASSOCIATIONS (be concise):
PROMINENT OCCUPANT/HISTORIC ASSOCIATION(S)
DELATIONSHIP TO LOCAL DEVELOPMENT TIL TO LOCAL
RELATIONSHIP TO LOCAL DEVELOPMENT <u>Illustrates growth of residential district during</u> Flagstaff's second major building boom.  CULTURAL AFFILIATIONS
ARCHITECTURAL MERIT Representative of the California Bungalow style.
MAJOR ARCH. FORM/MATERIAL
ENGINEER ING/STRUCTURAL
DISTRICT/STREETSCAPE CONTRIBUTION
DISCUSSION AS REQUIRED:
DISCUSSION AS REQUIRED.
CONTEXT: ISOLATED/RURAL RESIDENTIAL STREET_ x COMMERCIAL CENTRAL SQUARE
CBD: OTHER:
OUT. THE CONTRACT OF THE CONTR
BIBLIOGRAPHY/SOURCES: SEE SURVEY REPORT BIBLIOGRAPHY
OBB DONVER NEIGHT BEBEFORE III
LISTING IN OTHER SURVEYS:
NATIONAL REGISTER STATUS:
LISTED DETERMINED ELIGIBLE DETERMINED NOT ELIGIBLE NOT EVALUATED
COMMENTS/DEVELOPMENT PLANS/THREATS:
SURVEYOR Woodward SURVEY DATE 1985 DATE FORM COMPLETED 6/85

771	Congriso
IDENTIFICATION Flagstaff Multiple	COUNTY: Coconino SURVEY SITE: 5-30
SURVEY AREA NAME:  **Resource Area***  **Propries **AME***  **Propries **AME**  **Propries **	USGS QUAD:
HISTORIC NAME: House	T R S / ½ OF THE ½
ADDRESS/LOCATION: 16 W. Elm Flagstaff	UTM
CITY/TOWN:	Description (contd.)
TAX PARCEL NUMBER: 101-9-9	ROOF TYPE: hip
OWNER: Fem, Charlotte M.	ROOF SHEATHING: asphalt shingles
OWNER ADDRESS: 16 W. Elm	
Flagstaff, AZ 86001	EAVES TREATMENT: exposed rafters
HISTORIC USE: residence	
PRESENT USE: residence	WINDOWS: 1/1 double hung wood
BUILDING TYPE: house	
STYLE: Bungalow	ENTRY: central/recessed - non-original
CONSTRUCTION DATE: 1910-1916	door
ARCHITECT/BUILDER:	PORCHES:
INTEGRITY: altered minor	
CONDITION: good	STOREFRONTS: Not Applicable
DESCRIPTION	· · · · · · · · · · · · · · · · · · ·
STORIES: 1 DIMENSIONS: (1) 40 (w) 40	NOTABLE INTERIOR: Unknown
STRUCTURAL MATERIAL: wood	
	OUTBUILDINGS: garage
FOUNDATION MATERIAL: stone	
	ALTERATIONS:
WALL SHEATHING: wood shingles	
** **	PHOTOGRAPH
APPLIED ORNAMENT:	PHOTOGRAPHER: Woodward


SKETCH MAP:



SIGNIFICA	NCE:					
	SIGNIFICANCE:		<del></del>			
	RATION/SETTLEME					SCIENCE
THEAT		RTATION_ ITECTUREX	• ——	OTHER(speci	fy)	
	ASSOCIATIONS (E	•				
CULTU	IONSHIP TO LOCA	IS	distri	ct during Fl		ond major building b
ARCHI	TECTURAL MERIT	A good re	presentative	of the Bung	alow style wi	th influence from
MAJOR	TECTURAL MERTI_ ARCH. FORM/MAT FERING/STRUCTUR	ERIAL IIIu	strates the	popular loca residential	1 use of wood construction	shingles as a
		·· ·	<del> </del>			
*	ICT/STREETSCAPE		10N	•		
DISCO	SSION AS REQUIR	EU:				
						i
•						
CONTEXT:	ISOLATED/RURAL CBD:OTHER		ENTIAL STREE	T <u>x</u> Commer	CIAL CENTR	AL SQUARE
CONTEXT:			ENTIAL STREE	T <u>x</u> Commer	CIALCENTR	AL SQUARE
		•	ENTIAL STREE		CIAL CENTR	AL SQUARE
	CBD: OTHER	•			CIAL CENTR	AL SQUARE
	CBD: OTHER	•			CIAL CENTR	AL SQUARE
	CBD: OTHER	•			CIAL CENTR	RAL SQUARE
BIBLIOGRA	CBD: OTHER	SEE SURVE			CIALCENTR	RAL SQUARE
BIBLIOGRA	CBD: OTHER	SEE SURVE			CIAL CENTR	AL SQUARE
BIBLIOGRA LISTING I	CBD: OTHER PHY/SOURCES: N OTHER SURVEYS	SEE SURVE	Y REPORT BIBI	LIOGRAPHY		
BIBLIOGRA LISTING I	CBD: OTHER PHY/SOURCES: N OTHER SURVEYS REGISTER STATUS	SEE SURVE	Y REPORT BIBI	LIOGRAPHY		
BIBLIOGRA LISTING I	CBD:OTHER PHY/SOURCES:  N OTHER SURVEYS REGISTER STATUS _ DETERMINED E	SEE SURVE	Y REPORT BIBI	LIOGRAPHY		
BIBLIOGRA LISTING I	CBD:OTHER PHY/SOURCES:  N OTHER SURVEYS REGISTER STATUS _ DETERMINED E	SEE SURVE	Y REPORT BIBI	LIOGRAPHY		

IDENTIFICATION Flagstaff Multiple Resource Area	COUNTY: Coconino SURVEY SITE: 5-31
CHOVEY ADEA MAME.	USGS QUAD:
HISTORIC NAME:  George Coffin/ Francis Crable House	
ADDRESS/LOCATION: 503 N. Leroux	UTM
CITY/TOWN. Flagstaff	Description (contd.)
TAX PARCEL NUMBER: 101-9-8	ROOF TYPE: cross gable
OWNER: Fem, Charlotte M.	ROOF SHEATHING: asphalt shingles .
OWNER ADDRESS: 16 W. Elm	
Flagstaff, AZ 86001	EAVES TREATMENT: box cornice and return
HISTORIC USE: residence	
PRESENT USE: residence	WINDOWS: 1/1 double hung wood
BUILDING TYPE: house	
STYLE: Neo-Colonial	ENTRY: offset/recessed - 1 lite/3 panel
CONSTRUCTION DATE: 1901	door
ARCHITECT/BUILDER:	PORCHES: recessed veranda
INTEGRITY: altered minor	
CONDITION: good	STOREFRONTS: Not Applicable
DESCRIPTION	
STORIES: 1½ DIMENSIONS: (1) 30 (w) 35	NOTABLE INTERIOR: Unknown
STRUCTURAL MATERIAL: brick	
	OUTBUILDINGS: garage; two-story
FOUNDATION MATERIAL: stone	carriage house
	ALTERATIONS:
WALL SHEATHING: brick	
	PHOTOGRAPH
APPLIED ORNAMENT:	PHOTOGRAPHER: Woodward

SKETCH MAP:




ADDITIONAL DESCRIPTION/ANALYSIS (annotated form):
SIGNIFICANCE:
AREAS OF SIGNIFICANCE: COMMERCE COMMUNITY PLANNING ECONOMICS
EXPLORATION/SETTLEMENT X GOVERNMENTAL MILITARY RELIGION SCIENCE
THEATRE TRANSPORTATION TOURISM OTHER(specify)
INDUSTRY ARCHITECTURE X
HISTORIC ASSOCIATIONS (be concise):  Built as residence for George H. Coffin, pioneer local merchant and sheep rancher PROMINENT OCCUPANT/HISTORIC ASSOCIATION(S)(1892-1906). Purchased by prominent Flagstaff attorney Francis D. Crable in 1915. Crable was a mining and corporate attorney who also served as Flagstaff City Attorney.
RELATIONSHIP TO LOCAL DEVELOPMENT first decade of the 20th century and as a neighborhood for established and prominent businessmen.  CULTURAL AFFILIATIONS
ARCHITECTURAL MERIT An excellent representative of the transition of architectural
MAJOR ARCH. FORM/MATERIAL Illustrates the use of brick manufactured locally in residential construction.
ENGINEERING/STRUCTURAL
DISTRICT/STREETSCAPE CONTRIBUTION Prominent location on corner lot and large carriage house make it a visual landmark in district.
DISCUSSION AS REQUIRED:
CONTEXT: ISOLATED/RURAL RESIDENTIAL STREET_X COMMERCIAL CENTRAL SQUARE
CBD:OTHER:
BIBLIOGRAPHY/SOURCES: SEE SURVEY REPORT BIBLIOGRAPHY
LISTING IN OTHER SURVEYS:
NATIONAL REGISTER STATUS:
LISTED DETERMINED ELIGIBLE
COMMENTS/DEVELOPMENT PLANS/THREATS
SURVEYOR Woodward SUR

IDENTIFICATION SURVEY AREA NAME:  HISTORIC NAME:  ADDRESS/LOCATION: 507 N. Leroux  Flagstaff  CITY/TOWN:  TAX PARCEL NUMBER: 101-9-7A  OWNER: Evans, Marshal  OWNER ADDRESS: 507 N. Leroux	COUNTY: Coconino SURVEY SITE: 5-32  USGS QUAD:  T R _ S _ / ½ OF THE _ ½  UTM  Description (contd.)  ROOF TYPE: gable  ROOF SHEATHING: asphalt shingles
Flagstaff, AZ 86001	EAVES TREATMENT: box cornice
HISTORIC USE: residence	LAVES TREATMENT. BOX COTTICE
PRESENT USE: residence	WINDOWS: 1/1 double hung wood; multi-lite
BUILDING TYPE: house	French
STYLE: Queen Anne	ENTRY: offset/recessed - multi-lite
CONSTRUCTION DATE: 1895–1901	French with sidelights
ARCHITECT/BUILDER:	PORCHES: recessed entry porch
INTEGRITY: altered minor	
CONDITION: good	STOREFRONTS: Not Applicable
DESCRIPTION	
STORIES: 1½ DIMENSIONS: (1) 25 (w) 35	NOTABLE INTERIOR: Unknown
STRUCTURAL MATERIAL: wood	
	OUTBUILDINGS:
FOUNDATION MATERIAL: stone	
	ALTERATIONS:
WALL SHEATHING: shiplap	
	PHOTOGRAPH
APPLIED ORNAMENT: shingles at gables	PHOTOGRAPHER: Woodward
SKETCH MAP:	
See Attached Survey Map	

ADDITIONAL DESCRIPTION/ANALYSIS (annotated form):
SIGNIFICANCE:
AREAS OF SIGNIFICANCE: COMMERCE COMMUNITY PLANNING ECONOMICS
EXPLORATION/SETTLEMENT_X GOVERNMENTAL MILITARY RELIGION SCIENCE
THEATRE TRANSPORTATION TOURISM OTHER(specify) INDUSTRY ARCHITECTURE X
HISTORIC ASSOCIATIONS (be concise):
PROMINENT OCCUPANT/HISTORIC ASSOCIATION(S) Built as residence for A.T. Elliott, owned
in 1910 by Bertha Newman, and occupied in 1929 by prominent Flagstaff pioneer businessman
and stockrancher, William Babbitt. RELATIONSHIP TO LOCAL DEVELOPMENT Illustrates the residential development of the district during Flagstaff's first major building boom. CULTURAL AFFILIATIONS
ARCHITECTURAL MERIT A superior representative of the large Queen Anne Cottage.
MAJOR ARCH. FORM/MATERIAL Illustrates the popular local use of shiplap siding on wood frame residential construction as well as architectural detailing in locally quarried stone ENGINEERING/STRUCTURAL
DISTRICT/STREETSCAPE CONTRIBUTION Prominent among other residences on streetscape.
DISCUSSION AS REQUIRED:
CONTEXT: ISOLATED/RURAL RESIDENTIAL STREET_X COMMERCIAL CENTRAL SQUARE CBD: OTHER:
BIBLIOGRAPHY/SOURCES: SEE SURVEY REPORT BIBLIOGRAPHY
LISTING IN OTHER SURVEYS:
NATIONAL REGISTER STATUS:
LISTED DETERMINED ELIGIBLE DETERMINED NOT ELIGIBLE NOT EVALUATED
COMMENTS/DEVELOPMENT PLANS/THREATS:
CONTENTS DE VELOT PERT I EARS TIMENTS.
SURVEYOR Woodward SURVEY DATE 1985 DATE FORM COMPLETED 6/85
1701 DATE / DATE OF COLUMN 0/83

IDENTIFICATION Flagstaff Multiple	COUNTY: Coconino SURVEY SITE: 5-33
SURVEY AREA NAME: Resource Area	USGS QUAD:
HISTORIC NAME: duplex	T R S / ¼ OF THE ¼
ADDRESS/LOCATION: 11-13 W. Elm  Flagstaff	UTM
CITY/TOWN: Flagstaff	Description (contd.)
TAX PARCEL NUMBER: 101-12-18	ROOF TYPE: gable
OWNER: Mullen, Opal; Walter, Douglas & Jan	ROOF SHEATHING: asphalt shingles
OWNER ADDRESS: P.O. Box 212	
Flagstaff, AZ 86002	EAVES TREATMENT: exposed rafters
HISTORIC USE: residence	
PRESENT USE: residence	WINDOWS: 1/1 double hung wood
BUILDING TYPE: multi-residence	
STYLE: Bungalow	ENTRY: 2 offset with non-original
CONSTRUCTION DATE:	doors
ARCHITECT/BUILDER:	PORCHES: gabled canopies at each door
INTEGRITY: altered minor	
CONDITION: good	STOREFRONTS: Not Applicable
DESCRIPTION	
STORIES: $1\frac{1}{2}$ DIMENSIONS: (1) 30 (w) 40	NOTABLE INTERIOR: Unknown
STRUCTURAL MATERIAL: wood	
Company of the second s	OUTBUILDINGS: 1½ story carriage house
FOUNDATION MATERIAL: concrete	
	ALTERATIONS:
WALL SHEATHING: asbestos tile	
	PHOTOGRAPH
APPLIED ORNAMENT:	PHOTOGRAPHER: Woodward

SKETCH MAP:



ADDITION	NAL DESCRIPTION/ANALYSIS (annotated form):
SIGNIFIC	
	F SIGNIFICANCE: COMMERCE COMMUNITY PLANNING ECONOMICS
	LORATION/SETTLEMENT X GOVERNMENTAL MILITARY RELIGION SCIENCE
	ATRETRANSPORTATIONTOURISMOTHER(specify) DUSTRYARCHITECTURE_X
HISTORIO	C ASSOCIATIONS (be concise):
PROM	MINENT OCCUPANT/HISTORIC ASSOCIATION(S) Occupied in 1929 by Carr S. Schwartz,
•	employee of Cress Brothers Cleaning Co.
RELA	ATIONSHIP TO LOCAL DEVELOPMENT Illustrates the development of residential district
CULT	TURAL AFFILIATIONS during Flagstaff's second major building boom.
ARC	HITECTURAL MERIT A good representative of the Bungalow style.
	OR ARCH. FORM/MATERIAL
ENG 3	INEERING/STRUCTURAL
DIST	TRICT/STREETSCAPE CONTRIBUTION
DISC	CUSSION AS REQUIRED:
CONTEXT:	: ISOLATED/RURAL RESIDENTIAL STREET_X COMMERCIAL CENTRAL SQUARE
	CBD:OTHER:
BIBLIOGR	RAPHY/SOURCES: SEE SURVEY REPORT BIBLIOGRAPHY
LISTING	IN OTHER SURVEYS:
NATIONAL	REGISTER STATUS:
LISTED_	DETERMINED ELIGIBLE
<del></del>	
COMMENTS	S/DEVELOPMENT PLANS/THREATS
SURVEYOR	Woodward SURV

IDENTIFICATION Flagstaff Multiple	COUNTY:Coconino SURVEY SITE: 5-34
SURVEY AREA NAME: Resource Area	USGS QUAD:
HISTORIC NAME: Frank Leaming House	T R S /_ ½ OF THE ½
ADDRESS/LOCATION: 421 N. Leroux	UTM
CITY/TOWN: Flagstaff	Description (contd.)
TAX PARCEL NUMBER: 101-12-18	ROOF TYPE: gable
OWNER: Mullen, Opal; Walter, Douglas & Jan	ROOF SHEATHING: <u>asphalt shingle</u>
OWNER ADDRESS: P.O. Box 212	
Flagstaff, AZ 86002	EAVES TREATMENT: box cornice with returns
HISTORIC USE: residence	·
PRESENT USE: residence	WINDOWS: 1/1 double hung wood
BUILDING TYPE: house	
STYLE: Neo-Colonial	ENTRY: offset - wood door
CONSTRUCTION DATE: 1892-1895	
ARCHITECT/BUILDER:	PORCHES: infilled hip roof porch
INTEGRITY: altered minor	
CONDITION: good	STOREFRONTS: Not Applicable
DESCRIPTION	
STORIES: 1 DIMENSIONS: (1) 25 (w) 45	NOTABLE INTERIOR: Unknown
STRUCTURAL MATERIAL: wood	
	OUTBUILDINGS: garage
FOUNDATION MATERIAL: stone	
	ALTERATIONS:
WALL SHEATHING: asbestos tile	
	PHOTOGRAPH
APPLIED ORNAMENT:	PHOTOGRAPHER: Woodward

SKETCH MAP:



ADDITIONAL DESCRIPTION/ANALYSIS (annotated form):
SIGNIFICANCE:
AREAS OF SIGNIFICANCE: COMMERCE COMMUNITY PLANNING ECONOMICS
EXPLORATION/SETTLEMENT_X GOVERNMENTAL MILITARY RELIGION SCIENCE
THEATRE TRANSPORTATION TOURISM OTHER(specify) INDUSTRY ARCHITECTURE X
HISTORIC ASSOCIATIONS (be concise):
PROMINENT OCCUPANT/HISTORIC ASSOCIATION(S) Built as residence for local 19th century
French Learning Occupied in 1920 by Debut Mitabell Committee and San
RELATIONSHIP TO LOCAL DEVELOPMENT Illustrates the growth of the residential district during Flagstaff's first major building boom. CULTURAL AFFILIATIONS
ARCHITECTURAL MERIT A good representative of the vernacular cottage adapted stylistically with Neo-Colonial additions.
MAJOR ARCH. FORM/MATERIAL
ENGINEERING/STRUCTURALDISTRICT/STREETSCAPE CONTRIBUTION
DISCUSSION AS REQUIRED:
DISCUSSION AS REQUIRED.
and the second
CONTEXT: ISOLATED/RURAL RESIDENTIAL STREETX COMMERCIAL CENTRAL SQUARE CBD: OTHER:
BIBLIOGRAPHY/SOURCES: SEE SURVEY REPORT BIBLIOGRAPHY
LISTING IN OTHER SURVEYS:
NATIONAL REGISTER STATUS:
LISTED DETERMINED ELIGIBLE DETERMINED NOT ELIGIBLE NOT EVALUATED
COMMENTS/DEVELOPMENT PLANS/THREATS:
SURVEYOR Woodward SURVEY DATE 1985 DATE FORM COMPLETED 6/85

THEIDOINI DITTID THOT CITE	<u> </u>
IDENTIFICATION Flagstaff Multiple SURVEY AREA NAME: Resource Area	COUNTY:Coconino SURVEY SITE: 5-35 USGS QUAD:
HISTORIC NAME: M.I. Powers House	T R S /_ ½ OF THE ½
ADDRESS/LOCATION: 415 N. Leroux	UTM
CITY/TOWN: Flagstaff	Description (contd.)
TAX PARCEL NUMBER: 101-12-19	ROOF TYPE: gabled hip roof
OWNER: Mahan, Elzie & Elsie	ROOF SHEATHING: asphalt shingles
OWNER ADDRESS: 415 N. Leroux	
Flagstaff, AZ 86001	EAVES TREATMENT: box cornice
HISTORIC USE: residence	
PRESENT USE: residence	WINDOWS: 12/1; multi-lite/l double hung
BUILDING TYPE: house	wood
STYLE: Neo-Colonial	ENTRY: central doorway with sidelights
CONSTRUCTION DATE: 1906	
ARCHITECT/BUILDER:	PORCHES: recessed veranda with Classical
INTEGRITY: altered minor	columns
CONDITION: good	STOREFRONTS: Not Applicable
DESCRIPTION	
STORIES: $1\frac{1}{2}$ DIMENSIONS: (1) $25$ (w) $50$	NOTABLE INTERIOR: Unknown
STRUCTURAL MATERIAL: brick	
	OUTBUILDINGS: carriage house
FOUNDATION MATERIAL: stone	
	ALTERATIONS:
WALL SHEATHING: brick	
and the second of the second o	PHOTOGRAPH_
APPLIED ORNAMENT:	PHOTOGRAPHER: Woodward
SKETCH MAP:	
See Attached	
Survey Map	

ADDITIONAL DESCRIPTION/ANALYSIS (annotated form):
SIGNIFICANCE:  AREAS OF SIGNIFICANCE: COMMERCE COMMUNITY PLANNING ECONOMICS  EXPLORATION/SETTLEMENT X GOVERNMENTAL MILITARY RELIGION SCIENCE  THEATRE TRANSPORTATION TOURISM OTHER(specify)  INDUSTRY ARCHITECTURE X
HISTORIC ASSOCIATIONS (be concise):  PROMINENT OCCUPANT/HISTORIC ASSOCIATION(S) Built as the residence of one of Flagstaff most important businessmen and bankers, M.I. Powers. (continued below)  RELATIONSHIP TO LOCAL DEVELOPMENT Illustrates the character is the district during the first decade of the 20th century.  CULTURAL AFFILIATIONS  ARCHITECTURAL MERIT A sophisticated example of the Neo-Colonial style.  MAJOR ARCH. FORM/MATERIAL Illustrates the use of locally manufactured brick in residential construction.  ENGINEERING/STRUCTURAL  DISTRICT/STREETSCAPE CONTRIBUTION  DISCUSSION AS REQUIRED:  Powers began his banking career in Flagstaff in 1900 with the Arizona Central Bank. In 1905 he organized a bank in Tonopah, Nevada, at the height of America's 20th century mining boom. That same year he purchased the Flagstaff bank of Gosney - Perkins and reorganized it as the Citizens Bank of Flagstaff. In addition, he was vice president of the National Woolgrowers Association, President of Arizona State Bankers Association, and the president of American Bankers Association.
CONTEXT: ISOLATED/RURAL RESIDENTIAL STREETx COMMERCIAL CENTRAL SQUARE CBD: OTHER:
BIBLIOGRAPHY/SOURCES: SEE SURVEY REPORT BIBLIOGRAPHY
LISTING IN OTHER SURVEYS:  NATIONAL REGISTER STATUS:  LISTED DETERMINED ELIGIBLE DETERMINED NOT ELIGIBLE NOT EVALUATED
COMMENTS/DEVELOPMENT PLANS/THREATS:  SURVEYOR Woodward SURVEY DATE 1985 DATE FORM COMPLETED 6/85

IDENTIFICATION Flagstaff Multiple SURVEY AREA NAME: Resource Area HISTORIC NAME: House	COUNTY: Coconino SURVEY SITE: 5-36  USGS QUAD:
ADDRESS/LOCATION: 409 N. Leroux	UTM
CITY/TOWN: Flagstaff	Description (contd.)
TAX PARCEL NUMBER: 101-12-10	ROOF TYPE: gable
OWNER: Babbitt, Paul & Francis	ROOF SHEATHING: asphalt shingles
OWNER ADDRESS: 411 N. Leroux	
Flagstaff, AZ 86001	EAVES TREATMENT: no eave - moulded
HISTORIC USE: residence	cornice
PRESENT USE: residence	WINDOWS: 1/1 double hung wood; fixed
BUILDING TYPE: house	wood sash
STYLE: Period Revival	ENTRY: offset/recessed - wood door
CONSTRUCTION DATE: 1916-1935	
ARCHITECT/BUILDER:	PORCHES: arched entry nitch
INTEGRITY: altered minor	
CONDITION: good	STOREFRONTS: Not Applicable
DESCRIPTION	
STORIES: 11/2 DIMENSIONS: (1) 30 (w) 40	NOTABLE INTERIOR: Unknown
STRUCTURAL MATERIAL: wood	
	OUTBUILDINGS:
FOUNDATION MATERIAL: unknown	
	ALTERATIONS:
WALL SHEATHING: asbestos tile	
	PHOTOGRAPH
APPLIED ORNAMENT:	PHOTOGRAPHER: Woodward

#### SKETCH MAP:



ADDITIONAL DESCRIPTION/ANALYSIS (annotated form):
SIGNIFICANCE:  AREAS OF SIGNIFICANCE: COMMERCE COMMUNITY PLANNING ECONOMICS  EXPLORATION/SETTLEMENT X GOVERNMENTAL MILITARY RELIGION SCIENCE  THEATRE TRANSPORTATION TOURISM OTHER(specify)  INDUSTRY ARCHITECTURE X
HISTORIC ASSOCIATIONS (be concise): PROMINENT OCCUPANT/HISTORIC ASSOCIATION(S)
RELATIONSHIP TO LOCAL DEVELOPMENT Illustrates the continued growth of the residential CULTURAL AFFILIATIONS district toward the end of the historic period.  A good representative of the Period Revival style in local residential contruction.  MAJOR ARCH. FORM/MATERIAL
ENGINEERING/STRUCTURAL
CONTEXT: ISOLATED/RURAL RESIDENTIAL STREETX COMMERCIAL CENTRAL SQUARE CBD: OTHER:
BIBLIOGRAPHY/SOURCES: SEE SURVEY REPORT BIBLIOGRAPHY
LISTING IN OTHER SURVEYS:
NATIONAL REGISTER STATUS:  LISTED DETERMINED ELIGIBLE DETERMINED NOT ELIGIBLE NOT EVALUATED
COMMENTS/DEVELOPMENT PLANS/THREATS:
SURVEYOR Woodward SURVEY DATE 1985 DATE FORM COMPLETED 6/85

IDENTIFICATION Flagstaff Multiple SURVEY AREA NAME: Resource Area	COUNTY:Coconino SURVEY SITE: 5-37 USGS QUAD:
HISTORIC NAME: House	T R S / ¼ OF THE ¼
ADDRESS/LOCATION: 403 N. Leroux	UTM
CITY/TOWN: Flagstaff	Description (contd.)
TAX PARCEL NUMBER: 101-12-11	ROOF TYPE: gable
OWNER: James, Ivan K.	ROOF SHEATHING: asphalt shingles
OWNER ADDRESS: 401 N. Leroux	
Flagstaff, AZ 86001	EAVES TREATMENT: exposed rafters
HISTORIC USE: residence	
PRESENT USE: residence	WINDOWS: 1/1 double hung wood
BUILDING TYPE: house	
STYLE: Period Revival	ENTRY: offset - side entry - multi-lite
CONSTRUCTION DATE: 1916-1935	French door
ARCHITECT/BUILDER:	PORCHES:
INTEGRITY: altered minor	
CONDITION: good	STOREFRONTS: Not Applicable
DESCRIPTION	
STORIES: 1 DIMENSIONS: $(1)^{25}$ (w) 35	NOTABLE INTERIOR: Unknown
STRUCTURAL MATERIAL: uncoursed malapais	
rubble stone	OUTBUILDINGS:
FOUNDATION MATERIAL: stone	
	ALTERATIONS:
WALL SHEATHING: stone	
	PHOTOGRAPH
APPLIED ORNAMENT:	PHOTOGRAPHER: Woodward

SKETCH MAP:



ADDITIONAL DESCRIPTION/ANALYSIS (annotated form):
en en la seu a response resta se con esta servicio entre esta en entre en
SIGNIFICANCE: AREAS OF SIGNIFICANCE: COMMERCE COMMUNITY PLANNING ECONOMICS  EXPLORATION/SETTLEMENT x GOVERNMENTAL MILITARY RELIGION SCIENCE  THEATRE TRANSPORTATION TOURISM OTHER(specify)  INDUSTRY ARCHITECTURE X
HISTORIC ASSOCIATIONS (be concise):  PROMINENT OCCUPANT/HISTORIC ASSOCIATION(S)
RELATIONSHIP TO LOCAL DEVELOPMENT district toward the end of the resident:  CULTURAL AFFILIATIONS  ARCHITECTURAL MERIT A good representative of a Picturesque Period Revival style how MAJOR ARCH. FORM/MATERIAL Illustrates popular local use of malpais stone in resident and in particular, to convey the Picturesque qualities of style.  DISTRICT/STREETSCAPE CONTRIBUTION  DISCUSSION AS REQUIRED:
CONTEXT: ISOLATED/RURAL RESIDENTIAL STREETX COMMERCIAL CENTRAL SQUARE CBD: OTHER:
BIBLIOGRAPHY/SOURCES: SEE SURVEY REPORT BIBLIOGRAPHY
LISTING IN OTHER SURVEYS:  NATIONAL REGISTER STATUS:  LISTED DETERMINED ELIGIBLE DETERMINED NOT ELIGIBLE NOT EVALUATED
COMMENTS/DEVELOPMENT PLANS/THREATS:
SURVEYOR Woodward SURVEY DATE 1985 DATE FORM COMPLETED 6/85

111(12)01(11 011112 11101 01110	
IDENTIFICATION Flagstaff Multiple	COUNTY: Coconino SURVEY SITE: 5-39
SURVEY AREA NAME: Resource Area	USGS QUAD:
HISTORIC NAME: Al Sanford House	T R S / ¼ OF THE ¼
ADDRESS/LOCATION: 323 N. Leroux	UTM
CITY/TOWN: Flagstaff	Description (contd.)
TAX PARCEL NUMBER: 101-13-7	ROOF TYPE: gable
OWNER: Hufford, C. Benson	ROOF SHEATHING: asbestos tile
OWNER ADDRESS: <u>210 E. Dale</u>	
Flagstaff, AZ 86001	EAVES TREATMENT: box cornice
HISTORIC USE: residence	
PRESENT USE: commercial	WINDOWS: 4/1 double hung wood
BUILDING TYPE: house	
STYLE: Neo-Colonial	ENTRY: central
CONSTRUCTION DATE: 1901-1910 (ca. 1918)	
ARCHITECT/BUILDER:	PORCHES:
INTEGRITY: altered minor	
CONDITION: good	STOREFRONTS: Not Applicable
DESCRIPTION	
STORIES: 2 DIMENSIONS: (1) 40 (w) 40	NOTABLE INTERIOR: Unknown
STRUCTURAL MATERIAL: wood	
	OUTBUILDINGS: garage
FOUNDATION MATERIAL: stone	
	ALTERATIONS: stucco
WALL SHEATHING: stucco	Bruce
	PHOTOGRAPH
APPLIED ORNAMENT:	PHOTOGRAPHER: Woodward
SKETCH MAP:	
SKLIGH PIAF.	
See Attached Survey Map	
Survey Map	
A Commence of the Commence of	
	2
1 41 41 4E 41	

SIGNI	FICANCE:
	OF SIGNIFICANCE: COMMERCE COMMUNITY PLANNING ECONOMICS
E	(PLORATION/SETTLEMENTX GOVERNMENTAL MILITARY RELIGION SCIENCE
T	HEATRE TRANSPORTATION TOURISM OTHER(specify) ARCHITECTURE X
	RIC ASSOCIATIONS (be concise):
	ROMINENT OCCUPANT/HISTORIC ASSOCIATION(S) Built as residence for prominent
	ocal stockman, AL Sanford who was manager of the T.E. Pollock Cattle Company.
R) CI	LATIONSHIP TO LOCAL DEVELOPMENT Illustrates the expansion of the residential district during Flagstaff's second major building to
A	RCHITECTURAL MERIT A good representative of a substantial Neo-Colonial house.
M	AJOR ARCH. FORM/MATERIAL
E	NGINEERING/STRUCTURAL
D	ISTRICT/STREETSCAPE CONTRIBUTION
D	SCUSSION AS REQUIRED:
	and the second of the second o
CONTE	T: ISOLATED/RURAL RESIDENTIAL STREETX COMMERCIAL CENTRAL SQUARE CBD: OTHER:
	the first and the control of the con
BIBLI	OGRAPHY/SOURCES: SEE SURVEY REPORT BIBLIOGRAPHY
	ani di Tantani di Kamada di Ka Kamada di Kamada di K
	IG IN OTHER SURVEYS:
	AL REGISTER STATUS:
LISTE	DETERMINED ELIGIBLE DETERMINED NOT ELIGIBLE NOT EVALUATED
COMME	ITS/DEVELOPMENT PLANS/THREATS:

IDENTIFICATION Flagstaff Multiple	COUNTY: Coconino SURVEY SITE: 5-47
SURVEY AREA NAME: Resource Area	USGS QUAD:
HISTORIC NAME: Episcopal Church of the Epiphany	TRS/
ADDRESS/LOCATION: 421 N. Beaver	UTM
CITY/TOWN: Flagstaff	Description (contd.)
TAX PARCEL NUMBER: 100-4-9A	ROOF TYPE: gable
OWNER: Episcopal Church of the Epiphany	ROOF SHEATHING: wood shingles
OWNER ADDRESS: P.O. Box 1473	
Flagstaff, AZ 86002	EAVES TREATMENT: exposed rafters
HISTORIC USE: church	
PRESENT USE: church	WINDOWS: wood casement/painted arched
BUILDING TYPE: church	stained glass
STYLE: Period Revival	ENTRY: central/double door - wood
CONSTRUCTION DATE: 1912-1913	
ARCHITECT/BUILDER: Everett Hanna, builder Herman Dietzman, stonemason	PORCHES:
INTEGRITY: unaltered	
CONDITION: good	STOREFRONTS: Not Applicable
DESCRIPTION	
STORIES: $1\frac{1}{2}$ DIMENSIONS: (1) 130(w) 40	NOTABLE INTERIOR: extremely well crafted
STRUCTURAL MATERIAL: coursed malapais rubble	Mission style interior
stone	OUTBUILDINGS:
FOUNDATION MATERIAL: stone	
	ALTERATIONS: Parish hall to south, 1927;
WALL SHEATHING: stone/stucco	similar in style
	PHOTOGRAPH
APPLIED ORNAMENT: stained glass windows/half	PHOTOGRAPHER: Woodward
timbering	
SKETCH MAP:	



ADDITIONAL DESCRIPTION/ANALYSIS (annotated form):
SIGNIFICANCE:
AREAS OF SIGNIFICANCE: COMMERCE COMMUNITY PLANNING ECONOMICS
EXPLORATION/SETTLEMENT X GOVERNMENTAL MILITARY RELIGION SCIENCE
THEATRETRANSPORTATIONTOURISMOTHER(specify)
INDUSTRY ARCHITECTURE X
HISTORIC ASSOCIATIONS (be concise):
PROMINENT OCCUPANT/HISTORIC ASSOCIATION(S) Associated with master stonemason, Herman
Dietzman, also responsible for construction of Methodist Church.
RELATIONSHIP TO LOCAL DEVELOPMENT Illustrates important relationship between development  of residential district and social and cultural community components.
ARCHITECTURAL MERIT Superior example of Period Revival style with influence of the
MAJOR ARCH. FORM/MATERIAL Exemplary use of malpais stone constructed in popular Craftsman style detailing with mortar joints recessed.
ENGINEERING/STRUCTURAL style detailing with mortar joints recessed.
DISTRICT/STREETSCAPE CONTRIBUTION_
DISCUSSION AS REQUIRED:
CONTEXT: ISOLATED/RURAL RESIDENTIAL STREETX COMMERCIAL CENTRAL SQUARE
CBD: OTHER:
BIBLIOGRAPHY/SOURCES: SEE SURVEY REPORT BIBLIOGRAPHY
LISTING IN OTHER SURVEYS:
NATIONAL REGISTER STATUS:
LISTED DETERMINED ELIGIBLE DETERMINED NOT ELIGIBLE NOT EVALUATED
COMMENTS/DEVELOPMENT PLANS/THREATS:
SURVEYOR Woodward SURVEY DATE 1985 DATE FORM COMPLETED 6/85

ARIZONA STATE HISTORIC	THOI BILL INVENTOR
IDENTIFICATION Flagstaff Multiple SURVEY AREA NAME: Resource Area	COUNTY: Coconino SURVEY SITE: 5-48 USGS QUAD:
HISTORIC NAME: House	T R S / ¼ OF THE ¼
ADDRESS/LOCATION: 505 N. Beaver	UTM
CITY/TOWN: Flagstaff	Description (contd.)
TAX PARCEL NUMBER: 100-3-7	ROOF TYPE: hip - truncated
OWNER: Dierker, Dorotha	ROOF SHEATHING: asphalt shingles
OWNER ADDRESS: 423 W. Cherry	ROOF SHEATHING, asphalt shingles
Flagstaff, AZ 86001	EAVES TREATMENT: box cornice
HISTORIC USE: residence	LAVES INCAPPENT. BOX COLLICE
PRESENT USE: residence	WINDOWS: multi-lite/l and 1/l double
BUILDING TYPE: house	hung wood
STYLE: Neo-Colonial	ENTRY: central - pedimented with
CONSTRUCTION DATE: 1901-1910	sidelights - original door
ARCHITECT/BUILDER:	PORCHES: recessed veranda
INTEGRITY: altered minor	
CONDITION: good	STOREFRONTS: Not Applicable
DESCRIPTION	
STORIES: $1\frac{1}{2}$ DIMENSIONS: (1) 35 (w) 40	NOTABLE INTERIOR: Unknown
STRUCTURAL MATERIAL: brick	
	OUTBUILDINGS: garage
FOUNDATION MATERIAL: stone	
	ALTERATIONS: fixed glass sash at
WALL SHEATHING: brick	south bay window
	PHOTOGRAPH
APPLIED ORNAMENT:	PHOTOGRAPHER: Woodward
SKETCH MAP:	
See Attached	
Survey Map	



ADDITIONAL DESCRIPTION/ANALYSIS (annotated form):
en de la companya de La companya de la companya del companya de la companya de la companya del companya de la companya del la companya del la companya de la companya del la companya de la companya de la companya del la compa
SIGNIFICANCE:
AREAS OF SIGNIFICANCE: COMMERCE COMMUNITY PLANNING ECONOMICS
EXPLORATION/SETTLEMENT_X GOVERNMENTAL MILITARY RELIGION_ SCIENCE THEATRE TRANSPORTATION TOURISM OTHER(specify)
THEATRETRANSPORTATIONTOURISMOTHER(specify) INDUSTRYARCHITECTURE_X
HISTORIC ASSOCIATIONS (be concise):
PROMINENT OCCUPANT/HISTORIC ASSOCIATION(S) Occupied in 1929 by Major Jesse B. Wright,
county engineer.
RELATIONSHIP TO LOCAL DEVELOPMENT Illustrates the character of the district during the first decade of the 20th century.
ARCHITECTURAL MERIT A very good representative of the Neo-Colonial style.
MAJOR ARCH. FORM/MATERIAL Illustrates use of locally manufactured brick in residential
ENGINEERING/STRUCTURAL construction.
DISTRICT/STREETSCAPE CONTRIBUTION
DISCUSSION AS REQUIRED:
CONTEXT: ISOLATED/RURAL RESIDENTIAL STREETx COMMERCIAL CENTRAL SQUARE CBD: OTHER:
BIBLIOGRAPHY/SOURCES: SEE SURVEY REPORT BIBLIOGRAPHY
LISTING IN OTHER SURVEYS:
NATIONAL REGISTER STATUS:
LISTED DETERMINED ELIGIBLE DETERMINED NOT ELIGIBLE NOT EVALUATED
COMMENTS/DEVELOPMENT PLANS/THREATS:
SURVEYOR Woodward SURVEY DATE 1985 DATE FORM COMPLETED 6/85

IDENTIFICATION Flagstaff Multiple SURVEY AREA NAME: Resource Area	COUNTY:Coconino SURVEY SITE: 5-49
	USGS QUAD:
HISTORIC NAME: House	T R S / ¼ OF THE ¼
ADDRESS/LOCATION: 110 W. Elm	UTM
CITY/TOWN: Flagstaff	Description (contd.)
TAX PARCEL NUMBER: 100-3-8	ROOF TYPE: hip
OWNER: Dierker, Dorotha	ROOF SHEATHING: asphalt shingles
OWNER ADDRESS: 423 W. Cherry	
Flagsteff, AZ 86001	EAVES TREATMENT: box cornice
HISTORIC USE: residence	
PRESENT USE: residence	WINDOWS: 1/1 double hung wood
BUILDING TYPE: house	
STYLE: Neo-Colonial	ENTRY: central recessed - 1 lite/3 panel
CONSTRUCTION DATE: 1910-1916	original door
ARCHITECT/BUILDER:	PORCHES: recessed veranda
INTEGRITY: altered minor	
CONDITION: good	STOREFRONTS: Not Applicable
DESCRIPTION	
STORIES: 1 DIMENSIONS: (1) 20 (w) 30	NOTABLE INTERIOR: Unknown
STRUCTURAL MATERIAL: wood	
	OUTBUILDINGS: garage
FOUNDATION MATERIAL: stone	
	ALTERATIONS:
WALL SHEATHING: asbestos tile	
	PHOTOGRAPH
APPLIED ORNAMENT:	PHOTOGRAPHER: Woodward
	-

SKETCH MAP:



ADDITIONAL DESCRIPTION/ANALYSIS (annotated form):
SIGNIFICANCE:
AREAS OF SIGNIFICANCE: COMMERCE COMMUNITY PLANNING ECONOMICS
EXPLORATION/SETTLEMENT X GOVERNMENTAL MILITARY RELIGION SCIENCE
THEATRETRANSPORTATIONTOURISMOTHER(specify)
INDUSTRY ARCHITECTURE X
HISTORIC ASSOCIATIONS (be concise):
PROMINENT OCCUPANT/HISTORIC ASSOCIATION(S) Occupied in 1929 by Emil Chapman, logger.
RELATIONSHIP TO LOCAL DEVELOPMENT Illustrates the expansion of the residential districtions
CULTURAL AFFILIATIONS during Flagstaff's second major building boom.
ARCHITECTURAL MERIT A good representative of the Neo-Colonial Cottage.
MAJOR ARCH. FORM/MATERIAL
ENGINEERING/STRUCTURAL
DISTRICT/STREETSCAPE CONTRIBUTION
DISCUSSION AS REQUIRED:
CONTEXT: ISOLATED/RURAL RESIDENTIAL STREETX COMMERCIAL CENTRAL SQUARE CBD: OTHER:
BIBLIOGRAPHY/SOURCES: SEE SURVEY REPORT BIBLIOGRAPHY
LISTING IN OTHER SURVEYS:
NATIONAL REGISTER STATUS:
LISTED DETERMINED ELIGIBLE DETERMINED NOT ELIGIBLE NOT EVALUATED
COMMENTS/DEVELOPMENT PLANS/THREATS:
SURVEYOR Woodward SURVEY DATE 1985 DATE FORM COMPLETED 6/85

IDENTIFICATION Flagstaff Multiple	COUNTY: Coconino SURVEY SITE: 5-50
SURVEY AREA NAME: Resource Area	USGS QUAD:
HISTORIC NAME: House	T R S / ½ OF THE ½
ADDRESS/LOCATION: 114 W. Elm	UTM
CITY/TOWN: Flagstaff	Description (contd.)
TAX PARCEL NUMBER: 100-3-9	ROOF TYPE: hip
OWNER: Dierker, Dan H.	ROOF SHEATHING: asphalt shingles
OWNER ADDRESS: 110 W. Elm	
Flagstaff, AZ 86001	EAVES TREATMENT: box cornice
HISTORIC USE: residence	
PRESENT USE: residence	WINDOWS: 1/1 double hung wood
BUILDING TYPE: house	
STYLE: Neo-Colonial	ENTRY: central/recessed - 4 lite/3 panel
CONSTRUCTION DATE: 1910-1916	Mission style door
ARCHITECT/BUILDER:	PORCHES: recessed veranda
INTEGRITY: altered minor	
CONDITION: good	STOREFRONTS: Not Applicable
DESCRIPTION	
STORIES: 1 DIMENSIONS: (1) 20(w) 30	NOTABLE INTERIOR: Unknown
STRUCTURAL MATERIAL: wood	
	OUTBUILDINGS:
FOUNDATION MATERIAL: stone	
	ALTERATIONS: addition to east
WALL SHEATHING: asbestos tile	
	PHOTOGRAPH
APPLIED ORNAMENT:	PHOTOGRAPHER: Woodward
	The second second


SKETCH MAP:



SIGNIFICANCE:
AREAS OF SIGNIFICANCE: COMMERCE COMMUNITY PLANNING ECONOMICS
EXPLORATION/SETTLEMENT X GOVERNMENTAL MILITARY RELIGION SCIENCE
THEATRETRANSPORTATIONTOURISMOTHER(specify)INDUSTRYARCHITECTURE_X
HISTORIC ASSOCIATIONS (be concise):  PROMINENT OCCUPANT/HISTORIC ASSOCIATION(S) Owned in 1910 by Flagstaff pioneer, Edward H. Beale.
RELATIONSHIP TO LOCAL DEVELOPMENT Illustrates the expansion of the residential distriction of the residential distriction.  CULTURAL AFFILIATIONS
ARCHITECTURAL MERIT A good representative of the Neo-Colonial Cottage.
MAJOR ARCH. FORM/MATERIAL
ENGINEERING/STRUCTURAL
DISTRICT/STREETSCAPE CONTRIBUTION
DISCUSSION AS REQUIRED:
CONTEXT: ISOLATED/RURAL RESIDENTIAL STREETX COMMERCIAL CENTRAL SQUARE CBD: OTHER:
BIBLIOGRAPHY/SOURCES: SEE SURVEY REPORT BIBLIOGRAPHY
LISTING IN OTHER SURVEYS:
NATIONAL REGISTER STATUS: LISTED DETERMINED NOT ELIGIBLE NOT EVALUATED
COMMENTS/DEVELOPMENT PLANS/THREATS:
SURVEYORWoodwardSURVEY DATE1985 DATE FORM COMPLETED 6/85

ر در المراجع ا	
IDENTIFICATION Flagstaff Multiple SURVEY AREA NAME: Resource Area	COUNTY: Coconino SURVEY SITE: 5-51 USGS QUAD:
HISTORIC NAME: E.F. Honn House	T R S / ½ OF THE ½
ADDRESS/LOCATION: 502 N. Humphreys	UTM
CITY/TOWN: Flagstaff	Description (contd.)
TAX PARCEL NUMBER: 100-3-10	ROOF TYPE: hip
OWNER: Kavanagh, John J.	ROOF SHEATHING: asphalt shingles
OWNER ADDRESS: P.O. Box 1964	
Flagstaff, AZ 86002	EAVES TREATMENT: box cornice
HISTORIC USE: residence	
PRESENT USE: residence	WINDOWS: 4/1 double hung wood (Mission
BUILDING TYPE: house	style)
STYLE: Neo-Colonial	ENTRY: central/recessed - non-original
CONSTRUCTION DATE: 1915	door; also second door offset
ARCHITECT/BUILDER: Cooper, brick mason	PORCHES: recessed veranda with stone
INTEGRITY: altered minor	piers
CONDITION: good	STOREFRONTS: Not Applicable
DESCRIPTION	
STORIES: 1 DIMENSIONS: (1) 35 (w) 35	NOTABLE INTERIOR: Unknown
STRUCTURAL MATERIAL: brick	
	OUTBUILDINGS: garage
FOUNDATION MATERIAL: stone	
	ALTERATIONS:
WALL SHEATHING: brick	
	PHOTOGRAPH
APPLIED ORNAMENT:	PHOTOGRAPHER: Woodward

SKETCH MAP:



SIGNIFICANCE: AREAS OF SIGNIFICANCE: COMMERCE COMMUNITY PLANNING ECONOMICS	
EXPLORATION/SETTLEMENT_X GOVERNMENTAL MILITARY RELIGION SCIENCE  THEATRE TRANSPORTATION TOURISM OTHER(specify)  INDUSTRY ARCHITECTURE X	_
HISTORIC ASSOCIATIONS (be concise):  PROMINENT OCCUPANT/HISTORIC ASSOCIATION(S)  Built as a residence for E.F. Honn.	
RELATIONSHIP TO LOCAL DEVELOPMENT  Illustrates the expansion of the residential disduring Flagstaff's second major building boom.  CULTURAL AFFILIATIONS	tric
ARCHITECTURAL MERIT A very good representative of the Neo-Colonial style.  MAJOR ARCH. FORM/MATERIAL Illustrates the use of locally unusual imported white brick from Gallup, New Mexico.	
DISTRICT/STREETSCAPE CONTRIBUTION	
CONTEXT: ISOLATED/RURAL RESIDENTIAL STREETX COMMERCIAL CENTRAL SQUARE CBD: OTHER:	_
BIBLIOGRAPHY/SOURCES: SEE SURVEY REPORT BIBLIOGRAPHY	
LISTING IN OTHER SURVEYS:	
NATIONAL REGISTER STATUS:  LISTED DETERMINED ELIGIBLE DETERMINED NOT ELIGIBLE NOT EVALUATED	_
COMMENTS/DEVELOPMENT PLANS/THREATS:	
SURVEYOR Woodward SURVEY DATE 1985 DATE FORM COMPLETED 6/85	_

IDENTIFICATION SURVEY AREA NAME: HISTORIC NAME:  ADDRESS/LOCATION:  Flagstaff Multiple Resource Area  John Milton Clark House	COUNTY:Coconino SURVEY SITE: 5-52  USGS QUAD:  T R_ S_ /_ ½ OF THE ½  UTM
CITY/TOWN: Flagstaff	Description (contd.)
TAX PARCEL NUMBER: 100-3-1	ROOF TYPE: gable
OWNER: Coss, Mario	ROOF SHEATHING: asphalt shingles
OWNER ADDRESS: 503 N. Humphrey	Noor on on one of the original or
Flagstaff, AZ 86001	EAVES TREATMENT: exposed rafters
HISTORIC USE: residence	
PRESENT USE: residence	WINDOWS: at front: toplight/3 panel
BUILDING TYPE: house	multi-lite windows: also multi-lite casement
STYLE: Bungalow	ENTRY: central/recessed - non-original
CONSTRUCTION DATE: 1910-1916	door
ARCHITECT/BUILDER: Bailey & Mullen	PORCHES: recessed veranda
INTEGRITY: altered minor	
CONDITION: good	STOREFRONTS: Not Applicable
DESCRIPTION	
STORIES: 1 DIMENSIONS: $(1)^{35}$ (w) $35$	NOTABLE INTERIOR: Unknown
STRUCTURAL MATERIAL: uncoursed malapais rubble	
in heavy mortar matrix	OUTBUILDINGS: garage
FOUNDATION MATERIAL: stone	
	ALTERATIONS:
WALL SHEATHING: stone	
	PHOTOGRAPH
APPLIED ORNAMENT: round arched window	PHOTOGRAPHER: Woodward
on gable - half timbering	•

SKETCH MAP:



ADDITIONAL DESCRIPTION/ANALYSIS (annotated form):
SIGNIFICANCE:
AREAS OF SIGNIFICANCE: COMMERCE COMMUNITY PLANNING ECONOMICS
EXPLORATION/SETTLEMENT X GOVERNMENTAL MILITARY RELIGION SCIENCE
THEATRE TRANSPORTATION TOURISM OTHER(specify) ARCHITECTURE X
HISTORIC ASSOCIATIONS (be concise):
PROMINENT OCCUPANT/HISTORIC ASSOCIATION(S) Built as the residence of John Milton Clark, son of pioneer northern Arizona pioneer sheeprancher, J.M. Clark, he became a prominent
Flagstart businessman in the early 20th century. Clark with his brother C.A. formed (cont.)
Flagstaff businessman in the early 20th century. Clark with his brother C.A. formed (cont.) RELATIONSHIP TO LOCAL DEVELOPMENT Illustrates the expansion of the residential district during Flagstaff's second major building boom.  CULTURAL AFFILIATIONS
ARCHITECTURAL MERIT A sophisticated representative of the Bungalow style.
MAJOR ARCH, FORM/MATERIAL Unique as the first local example of malpais stone construction
in the Bungalow style; of high artistic value.  ENGINEERING/STRUCTURAL
DISTRICT/STREETSCAPE CONTRIBUTION Visually dominant focal point in district.
DISCUSSION AS REQUIRED:
one of the leading mercantile institutions in the city in 1907.
CONTEXT: ISOLATED/RURAL RESIDENTIAL STREET X COMMERCIAL CENTRAL SQUARE
CBD: OTHER:
BIBLIOGRAPHY/SOURCES: SEE SURVEY REPORT BIBLIOGRAPHY
LISTING IN OTHER SURVEYS:
NATIONAL REGISTER STATUS:
LISTED X DETERMINED ELIGIBLE DETERMINED NOT ELIGIBLE NOT EVALUATED
DETERMINED LETUIDEE DETERMINED NOT LETUIDEE NOT EVALUATED
COMMENTS/DEVELOPMENT PLANS/THREATS:
SURVEYOR Woodward SURVEY DATE 1985 DATE FORM COMPLETED 6/85
SURVEYOR Woodward SURVEY DATE 1985 DATE FORM COMPLETED 6/85

IDENTIFICATION Flagstaff Multiple SURVEY AREA NAME: Resource Area	COUNTY: Coconino SURVEY SITE: 5-53 USGS QUAD:
HISTORIC NAME: House	TRS/
ADDRESS/LOCATION: 212 W. Elm	
CITY/TOWN: Flagstaff	<u>Description (contd.)</u>
TAX PARCEL NUMBER: 100-3-2	ROOF TYPE: gable
OWNER: Coss, Mario & Donina	ROOF SHEATHING: asphalt shingles
OWNER ADDRESS: 212 W. Elm	
Flagstaff, AZ 86001	EAVES TREATMENT: exposed rafters
HISTORIC USE: residence	
PRESENT USE: residence	WINDOWS: 1/1 double hung wood - also
BUILDING TYPE: house	in triplets
STYLE: Bungalow	ENTRY: central recessed and at an angle -
CONSTRUCTION DATE: 1916-1935	wood door
ARCHITECT/BUILDER:	PORCHES: projecting with gable roof
INTEGRITY: altered minor	
CONDITION: good	STOREFRONTS: Not Applicable
DESCRIPTION	
STORIES: 2 DIMENSIONS: (1) 35 (w) 35	NOTABLE INTERIOR: Unknown
STRUCTURAL MATERIAL: wood	
	OUTBUILDINGS: garage
FOUNDATION MATERIAL: stone	
	ALTERATIONS: second story windows are
WALL SHEATHING: wood shingles	aluminum sliders
	PHOTOGRAPH
APPLIED ORNAMENT:	PHOTOGRAPHER: Woodward

SKETCH MAP:



ADDITIONAL DESCRIPTION/ANALYSIS (annotated form):
SIGNIFICANCE:  AREAS OF SIGNIFICANCE: COMMERCE COMMUNITY PLANNING ECONOMICS  EXPLORATION/SETTLEMENT X GOVERNMENTAL MILITARY RELIGION SCIENCE  THEATRE TRANSPORTATION TOURISM OTHER(specify)  INDUSTRY ARCHITECTURE X
HISTORIC ASSOCIATIONS (be concise):  PROMINENT OCCUPANT/HISTORIC ASSOCIATION(S)  businessman, Charles W. Isham, assistant cashier for the Arizona Central Bank.  RELATIONSHIP TO LOCAL DEVELOPMENT    Illustrates the continued growth of the residential district during the second and third decades of the CULTURAL AFFILIATIONS  ARCHITECTURAL MERIT   A very good representative of the Bungalow style with variation Craftsman influence in shingle wall construction.  MAJOR ARCH. FORM/MATERIAL   Illustrates popular local use of wood shingles as a wall ENGINEERING/STRUCTURAL material in residential construction.  DISTRICT/STREETSCAPE CONTRIBUTION  DISCUSSION AS REQUIRED:
CONTEXT: ISOLATED/RURAL RESIDENTIAL STREET X COMMERCIAL CENTRAL SQUARE CBD: OTHER:  BIBLIOGRAPHY/SOURCES: SEE SURVEY REPORT BIBLIOGRAPHY
LISTING IN OTHER SURVEYS:  NATIONAL REGISTER STATUS:  LISTED DETERMINED ELIGIBLE DETERMINED NOT ELIGIBLE NOT EVALUATED  COMMENTS/DEVELOPMENT PLANS/THREATS:
SURVEYOR Woodward SURVEY DATE 1985 DATE FORM COMPLETED 6/85

IDENTIFICATION Flagstaff Multiple SURVEY AREA NAME: Resource Area	COUNTY: Coconino SURVEY SITE: 6-4 USGS QUAD:
HISTORIC NAME: E.S. Clark/T.E. Pollack House	T R S / ½ OF THE ½
ADDRESS/LOCATION: 410 N. Leroux	UTM
CITY/TOWN: Flagstaff	Description (contd.)
TAX PARCEL NUMBER: 101-12-3 Sourls, Ah and Alma; Goodwin, Michael OWNER: K. and Joan C. OWNER ADDRESS: Box 6	ROOF TYPE: gable ROOF SHEATHING: asphalt shingles
Tempe, AZ 85251	EAVES TREATMENT: exposed rafters
HISTORIC USE: residence	
PRESENT USE: residence	WINDOWS: 1/1 double hung wood; fixed wood
BUILDING TYPE: house	sash; steel casement
STYLE: Bungalow	ENTRY: offset/recessed - wood door
CONSTRUCTION DATE: 4894	
ARCHITECT/BUILDER: J.A. Wilson, contractor	PORCHES: recessed veranda enclosed with
INTEGRITY: altered major	wood casement windows between piers
CONDITION: good	STOREFRONTS: Not Applicable
DESCRIPTION	
STORIES: 2 DIMENSIONS: (1) 30 (w) 80	NOTABLE INTERIOR: Unknown
STRUCTURAL MATERIAL: brick	
	OUTBUILDINGS: garage
FOUNDATION MATERIAL: stone	
	ALTERATIONS: modified to Bungalow style -
WALL SHEATHING: brick	also second story addition at rear - post
	PHOTOGRAPH
APPLIED ORNAMENT: wood shingles at gable walls	PHOTOGRAPHER:

SKETCH MAP:



. •	•						
IGNIFICANCE	•		•				
REAS OF SIG	NIFICANCE:	COMMERCE	COMMUNITY	PLANNING	_ ECONOMICS_	:	
EXPLORAT	ION/SETTLEME	NT_X GOV	ERNMENTAL	MILITARY_	RELIGION	SCIENCE	
THEATRE_ INDUSTR		TATION_ ITECTUREX	TOURISM	_OTHER(speci	fy)		
ISTORIC ASS	OCIATIONS (b	e concise)	•				
attor	ney E.S. Cla	rk who ser	ved as distr	ict attorney	the residence	County in	1897. (op
•	SHIP TO LOCA AFFILIATION	1.	ENT Illustr	rates the res	idential deve major buildi	elopment of	the distri
ARCHITEC	TURAL MERIT_	A good re	epresentativ	ve of the ada	ptation of an	earlier st	yle with
MAJOR AR	CH. FORM/MAT	ERIAL Illus	style. trates the ι	se of locall	y manufacture	ed brick for	residenti
ENGINEER	ING/STRUCTUR	AL	ruction.				
DISTRICT	/STREETSCAPE	CONTRIBUT	ION				
		ritorial A			09). T.E. Po		
house callocation stockmendirector	r became Ter a. 1909 and n through 19 n in the sta r of the Pho	ritorial A remodeled 29. He was te: Presidents Nation	it to the Bu s one of the dent of the nal Bank and	ingalow style e most influe Arizona Cent	. Pollack re ential busines ral Bank of F ational Bank	esided at the ssmen, banke lagstaff an	nis er and nd a
house callocation stockment director one of stockment of	r became Ter a. 1909 and n through 19 n in the sta r of the Pho	ritorial Aremodeled 29. He waste: Presidenix Nation wool grower	it to the Bus one of the dent of the nal Bank and rs and cattle	ingalow style e most influe Arizona Cent l the First N	e. Pollack restricted business ral Bank of Fational Bank state.	esided at the ssmen, banke lagstaff an	nis er and nd a
house callocation stockmendirector one of CONTEXT: ISC	r became Ter a. 1909 and n through 19 n in the sta r of the Pho the largest  OLATED/RURAL D: OTHER	ritorial Aremodeled 29. He was te: President Nation wool grower RESIDE	it to the Bus one of the dent of the nal Bank and rs and cattle	ingalow style most influe Arizona Cent the First Memen in the	e. Pollack restricted business ral Bank of Fational Bank state.	esided at the samen, banker lagstaff an of Douglas;	nis er and nd a
house callocation stockmendirector one of CONTEXT: ISC	r became Ter a. 1909 and n through 19 n in the sta r of the Pho the largest  OLATED/RURAL D: OTHER	ritorial Aremodeled 29. He was te: President Nation wool grower RESIDE	it to the Bus one of the dent of the nal Bank and rs and cattle	ingalow style most influe Arizona Cent the First Memen in the	e. Pollack restricted business ral Bank of Fational Bank state.	esided at the samen, banker lagstaff an of Douglas;	nis er and nd a
house callocation stockment director one of CONTEXT: ISC	r became Ter a. 1909 and n through 19 n in the sta r of the Pho the largest  OLATED/RURAL D: OTHER	ritorial Aremodeled 29. He waste: President Nation wool growes  RESIDE	it to the Bus one of the dent of the nal Bank and rs and cattle	ingalow style most influe Arizona Cent the First Memen in the	e. Pollack restricted business ral Bank of Fational Bank state.	esided at the samen, banker lagstaff an of Douglas;	nis er and nd a
house callocation stockment director one of stockment of	r became Ter a. 1909 and n through 19 n in the sta r of the Pho the largest  OLATED/RURAL D: OTHER	ritorial Aremodeled : 29. He waste: President Nation wool grower RESIDE:	it to the Bus one of the dent of the nal Bank and rs and cattle	ingalow style most influe Arizona Cent the First Memen in the	e. Pollack restricted business ral Bank of Fational Bank state.	esided at the samen, banker lagstaff an of Douglas;	nis er and nd a
house callocation stockment director one of stockment of	r became Ter a. 1909 and n through 19 n in the sta r of the Pho the largest  OLATED/RURAL  D: OTHER  /SOURCES:  THER SURVEYS ISTER STATUS	ritorial Aremodeled 29. He was te: President Nation wool grower  RESIDE:  SEE SURVE	it to the Bus one of the dent of the nal Bank and rs and cattle ENTIAL STREE	angalow style most influe Arizona Cent the First Nemen in the T_x COMMER	e. Pollack restricted business ral Bank of Fational Bank state.	esided at the samen, banker lagstaff and of Douglas;	nis er and nd a
house callocation stockment director one of stockment of	r became Ter a. 1909 and n through 19 n in the sta r of the Pho the largest  OLATED/RURAL  D: OTHER  /SOURCES:  THER SURVEYS ISTER STATUS	ritorial Aremodeled 29. He waste: President Nation wool growes  RESIDE: LIGIBLE	it to the Bus one of the sone of the dent of the nal Bank and rs and cattle ENTIAL STREE	angalow style most influe Arizona Cent the First Nemen in the T_x COMMER	ential busines ral Bank of F rational Bank state.  CIAL CENT	esided at the samen, banker lagstaff and of Douglas;	nis er and nd a

IDENTIFICATION  SURVEY AREA NAME: Resource Area  HISTORIC NAME: J.H. Lind House  ADDRESS/LOCATION: 418 N. Leroux	COUNTY:Coconino SURVEY SITE: 6-5 USGS QUAD:  T R_ S_ /_ ½ OF THE ½ UTM_
CITY/TOWN: Flagstaff	Description (contd.)
TAX PARCEL NUMBER: 101-12-3	ROOF TYPE: hip
OWNER: Sourls, Ah and Alma; Goodwin, Michael	ROOF SHEATHING: asphalt shingles
OWNER ADDRESS: Box 6	
Tempe, AZ 85251	EAVES TREATMENT: exposed rafters
HISTORIC USE: residence	
PRESENT USE: residence	WINDOWS: 1/1 double hung wood
BUILDING TYPE: house	
STYLE: Bungalow	ENTRY: central - 6 lite wood
CONSTRUCTION DATE: 1892-1895	door
ARCHITECT/BUILDER:	PORCHES: shed roof veranda
INTEGRITY: altered minor	
CONDITION: fair	STOREFRONTS: Not Applicable
DESCRIPTION	
STORIES: 1 DIMENSIONS: (1) 30(w) 40	NOTABLE INTERIOR: <u>Unknown</u>
STRUCTURAL MATERIAL: wood	
I	OUTBUILDINGS:
FOUNDATION MATERIAL: unknown	
	ALTERATIONS: stylistic modifications to
WALL SHEATHING: clapboard/wood shingles/	
	PHOTOGRAPH
APPLIED ORNAMENT:	PHOTOGRAPHER: Hoodward

SKETCH MAP:



ADDITIONAL DESCRIPTION/ANALYSIS (annotated form):
The second secon
SIGNIFICANCE:
AREAS OF SIGNIFICANCE: COMMERCE COMMUNITY PLANNING ECONOMICS
EXPLORATION/SETTLEMENT_X GOVERNMENTAL MILITARY RELIGION SCIENCE
THEATRETRANSPORTATIONTOURISMOTHER(specify)
INDUSTRY ARCHITECTURE X
HISTORIC ASSOCIATIONS (be concise):
PROMINENT OCCUPANT/HISTORIC ASSOCIATION(S) Built as residence of 19th century
Flagstaff businessman J.H. Lind. Occupied in 1929 by J.B. Duerson, corporate
secretary of the Campbell Francis Sheep Co.  RELATIONSHIP TO LOCAL DEVELOPMENT Illustrates the residential development of the district during Flagstaff's first major building boom.  CULTURAL AFFILIATIONS
ARCHITECTURAL MERIT A good representative of the Neo-Colonial style adapted to the
MAJOR ARCH. FORM/MATERIAL Illustrates the popular local use of clapboard and woods shingle
ENGINEERING/STRUCTURAL on walls in residential construction.
DISTRICT/STREETSCAPE CONTRIBUTION
DISCUSSION AS REQUIRED:
CONTEXT: ISOLATED/RURAL RESIDENTIAL STREET COMMERCIAL CENTRAL SQUARE CBD: OTHER:
BIBLIOGRAPHY/SOURCES: SEE SURVEY REPORT BIBLIOGRAPHY
SEE SURVEI REPORT BIBLIOGRAPHI
LISTING IN OTHER SURVEYS:
NATIONAL REGISTER STATUS:
LISTED DETERMINED ELIGIBLE DETERMINED NOT ELIGIBLE NOT EVALUATED
COMMENTS/DEVELOPMENT PLANS/THREATS:
SURVEYOR SURVEY DATE DATE FORM COMPLETED 6/85

IDENTIFICATION Flagstaff Multiple SURVEY AREA NAME: Resource Area	COUNTY: Coconino SURVEY SITE: 6-6 USGS QUAD:
HISTORIC NAME: Wilson House	T R S / ½ OF THE ½
ADDRESS/LOCATION: 422 N. Leroux	UTM
CITY/TOWN: Flagstaff	Description (contd.)
TAX PARCEL NUMBER: 101-12-5	ROOF TYPE: gable
OWNER: Goodwin, Michael and Kemper AIA	ROOF SHEATHING: asphalt shingles
OWNER ADDRESS: 413 N. San Fransico	
Flagstaff, AZ 86001	EAVES TREATMENT: exposed rafters
HISTORIC USE: residence	
PRESENT USE: residence	WINDOWS: 12/1 double hung wood; fixed
BUILDING TYPE: house	sash; wood casement
STYLE: Bungalow	ENTRY: central - unknown door type
CONSTRUCTION DATE: 1908	
ARCHITECT/BUILDER:	PORCHES: enclosed recessed veranda
INTEGRITY: altered minor	with paired wood columns
CONDITION: good	STOREFRONTS: Not Applicable
DESCRIPTION	
STORIES: $1\frac{1}{2}$ DIMENSIONS: $(1)^{30}$ (w) $40$	NOTABLE INTERIOR: <u>Unknown</u>
STRUCTURAL MATERIAL: unknown	
	OUTBUILDINGS: garage
FOUNDATION MATERIAL: unknown	
	ALTERATIONS: dormer added on south roof
WALL SHEATHING: aluminum siding	slope
	PHOTOGRAPH
APPLIED ORNAMENT:	PHOTOGRAPHER:

SKETCH MAP:



SIGNIFICANCE:	
AREAS OF SIGNIFICANCE: COMMERCE COMMUNIT	Y PLANNING ECONOMICS
	MILITARY RELIGION SCIENCE
<del></del>	OTHER(specify)
INDUSTRY ARCHITECTURE X	
HISTORIC ASSOCIATIONS (be concise):	
PROMINENT OCCUPANT/HISTORIC ASSOCIATION(S	Built as the residence ofWilson.
CULTURAL AFFILIATIONS during	rates the expansion of the residential district Flagstaff's second major building boom.
ARCHITECTURAL MERIT A good representati	ve of the Bungalow style.
MAJOR ARCH. FORM/MATERIAL Illustrates stone in arc	the popular use of locally available malpais
DISTRICT/STREETSCAPE CONTRIBUTION	
DISCUSSION AS REQUIRED:	,
· · · · · · · · · · · · · · · · · · ·	
CONTEXT: ISOLATED/RURAL RESIDENTIAL STRE CBD: OTHER:	ET COMMERCIAL CENTRAL SQUARE
BIBLIOGRAPHY/SOURCES: SEE CHRYST REPORT RE	
SEE SURVEY REPORT BI	BLIOGRAPHY
	·
ISTING IN OTHER SURVEYS:	
NATIONAL REGISTER STATUS:	
_ISTED DETERMINED ELIGIBLE DETERMIN	ED NOT ELIGIBLE NOT EVALUATED
COMMENTS/DEVELOPMENT PLANS/THREATS:	

MINIZONI SIMI E MISTORIO	THOI BILL I TIVE DIVIORE
IDENTIFICATION Flagstaff Multiple SURVEY AREA NAME: Resource Area	COUNTY: Coconino SURVEY SITE: 6-7 USGS QUAD: Flagstaff
HISTORIC NAME:	T R S / ¼ OF THE ¼
ADDRESS/LOCATION: 504 N. Leroux	UTM
CITY/TOWN: Flagstaff	Description (contd.)
TAX PARCEL NUMBER: 101-9-3A	ROOF TYPE: truncated hip
OWNER: Unitarian Universalist Fellowship	ROOF SHEATHING: asphalt
OWNER ADDRESS: Box 1151	
Flagstaff, AZ 86002	EAVES TREATMENT: box cornice
HISTORIC USE: residence	
PRESENT USE: residence	WINDOWS: wood frame 1/1 DH
BUILDING TYPE: house	
	ENTRY: single wood door, plain frame
CONSTRUCTION DATE: ca. 1901-1910	
ARCHITECT/BUILDER:	PORCHES: original porch now enclosed
INTEGRITY: minor alterations	
CONDITION:	STOREFRONTS: N/A
DESCRIPTION	
STORIES: 12 DIMENSIONS: (1) 30 (w) 30	NOTABLE INTERIOR: unknown
STRUCTURAL MATERIAL: wood frame	
	OUTBUILDINGS:
FOUNDATION MATERIAL: stone	<u> </u>
	ALTERATIONS: stuccoing
WALL SHEATHING: stucco	
	PHOTOGRAPH
APPLIED ORNAMENT: (removed)	PHOTOGRAPHER: Jim Woodward
	DATE: CASE VIFM. NE
SKETCH MAP:	

ADDITIONAL DESCRIPTION/ANALYSIS (annotated form):
CTOUTETOANOE
SIGNIFICANCE:
AREAS OF SIGNIFICANCE: COMMERCE COMMUNITY PLANNING ECONOMICS  EXPLORATION/SETTLEMENT GOVERNMENTAL MILITARY RELIGION SCIENCE
THEATRE TRANSPORTATION TOURISM_X_OTHER(specify)_architecture
THEN THE TOOK IS IN A TOOK IS IN A THEN SPECT TO A TENTE CENTER OF THE TOOK IS IN A
HISTORIC ASSOCIATIONS (be concise):
PROMINENT OCCUPANT/HISTORIC ASSOCIATION(S)
DELATIONICUID TO LOCAL DEVELOPMENT
RELATIONSHIP TO LOCAL DEVELOPMENT <u>Built in Flagstaff's first major development period</u> .  CULTURAL AFFILIATIONS
ARCHITECTURAL MERIT Rare example of Queen Anne style and form.
MAJOR ARCH. FORM/MATERIAL
ENGINEERING/STRUCTURAL_
DISTRICT/STREETSCAPE CONTRIBUTION
DISCUSSION AS REQUIRED:
Only major example of traditional Queen Anne form in Flagstaff. Stylistically
earlier than majority of other properties in district.
CONTEXT: ISOLATED/RURAL RESIDENTIAL STREET X COMMERCIAL CENTRAL SQUARE
CBD:OTHER:
BIBLIOGRAPHY/SOURCES:
LISTING IN OTHER SURVEYS:
NATIONAL REGISTER STATUS:
LISTED DETERMINED ELIGIBLE DETERMINED NOT ELIGIBLE NOT EVALUATED
COMMENTS/DEVELOPMENT PLANS/THREATS:
SURVEYOR R. Brevoort SURVEY DATE 1985 DATE FORM COMPLETED 2/86


IDENTIFICATION	COUNTY: Coconino SURVEY SITE: 6-11
IDENTIFICATION Flagstaff Multiple SURVEY AREA NAME: Resource Area	USGS QUAD:
HISTORIC NAME: House	T R S / ¼ OF THE ¼
ADDRESS/LOCATION: 413 N. Agassiz	UTM
CITY/TOWN: Flagstaff	Description (contd.)
TAX PARCEL NUMBER: 101-11-19	ROOF TYPE: gable
OWNER: Rhodes, Florence J.	ROOF SHEATHING: Spanish tile
OWNER ADDRESS: Route 3, Box 212	
Cottonwood, AZ 86326	EAVES TREATMENT: exposed rafters
HISTORIC USE: residence	
PRESENT USE: residence	WINDOWS: fixed sash; wood casement
BUILDING TYPE: house	
STYLE: Spanish Mission	ENTRY: pyramidal roof entry tower with
CONSTRUCTION DATE: 1916-1935	arches
ARCHITECT/BUILDER:	PORCHES:
INTEGRITY: unaltered	
CONDITION: good	STOREFRONTS: Not Applicable
DESCRIPTION	
STORIES: 1 DIMENSIONS: (1) 35 (w) 45	NOTABLE INTERIOR: Unknown
STRUCTURAL MATERIAL: CMU	
	OUTBUILDINGS: garage
FOUNDATION MATERIAL: concrete	
	ALTERATIONS:
WALL SHEATHING: stucco	
	PHOTOGRAPH
APPLIED ORNAMENT:	PHOTOGRAPHER: Woodward

SKETCH MAP:



SIGNIF	ICANCE:
	OF SIGNIFICANCE: COMMERCE COMMUNITY PLANNING ECONOMICS
EX	PLORATION/SETTLEMENT X GOVERNMENTAL MILITARY RELIGION SCIENCE
	EATRE TRANSPORTATION TOURISM OTHER(specify)  ARCHITECTURE X
	IC ASSOCIATIONS (be concise):
PK	OMINENT OCCUPANT/HISTORIC ASSOCIATION(S)
CII	LATIONSHIP TO LOCAL DEVELOPMENT Illustrates the continued growth of the district near the end of the historic period.
AR	CHITECTURAL MERIT  Unusual local representative of the Spanish Colonial or Spanion April Form/Material  Mission style in Flagstaff.
MA	JOR ARCH. FORM/MATERIAL Mission style in Flagstaff.
EN	GINEERING/STRUCTURAL_
DI	STRICT/STREETSCAPE CONTRIBUTION
, DI	SCUSSION AS REQUIRED:
	socotion no negotites.
	SOUDSTON NO NEQUINED!
CONTEX	T: ISOLATED/RURAL RESIDENTIAL STREET_ X_ COMMERCIAL CENTRAL SQUARE
CONTEX	
	T: ISOLATED/RURAL RESIDENTIAL STREETX_ COMMERCIAL CENTRAL SQUARE CBD: OTHER:
	T: ISOLATED/RURAL RESIDENTIAL STREET_ X_ COMMERCIAL CENTRAL SQUARE
	T: ISOLATED/RURAL RESIDENTIAL STREETX_ COMMERCIAL CENTRAL SQUARE CBD: OTHER:
	T: ISOLATED/RURAL RESIDENTIAL STREETX_ COMMERCIAL CENTRAL SQUARE CBD: OTHER:
BIBLIO	T: ISOLATED/RURAL RESIDENTIAL STREET_ x_ COMMERCIAL CENTRAL SQUARE CBD: OTHER: GRAPHY/SOURCES: SEE SURVEY REPORT BIBLIOGRAPHY
BIBLIO	T: ISOLATED/RURAL RESIDENTIAL STREETx_ COMMERCIAL CENTRAL SQUARE CBD: OTHER: GRAPHY/SOURCES: SEE SURVEY REPORT BIBLIOGRAPHY  GIN OTHER SURVEYS:
BIBLIO LISTIN	T: ISOLATED/RURAL RESIDENTIAL STREET_ x COMMERCIAL CENTRAL SQUARE  CBD: OTHER:  GRAPHY/SOURCES: SEE SURVEY REPORT BIBLIOGRAPHY  GIN OTHER SURVEYS:  AL REGISTER STATUS:
BIBLIO LISTIN	T: ISOLATED/RURAL RESIDENTIAL STREETx_ COMMERCIAL CENTRAL SQUARE CBD: OTHER: GRAPHY/SOURCES: SEE SURVEY REPORT BIBLIOGRAPHY  GIN OTHER SURVEYS:
ISTIN NATION	T: ISOLATED/RURAL RESIDENTIAL STREET_ x COMMERCIAL CENTRAL SQUARE CBD: OTHER: GRAPHY/SOURCES: SEE SURVEY REPORT BIBLIOGRAPHY  GIN OTHER SURVEYS: AL REGISTER STATUS: DETERMINED ELIGIBLE DETERMINED NOT ELIGIBLE NOT EVALUATED
BIBLIO LISTIN NATION LISTED	T: ISOLATED/RURAL RESIDENTIAL STREET_ x COMMERCIAL CENTRAL SQUARE  CBD: OTHER:  GRAPHY/SOURCES: SEE SURVEY REPORT BIBLIOGRAPHY  GIN OTHER SURVEYS:  AL REGISTER STATUS:
LISTIN NATION LISTED	T: ISOLATED/RURAL RESIDENTIAL STREET_ x COMMERCIAL CENTRAL SQUARE CBD: OTHER: GRAPHY/SOURCES: SEE SURVEY REPORT BIBLIOGRAPHY  GIN OTHER SURVEYS: AL REGISTER STATUS: DETERMINED ELIGIBLE DETERMINED NOT ELIGIBLE NOT EVALUATED


IDENTIFICATION Flagstaff Multiple SURVEY AREA NAME: Resource Area	COUNTY: Coconino SURVEY SITE: 6-12 USGS QUAD:		
HISTORIC NAME. P.J. Moran House	T R S / ¼ OF THE _ ¼		
ADDRESS/LOCATION: 201 E. Elm	UTM		
CITY/TOWN: Flagstaff	Description (contd.)		
TAX PARCEL NUMBER: 101-11-7	ROOF TYPE: gable		
OWNER: Wood, John & Anita	ROOF SHEATHING: <u>asbestos tile</u>		
OWNER ADDRESS: 201 E. Elm			
Flagstaff, AZ 86001	EAVES TREATMENT: exposed rafters		
HISTORIC USE: residence			
PRESENT USE: residence	WINDOWS: multi-lite/l double hung wood;		
BUILDING TYPE: house	arcadia at second level		
STYLE: Bungalow	ENTRY: offset/recessed - non-original		
CONSTRUCTION DATE: 1914	wood door		
ARCHITECT/BUILDER:	PORCHES: wraparound with ballustrade		
INTEGRITY: altered minor	and wood deck		
CONDITION: good	STOREFRONTS: Not Applicable		
DESCRIPTION			
STORIES: $1\frac{1}{2}$ DIMENSIONS: (1) $30$ (w) $50$	NOTABLE INTERIOR: Unknown		
STRUCTURAL MATERIAL: wood			
	OUTBUILDINGS: garage		
FOUNDATION MATERIAL: unknown			
	ALTERATIONS: garage addition to east		
WALL SHEATHING: asbestos tile			
	PHOTOGRAPH		
APPLIED ORNAMENT:	PHOTOGRAPHER: Woodward		
SKETCH MAP:			



ADDITIONAL DESCRIPTION/ANALYSIS (annotated form):
e de la proposition de la proposition de la company de La company de la company de
SIGNIFICANCE:
AREAS OF SIGNIFICANCE: COMMERCE COMMUNITY PLANNING ECONOMICS
EXPLORATION/SETTLEMENT <sup>X</sup> GOVERNMENTAL MILITARY RELIGION SCIENCE
THEATRE TRANSPORTATION TOURISM OTHER(specify) INDUSTRY ARCHITECTURE X
HISTORIC ASSOCIATIONS (be concise):
PROMINENT OCCUPANT/HISTORIC ASSOCIATION(S)  Built as the residence of P.J. Moran,  The diag Company
credit manager for Babbitt Brothers Trading Company. en
RELATIONSHIP TO LOCAL DEVELOPMENT Illustrates the expansion of the residential district during Flagstaff's second major building boom.  CULTURAL AFFILIATIONS
ARCHITECTURAL MERIT A sophisticated representative of the large Bungalow style.
MAJOR ARCH. FORM/MATERIAL Illustrates popular use of locally available malpais stone residential architectural detailing.
DISTRICT/STREETSCAPE CONTRIBUTION
DISCUSSION AS REQUIRED:
CONTEXT: ISOLATED/RURAL RESIDENTIAL STREETX COMMERCIAL CENTRAL SQUARE CBD: OTHER:
BIBLIOGRAPHY/SOURCES: SEE SURVEY REPORT BIBLIOGRAPHY
LISTING IN OTHER SURVEYS:
NATIONAL REGISTER STATUS:
LISTED DETERMINED ELIGIBLE DETERMINED NOT ELIGIBLE NOT EVALUATED
COMMENTS/DEVELOPMENT PLANS/THREATS:
SURVEYOR Woodward SURVEY DATE 1985 DATE FORM COMPLETED 6/85

IDENTIFICATION Flagstaff Multiple	COUNTY: Coconino SURVEY SITE:6_13
SURVEY AREA NAME: Resource Area	USGS QUAD:
HISTORIC NAME: John Zaluha House	TRS/_ ¼ OF THE ¼
ADDRESS/LOCATION: 211 E. Elm 2/	UTM
CITY/TOWN: Flagstaff	Description (contd.)
TAX PARCEL NUMBER: 101-11-6	ROOF TYPE: gable
OWNER: Babbitt, James E. & Helene	ROOF SHEATHING: asphalt shingles
OWNER ADDRESS: 211 E. Elm	
Flagstaff, AZ 86001	EAVES TREATMENT: exposed rafters
HISTORIC USE: residence	
PRESENT USE: residence	WINDOWS: 1/1; multi-lite/1 double hung
BUILDING TYPE: house	wood
STYLE: Bungalow	ENTRY: central/recessed - 5 lite original
CONSTRUCTION DATE: cai, 1914-1916	wood door
ARCHITECT/BUILDER:	PORCHES: recessed veranda supported by
INTEGRITY: altered minor	stone/wood piers - infilled w/ fixed glas
CONDITION: good	STOREFRONTS: Not Applicable
DESCRIPTION	
STORIES: $1\frac{1}{2}$ DIMENSIONS: (1) $33$ (w) $70$	NOTABLE INTERIOR: Unknown
STRUCTURAL MATERIAL: wood	
	OUTBUILDINGS: garage
FOUNDATION MATERIAL: stone	
	ALTERATIONS: addition to rear
WALL SHEATHING: clapboard	
i de la companya de	PHOTOGRAPH
APPLIED ORNAMENT: wood shingles at dormer	PHOTOGRAPHER: Woodward
walls	
SKETCH MAP:	

Continue



ADDITIONAL DESCRIPTION/ANALYSIS (annotated form):
and the second of
SIGNIFICANCE:
AREAS OF SIGNIFICANCE: COMMERCE COMMUNITY PLANNING ECONOMICS
EXPLORATION/SETTLEMENT X GOVERNMENTAL MILITARY RELIGION SCIENCE
THEATRE TRANSPORTATION TOURISM OTHER(specify)
INDUSTRY ARCHITECTURE X
HISTORIC ASSOCIATIONS (be concise):
PROMINENT OCCUPANT/HISTORIC ASSOCIATION(S)  Built as the residence of Flagstaff businessman John Zaluha.
RELATIONSHIP TO LOCAL DEVELOPMENT <u>Illustrates the expansion of the residential district</u> CULTURAL AFFILIATIONS  during Flagstaff's second major building boom.
ARCHITECTURAL MERIT A sophisticated representative of the large Bungalow style.
MAJOR ARCH. FORM/MATERIAL Illustrates the popular local use of stone and wood in
ENGINEERING/STRUCTURAL residential construction.
DISTRICT/STREETSCAPE CONTRIBUTION
DISCUSSION AS REQUIRED:
CONTEXT. ISOLATED /DUDAL DESIDENTIAL STREET COMMEDICAL CONTRAL CONTRAL
CONTEXT: ISOLATED/RURAL RESIDENTIAL STREET_X COMMERCIAL CENTRAL SQUARE CBD:OTHER:
COD. UTIEN.
RIBLINGRAPHY/SOURCES.
BIBLIOGRAPHY/SOURCES: SEE SURVEY REPORT BIBLIOGRAPHY
LISTING IN OTHER SURVEYS:
NATIONAL REGISTER STATUS:
LISTED DETERMINED ELIGIBLE DETERMINED NOT ELIGIBLE NOT EVALUATED
PETOTED DETENDITUED ELIGIBLE NOT ELIGIBLE NOT EVALUATED
COMMENTS/DEVELOPMENT PLANS/THREATS:
CONTINUED DEVELORMENT FERMS/ FINERIS.
CURVEYOR
SURVEYOR Woodward SURVEY DATE 1985 DATE FORM COMPLETED 6/85

# "HISTORIC BUILDING FORM" ARIZONA STATE HISTORIC PROPERTY INVENTORY

IDENTIFICATION Flagstaff Multiple SURVEY AREA NAME: Resource Area	COUNTY: Coconino SURVEY SITE: 6-14 USGS QUAD:				
HISTORIC NAME: House	TRS/¼ OF THE¼				
ADDRESS/LOCATION: 402 N. Verde	UTM				
CITY/TOWN: Flagstaff	Description (contd.)				
TAX PARCEL NUMBER: 101-11-5	ROOF TYPE: gable				
OWNER: Rich, Danny L.	ROOF SHEATHING: asphalt shingles				
OWNER ADDRESS: 800 E. Hilltop Dr.					
Flagstaff, AZ 86001	EAVES TREATMENT: exposed rafters				
HISTORIC USE: residence					
PRESENT USE: residence	WINDOWS: 1/1 double hung wood				
BUILDING TYPE: house					
STYLE: Bungalow	ENTRY: offset - wood door				
CONSTRUCTION DATE: 1916-1935					
ARCHITECT/BUILDER:	PORCHES: offset - projecting gable				
INTEGRITY: altered minor	roofed entry porch				
CONDITION: good	STOREFRONTS: Not Applicable				
DESCRIPTION					
STORIES: $1\frac{1}{2}$ DIMENSIONS: (1) 30(w) 30	NOTABLE INTERIOR: Unknown				
STRUCTURAL MATERIAL: wood					
	OUTBUILDINGS: garage				
FOUNDATION MATERIAL: stone					
	ALTERATIONS: small addition to north				
WALL SHEATHING: asbestos tile					
	PHOTOGRAPH				
APPLIED ORNAMENT:	PHOTOGRAPHER: Woodward				
SKETCH MAP:					
See Attached					
Survey Map					
The second secon					

	CRIPTION/ANALYSIS (80		•		•
		er i generalis de la companya de la		•	
SIGNIFICANCE:	•	•			
	FICANCE: COMMERCE				
	N/SETTLEMENT_X GOVE				
THEATRE INDUSTRY	TRANSPORTATION ARCHITECTURE X	TOURISM	OTHER(specif	fy)	
HISTORIC ASSOC	IATIONS (be concise):	ŧ			
PROMINENT (	OCCUPANT/HISTORIC ASS	SOCIATION(S)			
RELATIONSH second and CULTURAL A	IP TO LOCAL DEVELOPME I third decades of th FFILIATIONS	NT Illust e 20th cent	rates continuury.	ued growth of	the district during
	RAL MERIT A good				
MAJOR ARCH	FORM/MATERIAL				
DISTRICT/S	TREETSCAPE CONTRIBUTI				
DISCUSSION	AS REQUIRED:				
·					
	•				
	•				
			· · · · · · · · · · · · · · · · · · ·		
CONTEXT: ISOLA	ATED/RURAL RESIDE	NTIAL STREE	T_X COMMERC	CIAL CENTRA	AL SQUARE
CBD:_	OTHER:				
BIBLIOGRAPHY/SO	OURCES: SEE SURVEY	REPORT BIB	LIOGRAPHY		
÷				-	
	• • •				
	• .				
LISTING IN OTHE	FR SURVEYS.				
NATIONAL REGIST	•	<del></del>	<del></del>		
	FERMINED ELIGIBLE	DETERMINE	NOT FLIGIRE	F NOT FV	AI IIATEN
		. DETERMINE	o nor Ecialde	NOT EV	120ATED
COMMENTS/DEVELO	OPMENT PLANS/THREATS:				
	-				•
SURVEYOR Woo	odward SURV	EY DATE	1985	DATE FORM COM	PLETED 6/85
l				romi odili	

IDENTIFICATION Flagstaff Multiple	COUNTY: Coconino SURVEY SITE: 6-15
SURVEY AREA NAME: Resource Area	USGS QUAD:
HISTORIC NAME: House	T R S /_ ¼ OF THE ¼
ADDRESS/LOCATION: 4 N. Verde	UTM
CITY/TOWN: Flagstaff	Description (contd.)
TAX PARCEL NUMBER: 101-11-5	ROOF TYPE: gable
OWNER: Rich, Danny L.	ROOF SHEATHING: asphalt shingles
OWNER ADDRESS: 800 E. Hilltop Dr.	
Flagstaff, AZ 86001	EAVES TREATMENT: exposed rafters
HISTORIC USE: residence	
PRESENT USE: residence	WINDOWS: 1/1 double hung wood
BUILDING TYPE: house	
STYLE: Bungalow	ENTRY: central - wood door
CONSTRUCTION DATE: 1916-1935	· · · · · · · · · · · · · · · · · · ·
ARCHITECT/BUILDER:	PORCHES:
INTEGRITY: altered minor	
CONDITION: good	STOREFRONTS: Not Applicable
DESCRIPTION	
STORIES: 1 DIMENSIONS: (1) 22 (w) 30	NOTABLE INTERIOR: Unknown
STRUCTURAL MATERIAL: wood	
	OUTBUILDINGS:
FOUNDATION MATERIAL: stone	
	ALTERATIONS:
WALL SHEATHING: shiplap	
	PHOTOGRAPH
APPLIED ORNAMENT:	PHOTOGRAPHER:
SKETCH MAP:	
See Attached	
Survey Map	
A CONTROL OF A CON	
and the second of the second o	

ADDITIONAL DESCRIPTION/ANALYSIS (annotated form):
and the second of the second for the second of the second
SIGNIFICANCE:
AREAS OF SIGNIFICANCE: COMMERCE COMMUNITY PLANNING ECONOMICS
EXPLORATION/SETTLEMENT_X GOVERNMENTAL MILITARY RELIGION SCIENCE
THEATRETRANSPORTATIONTOURISMOTHER(specify)
INDUSTRY ARCHITECTURE X
HISTORIC ASSOCIATIONS (be concise):
PROMINENT OCCUPANT/HISTORIC ASSOCIATION(S)
RELATIONSHIP TO LOCAL DEVELOPMENT Illustrates the continued residential development of the district during the second and third decades of the 20th century. CULTURAL AFFILIATIONS
ARCHITECTURAL MERIT A good representative of the Bungalow Style Cottage.
MAJOR ARCH. FORM/MATERIAL
ENGINEER ING/STRUCTURAL
DISTRICT/STREETSCAPE CONTRIBUTION
DISCUSSION AS REQUIRED:
CONTEXT: ISOLATED/RURAL RESIDENTIAL STREET_X COMMERCIAL CENTRAL SQUARE_
CBD: OTHER:
BIBLIOGRAPHY/SOURCES: SEE SURVEY REPORT BIBLIOGRAPHY
LISTING IN OTHER SURVEYS:
NATIONAL REGISTER STATUS:
LISTED DETERMINED ELIGIBLE DETERMINED NOT ELIGIBLE NOT EVALUATED
COMMENTS/DEVELOPMENT PLANS/THREATS:
SURVEYOR Woodward SURVEY DATE 1985 DATE FORM COMPLETED 6/85

IDENTIFICATION Flagstaff Multiple SURVEY AREA NAME: Resource Area	COUNTY: Coconino SURVEY SITE: 6-16 USGS QUAD:
HISTORIC NAME: House	T R S / ½ OF THE ½
ADDRESS/LOCATION: 6 N. Verde	UTM
CITY/TOWN: Flagstaff	Description (contd.)
TAX PARCEL NUMBER: 101-11-3	ROOF TYPE: gable
OWNER: Brinton, Weldon & Ida	ROOF SHEATHING: asphalt shingles
OWNER ADDRESS: 6 Hillside	
Flagstaff, AZ 86001	EAVES TREATMENT: exposed rafters
HISTORIC USE: residence	
PRESENT USE: residence	WINDOWS: leaded glass/1 double hung wood;
BUILDING TYPE: house	also 1/1 double hung; also wood fixed sash
STYLE: Bungalow	ENTRY: offset - wood door
CONSTRUCTION DATE: 1916-1935	
ARCHITECT/BUILDER:	PORCHES: offset - projecting gable
INTEGRITY: altered minor	roofed porch
CONDITION: good	STOREFRONTS: Not Applicable
DESCRIPTION	
STORIES: 1 DIMENSIONS: (1) 30 (w) 50	NOTABLE INTERIOR: Unknown
STRUCTURAL MATERIAL: wood	
	OUTBUILDINGS: garage
FOUNDATION MATERIAL: concrete	
	ALTERATIONS:
WALL SHEATHING: clapboard	
	PHOTOGRAPH
APPLIED ORNAMENT:	PHOTOGRAPHER: Woodward
SKETCH MAP:	
See Attached	
Survey Map	
and the second s	
State	

ADDITIONAL DESCRIPTION/ANALYSIS (annotated form):
CTONTETCANCE.
SIGNIFICANCE:
AREAS OF SIGNIFICANCE: COMMERCE COMMUNITY PLANNING ECONOMICS
EXPLORATION/SETTLEMENT X GOVERNMENTAL MILITARY RELIGION SCIENCE
THEATRE TRANSPORTATION TOURISM OTHER(specify) ARCHITECTURE X
HISTORIC ASSOCIATIONS (be concise):
PROMINENT OCCUPANT/HISTORIC ASSOCIATION(S)
RELATIONSHIP TO LOCAL DEVELOPMENT Illustrates the continued development of the district during the period from 1916-1935.
CULTURAL AFFILIATIONS
ARCHITECTURAL MERIT A good representative of the Bungalow style.
MAJOR ARCH. FORM/MATERIAL Illustrates popular local use of clapboard siding in wood
ENGINEERING/STRUCTURAL
DISTRICT/STREETSCAPE CONTRIBUTION
DISCUSSION AS REQUIRED:
CONTEXT: ISOLATED/RURAL RESIDENTIAL STREET_X COMMERCIAL CENTRAL SQUARE
CBD:OTHER:
BIBLIOGRAPHY/SOURCES: SEE SURVEY REPORT BIBLIOGRAPHY
LISTING IN OTHER SURVEYS:
NATIONAL REGISTER STATUS:
LISTED DETERMINED ELIGIBLE DETERMINED NOT ELIGIBLE NOT EVALUATED
COMMENTS/DEVELOPMENT PLANS/THREATS:
SURVEYOR Woodward SURVEY DATE 1985 DATE FORM COMPLETED 6/85
SURVEYOR Woodward SURVEY DATE 1985 DATE FORM COMPLETED 6/85

ARIZONA STATE HISTORIC	I ROLERT I III VENTORI
IDENTIFICATION Flagstaff Multiple SURVEY AREA NAME: Resource Area	COUNTY: Coconino SURVEY SITE: 6-17 USGS QUAD:
HISTORIC NAME: House	T R S / ½ OF THE ½
ADDRESS/LOCATION: 12 N. Verde	UTM
CITY/TOWN: Flagstaff	Description (contd.)
TAX PARCEL NUMBER: 101-11-2	ROOF TYPE: gable
OWNER: Raudebaugh, Eleanor	
OWNER ADDRESS: 12 Hillside	
Flagstaff, AZ 86001	EAVES TREATMENT: exposed rafters
HISTORIC USE: residence	
PRESENT USE: residence	WINDOWS: 1/1 double hung wood; fixed sash
BUILDING TYPE: house	
STYLE: Bungalow	ENTRY: central - 1 lite/3 panel original
CONSTRUCTION DATE: 1916-1935	wood door
ARCHITECT/BUILDER:	PORCHES: recessed veranda
INTEGRITY: altered minor	
CONDITION: good	STOREFRONTS: Not Applicable
DESCRIPTION	
STORIES: 1 DIMENSIONS: (1) 25 (w)35	NOTABLE INTERIOR: Unknown
STRUCTURAL MATERIAL: wood	
	OUTBUILDINGS: garage
FOUNDATION MATERIAL: stone	
	ALTERATIONS:
WALL SHEATHING: clapboard	
	PHOTOGRAPH
APPLIED ORNAMENT:	PHOTOGRAPHER: Woodward
SKETCH MAP:	
See Attached Survey Map	

SIGNIFICANCE:				
AREAS OF SIGNIFICANCE:	<del></del>		<del></del>	-
	MENT_X GOVERNMENTAL_			-
THEATRE TRANSPO	ORTATION TOURISM HITECTURE X	UIHER(specify)		-
HISTORIC ASSOCIATIONS (	(be concise):			
PROMINENT OCCUPANT/	HISTORIC ASSOCIATION(	S)		-
RELATIONSHIP TO LOC the second and thir CULTURAL AFFILIATIO	CAL DEVELOPMENT Illus rd decades of the 20th DNS	trates the contin	ued growth of the district o	lurir
ARCHITECTURAL MERIT	A good represen	tative of the Bun	galow style.	_
MAJOR ARCH. FORM/MA ENGINEERING/STRUCTU	residential co	he popular local	use of clapboard siding in	-
DISTRICT/STREETSCAP				-
DISCUSSION AS REQUI	IRED:			
	•			
CONTEXT: ISOLATED/RURA CBD: OTHE		EET <u>X</u> COMMERCIA	L CENTRAL SQUARE	
	CEE CUDUES DEDORM D	TRI TOCK A DUNI		4
BIBLIOGRAPHY/SOURCES:	SEE SURVEY REPORT B	IBLIOGRAPHY		
•	•			
LISTING IN OTHER SURVEY	'S:			
NATIONAL REGISTER STATU	IS:			
LISTED DETERMINED	ELIGIBLE DETERMI	NED NOT ELIGIBLE_	NOT EVALUATED	-
COMMENTS/DEVELOPMENT PL	ANS/THREATS:			
		<b>g</b>		1

ARIZONA STATE HISTORIC	JIKOLEKI I IIVENI OKI
IDENTIFICATION Flagstaff Multiple Resource Area	COUNTY: Coconino SURVEY SITE: 6-18 USGS QUAD:
HISTORIC NAME: House	T R S /_ ¼ OF THE ¼
	UTM
ADDRESS/LOCATION: 22 N. Verde CITY/TOWN: Flagstaff	Description (contd.)
TAX PARCEL NUMBER: 101-11-1	ROOF TYPE: hip
OWNER: Hazelhurst, George & Edithia	
OWNER ADDRESS: 22 Hillside	
Flagstaff, AZ 86001	EAVES TREATMENT: exposed rafters
HISTORIC USE: residence	
PRESENT USE: residence	WINDOWS: 1/1 double hung wood; fixed sash
BUILDING TYPE: house	
STYLE: Bungalow	ENTRY: offset/recessed - wood door
CONSTRUCTION DATE: 1916-1935	
ARCHITECT/BUILDER:	PORCHES: projecting gable roofed entry
INTEGRITY: altered minor	porch
CONDITION: good	STOREFRONTS: Not Applicable
DESCRIPTION	
STORIES: 1 DIMENSIONS: (1) 25 (w) 35	NOTARI F INTERIOR · Unknown
STRUCTURAL MATERIAL: wood	NOTABLE INTERIOR.
STRUCTURAL PIATERIAL.	OUTBUILDINGS: garage
FOUNDATION MATERIAL: stone	
TOURDATION THATERIAL.	ALTERATIONS:
WALL SHEATHING: wood shingles /clapboard	_ ALTERATIONS.
WALL SHEATHING. WOOD SHINGTES / CLAPBOATO	PHOTOGRAPH
APPLIED ORNAMENT:	PHOTOGRAPHER: Woodward
APPLIED URNAMENT:	PHOTOGRAPHER:
CVETCU MAD.	
SKETCH MAP:	
See Attached	
Survey Map	
	The state of the s
	Parties and the second

ADDITIONAL DESCRIPTION/ANALYSIS (annotated form):
SIGNIFICANCE:
AREAS OF SIGNIFICANCE: COMMERCE COMMUNITY PLANNING ECONOMICS
EXPLORATION/SETTLEMENT X GOVERNMENTAL MILITARY RELIGION SCIENCE
THEATRE TRANSPORTATION TOURISM OTHER(specify) ARCHITECTURE X
HISTORIC ASSOCIATIONS (be concise):  PROMINENT OCCUPANT/HISTORIC ASSOCIATION(S)
RELATIONSHIP TO LOCAL DEVELOPMENT Illustrates the continued development of the residential district during the period 1916-1935.  CULTURAL AFFILIATIONS
ARCHITECTURAL MERIT A good representative of the Bungalow style with variation of Craftsman detailing.
MAJOR ARCH. FORM/MATERIAL Illustrates the popular local use of clapboard and wood
ENGINEERING/STRUCTURAL shingles on walls in residential construction.
DISTRICT/STREETSCAPE CONTRIBUTION
DISCUSSION AS REQUIRED:
CONTEXT: ISOLATED/RURAL RESIDENTIAL STREET_X COMMERCIAL CENTRAL SQUARE CBD: OTHER:
BIBLIOGRAPHY/SOURCES: SEE SURVEY REPORT BIBLIOGRAPHY
LISTING IN OTHER SURVEYS:
NATIONAL REGISTER STATUS:
LISTED DETERMINED ELIGIBLE DETERMINED NOT ELIGIBLE NOT EVALUATED
COMMENTS/DEVELOPMENT PLANS/THREATS:
SURVEYOR Woodward SURVEY DATE 1985 DATE FORM COMPLETED 6/85

ARIZONA STATE HISTORIC	TROI ERIT INVENTORI
IDENTIFICATION Flagstaff Multiple Resource Area	COUNTY: Coconino SURVEY SITE: 6-20 USGS QUAD:
HISTORIC NAME: House	T R S / ½ OF THE ½
ADDDESS / I OCATION 222 E Elm	UTM
CITY/TOWN: Flagstaff	Description (contd.)
TAX PARCEL NUMBER: 101-10-1	ROOF TYPE: gable
OWNER: Hood, E.L. & Meta	ROOF SHEATHING: asphalt shingles
OWNER ADDRESS: 222 E. E1m	
Flagstaff, AZ 86001	EAVES TREATMENT: no eaves
HISTORIC USE: residence	10 00.000
PRESENT USE: residence	WINDOWS: 1/1 double hung wood
BUILDING TYPE: house	1/1 doddie hdng wood
STYLE: Period Revival	ENTRY: offset/recessed - wood door
CONSTRUCTION DATE: 1916-1935	oriset/recessed = wood door
ARCHITECT/BUILDER:	PORCHES: entry shed roof canopy
INTEGRITY: altered minor	
CONDITION: good	STOREFRONTS: Not Applicable
DESCRIPTION	o ronz ron o
STORIES: $1\frac{1}{2}$ DIMENSIONS: (1) 40 (w) 50	NOTABLE INTERIOR: Unknown
STRUCTURAL MATERIAL: uncoursed malapais	
rubble stone	OUTBUILDINGS: garage
FOUNDATION MATERIAL: stone	
	ALTERATIONS:
WALL SHEATHING: stone	
	PHOTOGRAPH
APPLIED ORNAMENT:	PHOTOGRAPHER: Woodward
SKETCH MAP:	
See Attached	
Survey Map	

ADDITIONAL DESCRIPTION/ANALYSIS (annotated form):
SIGNIFICANCE:
AREAS OF SIGNIFICANCE: COMMERCE COMMUNITY PLANNING ECONOMICS
EXPLORATION/SETTLEMENT X GOVERNMENTAL MILITARY RELIGION SCIENCE
THEATRE TRANSPORTATION TOURISM OTHER(specify) INDUSTRY ARCHITECTURE X
HISTORIC ASSOCIATIONS (be concise):
PROMINENT OCCUPANT/HISTORIC ASSOCIATION(S)
RELATIONSHIP TO LOCAL DEVELOPMENT Illustrates the continued development of the residential district toward the end of the historic period.  CULTURAL AFFILIATIONS
ARCHITECTURAL MERIT A good representative of the Late Period Revival, Picturesque
Cottage.  MAJOR ARCH. FORM/MATERIAL Illustrates use of locally available malpais stone to
ENGINEERING/STRUCTURAL convey a sense of rustic Picturesque architecture.
DISTRICT/STREETSCAPE CONTRIBUTION
DISCUSSION AS REQUIRED:
CONTEXT: ISOLATED/RURAL RESIDENTIAL STREET_X COMMERCIAL CENTRAL SQUARE CBD: OTHER:
BIBLIOGRAPHY/SOURCES: SEE SURVEY REPORT BIBLIOGRAPHY
LISTING IN OTHER SURVEYS:
NATIONAL REGISTER STATUS:
LISTED DETERMINED ELIGIBLE DETERMINED NOT ELIGIBLE NOT EVALUATED
COMMENTS/DEVELOPMENT PLANS/THREATS:
SURVEYOR Woodward SURVEY DATE 1985 DATE FORM COMPLETED 6/85

IDENTIFICATION Flagstaff Multiple	COUNTY: Coconino SURVEY SITE: 6-21
SURVEY AREA NAME:  Resource Area	USGS QUAD:
HISTORIC NAME: House	T R S / ¼ OF THE ¼
ADDRESS/LOCATION: 208 E. Elm	UTM
ADDRESS/LOCATION: 208 E. Elm Flagstaff CITY/TOWN:	Description (contd.)
TAX PARCEL NUMBER: 101-10-3	ROOF TYPE: gable
OWNER: Helin, Bruce & Nancy; Ronald&Elenor	ROOF SHEATHING: wood shingles
OWNER ADDRESS: 210 E. Elm	
Flagstaff, AZ 86001	EAVES TREATMENT: no eaves
HISTORIC USE: residence	
PRESENT USE: residence	WINDOWS: 1/1 double hung in groups
BUILDING TYPE: house	
STYLE: Period Revival	ENTRY: offset/recessed - wood door
CONSTRUCTION DATE: 1916-1935	
ARCHITECT/BUILDER:	PORCHES: entry canopy
INTEGRITY: altered minor	
CONDITION: good	STOREFRONTS: Not Applicable
DESCRIPTION	
STORIES: 2 DIMENSIONS: (1) 30 (w) 30	NOTABLE INTERIOR: Unknown
STRUCTURAL MATERIAL: uncoursed malapais	
rubble stone	OUTBUILDINGS:
FOUNDATION MATERIAL: stone	
	ALTERATIONS:
WALL SHEATHING: stone	
	PHOTOGRAPH
APPLIED ORNAMENT:	PHOTOGRAPHER: Woodward
SKETCH MAP:	
See Attached	
Survey Map	
AND THE RESIDENCE OF THE SECOND STATES OF THE SECON	
and the property of the control of t	NO.

ADDITIONAL DESCRIPTION/ANALYSIS (annotated form):
tining to the second of the self of the second of the self production of the self of the second of
SIGNIFICANCE:
AREAS OF SIGNIFICANCE: COMMERCE COMMUNITY PLANNING ECONOMICS
EXPLORATION/SETTLEMENT X GOVERNMENTAL MILITARY RELIGION SCIENCE
THEATRETRANSPORTATIONTOURISMOTHER(specify)
INDUSTRY ARCHITECTURE X
HISTORIC ASSOCIATIONS (be concise):
PROMINENT OCCUPANT/HISTORIC ASSOCIATION(S)
RELATIONSHIP TO LOCAL DEVELOPMENT Tilustrates the continued growth of the residential
RELATIONSHIP TO LOCAL DEVELOPMENT <u>Illustrates the continued growth of the residential</u> CULTURAL AFFILIATIONS
ARCHITECTURAL MERIT A good representative of late Period Revival style.
MAJOR ARCH. FORM/MATERIAL Illustrates use of locally available malpais stone to
convey a sense of rustic, Picturesque architecture.
ENGINEERING/STRUCTURAL
DISTRICT/STREETSCAPE CONTRIBUTION
DISCUSSION AS REQUIRED:
CONTEXT: ISOLATED/RURAL RESIDENTIAL STREET_X COMMERCIAL CENTRAL SQUARE
CBD: OTHER:
BIBLIOGRAPHY/SOURCES: SEE SURVEY REPORT BIBLIOGRAPHY
LISTING IN OTHER SURVEYS:
NATIONAL REGISTER STATUS:
LISTED DETERMINED ELIGIBLE DETERMINED NOT ELIGIBLE NOT EVALUATED
DETERMINED CETOTOCE DETERMINED NOT CETOTOCE NOT EVACUATED
COMMENTS/DEVELODMENT DLANS/TUDEATS.
COMMENTS/DEVELOPMENT PLANS/THREATS:
SURVEYOR Woodward SURVEY DATE 1985 DATE FORM COMPLETED 6/85

THE THE THE THE	
IDENTIFICATION Flagstaff Multiple Resource Area	COUNTY: Coconino SURVEY SITE: 6-22 USGS QUAD:
HISTORIC NAME: Alex A. Johnston House	T R S /_ ¼ OF THE ¼
ADDDECC (LOCATION 202 F F1m	UTM
CITY/TOWN. Flagstaff	Description (contd.)
TAX PARCEL NUMBER: 101-10-4	ROOF TYPE: gable
OWNER: Welch, Joseph & Lucille	ROOF SHEATHING: asphalt shingles
OWNER ADDRESS: 4200 County Club	
Flagstaff, AZ 86001	EAVES TREATMENT: exposed rafters
HISTORIC USE: residence	
PRESENT USE: residence	WINDOWS: multi-lite/l double hung wood
BUILDING TYPE: house	
STYLE: Bungalow	ENTRY: offset/recessed - wood door
CONSTRUCTION DATE: 1910-1916	
ARCHITECT/BUILDER:	PORCHES: offset/recessed enclosed
INTEGRITY: altered minor	with door and paired casement windows
CONDITION: good	STOREFRONTS: Not Applicable
DESCRIPTION	
STORIES: 1½ DIMENSIONS: (1) 30 (w) 30	NOTABLE INTERIOR: Unknown
STRUCTURAL MATERIAL: wood	
	OUTBUILDINGS: garage
FOUNDATION MATERIAL: stone	
	ALTERATIONS: aluminum slider windows
WALL SHEATHING: clapboard	at dormers
	PHOTOGRAPH
APPLIED ORNAMENT: wood shingles walls at	PHOTOGRAPHER: Woodward
dormers	
SKETCH MAP:	
See Attached	
Survey Map	
the second of the second secon	

ADDITIONAL DESCRIPTION/ANALYSIS (annotated form):
SIGNIFICANCE:  AREAS OF SIGNIFICANCE: COMMERCE COMMUNITY PLANNING ECONOMICS  EXPLORATION/SETTLEMENT X GOVERNMENTAL MILITARY RELIGION SCIENCE  THEATRE TRANSPORTATION TOURISM OTHER(specify)  INDUSTRY ARCHITECTURE X
HISTORIC ASSOCIATIONS (be concise):  PROMINENT OCCUPANT/HISTORIC ASSOCIATION(S)  Built as residence for Alex A. Johnston, and occupied in 1929 by Johnston family.  RELATIONSHIP TO LOCAL DEVELOPMENT Illustrates the expansion of residential district during Flagstaft's second major building boom.
CULTURAL AFFILIATIONS  ARCHITECTURAL MERIT A good representative of the Bungalow style.  MAJOR ARCH. FORM/MATERIAL Illustrates the popular local use of clapboard siding on wood frame residential construction.  ENGINEERING/STRUCTURAL
DISTRICT/STREETSCAPE CONTRIBUTION
CONTEXT: ISOLATED/RURAL RESIDENTIAL STREET_X COMMERCIAL CENTRAL SQUARE CBD: OTHER:
BIBLIOGRAPHY/SOURCES: SEE SURVEY REPORT BIBLIOGRAPHY
LISTING IN OTHER SURVEYS:  NATIONAL REGISTER STATUS:  LISTED DETERMINED ELIGIBLE DETERMINED NOT ELIGIBLE NOT EVALUATED
COMMENTS/DEVELOPMENT PLANS/THREATS:
SURVEYOR Woodward SURVEY DATE 1985 DATE FORM COMPLETED 6/85

IDENTIFICATION Flagstaff Multiple	COUNTY: Coconino SURVEY SITE: 6-23
SURVEY AREA NAME:  Resource Area	USGS QUAD:
HISTORIC NAME: house	TR_S/_34 OF THE_34
ADDRESS/LOCATION: 124 E. Elm	UTM
CITY/TOWN: Flagstaff	Description (contd.)
TAX PARCEL NUMBER: 101-10-8	ROOF TYPE: gable
OWNER: Riley, Garr A.	ROOF SHEATHING: asphalt shingles
OWNER ADDRESS: 124 E. Elm	
Flagstaff, AZ 86001	EAVES TREATMENT: exposed rafters
HISTORIC USE: residence	
PRESENT USE: residence	WINDOWS: 3/1 double hung wood (Mission
BUILDING TYPE: house	_stvle)
STYLE: Bungalow	ENTRY: central - 3 lite/3 panel
CONSTRUCTION DATE: 1916-1935	original Mission style door; also offset
ARCHITECT/BUILDER:	original Mission style door; also offset projecting dormers
INTEGRITY: altered minor	
CONDITION: good	STOREFRONTS: Not Applicable
DESCRIPTION	
STORIES: 1 DIMENSIONS: (1)30 (w) 30	NOTABLE INTERIOR: Unknown
STRUCTURAL MATERIAL: uncoursed malapais	
rubble stone	OUTBUILDINGS:
FOUNDATION MATERIAL: stone	
	ALTERATIONS:
WALL SHEATHING: stone	
	PHOTOGRAPH
APPLIED ORNAMENT: wood shingles at gable	PHOTOGRAPHER: Woodward
wall	
SKETCH MAP:	
See Attached	
Survey Map	
No. 1. September 1911, Nov. 1916, No. 1916, No	

ADDITIONAL DESCRIPTION/ANALYSIS (annotated form):
en de la companya de La companya de la co
SIGNIFICANCE:
AREAS OF SIGNIFICANCE: COMMERCE COMMUNITY PLANNING ECONOMICS
EXPLORATION/SETTLEMENT X GOVERNMENTAL MILITARY RELIGION SCIENCE
THEATRE TRANSPORTATION TOURISM OTHER(specify) INDUSTRY ARCHITECTURE V
HISTORIC ASSOCIATIONS (be concise):
PROMINENT OCCUPANT/HISTORIC ASSOCIATION(S)
Till strates the continual arouth of the residential
RELATIONSHIP TO LOCAL DEVELOPMENT Illustrates the continued growth of the residential district during the period 1916-1935.
CULTURAL AFFILIATIONS
ARCHITECTURAL MERIT A good representative of the Bungalow Style.
MAJOR ARCH. FORM/MATERIAL Illustrates the popular local use of malpais stone in residential construction.
ENGINEERING/STRUCTURAL
DISTRICT/STREETSCAPE CONTRIBUTION
DISCUSSION AS REQUIRED:
CONTEXT: ISOLATED/RURAL RESIDENTIAL STREET_X COMMERCIAL CENTRAL SQUARE
CBD: OTHER:
BIBLIOGRAPHY/SOURCES: SEE SURVEY REPORT BIBLIOGRAPHY
LISTING IN OTHER SURVEYS:
NATIONAL REGISTER STATUS:
LISTED DETERMINED ELIGIBLE DETERMINED NOT ELIGIBLE NOT EVALUATED
LISTED DETERMINED ELIGIBLE DETERMINED NOT ELIGIBLE NOT EVALUATED
COMMENTS/DEVELOPMENT PLANS/THREATS:
COMMENTS/DEVELOPMENT FLANS/INCATS:
SURVEYOR Woodward SURVEY DATE 1985 DATE FORM COMPLETED 6/85

THEILOUIT STILL THOT SHE	11012111111111
IDENTIFICATION Flagstaff Multiple SURVEY AREA NAME: Resource Area	COUNTY: Coconino SURVEY SITE: 6-25 USGS QUAD:
HISTORIC NAME: Joseph Tissaw House	T R S / ¼ OF THE ¼
ADDRESS/LOCATION: 120 E. Elm	UTM
CITY/TOWN: Flagstaff	Description (contd.)
TAX PARCEL NUMBER: 101-10-9	ROOF TYPE: gable
OWNER: Giclar, Henry L.	ROOF SHEATHING: asphalt shingles
OWNER ADDRESS: 120 E. Elm	
Flagstaff, AZ 86001	EAVES TREATMENT: exposed rafters
HISTORIC USE: residence	
PRESENT USE: residence	WINDOWS: diamond panes/1 double hung
BUILDING TYPE: house	wood
STYLE: Bungalow	ENTRY: central/recessed - large
CONSTRUCTION DATE:	Mission style door
ARCHITECT/BUILDER:	PORCHES: offset - gable roof entry
INTEGRITY: altered minor	porch with low walls
CONDITION: good	STOREFRONTS: Not Applicable
DESCRIPTION	
STORIES: 1½ DIMENSIONS: (1) 35 (w) 45	NOTABLE INTERIOR: Unknown
STRUCTURAL MATERIAL: wood	
	OUTBUILDINGS: garage
FOUNDATION MATERIAL: stone	·
	ALTERATIONS:
WALL SHEATHING: clapboard	
The second secon	PHOTOGRAPH
APPLIED ORNAMENT:	PHOTOGRAPHER: Woodward
SKETCH MAP.	

See Attached Survey Map



ADDITIONAL DESCRIPTION/ANALYSIS (annotated form):
SIGNIFICANCE:
AREAS OF SIGNIFICANCE: COMMERCE COMMUNITY PLANNING ECONOMICS
EXPLORATION/SETTLEMENT X * GOVERNMENTAL MILITARY RELIGION SCIENCE
THEATRE TRANSPORTATION TOURISM OTHER(specify)
INDUSTRY ARCHITECTURE X
HISTORIC ASSOCIATIONS (be concise):
PROMINENT OCCUPANT/HISTORIC ASSOCIATION(S) Built as residence for Flagstaff
businessman J.D. Tissaw. Occupied in 1929 by Raymond J. Prochnow, assistant cashier of the first National Bank.
RELATIONSHIP TO LOCAL DEVELOPMENT Illustrates the expansion of the residential distric
CULTURAL AFFILIATIONS during Flagstaff's second major building boom.
ARCHITECTURAL MERIT A very good representative of the Bungalow style.
MAJOR ARCH. FORM/MATERIAL Illustrates the popular local use of clapboard in wood fram
ENGINEERING/STRUCTURAL residential construction as well as the use of malpais rock in architectural detailing.
DISTRICT/STREETSCAPE CONTRIBUTION
DISCUSSION AS REQUIRED:
CONTEXT: ISOLATED/RURAL RESIDENTIAL STREET_X COMMERCIAL CENTRAL SQUARE
CBD:OTHER:
BIBLIOGRAPHY/SOURCES: SEE SURVEY REPORT BIBLIOGRAPHY
LISTING IN OTHER SURVEYS:
NATIONAL REGISTER STATUS:
LISTED DETERMINED ELIGIBLE DETERMINED NOT ELIGIBLE NOT EVALUATED
LISTED DETERMINED ELIGIBLE DETERMINED NOT ELIGIBLE NOT EVALUATED
COMMENTS/DEVELOPMENT PLANS/THREATS:
· · · · · · · · · · · · · · · · · · ·
SURVEYOR Woodward SURVEY DATE 1985 DATE FORM COMPLETED 6/85

ARIZOIAN SIMIE IIISTONIO	THOI DIGIT TO THE
IDENTIFICATION Flagstaff Multiple Resource Area	COUNTY: Coconino SURVEY SITE: 6-26 USGS QUAD:
HISTORIC NAME: House	
ADDRESS/LOCATION: 116 E. Elm	UTM
CITY/TOWN: Flagstaff	Description (contd.)
TAX PARCEL NUMBER: 101-10-10	ROOF TYPE: gable
OWNER: Harnisch, Helen R.	ROOF SHEATHING: asphalt shingles
OWNER ADDRESS: 116 E. Elm	
Flagstaff, AZ 86001	EAVES TREATMENT: exposed rafters
HISTORIC USE: residence	
PRESENT USE: residence	WINDOWS: 1/1 double hung wood
BUILDING TYPE: house	
STYLE: Bungalow	ENTRY: recessed/central - wood door
CONSTRUCTION DATE: 1910-1916	
ARCHITECT/BUILDER:	PORCHES: recessed - corner entry porch
INTEGRITY: altered minor	infilled with wall and fixed glass windo
CONDITION: good	STOREFRONTS: Not Applicable
DESCRIPTION	
STORIES: 1 DIMENSIONS: (1) 30 (w) 30	NOTABLE INTERIOR: Unknown
STRUCTURAL MATERIAL: wood	
	OUTBUILDINGS: garage
FOUNDATION MATERIAL: stone	
	ALTERATIONS:
WALL SHEATHING: asbestos tile	
	PHOTOGRAPH
APPLIED ORNAMENT: wood shingles at gable	PHOTOGRAPHER: Woodward
wall	7
Sketch MAP:  See Attached Survey Map	

ADDITIONAL DESCRIPTION/ANALYSIS (annotated form):
SIGNIFICANCE:
AREAS OF SIGNIFICANCE: COMMERCE COMMUNITY PLANNING ECONOMICS
EXPLORATION/SETTLEMENT X GOVERNMENTAL MILITARY RELIGION SCIENCE
THEATRE TRANSPORTATION TOURISM OTHER(specify)
INDUSTRY ARCHITECTUREX
HISTORIC ASSOCIATIONS (be concise):
PROMINENT OCCUPANT/HISTORIC ASSOCIATION(S) Occupied in 1929 by Frederick E.
Browning, assistant cashier of Arizona Central Bank.
RELATIONSHIP TO LOCAL DEVELOPMENT Illustrates the expansion of the residential district
during Flagstaff's second major building boom.
ARCHITECTURAL MERIT A good representative of the modest Bungalow style.
MAJOR ARCH. FORM/MATERIAL
ENGINEER ING/STRUCTURAL
DISTRICT/STREETSCAPE CONTRIBUTION
DISCUSSION AS REQUIRED:
CONTEXT: ISOLATED/RURAL RESIDENTIAL STREET_X COMMERCIAL CENTRAL SQUARE
CBD:OTHER:
BIBLIOGRAPHY/SOURCES: SEE SURVEY REPORT BIBLIOGRAPHY
LISTING IN OTHER SURVEYS:
NATIONAL REGISTER STATUS:
LISTED DETERMINED ELIGIBLE DETERMINED NOT ELIGIBLE NOT EVALUATED
COMMENTS/DEVELOPMENT PLANS/THREATS:
SURVEYOR Woodward SURVEY DATE 1985 DATE FORM COMPLETED 6/85

IDENTIFICATION Flagstaff Multiple Resource Area	COUNTY: Coconino SURVEY SITE: 6-28
HISTORIC NAME: A.J. Diamond House	USGS QUAD:
	UTM
ADDRESS/LOCATION: 22 E. Elm  Flagstaff  CITY/TOWN:	Description (contd.)
TAX PARCEL NUMBER: 101-9-1	ROOF TYPE: hip
OWNER: Hope, Edward C. JR.	ROOF SHEATHING: asphalt shingles
OWNER ADDRESS: 22 E. Elm	Noor Shermand.
Flagstaff, AZ 86001	EAVES TREATMENT: box cornice
HISTORIC USE: residence	
PRESENT USE: residence	WINDOWS: multi-lite/l double hung wood
BUILDING TYPE: house	
STYLE: Queen Anne	ENTRY: offset/recessed wood door
CONSTRUCTION DATE: 1911	
ARCHITECT/BUILDER: Daniel Hogan	PORCHES: recessed - wraparound veranda
INTEGRITY: altered minor	infilled with aluminum sliders
CONDITION: good	STOREFRONTS: Not Applicable
DESCRIPTION	
STORIES: $1\frac{1}{2}$ DIMENSIONS: (1) 50 (w) 35	NOTABLE INTERIOR: Unknown
STRUCTURAL MATERIAL: WOOD	
	OUTBUILDINGS: garage
FOUNDATION MATERIAL: stone	
	ALTERATIONS: small addition at east
WALL SHEATHING: asbestos tile	
	PHOTOGRAPH
APPLIED ORNAMENT:	PHOTOGRAPHER: Woodward
SKETCH MAP:	
See Attached	
Survey Map	
A CONTRACTOR OF THE CONTRACTOR	

ADDITIONAL DESCRIPTION/ANALYSIS (annotated form):
and the same of the same o The same of the
SIGNIFICANCE:
AREAS OF SIGNIFICANCE: COMMERCE COMMUNITY PLANNING ECONOMICS
EXPLORATION/SETTLEMENTX GOVERNMENTAL MILITARY RELIGION SCIENCE
THEATRE TRANSPORTATION TOURISM OTHER(specify) ARCHITECTURE X
HISTORIC ASSOCIATIONS (be concise):
PROMINENT OCCUPANT/HISTORIC ASSOCIATION(S) Built as a residence for A.J. Diamond,
Flagstaff area cattleman.
RELATIONSHIP TO LOCAL DEVELOPMENT Illustrates the expansion of the residential distriction of the residential districtions of the residential districtions.
ARCHITECTURAL MERIT A good representative of the transition in architectural style from Queen Anne to Neo-Colonial.  MAJOR ARCH. FORM/MATERIAL
ENG I NEER ING/STRUCTURAL_
DISTRICT/STREETSCAPE CONTRIBUTION
DISCUSSION AS REQUIRED:
CONTEXT: ISOLATED/RURAL RESIDENTIAL STREET_X COMMERCIAL CENTRAL SQUARE CBD: OTHER:
A STATE OF THE STA
BIBLIOGRAPHY/SOURCES: SEE SURVEY REPORT BIBLIOGRAPHY
LISTING IN OTHER SURVEYS:
NATIONAL REGISTER STATUS:
LISTED DETERMINED ELIGIBLE DETERMINED NOT ELIGIBLE NOT EVALUATED
COMMENTS/DEVELOPMENT PLANS/THREATS:
SURVEYOR Woodward SURVEY DATE 1985 DATE FORM COMPLETED 6/85

IDENTIFICATION Flagstaff Multiple	COUNTY: Coconino SURVEY SITE: 6-33
SURVEY AREA NAME:  Resource Area	USGS QUAD:
HISTORIC NAME: House	T R S / ¼ OF THE ¼
	UTM
ADDRESS/LOCATION: 323 N. Agassiz  CITY/TOWN:	Description (contd.)
TAX PARCEL NUMBER: 101-14-9	ROOF TYPE: gable
OWNER:	ROOF SHEATHING: asphalt shingles
OWNER ADDRESS:	
	EAVES TREATMENT: exposed rafters
HISTORIC USE: residence	
PRESENT USE: residence	WINDOWS: multi-lite/l double hung wood
BUILDING TYPE: house	
STYLE: Bungalow	ENTRY: offset/recessed - Mission style
CONSTRUCTION DATE: 1916-1935	doors (two)
ARCHITECT/BUILDER:	PORCHES: recessed entry porch
INTEGRITY: altered minor	
CONDITION: good	STOREFRONTS: Not Applicable
DESCRIPTION	
STORIES: 1 DIMENSIONS: (1) 25(w) 25	NOTABLE INTERIOR: Unknown
STRUCTURAL MATERIAL: wood	
	OUTBUILDINGS:
FOUNDATION MATERIAL: unknown	
Tay No. 1994 at 187	ALTERATIONS:
WALL SHEATHING: asbestos tile	
* 1.224 * *	PHOTOGRAPH
APPLIED ORNAMENT: stone chimney	PHOTOGRAPHER: Woodward
SKETCH MAP:	
See Attached	
Survey Map	
the state of the s	

ADDITIONAL DESCRIPTION/ANALYSIS (annotated form):
and the first water and the west west of the same production of the same state of the same state of the same s The same state of the same
SIGNIFICANCE:
AREAS OF SIGNIFICANCE: COMMERCE COMMUNITY PLANNING ECONOMICS
EXPLORATION/SETTLEMENT GOVERNMENTAL MILITARY RELIGION SCIENCE
THEATRE TRANSPORTATION TOURISM OTHER(specify) ARCHITECTURE ARCHITECTURE
HISTORIC ASSOCIATIONS (be concise): PROMINENT OCCUPANT/HISTORIC ASSOCIATION(S)
RELATIONSHIP TO LOCAL DEVELOPMENT
CULTURAL AFFILIATIONSARCHITECTURAL MERIT
MAJOR ARCH. FORM/MATERIAL
ENGINEER ING/STRUCTURAL
DISTRICT/STREETSCAPE CONTRIBUTION
DISCUSSION AS REQUIRED:
CONTEXT: ISOLATED/RURAL RESIDENTIAL STREET_X COMMERCIAL CENTRAL SQUARE CBD: OTHER:
BIBLIOGRAPHY/SOURCES: SEE SURVEY REPORT BIBLIOGRAPHY
LISTING IN OTHER SURVEYS:
NATIONAL REGISTER STATUS:
LISTED DETERMINED ELIGIBLE DETERMINED NOT ELIGIBLE NOT EVALUATED
COMMENTS/DEVELOPMENT PLANS/THREATS:
SURVEYOR Woodward SURVEY DATE 1985 DATE FORM COMPLETED 6/85

THE THE THE	
IDENTIFICATION Flagstaff Multiple Resource Area	COUNTY: Coconino SURVEY SITE: 6-45
	USGS QUAD:
HISTORIC NAME: House	T R S / ¼ OF THE ¼
ADDRESS/LOCATION: 318 N. Agassiz	UTM
CITY/TOWN: Flagstaff	Description (contd.)
TAX PARCEL NUMBER: 101-15-14	ROOF TYPE: gable
OWNER: Campbell, Mary C.	ROOF SHEATHING: asphalt shingles
OWNER ADDRESS: 310 E. Cherry	
Flagstaff, AZ 86001	EAVES TREATMENT: exposed rafters
HISTORIC USE: residence	
PRESENT USE: residence	WINDOWS: multi-lite/1; 1/1 double hung wood
BUILDING TYPE: house	
STYLE: Bungalow	ENTRY: offset at gable wall; multi-lite
CONSTRUCTION DATE: 1916-1935	French door
ARCHITECT/BUILDER:	PORCHES:
INTEGRITY: altered minor	
CONDITION: good	STOREFRONTS: Not Applicable
DESCRIPTION	
STORIES: 1 DIMENSIONS: (1) 40 (w) 30	NOTABLE INTERIOR: Unknown
STRUCTURAL MATERIAL: wood	
	OUTBUILDINGS:
FOUNDATION MATERIAL: unknown	
	ALTERATIONS: addition of garage to south
WALL SHEATHING: asbestos tile	
	PHOTOGRAPH
APPLIED ORNAMENT:	PHOTOGRAPHER: Woodward
SKETCH MAP:	
SKETON THAT	
See Attached	
Survey Map	
the control of the co	
the officers of	
and the second control of the contro	The second secon

ADDITIONAL DESCRIPTION/ANALYSIS (annotated form):
SIGNIFICANCE:
AREAS OF SIGNIFICANCE: COMMERCE COMMUNITY PLANNING ECONOMICS
EXPLORATION/SETTLEMENT_X GOVERNMENTAL MILITARY RELIGION SCIENCE
THEATRE TRANSPORTATION TOURISM OTHER(specify) ARCHITECTURE X
HISTORIC ASSOCIATIONS (be concise):
PROMINENT OCCUPANT/HISTORIC ASSOCIATION(S) Occupied in 1929 by Ray G. Babbitt, secretary and treasurer of Babbitt Brothers Trading Co.
RELATIONSHIP TO LOCAL DEVELOPMENT Illustrates the growth of the residential district during Flagstaff's second major building boom.
ARCHITECTURAL MERIT A good representative of the Bungalow style.
MAJOR ARCH. FORM/MATERIAL
ENGINEER ING/STRUCTURAL
DISTRICT/STREETSCAPE CONTRIBUTION
DISCUSSION AS REQUIRED:
CONTEXT: ISOLATED/RURAL RESIDENTIAL STREET X COMMERCIAL CENTRAL SQUARE CBD: OTHER:
BIBLIOGRAPHY/SOURCES: SEE SURVEY REPORT BIBLIOGRAPHY
A TOTALIO THE OTHER CURVEYS
LISTING IN OTHER SURVEYS:
NATIONAL REGISTER STATUS:
LISTED DETERMINED ELIGIBLE DETERMINED NOT ELIGIBLE NOT EVALUATED
COMMENTS/DEVELOPMENT PLANS/THREATS:
SURVEYOR Woodward SURVEY DATE 1985 DATE FORM COMPLETED 6/85


	والقريب والمراجع
IDENTIFICATION Flagstaff Multiple	COUNTY: Coconino SURVEY SITE: 6-46
SURVEY AREA NAME:  Resource Area	USGS QUAD:
HISTORIC NAME: duplex	TRS/¼ OF THE¼
	UTM
ADDRESS/LOCATION: 322-324 N. Agassiz  CITY/TOWN:	Description (contd.)
TAX PARCEL NUMBER: 101-15-16	ROOF TYPE: gable
OWNER Richardson; Joyce, Paul R.; Kimball,	ROOF SHEATHING: asphalt shingles
OWNER ADDRESS: 3417 S. Pima Dr.	
Flagstaff, AZ 86001	EAVES TREATMENT: exposed rafters
HISTORIC USE: residence	
PRESENT USE: residence	WINDOWS: 3/1 double hung wood
BUILDING TYPE: house	
STYLE: Bungalow	ENTRY: two at opposite gable walls; original
CONSTRUCTION DATE: 1916-1935	wood doors
ARCHITECT/BUILDER:	PORCHES:
INTEGRITY: altered minor	
CONDITION: good	STOREFRONTS: Not Applicable
DESCRIPTION	
STORIES: 1 DIMENSIONS: (1) (w)	NOTABLE INTERIOR: Unknown
STRUCTURAL MATERIAL: uncoursed malapais rubble	
stone	OUTBUILDINGS:
FOUNDATION MATERIAL: stone	
	ALTERATIONS: garage infill between two
WALL SHEATHING: stone	gable wings
and the second of the second o	PHOTOGRAPH
APPLIED ORNAMENT: wood shingles at gable wall	PHOTOGRAPHER: Woodward
SKETCH MAP:	
See Attached	
Survey Map	
The second second second second second second	
and the control of th	
	A STATE OF THE STA

ADDITIONAL DESCRIPTION/ANALYSIS (annotated form):	
CYONYETCANCE	
SIGNIFICANCE: AREAS OF SIGNIFICANCE: COMMERCE COMMUNITY PLANNING ECONOMICS	
EXPLORATION/SETTLEMENT X GOVERNMENTAL MILITARY RELIGION SCIENCE	
THEATRE TRANSPORTATION TOURISM OTHER(specify)	<del>'</del>
INDUSTRY ARCHITECTURE	
HISTORIC ASSOCIATIONS (be concise):	
PROMINENT OCCUPANT/HISTORIC ASSOCIATION(S)	
RELATIONSHIP TO LOCAL DEVELOPMENT Illustrates the continued growth of the r  CULTURAL AFFILIATIONS	esidentia
ARCHITECTURAL MERIT A good representative of a Bungalow duplex.	
MAJOR ARCH. FORM/MATERIAL Illustrates the popular local use of malpais stone	in
residential construction.  ENGINEERING/STRUCTURAL	<del></del>
DISTRICT/STREETSCAPE CONTRIBUTION	
DISCUSSION AS REQUIRED:	
CONTEXT: ISOLATED/RURAL RESIDENTIAL STREET_X COMMERCIAL CENTRAL SQUARE	
CBD:OTHER:	
BIBLIOGRAPHY/SOURCES: SEE SURVEY REPORT BIBLIOGRAPHY	
LISTING IN OTHER SURVEYS:	
NATIONAL REGISTER STATUS:	
LISTED DETERMINED ELIGIBLE DETERMINED NOT ELIGIBLE NOT EVALUATED	
DETERMINED BETOTOEL DETERMINED NOT ELIGIBLE NOT ENTEDNIED	
COMMENTS/DEVELOPMENT PLANS/THREATS:	
SURVEYOR Woodward SURVEY DATE 1985 DATE FORM COMPLETED_	6/85
	_

IDENTIFICATION SURVEY AREA NAME:  HISTORIC NAME:  House	COUNTY: Coconino SURVEY SITE: 6-47 USGS QUAD:
202 F Dala	T R S /_ ½ OF THE ½
ADDRESS/LOCATION: 202 E. Dale Flagstaff	UTM
CITY/TOWN: Flagstaff	Description (contd.)
TAX PARCEL NUMBER: 101-11-11	ROOF TYPE: gable
OWNER: Wall, Wm. & Marcia	ROOF SHEATHING: asphalt shingle
OWNER ADDRESS: 13918 Barryknoll Ln.	
Houston, TX 77079	EAVES TREATMENT: exposed rafters
HISTORIC USE: residence	·
PRESENT USE: residence	WINDOWS: multi-lite/l double hung wood
BUILDING TYPE: house	
STYLE: Bungalow	ENTRY: central/recessed - 1 lite/l panel
CONSTRUCTION DATE: 1910-1916	original wood door
ARCHITECT/BUILDER:	PORCHES: offset recessed entry porch
INTEGRITY: altered minor	
CONDITION: good	STOREFRONTS: Not Applicable
DESCRIPTION	
STORIES: 1 DIMENSIONS: (1) 30 (w) 30	NOTABLE INTERIOR: Unknown
STRUCTURAL MATERIAL: wood	
	OUTBUILDINGS:
FOUNDATION MATERIAL: concrete	
	ALTERATIONS:
WALL SHEATHING: asbestos tile	
	PHOTOGRAPH
	PHOTOGRAPHER: Woodward
CVETCH MAD.	

SKETCH MAP:

See Attached Survey Map



ADDITIONAL DESCRIPTION/ANALYSIS (annotated form):
and the second of the second o
SIGNIFICANCE:
AREAS OF SIGNIFICANCE: COMMERCE COMMUNITY PLANNING ECONOMICS
EXPLORATION/SETTLEMENT X GOVERNMENTAL MILITARY RELIGION SCIENCE
THEATRE TRANSPORTATION TOURISM OTHER(specify)
INDUSTRY ARCHITECTURE Y
HISTORIC ASSOCIATIONS (be concise):
PROMINENT OCCUPANT/HISTORIC ASSOCIATION(S) Occupied in 1929 by Del Strong,
business manager of the Coconino Sun.
RELATIONSHIP TO LOCAL DEVELOPMENT Illustrates the expansion of the residential distr
CULTURAL AFFILIATIONS
ARCHITECTURAL MERIT A good representative of the Bungalow style.
MAJOR ARCH. FORM/MATERIAL
ENGINEER ING/STRUCTURAL
DISTRICT/STREETSCAPE CONTRIBUTION
DISCUSSION AS REQUIRED:
CONTEXT: ISOLATED/RURAL RESIDENTIAL STREET_X COMMERCIAL CENTRAL SQUARE
CBD: OTHER:
and the second of the second o
BIBLIOGRAPHY/SOURCES: SEE SURVEY REPORT BIBLIOGRAPHY
LISTING IN OTHER SURVEYS:
NATIONAL REGISTER STATUS:
LISTED DETERMINED ELIGIBLE DETERMINED NOT ELIGIBLE NOT EVALUATED
COMMENTS/DEVELOPMENT PLANS/THREATS:
SURVEYOR Woodward SURVEY DATE 1985 DATE FORM COMPLETED 6/85
DATE FURPI CUMPLETED

ARIZONA STATE HISTORI	CIRCIERTI INVENTORI
IDENTIFICATION Flagstaff Multiple Resource Area	COUNTY: Coconino SURVEY SITE: 6-49
HISTORIC NAME: House	
ADDRESS/LOCATION: 210 E. Dale CITY/TOWN: Flagstaff	UTM
	Description (contd.)
TAX PARCEL NUMBER: 101-11-8	ROOF TYPE: gable
OWNER: Hufford, C. Benson JR	ROOF SHEATHING: asphalt shingles
OWNER ADDRESS: Box B	
Flagstaff, AZ 86002	EAVES TREATMENT: exposed rafters
HISTORIC USE: residence	
PRESENT USE: residence	WINDOWS: diamond pane/1 double hung wood
BUILDING TYPE: house	
STYLE: Bungalow	ENTRY: offset - recessed wood door
CONSTRUCTION DATE: 1910-1916	
ARCHITECT/BUILDER:	PORCHES: offset/recessed entry porch
INTEGRITY: altered minor	
CONDITION: good	STOREFRONTS: Not Applicable
DESCRIPTION	
STORIES: 1½ DIMENSIONS: (1) 30 (w) 40	NOTABLE INTERIOR: Unknown
STRUCTURAL MATERIAL: brick	
STROUTORINE THREATINE.	OUTBUILDINGS: garage
FOUNDATION MATERIAL: concrete	
TOURDATION PRICEITAL.	ALTERATIONS: addition to east
WALL SHEATHING: brick/stucco	ALTERATIONS. addition to east
WALL SHEATHING. DITER/Stuceo	PHOTOCDADH
ADDI TED ADMANDATA	PHOTOGRAPHER: Woodward
APPLIED ORNAMENT: half timbering	PHOTOGRAPHER: Woodward
SKETCH MAP:	
See Attached Survey Map	
A CONTRACTOR OF THE PROPERTY O	
1 1 1 1 1 1 1 1 1 1 1 1 1 1 1 1 1 1 1	
	ZI ZI
and the control of th	

ADDITIONAL DESCRIPTION/ANALYSIS (annotated form):
en en la companya de la companya de La companya de la co
CIONIFICANOF
SIGNIFICANCE:  ADEAS OF SIGNIFICANCE: COMMEDCE COMMENTAL DIANNING ECONOMICS
AREAS OF SIGNIFICANCE: COMMERCE COMMUNITY PLANNING ECONOMICS  EXPLORATION/SETTLEMENT GOVERNMENTAL MILITARY RELIGION SCIENCE
THEATRE TRANSPORTATION TOURISM OTHER(specify)
INDUSTRY ARCHITECTURE <sub>X</sub> UTHER(Specify)
HISTORIC ASSOCIATIONS (be concise):
PROMINENT OCCUPANT/HISTORIC ASSOCIATION(S) Occupied in 1929 by A.F. Grimmell.
cashier of the First National Bank.
RELATIONSHIP TO LOCAL DEVELOPMENT Illustrates the expansion of the residential district
CULTURAL AFFILIATIONS during Flagstaff's second major building boom.
ARCHITECTURAL MERIT A good representative of the Bungalow style with Period Revival
MAJOR ARCH. FORM/MATERIAL
ENGINEERING/STRUCTURAL
DISTRICT/STREETSCAPE CONTRIBUTION
DISCUSSION AS REQUIRED:
CONTEXT: ISOLATED/RURAL RESIDENTIAL STREET X COMMERCIAL CENTRAL SQUARE
CONTEXT: ISOLATED/RURAL RESIDENTIAL STREET_X COMMERCIAL CENTRAL SQUARE CBD: OTHER:
AND
BIBLIOGRAPHY/SOURCES: SEE SURVEY REPORT BIBLIOGRAPHY
LICTING IN OTHER CHOUSES
LISTING IN OTHER SURVEYS:
NATIONAL REGISTER STATUS:
LISTED DETERMINED ELIGIBLE DETERMINED NOT ELIGIBLE NOT EVALUATED
COMMENTS/DEVELOPMENT PLANS/THREATS:
SURVEYOR Woodward SURVEY DATE 1985 DATE FORM COMPLETED 6/85
DATE TOWN CONTESTED

ARIZONA STATE HISTORIC	PROPERTY INVENTORY
IDENTIFICATION Flagstaff Multiple	COUNTY: Coconino SURVEY SITE: 6-50
SURVEY AREA NAME:  Resource Area	USGS QUAD:
UICTODIC NAME. duplex	T R S / ¼ OF THE ¼
ADDRESS/LOCATION: 203-209 E. Dale	UTM
CITY/TOWN:	Description (contd.)
TAX PARCEL NUMBER: 101-15-15	ROOF TYPE: gable
OWNER: Pongracz, Chas & Catherine	
OWNER ADDRESS: 2904 N. Center	
Flagstaff, AZ 86001	EAVES TREATMENT: exposed rafters
HISTORIC USE: residence	
PRESENT USE: residence	WINDOWS: 6/1 double hung wood and
BUILDING TYPE: multi-residence	4 lite wood casement
STYLE: Bungalow	ENTRY: offset-recessed at both ends of
CONSTRUCTION DATE: 1916-1935	building - wood door
ARCHITECT/BUILDER:	PORCHES: recessed entry porch with
INTEGRITY: altered minor	non-original canopies
CONDITION: good	STOREFRONTS: Not Applicable
DESCRIPTION	
STORIES: $1\frac{1}{2}$ DIMENSIONS: (1) 70 (w) 30	NOTABLE INTERIOR: Unknown
STRUCTURAL MATERIAL: uncoursed malapais	
rubble stone	OUTBUILDINGS:
FOUNDATION MATERIAL: stone	
	ALTERATIONS: aluminum slider
WALL SHEATHING: stone/wood shingles	window at front facade
	PHOTOGRAPH
APPLIED ORNAMENT:	PHOTOGRAPHER: Woodward
<u> </u>	
SKETCH MAP:	
See Attached	1=
Survey Map	
Lan T	

ADDITIONAL DESCRIPTION/ANALYSIS (annotated form):
SIGNIFICANCE:
AREAS OF SIGNIFICANCE: COMMERCE COMMUNITY PLANNING ECONOMICS
EXPLORATION/SETTLEMENT X GOVERNMENTAL MILITARY RELIGION SCIENCE
THEATRE TRANSPORTATION TOURISM OTHER(specify)
INDUSTRY ARCHITECTURE X
HISTORIC ASSOCIATIONS (be concise):  PROMINENT OCCUPANT/HISTORIC ASSOCIATION(S) Known as the Babbitt Duplex, built by members of the Babbitt family.
RELATIONSHIP TO LOCAL DEVELOPMENT Illustrates the continued growth of the residential district during the period 1916-1935.
ARCHITECTURAL MERIT A good representative of the Bungalow style.
MAJOR ARCH. FORM/MATERIAL Illustrates the popular local use of malpais stone in
ENGINEERING/STRUCTURALresidential construction.
DISTRICT/STREETSCAPE CONTRIBUTION
DISCUSSION AS REQUIRED:
CONTEXT: ISOLATED/RURAL RESIDENTIAL STREET_X COMMERCIAL CENTRAL SQUARE CBD: OTHER:
BIBLIOGRAPHY/SOURCES: SEE SURVEY REPORT BIBLIOGRAPHY
LISTING IN OTHER SURVEYS:
NATIONAL REGISTER STATUS:
LISTED DETERMINED ELIGIBLE DETERMINED NOT ELIGIBLE NOT EVALUATED
COMMENTS/DEVELOPMENT PLANS/THREATS:
·
SURVEYOR Woodward SURVEY DATE 1985 DATE FORM COMPLETED 6/85

IDENTIFICATION Flagstaff Multiple	COUNTY: Coconino SURVEY SITE: 6-51
SURVEY AREA NAME:  Resource Area	USGS QUAD:
HISTORIC NAME: House	T R S / ¼ OF THE ¼
ADDRESS/LOCATION: 321 N. Verde	UTM
CIII/IOMN.	Description (contd.)
TAX PARCEL NUMBER: 101-15-8	ROOF TYPE: gable
OWNER: Pongracz, Chas & Catherine	ROOF SHEATHING: wood shake
OWNER ADDRESS: 321 N. Verde	
Flagstaff, AZ 86001	EAVES TREATMENT: no eaves
HISTORIC USE: residence	
PRESENT USE: residence	WINDOWS: <u>multi-lite</u> fixed or double
BUILDING TYPE: house	hung - wood
STYLE: Picturesque	ENTRY: offset/recessed - wood door
CONSTRUCTION DATE: 1916-1935	
ARCHITECT/BUILDER:	PORCHES: canopy over entry
INTEGRITY: altered minor	
CONDITION: good	STOREFRONTS: Not Applicable
DESCRIPTION	
STORIES: 1 DIMENSIONS: (1) 40 (w) 40	NOTABLE INTERIOR: Unknown
STRUCTURAL MATERIAL: uncoursed malapais stone	
	OUTBUILDINGS: garage
FOUNDATION MATERIAL: stone	•
	ALTERATIONS: large wood shingle addition
WALL SHEATHING: stone	to west
	PHOTOGRAPH
APPLIED ORNAMENT: wood shingles at gable wall	PHOTOGRAPHER: Woodward
SKETCH MAP:	
See Attached.	
Survey Map	
The state of the s	
The control of the co	

			<del></del>		
SIGNIFIC	ANCE:	•			
	SIGNIFICANCE: COM		·		
EXPL	PRATION/SETTLEMENT_	X GOVERNMENTAL_	MILITARY	RELIGION	SCIENCE
THEAT	TRE TRANSPORTAT	ION TOURISM	_ OTHER(specif	fy)	
HISTORIC	ASSOCIATIONS (be c	oncise):			
PROM	NENT OCCUPANT/HIST	ORIC ASSOCIATION(S	)		
	TIONSHIP TO LOCAL D		trates the cor		of the residentia
ARCH:	TECTURAL MERIT A	superior example	of Picturesque	e design in re	esidential constru
	R ARCH. FORM/MATERIA	AL Illustrates th rustic, Pictur			to convey a sense
	IEERING/STRUCTURAL_		•		
	RICT/STREETSCAPE CO	NTRIBUTION		<del></del>	
חזכרו					•
01300	USSION AS REQUIRED:				
DISC	USSION AS REQUIRED:				
D1301	USSION AS REQUIRED:				
D1301	USSION AS REQUIRED:				
DISC	USSION AS REQUIRED:				
		RESIDENTIAL STRE	ET X COMMERC	CIAL CENTR	RAL SOUARE
	ISOLATED/RURAL	RESIDENTIAL STRE	ETX_COMMERC	CIAL CENTR	RAL SQUARE
		·	ETX_COMMERC	CIAL CENTR	RAL SQUARE
CONTEXT:	ISOLATED/RURAL		001112110	CIAL CENTR	RAL SQUARE
CONTEXT:	ISOLATED/RURAL_CBD:OTHER:		001112110	CIALCENTR	RAL SQUARE
CONTEXT:	ISOLATED/RURAL_CBD:OTHER:		001112110	CIALCENTR	RAL SQUARE
CONTEXT:	ISOLATED/RURAL_CBD:OTHER:		001112110	CIAL CENTR	RAL SQUARE
CONTEXT:	ISOLATED/RURAL CBD:OTHER: APHY/SOURCES: SE		001112110	CIALCENTR	RAL SQUARE
CONTEXT:  BIBLIOGRA  LISTING	ISOLATED/RURALCBD:OTHER:APHY/SOURCES: SET		001112110	CIALCENTR	RAL SQUARE
CONTEXT: BIBLIOGRA LISTING INATIONAL	ISOLATED/RURALCBD:OTHER:APHY/SOURCES: SET	E SURVEY REPORT BI	BLIOGRAPHY		
CONTEXT: BIBLIOGRA LISTING INATIONAL	ISOLATED/RURALCBD:OTHER:APHY/SOURCES: SET	E SURVEY REPORT BI	BLIOGRAPHY		
CONTEXT:  BIBLIOGRA  LISTING 1  NATIONAL  LISTED	ISOLATED/RURALCBD:OTHER:APHY/SOURCES: SET	E SURVEY REPORT BI	BLIOGRAPHY		
CONTEXT:  BIBLIOGRA  LISTING 1  NATIONAL  LISTED	ISOLATED/RURALCBD:OTHER:APHY/SOURCES: SET	E SURVEY REPORT BI	BLIOGRAPHY		

# ARIZONA STATE HISTORIC PROPERTY INVENTORY ARIZONA STATE HISTORIC PROPERTY INVENTORY

IDENTIFICATION	COUNTY: Coconino SURVEY SITE: 6-58	
SURVEY AREA NAME: Flagstaff MRA	USGS QUAD:	
HISTORIC NAME: Wilson House	T R S / ¼ OF THE ¼	
ADDRESS/LOCATION: 424 North Leronx	UTM	
CITY/TOWN: Flagstaff, Arizona	Description (contd.)	
TAX PARCEL NUMBER: 101-12-6	ROOF TYPE: gable	
OWNER:	ROOF SHEATHING: asphalt shingles	
OWNER ADDRESS:		
	EAVES TREATMENT: exposed rafters	
HISTORIC USE: Residence		
PRESENT USE: Residence	WINDOWS: double hung wood 1/1.	
BUILDING TYPE: House	l	
STYLE: Bungalow	ENTRY: central entry; wood 1 light, 3	
CONSTRUCTION DATE: 1901-1910	panel door.	
ARCHITECT/BUILDER: Unknown	PORCHES: recessed entry porch with wood	
INTEGRITY: altered minor	columns.	
CONDITION: good	STOREFRONTS: N/A	
DESCRIPTION		
STORIES: 1 DIMENSIONS: (1) 30 (w) 40	NOTABLE INTERIOR: unknown	
STRUCTURAL MATERIAL: wood		
	OUTBUILDINGS: garage	
FOUNDATION MATERIAL: stone		
	ALTERATIONS: none	
WALL SHEATHING: shiplap		
	PHOTOGRAPH unavailable	
APPLIED ORNAMENT: none	PHOTOGRAPHER: Woodward	
	DATE: VIEW:	
SKETCH MAP:	NEGATIVE NUMBER:	
<u>.</u>	_	
see accompanying map	in the second of	
ting the second of the company of the property of the company of t	and the second of the second o	
j		
en en komponis en en en en en en en komponis kom en		

ADDITIONAL DESCRIPTION/ANALYSIS (annotated form):
SIGNIFICANCE:
AREAS OF SIGNIFICANCE: COMMERCE COMMUNITY PLANNING ECONOMICS
EXPLORATION/SETTLEMENT X GOVERNMENTAL MILITARY RELIGION SCIENCE
THEATRETRANSPORTATIONTOURISMOTHER(specify)
HISTORIC ASSOCIATIONS (be concise):
PROMINENT OCCUPANT/HISTORIC ASSOCIATION(S) occupied 1901-1910 by Marie J. Wilson
RELATIONSHIP TO LOCAL DEVELOPMENT relates to early 20th century development of the district.
ARCHITECTURAL MERIT
MAJOR ARCH. FORM/MATERIAL
ENGINEER ING/STRUCTURAL
DISTRICT/STREETSCAPE CONTRIBUTION prominent location at street intersection.
DISCUSSION AS REQUIRED:
CONTEXT: ISOLATED/RURAL RESIDENTIAL STREET_ $_{ m X}$ COMMERCIAL CENTRAL SQUARE CBD: OTHER:
OUDOTHER.
BIBLIOGRAPHY/SOURCES:
see MRA bibliography
see MRA BIBLIOGIAPHY
LISTING IN OTHER SURVEYS:
NATIONAL REGISTER STATUS:
LISTED DETERMINED ELIGIBLE DETERMINED NOT ELIGIBLE NOT EVALUATED
COMMENTS/DEVELOPMENT PLANS/THREATS:
SURVEYOR Woodward SURVEY DATE 1985 DATE FORM COMPLETED 6/85

ANIZOMA STATE MISTORIC	THOI BILL INVENTION
IDENTIFICATION Flagstaff Multiple Resource Area	COUNTY: Coconino SURVEY SITE: 6-59 USGS QUAD:
HISTORIC NAME: House	
	UTM
ADDRESS/LOCATION: 206 E. Dale CITY/TOWN: Flagstaff	Description (contd.)
TAX PARCEL NUMBER: 101-11-9	ROOF TYPE: gable
OWNER: Robertson, Keith & Joyce	ROOF SHEATHING: asphalt shingles
OWNER ADDRESS: 1900 14th Ave.	
Yuma, AZ 85364	EAVES TREATMENT: exposed rafters
HISTORIC USE: residence	
PRESENT USE: residence	WINDOWS: multi-lite/1 double hung wood
BUILDING TYPE: house	(Mission style)
STYLE: Bungalow	ENTRY: central/recessed - original wood
CONSTRUCTION DATE: 1910-1916	door
ARCHITECT/BUILDER:	PORCHES: recessed veranda
INTEGRITY: altered minor	
CONDITION: good	STOREFRONTS: Not Applicable
DESCRIPTION	
STORIES: 1½ DIMENSIONS: (1) 30 (w)30	NOTABLE INTERIOR: Unknown
STRUCTURAL MATERIAL: unknown	
	OUTBUILDINGS:
FOUNDATION MATERIAL: unknown	
	ALTERATIONS: small addition at rear
WALL SHEATHING: stucco	
	PHOTOGRAPH
APPLIED ORNAMENT: wood shingles at dormer	PHOTOGRAPHER: Woodward
SKETCH MAP:	
See Attached	
Survey Map	
A STATE OF THE STA	

, : :	NT DESCRIPTION/AN		iniotated Fol	-			U 1 3
2. 85	A Comment of the second	en e					
SIGNIFICA	INCE.			<del>,</del>			<del> </del>
	SIGNIFICANCE: C	OMMEDOE	COMMUNITY	/ DI ANNING	FCONOMICS		
	PRATION/SETTLEMEN						
INDU	RE TRANSPORT STRY ARCHI	TECTURE	X_	_ 0 / 1121( 3pcc )			
HISTORIC	ASSOCIATIONS (be	concise):	•				
PROMI	NENT OCCUPANT/HI	STORIC ASS	SOCIATION(S)				
	IONSHIP TO LOCAL		ENT Illusti during	rates the exp	sansion of the	residential ouilding boo	distri
	TECTURAL MERIT		representat	tive of the H	Bungalow style	•	
	ARCH. FORM/MATE						
	IEER ING/STRUCTURA	<del></del>		-		<del></del>	
	CICT/STREETSCAPE						<del></del>
	SSION AS REQUIRE						
					•		
	1	.'					
-	• .						
CONTEXT:	ISOLATED/RURAL	RESIDE	NTIAL STREE	T X COMMER	CIAL CENT	RAL SQUARE	
	CBD: OTHER:					-	
BIBLIOGRA	PHY/SOURCES:	SEE SURVEY	REPORT BIE	SLIOGRAPHY			
•	•						
		**					
ICTINO I	N OTHER CHRIST						····
	N OTHER SURVEYS:			<del></del>			
	REGISTER STATUS:	TOTOL F	DETERMINE	ים אמד לו זמנם	U.F. NOT EV		
-121FD	DETERMINED EL	IGIBLE	- DETERMINE	D NOT ELIGIB	SLE NOT EV	ALUATED	
COMMENTS/	DEVELOPMENT PLAN	S/THREATS:					
	· · · · · · · · · · · · · · · · · ·	_,					

IDENTIFICATION Flagstaff Multiple	COUNTY: Coconino SURVEY SITE: 6-60
SURVEY AREA NAME: Resource Area	USGS QUAD:
HISTORIC NAME: House	T R S / ½ OF THE ½
ADDRESS/LOCATION: E. Dale	UTM
CITY/TOWN: Flagstaff	Description (contd.)
TAX PARCEL NUMBER: 101-11-4	ROOF TYPE: hip/gable
OWNER: Sechrist, Ethel L, Charles M. Gilbert L.	
Carl S.	
OWNER ADDRESS: <u>Jones, Leslie T. Jr., Tr</u> 310 E. Dale Avenue, Flagstaff, AZ 86001	EAVES TREATMENT: box cornice with
HISTORIC USE: residence	returns
PRESENT USE. residence	WINDOWS: 1/1 double hung, wood; fixed
BUILDING TYPE: house	sash
STYLE: Neo-Colonial	ENTRY: central recessed, wood door
CONSTRUCTION DATE: 1916-1935	
ARCHITECT/BUILDER:	PORCHES: gabled portico with round
INTEGRITY: altered minor	arches
CONDITION: good	STOREFRONTS: Not Applicable
DESCRIPTION	
STORIES: 1 DIMENSIONS: (1) 50(w) 60	NOTABLE INTERIOR: Unknown
STRUCTURAL MATERIAL: brick	
	OUTBUILDINGS:
FOUNDATION MATERIAL: concrete	
	ALTERATIONS:
WALL SHEATHING: brick	
	PHOTOGRAPH
APPLIED ORNAMENT:	PHOTOGRAPHER: Woodward
SKETCH MAP:	
See Attached Survey Map	
ourvey harp	
The second secon	

ADDITIONAL DESCRIPTION/ANALYSIS (annotated form):	
	e L
SIGNIFICANCE:	
AREAS OF SIGNIFICANCE: COMMERCE COMMUNITY PLANNING ECONOMICS	
EXPLORATION/SETTLEMENT_X GOVERNMENTAL MILITARY RELIGION S	SCIENCE
THEATRE TRANSPORTATION TOURISM OTHER(specify) INDUSTRY ARCHITECTURE X	
HISTORIC ASSOCIATIONS (be concise):  PROMINENT OCCUPANT/HISTORIC ASSOCIATION(S)	
RELATIONSHIP TO LOCAL DEVELOPMENT  Illustrates the development of the during the secdon decade of the 20th during the 30th during	residential distric
ARCHITECTURAL MERIT Representative of the Neo-Colonial style.	
MAJOR ARCH. FORM/MATERIAL Well-crafted example of the use of brick in construction.	residential
ENGINEERING/STRUCTURAL	
DISTRICT/STREETSCAPE CONTRIBUTION	
DISCUSSION AS REQUIRED:	
CONTEXT: ISOLATED/RURAL RESIDENTIAL STREET_ x COMMERCIAL CENTRAL CBD: OTHER:	SQUARE
BIBLIOGRAPHY/SOURCES: SEE SURVEY REPORT BIBLIOGRAPHY	
LISTING IN OTHER SURVEYS:	
NATIONAL REGISTER STATUS:	
LISTED DETERMINED ELIGIBLE DETERMINED NOT ELIGIBLE NOT EVALU	ATED
COMMENTS/DEVELOPMENT PLANS/THREATS:	
SURVEYOR Woodward SURVEY DATE 1985 DATE FORM COMPLE	TED 6/85

# NORTH END HISTORIC RESIDENTIAL DISTRICT NONCONTRIBUTING PROPERTIES


The staff Waltiple	COUNTY: Coconino SURVEY SITE: 2-2
Flagstaff Multiple SURVEY AREA NAME: Resource Area	USGS QUAD:
HISTORIC NAME: E.M. Robinson House	TRS/¼ OF THE¼
ADDRESS/LOCATION: 522 N. San Francisco	UTM
CITY/TOWN: Flagstaff	
TAX PARCEL NUMBER: 101-10-16	
OWNER: Lockwood, G.W. and Jane	A STATE OF THE STA
OWNER ADDRESS: 522 N. San Francisco	
HISTORIC USE: residence Flagstaff, AZ 86001	
PRESENT USE: residence	
BUILDING TYPE: house	
STYLE: Bungalow	
CONSTRUCTION DATE: 1915	
	3
BRIEF DESCRIPTIVE STATEMENT:	
W.P. Cooper, builder	
integrity: altered minor	
Condition: good	
Roof Type: gable Roof sheathing: asphalt shingles	
Eaves Treatment: exposed rafters	
Windows: steel casement	
Entry: offset - wood door Porches/Storefronts: None	
ALTERATIONS:	
Shed roof dormer on south; steel case-	
ment windows	
	DATE: 6/85 VIEW: NE
	NEGATIVE NUMBER: FMRA- 10-33
	SKETCH MAP:
CONTEXT: RESIDENTIAL STREETSCAPE x	1
COMMERCIAL	SEE ATTACHED
TOWN SQUARE	SURVEY MAP
CBD	
ISOLATED/RURAL	
SURVEYOR:	
DATE: June 1985	

	Flagstaff Multiple	COUNTY: Coconino	SURVEY SITE:	2-3
	A NAME: Resource Area	USGS QUAD:		
HISTORIC NA	AME: building	T R S	/ ¼ OF THE	1/4
ADDRESS/LOG	CATION: 604 N. San Francisco	•		# T!
	Flagstaff			Т
	NUMBER: 101-8-6, 7			
	anson, Jess & Armilda			!
	ESS: 604 N. San Fransico; Flag.	1 1 1 1 1 1 1 1 1 1 1 1 1 1 1 1 1 1 1	3 1	1
	SE:	***************************************		
PRESENT USI	residence			a.
	YPE: house			,
	N/A			
CONSTRUCTION	ON DATE: post historic (pre 1939)	~,		
		•		
BRIEF DESC	RIPTIVE STATEMENT:	1		
1 story/s	tone/gable roofs with red clay			ŧ
tile/stee	1 casement windows/matching garage			
		12.17		
		11.55		
		N/P/R		
i i				
ALTERATIONS	S:			
				:
		PHOTOGRAPHER:	Jim Woodward	
		DATE: 6/85	VIEW: NE	
		NEGATIVE NUMBER:	FMRA-10-34	
		SKETCH MAP:		
CONTEXT:	RESIDENTIAL STREETSCAPEX			
	COMMERCIAL	4	TTACHED	
	TOWN SQUARE	SURVE	Y MAP	
	CBD			
	ISOLATED/RURAL			
SUSUEVAS				
	Jim Woodward			
DATE:	June 1985			
		l		

IDENTIFICATION Flagstaff Multiple SURVEY AREA NAME: Resource Area	COUNTY: Coconino SURVEY SITE: 2-14
11000	USGS QUAD:
IDUNIUKIL NAME:	T R S / ½ OF THE ¾
ADDRESS/LOCATION: 25 E. Fine Avenue	UTM
CITY/TOWN: Flagstaff	Description (contd.)
TAX PARCEL NUMBER: 101-9-6	ROOF TYPE: hip
OWNER: Barnes, Inis I.	ROOF SHEATHING: asphalt shingles
OWNER ADDRESS: 929 W. Palm Lane	
Phoenix, AZ 85007	EAVES TREATMENT: box cornice
HISTORIC USE: residence	
PRESENT USE: residence	WINDOWS: multi-lite/l double hung wood
BUILDING TYPE: house	
STYLE: Neo-Colonial	ENTRY: central recessed - wood door
CONSTRUCTION DATE: 1901-1910 and 1910-1916	
ARCHITECT/BUILDER:	PORCHES:
INTEGRITY: altered minor	
CONDITION: good	STOREFRONTS: Not Applicable
DESCRIPTION	
STORIES: 1 DIMENSIONS: (1) 40 (w) 25	NOTABLE INTERIOR: Unknown
STRUCTURAL MATERIAL: wood	
	OUTBUILDINGS:
FOUNDATION MATERIAL: unknown	
CHALLOWIL	ALTERATIONS: addition to west 1910-1916
WALL SHEATHING: asbestos tile	
	PHOTOGRAPH
APPLIED ORNAMENT: stone chimney	PHOTOGRAPHER: Woodward
	HOUSE OF THE PARTY

SKETCH MAP:

See Attached Survey Map



SIGNIFICANCE:	
•	CE: COMMERCE COMMUNITY PLANNING ECONOMICS
	TLEMENT X GOVERNMENTAL MILITARY RELIGION SCIENCE
	NSPORTATION TOURISM OTHER(specify) ARCHITECTURE X
ISTORIC ASSOCIATION PROMINENT OCCUPA	NS (be concise): ANT/HISTORIC ASSOCIATION(S) Occupied in 1910 by W.A. Yaeger.
RELATIONSHIP TO CULTURAL AFFILIA	LOCAL DEVELOPMENT Illustrates the residential development of distributed LOCAL DEVELOPMENT in the first decade of the twentieth century. ATIONS
ARCHITECTURAL M	ERIT A good representative of the Neo-Colonial Cottage.
MAJOR ARCH. FORM	M/MATERIAL
ENGINEERING/STRU	UCTURAL
DISTRICT/STREETS	SCAPE CONTRIBUTION
DISCUSSION AS RE	EQUIRED:
	·
•	
•	RURAL RESIDENTIAL STREETX COMMERCIAL CENTRAL SQUARE
CBD:C	RURAL RESIDENTIAL STREETX COMMERCIAL CENTRAL SQUARE
CBD:C	RURAL RESIDENTIAL STREETX COMMERCIAL CENTRAL SQUARE  OTHER:  S: SEE SURVEY REPORT BIBLIOGRAPHY
CBD:C	RURAL RESIDENTIAL STREETX COMMERCIAL CENTRAL SQUARE  OTHER:
CBD:C	RURAL RESIDENTIAL STREETX COMMERCIAL CENTRAL SQUARE  OTHER:  S: SEE SURVEY REPORT BIBLIOGRAPHY
CBD:C	RURAL RESIDENTIAL STREETX COMMERCIAL CENTRAL SQUARE  OTHER:  S: SEE SURVEY REPORT BIBLIOGRAPHY
CBD:C IBLIOGRAPHY/SOURCES	RURAL RESIDENTIAL STREET X COMMERCIAL CENTRAL SQUARE  OTHER:  S: SEE SURVEY REPORT BIBLIOGRAPHY  RVEYS:
CBD:C  IBLIOGRAPHY/SOURCES  ISTING IN OTHER SUR  ATIONAL REGISTER ST	RURAL RESIDENTIAL STREET X COMMERCIAL CENTRAL SQUARE  OTHER:  S: SEE SURVEY REPORT BIBLIOGRAPHY  RVEYS:
CBD:C  IBLIOGRAPHY/SOURCES  ISTING IN OTHER SUR  ATIONAL REGISTER ST	RURAL RESIDENTIAL STREETX COMMERCIAL CENTRAL SQUARE  OTHER:  S: SEE SURVEY REPORT BIBLIOGRAPHY  RVEYS: TATUS: NED ELIGIBLE DETERMINED NOT ELIGIBLE NOT EVALUATED

IDENTIFICATION Flagstaff Multiple	COUNTY: Coconino SURVEY SITE: 2-18
SURVEY AREA NAME: Resource Area	USGS QUAD:
HISTORIC NAME: House	TRS/
ADDRESS/LOCATION: 614 N. Leroux	MTW
CITY/TOWN: Flagstaff	Description (contd.)
TAX PARCEL NUMBER: 101-8-14	ROOF TYPE: gable
OWNER: Dingemans, Henry A.	ROOF SHEATHING: asphalt shingles
OWNER ADDRESS: #10 E. Fine St.	
Flagstaff, AZ 86001	EAVES TREATMENT: exposed rafters
HISTORIC USE: residence	
PRESENT USE: residence	WINDOWS: paired casement, wood with toplight;
BUILDING TYPE: house	also 1/1 double hung wood
STYLE: Bungalow	ENTRY: central - wood door
CONSTRUCTION DATE: 1910-1916	
ARCHITECT/BUILDER:	PORCHES: gable roof veranda
INTEGRITY: altered minor	
CONDITION: good	STOREFRONTS: Not Applicable
DESCRIPTION	
STORIES: 1 DIMENSIONS: (1) $^{25}$ (w) $^{15}$	NOTABLE INTERIOR: Unknown
STRUCTURAL MATERIAL: wood	
	OUTBUILDINGS: residential outbuilding
FOUNDATION MATERIAL: stone	
	ALTERATIONS: porch added
WALL SHEATHING: wood shingles	
	PHOTOGRAPH
APPLIED ORNAMENT:	PHOTOGRAPHER: Woodward
SKETCH MAP:	
See Attached	
Survey Map	
The second secon	

ADDITIONAL DESCRIPTION/ANALYSIS (annotated form):
SIGNIFICANCE:
AREAS OF SIGNIFICANCE: COMMERCE COMMUNITY PLANNING ECONOMICS
EXPLORATION/SETTLEMENT X GOVERNMENTAL MILITARY RELIGION SCIENCE
THEATRE TRANSPORTATION TOURISM OTHER(specify) INDUSTRY ARCHITECTURE X
HISTORIC ASSOCIATIONS (be concise):  PROMINENT OCCUPANT/HISTORIC ASSOCIATION(S)
RELATIONSHIP TO LOCAL DEVELOPMENT Illustrates the expansion of the residential distri- during Flagstaff's second major building boom. CULTURAL AFFILIATIONS
ARCHITECTURAL MERIT Good representative of the Bungalow Style Cottage.
MAJOR ARCH. FORM/MATERIAL Illustrates popular local use of wood shingle walls in wood frame residential construction.  ENGINEERING/STRUCTURAL
DISTRICT/STREETSCAPE CONTRIBUTION_
DISCUSSION AS REQUIRED:
CONTEXT: ISOLATED/RURAL RESIDENTIAL STREETX COMMERCIAL CENTRAL SQUARE CBD: OTHER:
BIBLIOGRAPHY/SOURCES: SEE SURVEY REPORT BIBLIOGRAPHY
LISTING IN OTHER SURVEYS:
NATIONAL REGISTER STATUS:
LISTED DETERMINED ELIGIBLE DETERMINED NOT ELIGIBLE NOT EVALUATED
COMMENTS/DEVELOPMENT PLANS/THREATS:
SURVEYOR Woodward SURVEY DATE 1985 DATE FORM COMPLETED 6/85

t

i	Flagstaff Mul		COUNT	ry:		SURVEY :	SITE:_	2-19	
SURVEY ARE	A NAME: Resource Area		USGS	QUAD:					
HISTORIC N	AME:	House	T	_ R S	S /_	<u></u> 4 0	F THE	<sup>1</sup> 4	
	CATION: 616 N. Leroux				(cho)				1
CITY/TOWN:	Flagstaff								
	NUMBER: 101-8-15		W				-		
	lotta, Richard & Ga		7.5			- Sandage	4		J
OWNER ADDR	ESS: 616 N. Leroux St	.; Flag. AZ		4.1.					è
HISTORIC U	SE:N/A		33					垂刻	2
	E: residence						300	星 ″	,
	YPE: house			1.				营 4	
	N/A		.3.4	A STATE OF S			La Line		
CONSTRUCTIO	ON DATE: post historic								
BRIEF DESC	RIPTIVE STATEMENT:								,
two-sto	ory wood frame/gable roo	of	3 5						
					<i>(</i>				
			1						
	i e		\$ 10 m	4	<b>)</b>			A STATE OF THE STA	1
								7.0	,
ALTERATIONS	S:				3	· · · · ·			•
			**	A.	F	im Woods	rio vol		
				GRAPHER:		<del></del>			_
			DATE:	6/85		VIEW:	E		_
				IVE NUMB	ER: F	MRA-1-1	1		_
			SKETC	H MAP:					
CONTEXT:	RESIDENTIAL STREETSCAP	EX							
	COMMERCIAL				EE ATTA				
	TOWN SQUARE			5	URVEY M	IAF			
	CBD								
	ISOLATED/RURAL								
SURVEYOR:	Jim Woodward								
DATE:	June 1985								
1			I						

IDENTIFICATION Flagstaff Multiple SURVEY AREA NAME: Resource Area  HISTORIC NAME: William Grant House  ADDRESS/LOCATION: 622 N. Leroux	COUNTY:Coconino SURVEY SITE: 2-21 USGS QUAD:  T R S /_ ½ OF THE ½ UTM
CITY/TOWN: Flagstaff	Description (contd.)
TAX PARCEL NUMBER: 101-8-17	ROOF TYPE: hip
OWNER: Bliss, Ruth & Arthur	ROOF SHEATHING: asphalt shingles
OWNER ADDRESS: 620 N. Leroux	ROOF SHEATHING.
Flagstaff, AZ 86001	EAVES TREATMENT: box cornice
HISTORIC USE: residence	LIVES INCINICIAL
PRESENT USE: residence	WINDOWS: 1/1 double hung wood
BUILDING TYPE: house	
STYLE: Neo-Colonial	ENTRY: offset - 1 lite/1 panel wood door
CONSTRUCTION DATE: 1908	
ARCHITECT/BUILDER: Everett Hanna, builder	PORCHES: gable canopy with wood posts
INTEGRITY: altered minor	
CONDITION: good	STOREFRONTS: Not Applicable
DESCRIPTION	
STORIES: 1 DIMENSIONS: (1) 30 (w)30	NOTABLE INTERIOR: Unknown
STRUCTURAL MATERIAL: wood	
	OUTBUILDINGS: garage
FOUNDATION MATERIAL: stone	
	ALTERATIONS: offset/recessed entry porch
WALL SHEATHING: asbestos tile	infilled
	PHOTOGRAPH
APPLIED ORNAMENT:	PHOTOGRAPHER: Woodward
	<u>-</u>

SKETCH MAP:

See Attached Survey Map



ADDITIONAL DESCRIPTION/ANALYSIS (annotated form):
SIGNIFICANCE:
AREAS OF SIGNIFICANCE: COMMERCECOMMUNITY PLANNINGECONOMICS
EXPLORATION/SETTLEMENT X GOVERNMENTAL MILITARY RELIGION SCIENCE
THEATRE TRANSPORTATION TOURISM OTHER(specify)
INDUSTRY ARCHITECTURE X
HISTORIC ASSOCIATIONS (be concise):
PROMINENT OCCUPANT/HISTORIC ASSOCIATION(S) Built as residence for early 20th century businessman, William Grant.
RELATIONSHIP TO LOCAL DEVELOPMENT Illustrates the character of the residential district during the first decade of the twentieth century.  CULTURAL AFFILIATIONS
ARCHITECTURAL MERIT A good representative of the Neo-Colonial style.
MAJOR ARCH. FORM/MATERIAL
ENGINEERING/STRUCTURAL_
DISTRICT/STREETSCAPE CONTRIBUTION
DISCUSSION AS REQUIRED:
CONTEXT: ISOLATED/RURAL RESIDENTIAL STREETX COMMERCIAL CENTRAL SQUARE
CBD: OTHER:
CDD. OTREN.
BIBLIOGRAPHY/SOURCES: SEE SURVEY REPORT BIBLIOGRAPHY
LISTING IN OTHER SURVEYS:
NATIONAL REGISTER STATUS:
LISTED DETERMINED ELIGIBLE DETERMINED NOT ELIGIBLE NOT EVALUATED
COMMENTS/DEVELOPMENT PLANS/THREATS:
<u>-</u>
SURVEYOR Woodward SURVEY DATE 1985 DATE FORM COMPLETED 6/85

Flagstaff Multiple	COUNTY: Coconino SURVEY SITE: 2-27
SURVEY AREA NAME: Resource Area	USGS QUAD:
HISTORIC NAME: house.	T R S / ½ OF THE ½
ADDRESS/LOCATION: 611 N. Leroux	
CITY/TOWN: Flagstaff	
TAX PARCEL NUMBER: 101-8- 20	
OWNER: Millen, Edward and Anne.	
OWNER ADDRESS: 1541 F. Camelback, Phoenix, AZ	
HISTORIC USE: residence	A. A.
PRESENT USE: residence.	
BUILDING TYPE: houses	
STYLE:N/A -	
CONSTRUCTION DATE: post historic	
BRIEF DESCRIPTIVE STATEMENT:	Tr.
one story/ - CMU/ - gable roof/	
aluminum sliders	
	The state of the s
ALTERATIONS:	
• .	PHOTOGRAPHER: Jim Woodward
<b>(</b>	DATE: 6/85 VIEW: SW
	NEGATIVE NUMBER: FMRA- 1-19
	SKETCH MAP:
CONTEXT: RESIDENTIAL STREETSCAPE X	
COMMERCIAL	SEE ATTACHED
TOWN SQUARE	SURVEY MAP
CBD	
ISOLATED/RURAL	
SURVEYOR: Jim Woodward	
DATE: June 1985	
	·
	·

Flagstaff Multiple	COUNTY: Coconino SURVEY SITE: 2-28
SURVEY AREA NAME: Resource Area	USGS QUAD:
HISTORIC NAME: 2 houses	TRS/½ OF THE½
ADDRESS/LOCATION: 519 N. Leroux	
CITY/TOWN: Flagstaff	
TAX PARCEL NUMBER: 101-9-13	
OWNER: Loren, J. Larry	
OWNER ADDRESS: 519 N. Leroux; Flag. AZ	
HISTORIC USE: residence	
PRESENT USE: quasi public	
BUILDING TYPE: house	
STYLE: <u>Bungalow/Period Revival</u>	
CONSTRUCTION DATE: 1901-1910	
BRIEF DESCRIPTIVE STATEMENT:	
brick/gable roof/1½ stories;	
indistinguishable as two residences	
<u>'</u>	
ALTERATIONS:	
irreversible modifications connecting	
both residences	PHOTOGRAPHER: Jim Woodward
	DATE: 6/85 VIEW: SW
	NEGATIVE NUMBER: FMRA- 1-22
	SKETCH MAP:
CONTEXT: RESIDENTIAL STREETSCAPE X	1
COMMERCIAL	SEE ATTACHED
TOWN SQUARE	SURVEY MAP
CBD	
ISOLATED/RURAL	
1002/11/20/11011112	
SURVEYOR: Jim Woodward	
DATE: June 1985	ł
	i

Flagstaff Multiple SURVEY AREA NAME: Resource Area	COUNTY: Coconino SURVEY SITE: 5-13
HISTORIC NAME: 2 buildings	USGS QUAD: T R S / ½ OF THE ½
ADDRESS/LOCATION: 10-17 W. Cherry	T R S / ½ OF THE ½
CITY/TOWN: Flagstaff	
TAX PARCEL NUMBER: 101-13-3	
OWNER: Bishop of R.C. Church, Phx.Dioces	
OWNER ADDRESS: Phx., AZ 85006 HISTORIC USE: N/A	
PRESENT USE: church	
BUILDING TYPE: church STYLE: N/A	
CONSTRUCTION DATE: post historic	
DDIES DECODIDATIVE CTATEMENT.	
BRIEF DESCRIPTIVE STATEMENT:	
2 story/CMU/gable roof	
,	
ALTERATIONS	
ALTERATIONS:	
·	PHOTOGRAPHED. Jim Woodward
	THOTOGRAFILEX.
	DATE: 6/85 VIEW: N
	NEGATIVE NUMBER: FMRA-6-31
	SKETCH MAP:
V	4
CONTEXT: RESIDENTIAL STREETSCAPE X	
COMMERCIAL	SEE ATTACHED SURVEY MAP
TOWN SQUARE	
CBD	
ISOLATED/RURAL	
SURVEYOR: Jim Woodward	
DATE:June 1985	

Flagstaff Multiple	COUNTY: Coconino SURVEY SITE: 5-25
SURVEY AREA NAME: Resource Area	USGS QUAD:
HISTORIC NAME: House	T R S / ¾ OF THE ¾
ADDRESS/LOCATION: 322 N. Beaver	
CITY/TOWN: Flagstaff	
TAX PARCEL NUMBER: 101-13-6	
OWNER: Bellar, Lee & Sharon	
OWNER ADDRESS: residence	
HISTORIC USE: residence	
PRESENT USE: house	
BUILDING TYPE: Period Revival/Bungalow	
STYLE: <u>1890-1892</u>	
CONSTRUCTION DATE:	
BRIEF DESCRIPTIVE STATEMENT:	
<pre>1 story/wood frame/gable roof/diagonal</pre>	
redwood siding/double hung windows	
•	
ALTERATIONS:	
Inappropriate wall sheathing modifications	PHOTOGRAPHER: Jim Woodward
	DATE: 6/85 VIEW: E
	NEGATIVE NUMBER: FMRA- 7-5
	SKETCH MAP:
CONTEXT: RESIDENTIAL STREETSCAPE X	
COMMERCIAL	SEE ATTACHED
TOWN SQUARE	SURVEY MAP
CBD	
ISOLATED/RURAL	
SURVEYOR: Jim Woodward	
DATE: June 1985	
·	

Flagstaff Multiple	COUNTY: Coconino SURVEY SITE: 5-26
SURVEY AREA NAME: Resource Area	USGS QUAD:
HISTORIC NAME: House	T R S / ½ OF THE ½
ADDRESS/LOCATION: 404 N. Beaver	
CITY/TOWN: Flagstaff	
TAX PARCEL NUMBER: 101-12-13	
OWNER: Croxen, Fred and Cynthia	
OWNER ADDRESS: Box 542, Flagstaff, AZ 85002	
HISTORIC USE: residence	
PRESENT USE: residence	A
BUILDING TYPE: house	
STYLE: N/A	
CONSTRUCTION DATE:/post historic	
BRIEF DESCRIPTIVE STATEMENT:	
l story/wood frame/gable roof/steel	
casement windows/	
ALTERATIONS:	
	The second second
3 ∪e.	PHOTOGRAPHER:Jim Woodward
	DATE: 6/85 VIEW: NE
	NEGATIVE NUMBER: FMRA-7-6
	SKETCH MAP:
CONTEXT: RESIDENTIAL STREETSCAPE X	
COMMERCIAL	SEE ATTACHED
TOWN SQUARE	SURVEY MAP
CBD	
ISOLATED/RURAL	
SURVEYOR: Jim Woodward	
DATE: June 1985	

Flagstaff Multiple	COUNTY: Coconino SURVEY SITE: 5-26A
SURVEY AREA NAME: Resource Area	USGS QUAD:
HISTORIC NAME: House	TRS/¼ OF THE¾
ADDRESS/LOCATION: 410 N. Beaver	UTM
CITY/TOWN: Flagstaff	
TAX PARCEL NUMBER: 101-12-14	
OWNER: Olsen, Mattie L.	
OWNER ADDRESS: P.O. Box 57, Holbrook, AZ 86025	
HISTORIC USE: N/A	
PRESENT USE: residence	
BUILDING TYPE: house	
STYLE: N/A	
CONSTRUCTION DATE: post historic	
BRIEF DESCRIPTIVE STATEMENT:	
1 story/asbestos tile/gable roof	
ALTERATIONS:	
·	DATE: 6/85 VIEW: NE
	NEGATIVE NUMBER: FMRA- 20-33
	SKETCH MAP:
CONTEXT: RESIDENTIAL STREETSCAPE X	
COMMERCIAL	SEE ATTACHED SURVEY MAP
TOWN SQUARE	JONVEY THE
CBD	
ISOLATED/RURAL	
SURVEYOR: Jim Woodward	
DATE: June 1985	

Flagstaff Multiple	COUNTY: Coconino SURVEY SITE: 5-28
SURVEY AREA NAME: Resource Area	USGS QUAD:
HISTORIC NAME: 2 buildings	T R S / ½ OF THE ½
ADDRESS/LOCATION:	
CITY/TOWN: Flagstaff	
TAX PARCEL NUMBER: 101-12- 17	
OWNER: Wons, Albert D. and Janet	
OWNER ADDRESS: 410 Navajo Road, Flagstaff, AZ	
HISTORIC USE: N/A _86001	
PRESENT USE: multi-residence -	
BUILDING TYPE: multi-residence -	
STYLE: N/A -	
CONSTRUCTION DATE: post historic/	
BRIEF DESCRIPTIVE STATEMENT:	**************************************
1-2 story/CMU - frame/gable roof - folded	
plate roof.	
•	Part of the second of the seco
	<b>3 3 3 6 1</b>
ALTERATIONS:	
	PHOTOGRAPHER: Jim Woodward
	DATE: 6/85 VIEW: SE
	NEGATIVE NUMBER: FMRA- 7-9'
	SKETCH MAP:
CONTEXT: RESIDENTIAL STREETSCAPE X	
COMMERCIAL	SEE ATTACHED
TOWN SQUARE	SURVEY MAP
CBD	
ISOLATED/RURAL	
SURVEYOR: Jim Woodward	
DATE: June 1985	


Flagstaff Multiple	COUNTY: Coconino SURVEY SITE: 5-29
SURVEY AREA NAME: Resource Area	USGS QUAD:
HISTORIC NAME: building	T R S / 1/4 OF THE 1/4
ADDRESS/LOCATION: 500 N. Beaver	
CITY/TOWN: Flagstaff	<b>→</b>
TAX PARCEL NUMBER: 101-9-10	
OWNER: Menne, David and Martha	
OWNER ADDRESS: 500 N. Beaver, Flagstaff, AZ HISTORIC USE: residence	
PRESENT USE: commercial	
BUILDING TYPE: house	
STYLE:N/A	
CONSTRUCTION DATE: post historic	
BRIEF DESCRIPTIVE STATEMENT:	
1 story/stone/hip roof/steel casement	
windows	
	31
ALTERATIONS:	
	PHOTOGRAPHER: Jim Woodward
-	DATE: 6/85 VIEW: NE
	NEGATIVE NUMBER: FMRA-7-10
	SKETCH MAP:
CONTEXT: RESIDENTIAL STREETSCAPE X	
COMMERCIAL	SEE ATTACHED
TOWN SQUARE	SURVEY MAP
CBD	ļ
ISOLATED/RURAL	
SURVEYOR: Jim Woodward	
DATE: June 1985	
DATE. Suite 1703	
,	
·	

Flagstaff Multiple	COUNTY: Coconino SURVEY SITE: 5-38
SURVEY AREA NAME: Resource Area	USGS QUAD:
HISTORIC NAME: House	T R S / 1/4 OF THE 1/4
ADDRESS/LOCATION: 10 W. Dale	
CITY/TOWN: Flagstaff	
TAX PARCEL NUMBER: 101-12-12	
OWNER: Zarski, John & Susan	
OWNER ADDRESS: 10 W. Dale; Flagstaff, AZ	
HISTORIC USE:N/A	
PRESENT USE: residence	
BUILDING TYPE: house	
STYLE: unknown	
CONSTRUCTION DATE: post historic	
BRIEF DESCRIPTIVE STATEMENT:	
l story/wood frame/gable roof	
ALTERATIONS:	
	PHOTOGRAPHER: Jim Woodward
	DATE: 6/85 VIEW: NW
	NEGATIVE NUMBER: FMRA- 7-21
	SKETCH MAP:
CONTEXT: RESIDENTIAL STREETSCAPE X	
COMMERCIAL	SEE ATTACHED
TOWN SQUARE	SURVEY MAP
CBD	
ISOLATED/RURAL	
SURVEYOR: Jim Woodward	
DATE: June 1985	

	Flagstaff Multiple	COUNTY: Coconino SURVEY SITE: 6-7A
SURVEY AREA NAME:	Resource Area	USGS QUAD:
HISTORIC NAME.	Church	TRS/¼ OF THE ¼
ADDRESS/LOCATION:	510 N. Leroux	UTM
CITY/TOWN: Fla	gstaff	MAN AND AND AND AND AND AND AND AND AND A
TAX PARCEL NUMBER:	101-9-3A	
	an Universalist Fellowship	
OWNER ADDRESS: B	ox 1151, Flagstaff, AZ	
HISTORIC USE:	N/A	
PRESENT USE: chu	rch	
BUILDING TYPE: chu	rch	
STYLE: N/A		
CONSTRUCTION DATE:_	post historic	
BRIEF DESCRIPTIVE S	TATEMENT:	
1 story/redwoo	d siding/gable roofs	
ALTERATIONS:		DATE: 6785 VIEW: E NEGATIVE NUMBER: FMRA- 20-35
		SKETCH MAP:
	TIAL STREETSCAPEX	
	IAL	SEE ATTACHED SURVEY MAP
ŧ	UARE	SURVET PIAI
ISOLATE	D/RURAL	
SURVEYOR: Jin	m Woodward	
DATE: J		

IDENTIFICATION Flagstaff Multiple SURVEY AREA NAME: Resource Area	COUNTY: Coconino SURVEY SITE: 6-8 USGS QUAD:
HISTORIC NAME:	T R S / ¼ OF THE ¼
ADDRESS/LOCATION: 15 E. Elm	UTM
CITY/TOWN: Flagstaff	Description (contd.)
TAX PARCEL NUMBER: 101-12-7	ROOF TYPE: gable
OWNER: Sweitzer, Mary & Paul	ROOF SHEATHING: asphalt shingles
OWNER ADDRESS: 15 E. Elm	
Flagstaff, AZ 86001	EAVES TREATMENT: no-eave/ cornice facia
HISTORIC USE: residence	and returns
PRESENT USE: residence	WINDOWS: 1/1 double hung wood
BUILDING TYPE: house	
STYLE: Period Revival	ENTRY: offset veranda at side - wood
CONSTRUCTION DATE: 1916-1935	door
ARCHITECT/BUILDER:	PORCHES:
INTEGRITY: altered minor	
CONDITION: good	STOREFRONTS: Not Applicable
DESCRIPTION	
STORIES: 1 DIMENSIONS: (1) 20 (w) 30	NOTABLE INTERIOR: Unknown
STRUCTURAL MATERIAL: unknown	·
	OUTBUILDINGS: garage
FOUNDATION MATERIAL: concrete	
	ALTERATIONS:
WALL SHEATHING: stucco	
	PHOTOGRAPH
APPLIED ORNAMENT:	PHOTOGRAPHER: Woodward
SKETCH MAP:	

See Attached Survey Map



ADDITIONAL DESCRIPTION/ANALYSIS (annotated form):
SIGNIFICANCE:
AREAS OF SIGNIFICANCE: COMMERCE COMMUNITY PLANNING ECONOMICS
EXPLORATION/SETTLEMENT X GOVERNMENTAL MILITARY RELIGION SCIENCE
THEATRETRANSPORTATIONTOURISMOTHER(specify)
INDUSTRY ARCHITECTURE X
HISTORIC ASSOCIATIONS (be concise):
PROMINENT OCCUPANT/HISTORIC ASSOCIATION(S)
RELATIONSHIP TO LOCAL DEVELOPMENT Illustrates the continued growth of the residential district during the second and third decades of the 20th century.  CULTURAL AFFICIATIONS
ARCHITECTURAL MERIT A good representative of the Bungalow style form with stylistic variation in Period Revival detailing. MAJOR ARCH. FORM/MATERIAL
ENGINEERING/STRUCTURAL
DISTRICT/STREETSCAPE CONTRIBUTION
DISCUSSION AS REQUIRED:
CONTEXT: ISOLATED/RURAL RESIDENTIAL STREET_x COMMERCIAL CENTRAL SQUARE
CBD:OTHER:
BIBLIOGRAPHY/SOURCES: SEE SURVEY REPORT BIBLIOGRAPHY
LISTING IN OTHER SURVEYS:
NATIONAL REGISTER STATUS:
LISTED DETERMINED ELIGIBLE DETERMINED NOT ELIGIBLE NOT EVALUATED
DETENTINES ESTATES DETENTINES NOT ESTATES.
COMMENTS/DEVELOPMENT PLANS/THREATS:
CUDVENOD
SURVEYOR SURVEY DATE DATE FORM COMPLETED 6/85

SURVEY ARE	Flagstaff Multiple A NAME: Resource Area	COUNTY: Coconino SURVEY SITE: 6-24 USGS QUAD:
E .		
ADDRESS/LO	AME: House CATION: 507 N. Agassiz	TR_S_/ ½ 0F THE ½
	Flagstaff	
	NUMBER: 101-10-7	
	eger, Christy H.	
HISTORIC U	ESS: 3726 E. Stanford Dr. Paradise Valley, AZ 85253 SE: N/A	
	E:residence	
	YPE: house	
STYLE:	N/A	
CONSTRUCTI	ON DATE: post historic	
BRIEF DESC	RIPTIVE STATEMENT:	
1 story/	/CMU/gable roof	
	•	
ŀ	·	
ALTERATION:	S:	
		PHOTOGRAPHER: Jim Woodward
		DATE: 6/85 VIEW: W
		NEGATIVE NUMBER: FMRA-9-28
		SKETCH MAP:
CONTEXT:	RESIDENTIAL STREETSCAPE X	
	COMMERCIAL	SEE ATTACHED
	TOWN SQUARE	SURVEY MAP
	CBD	
	ISOLATED/RURAL	
	l	
SURVEYOR:_	Jim Woodward	
DATE:	June 1985	

	Flagstaff Multiple	COUNTY: Coconino SURVEY SITE:	6-27
SURVEY AREA	NAME: Resource Area	USGS QUAD:	
HISTORIC NA	ME:house	TRS/_ ¼ OF THE	14
ADDRESS/LOC	ATION: 112 E. Elm	UTM	
•	Flagstaff		
TAX PARCEL	NUMBER: 101-10- 13		
OWNER: Kidi	ney, Allen D. and Elizableth		
OWNER ADDRE	SS: 112 E. Elm, Flagstaff, AZ 86001		
HISTORIC US	E:N/A		
PRESENT USE	:residence		
BUILDING TY	PE: house		
1	N/A		
CONSTRUCTIO	N DATE: post historic		
BRIEF DESCR	IPTIVE STATEMENT:		
1 story/.	aluminum siding/		
gable roo	f		70
		· · · · · · · · · · · · · · · · · · ·	TAY.
	·		
ALTERATIONS	:	and the second	
Ì			
	*	DATE: 6/85 VIEW: NW	
		NEGATIVE NUMBER: FMRA- 9-33	
)		SKETCH MAP:	
		4	
CONTEXT:	RESIDENTIAL STREETSCAPE X		
	COMMERCIAL	SEE ATTACHED SURVEY MAP	
	TOWN SQUARE	SURVEI FIAT	
	CBD		
	ISOLATED/RURAL	1	
CHDVEVOD.	Jim Woodward		
I			
DATE:	June 1985		

Flagstaff Multiple	COUNTY: Coconino SURVEY SITE: 6-27A
SURVEY AREA NAME: Resource Area	USGS QUAD:
HISTORIC NAME: House	TRS/14 OF THE14
ADDRESS/LOCATION: 106 E. Elm	UTM
CITY/TOWN: Flagstaff	
TAX PARCEL NUMBER: 101-10-12	
OWNER: Kidney, Allen D. and Elizabeth	
OWNER ADDRESS: 112 E. Elm, Flagstaff, AZ 8600	
HISTORIC USE: N/A	
PRESENT USE: residence	
BUILDING TYPE: house	
STYLE: N/A	
CONSTRUCTION DATE: post historic	
BRIEF DESCRIPTIVE STATEMENT:	
1 story/ brick/gable roof  ALTERATIONS:	
	DATE: 6/85 VIEW:
	NEGATIVE NUMBER: FMRA- 21-3
	SKETCH MAP:
	SKE TOTT TWITE
CONTEXT: RESIDENTIAL STREETSCAPE X  COMMERCIAL	SEE ATTACHED
TOWN SQUARE	SURVEY MAP
CBD	
ISOLATED/RURAL	
SURVEYOR: Jim Woodward	┪
DATE: June 1985	

	Flagstaff Multiple	COUN	TY: Co	coninc	) <u>S</u>	URVEY	SITE:	6-27B	
SURVEY ARE	A NAME: Resource Area								
HISTORIC N	AME: House	Т	_ R	S	_ /_	<u></u> ¼ 0	F THE	1	<u> </u>
	CATION: 102 E. Elm	UTM_					-		
CITY/TOWN:	Flagstaff		•	ىد	N.			1.60	
	NUMBER: 101-10-13	ŀ		3				R	
OWNER:	Skinner, David and Barhara				i Jan 1944.			]/ [	
					1				
HISTORIC U	SE: N/A Creek Star Route Box 15				1	A		3	
PRESENT US	:residence			~~			***		
BUILDING T	YPE: house			<del></del>	4/				
STYLE:		l							1
CONSTRUCTION	ON DATE: post historic	ŀ		7	- /				
				7					
BRIEF DESC	RIPTIVE STATEMENT:			i	Part of the last o			100	
									a.
1 st	ory/CMU/gable roof	İ				-			
				3		. 4			1 m
				*			-		
				N					The state of the s
					3. I		va.		
		A.	,	7					3,7
ALTERATION:	S:								
		1	130						
Ì		SA. 4.					Ì		. 8
	•	DATE:	67	85		IEW:	NW		
		NEGAT	TIVE N	UMBER:	FM	RA- 21-	-2		
		SKETO	CH MAP	<b>):</b>					
		l							
CONTEXT:	RESIDENTIAL STREETSCAPE_X								
	COMMERCIAL				ATTAC				
	TOWN SQUARE			SUKV	EY MA	r			
	CBD								
	ISOLATED/RURAL								
CUBUSUCS	Lim Hoodroand						,		
SURVEYOR:									
DATE:	June 1985								
	•								

THE DITTE THE CITE	THOI DIEL LIVE DIVIDIES
IDENTIFICATION Flagstaff Multiple Resource Area	COUNTY: Coconino SURVEY SITE: 6-48
	USGS QUAD:
HISTORIC NAME: House	T R S / ¼ OF THE ¼
ADDRESS/LOCATION: 410 N. Agassiz Flagstaff	UTM
CITY/TOWN:	Description (contd.)
TAX PARCEL NUMBER: 101-11-10	ROOF TYPE: gable
OWNER: Gantt, Barbara	ROOF SHEATHING: asphalt shingles
OWNER ADDRESS: 410 N. Agassiz	
Flagstaff, AZ 86001	EAVES TREATMENT: exposed rafters
HISTORIC USE: residence	
PRESENT USE: residence	WINDOWS: multi-lite/1 double hung wood
BUILDING TYPE: house	
STYLE: Bungalow	ENTRY: offset/recessed wood door
CONSTRUCTION DATE: 1910-1916	
ARCHITECT/BUILDER:	PORCHES: recessed - corner entry porch
INTEGRITY: altered minor	
CONDITION: good	STOREFRONTS: Not Applicable
DESCRIPTION	_
STORIES: 1 DIMENSIONS: (1) 30 (w) 30	NOTABLE INTERIOR: Unknown
STRUCTURAL MATERIAL: wood	
	OUTBUILDINGS: garage
FOUNDATION MATERIAL: concrete	
	ALTERATIONS:
WALL SHEATHING: asbestos tile	
	PHOTOGRAPH
APPLIED ORNAMENT:	PHOTOGRAPHER: Woodward
SKETCH MAP:	
1.0 <b>1</b> .0.0.	
See Attached . Survey Map	



ADDITIONAL DESCRIPTION/ANALYSIS (annotated form):
SIGNIFICANCE:
AREAS OF SIGNIFICANCE: COMMERCE COMMUNITY PLANNING ECONOMICS
EXPLORATION/SETTLEMENT X GOVERNMENTAL MILITARY RELIGION SCIENCE
THEATRE TRANSPORTATION TOURISM OTHER(specify) INDUSTRY ARCHITECTURE X
HISTORIC ASSOCIATIONS (be concise):
PROMINENT OCCUPANT/HISTORIC ASSOCIATION(S) Occupied in 1929 by J.B. Ormond, Chief Clerk, Dispursing Department of the Babbitt Brothers Trading Co.
RELATIONSHIP TO LOCAL DEVELOPMENT  Flagstaff's second major building boom.  CULTURAL AFFILIATIONS
ARCHITECTURAL MERIT A good representative of the Bungalow style.
MAJOR ARCH. FORM/MATERIAL
ENG INEER ING/STRUCTURAL
DISTRICT/STREETSCAPE CONTRIBUTION_
DISCUSSION AS REQUIRED:
CONTEXT: ISOLATED/RURAL RESIDENTIAL STREET_X COMMERCIAL CENTRAL SQUARE
CBD: OTHER:
BIBLIOGRAPHY/SOURCES: SEE SURVEY REPORT BIBLIOGRAPHY
LISTING IN OTHER SURVEYS:
NATIONAL REGISTER STATUS:
LISTED DETERMINED ELIGIBLE DETERMINED NOT ELIGIBLE NOT EVALUATED
COMMENTS/DEVELOPMENT PLANS/THREATS:
SURVEYOR Woodward SURVEY DATE 1985 DATE FORM COMPLETED 6/85

### **United States Department of the Interior** National Park Service

# National Register of Historic Places Continuation Sheet

Section number	Page

North End Historic Residential District (Flagstaff MRA) Coconino County, ARIZONA

ADDITIONAL DOCUMENTATION APPROVAL

Keeper Any Federman 8/30/89



### ARIZONA STATE PARKS

800 W. WASHINGTON SUITE 415 PHOENIX, ARIZONA 85007 TELEPHONE 602-542-4174

> ROSE MOFFORD GOVERNOR

STATE PARKS BOARD MEMBERS

> JONI BOSH CHAIR PHOENIX

WILLIAM G. ROE VICE CHAIR TUCSON

RONALD PIES SECRETARY

ELIZABETH A. DRAKE PHOENIX

DEAN M. FLAKE SNOWFLAKE

DUANE MILLER SEDONA

M. JEAN HASSELL STATE LAND COMMISSIONER

KENNETH E. TRAVOUS
EXECUTIVE DIRECTOR

COURTLAND NELSON
DEPUTY DIRECTOR

July 27, 1989

Ms. Carol D. Shull Keeper of the National Register National Register of Historic Places National Park Service -413 P. O. Box 37127 U. S. Department of the Interior Washington, D. C. 20013-7127 NG-4

Re: National Register Delistings or Nomination Amendments

Dear Ms. Shull:

This letter is to advise you of an error in my letter of July 12, 1989, which described two demolished properties as individually listed as part of the Flagstaff MRA. To correct the error, the H. D. Ross House and the E. M. Doe House were listed as contributing properties in the North End Historic Residential District, a component of the Flagstaff MRA. As per our phone conversation with Amy Schlagel, I understand that an amendment to the district nomination will change these two properties to "noncontributors", rather than "delist" them.

If you have any further questions regarding these properties, please do not hesitate to call me or Kathy McKoy.

Sincerely,

Shereen Lerner, Ph.D.

State Historic Preservation Officer

IDENTIFICATION Flagstaff Multiple SURVEY AREA NAME: Resource Area	COUNTY: Coconino SURVEY SITE: 5-40 USGS QUAD:
HISTORIC NAME: E.M. Doe House	T R S / ½ OF THE ½
ADDRESS/LOCATION: 405 N. Beaver	UTM
CITY/TOWN: Flagstaff	Description (contd.)
TAX PARCEL NUMBER: 100-4-1	ROOF TYPE: gable
OWNER: Reid, Tom & Ruth	ROOF SHEATHING: asphalt shingles
OWNER ADDRESS: 613 N. Williams Rd.	
Flagstaff, AZ 86001	EAVES TREATMENT: box cornice
HISTORIC USE: residence	
PRESENT USE: residence	WINDOWS: 1/1 double hung wood; prism
BUILDING TYPE: house	glass/1 double hung wood
STYLE: Queen Anne	ENTRY: offset/recessed 1 lite/1 panel
CONSTRUCTION DATE: 1895-1901	original wood door
ARCHITECT/BUILDER:	PORCHES: hip roof recessed entry porch
INTEGRITY: altered minor	with turned wood columns
CONDITION: good	STOREFRONTS: Not Applicable
DESCRIPTION	
STORIES: 1 DIMENSIONS: (1) 40 (w) 45	NOTABLE INTERIOR: Unknown
STRUCTURAL MATERIAL: wood	
	OUTBUILDINGS: garage
FOUNDATION MATERIAL: stone	
	ALTERATIONS: addition to north with steel
WALL SHEATHING: asbestos tile	casement window
	PHOTOGRAPH
APPLIED ORNAMENT:	PHOTOGRAPHER: Woodward

SKETCH MAP:

See Attached Survey Map



SIGNIFICANCE:	
AREAS OF SIGNIFICANCE: CO	DMMERCE COMMUNITY PLANNING ECONOMICS
EXPLORATION/SETTLEMEN	X GOVERNMENTAL MILITARY RELIGION SCIENCE
THEATRE TRANSPORTA	TIONTOURISMOTHER(specify) ITECTURE_X
HISTORIC ASSOCIATIONS (be PROMINENT OCCUPANT/HI his residencey at the	STORIC ASSOCIATION(S) A member of the Arizona Supreme Court during his location, Flagstaff pioneer/attorney Edward M. Doe (cont.)
RELATIONSHIP TO LOCAL CULTURAL AFFILIATIONS	during Flagstail's first major building boom.
ARCHITECTURAL MERIT_	A good representative of the Queen Anne Cottage.
MAJOR ARCH. FORM/MATER	IAL
ENGINEERING/STRUCTURAL	
DISTRICT/STREETSCAPE ( DISCUSSION AS REQUIRED	):
DISCUSSION AS REQUIRED  had become regarded a practicing attorn	as one of the Southwest's most brilliant lawyers. Doe was by in Flagstaff from 1887 until his appointment to the bench eved as Coconino County's first appointed County Attorney in
DISCUSSION AS REQUIRED had become regarded a practicing attorning in 1909. He had set 1891 and was elected	as one of the Southwest's most brilliant lawyers. Doe was by in Flagstaff from 1887 until his appointment to the bench eved as Coconino County's first appointed County Attorney in
DISCUSSION AS REQUIRED had become regarded a practicing attorn in 1909. He had se 1891 and was elected  CONTEXT: ISOLATED/RURAL CBD: OTHER:	as one of the Southwest's most brilliant lawyers. Doe was by in Flagstaff from 1887 until his appointment to the bench eved as Coconino County's first appointed County Attorney in lagain in 1902.  RESIDENTIAL STREET X COMMERCIAL CENTRAL SQUARE
DISCUSSION AS REQUIRED had become regarded a practicing attorn in 1909. He had se 1891 and was elected  CONTEXT: ISOLATED/RURAL CBD: OTHER:	as one of the Southwest's most brilliant lawyers. Doe was by in Flagstaff from 1887 until his appointment to the bench wed as Coconino County's first appointed County Attorney in leagain in 1902.
DISCUSSION AS REQUIRED had become regarded a practicing attorn in 1909. He had se 1891 and was elected  CONTEXT: ISOLATED/RURAL CBD: OTHER:	as one of the Southwest's most brilliant lawyers. Doe was by in Flagstaff from 1887 until his appointment to the bench eved as Coconino County's first appointed County Attorney in lagain in 1902.  RESIDENTIAL STREET X COMMERCIAL CENTRAL SQUARE
DISCUSSION AS REQUIRED had become regarded a practicing attorn in 1909. He had se 1891 and was elected  CONTEXT: ISOLATED/RURAL CBD:OTHER:_	as one of the Southwest's most brilliant lawyers. Doe was by in Flagstaff from 1887 until his appointment to the bench eved as Coconino County's first appointed County Attorney in lagain in 1902.  RESIDENTIAL STREET X COMMERCIAL CENTRAL SQUARE  SEE SURVEY REPORT BIBLIOGRAPHY
DISCUSSION AS REQUIRED had become regarded a practicing attorn in 1909. He had se 1891 and was elected  CONTEXT: ISOLATED/RURAL CBD:OTHER:_	as one of the Southwest's most brilliant lawyers. Doe was by in Flagstaff from 1887 until his appointment to the bench eved as Coconino County's first appointed County Attorney in lagain in 1902.  RESIDENTIAL STREET X COMMERCIAL CENTRAL SQUARE  SEE SURVEY REPORT BIBLIOGRAPHY
DISCUSSION AS REQUIRED had become regarded a practicing attorn in 1909. He had se 1891 and was elected  CONTEXT: ISOLATED/RURAL CBD:OTHER:  BIBLIOGRAPHY/SOURCES:  LISTING IN OTHER SURVEYS: NATIONAL REGISTER STATUS:	as one of the Southwest's most brilliant lawyers. Doe was by in Flagstaff from 1887 until his appointment to the bench eved as Coconino County's first appointed County Attorney in lagain in 1902.  RESIDENTIAL STREET X COMMERCIAL CENTRAL SQUARE  SEE SURVEY REPORT BIBLIOGRAPHY

IDENTIFICATION Flagstaff Multiple SURVEY AREA NAME: Resource Area	COUNTY: Coconino SURVEY SITE: 5-44 USGS QUAD:
HISTORIC NAME: H.D. Ross House	TRS/½ OF THE½
ADDRESS/LOCATION: 421 N. Humphreys	UTM
CITY/TOWN: Flagstaff	Description (contd.)
TAX PARCEL NUMBER: 101-4-15	ROOF TYPE: gable
OWNER: Yost, Bernetta L.	ROOF SHEATHING: asphalt shingles
OWNER ADDRESS: Box 164	
Flagstaff, AZ 86002	EAVES TREATMENT: box cornice
HISTORIC USE: residence	
PRESENT USE: residence	WINDOWS: 1/1 double hung wood; bay
BUILDING TYPE: house	window
STYLE: Queen Anne	ENTRY: offset/recessed - 1 lite/3 panel
CONSTRUCTION DATE: ca.1885-1890	original door
ARCHITECT/BUILDER:	PORCHES: offset/recessed - hip roof
INTEGRITY: altered minor	with beaded wood columns
CONDITION: good	STOREFRONTS: Not Applicable
DESCRIPTION	
STORIES: 1 DIMENSIONS: (1) 35 (w) 35	NOTABLE INTERIOR: Unknown
STRUCTURAL MATERIAL: wood	
	OUTBUILDINGS:
FOUNDATION MATERIAL: stone	
<del></del>	ALTERATIONS:
WALL SHEATHING: asbestos tile	
	PHOTOGRAPH
APPLIED ORNAMENT:	PHOTOGRAPHER: Woodward
SKETCH MAP:	
See Attached	
Survey Map	
・ 「	The two
and the state of t	
· · · · · · · · · · · · · · · · · · ·	The state of the s

ADD I	TIONAL DESCRIPTION/ANALYSIS (annotated form):
	IFICANCE: AS OF SIGNIFICANCE: COMMERCE COMMUNITY PLANNING ECONOMICS  EXPLORATION/SETTLEMENT GOVERNMENTAL MILITARY RELIGION SCIENCE  THEATRE TRANSPORTATION TOURISM OTHER(specify)  INDUSTRY ARCHITECTURE X
	ORIC ASSOCIATIONS (be concise):  PROMINENT OCCUPANT/HISTORIC ASSOCIATION(S) H.D. Ross built and occupied this house while a resident of Flagstaff from 1885 until 1894. During that time he emerged (correction of the residential distriction of the concise):  RELATIONSHIP TO LOCAL DEVELOPMENT Illustrates the character of the residential distriction of the concentration of the queen anne Cottage; one of during its earliest years of development.  ARCHITECTURAL MERIT An important representative of the Queen Anne Cottage; one of MAJOR ARCH. FORM/MATERIAL  ENGINEERING/STRUCTURAL  DISTRICT/STREETSCAPE CONTRIBUTION  DISCUSSION AS REQUIRED:  as one of the territorie's most prominent lawyers. He served as the District Attorney for Yavapai County in 1889-90 and Coconino County 1891-92. In 1893 he was elected to the Territorial Legislature. He eventually was elected a member of the Arizona Supreme Court in 1911, and Chief Justice in 1915.
CONT	EXT: ISOLATED/RURAL RESIDENTIAL STREETX COMMERCIAL CENTRAL SQUARE CBD: OTHER:
RTRI	IOGRAPHY/SOURCES: SEE SURVEY REPORT BIBLIOGRAPHY
NATI	ING IN OTHER SURVEYS:  ONAL REGISTER STATUS:  ED DETERMINED ELIGIBLE DETERMINED NOT ELIGIBLE NOT EVALUATED
COMM	ENTS/DEVELOPMENT PLANS/THREATS:
SURV	EYOR Woodward SURVEY DATE 1985 DATE FORM COMPLETED 6/85

)