NPS Form 10-900 OMB No. 1024-0018 (Rev. 10/90)

United States Department of the Interior National Park Service

Name of Property

Signature of Keeper





### National Register of Historic Places Registration Form

This form is for use in nominating or requesting determinations for individual properties and districts. See instructions in How to Complete the National Register of Historic Places Registration Form (National Register Bulletin 16A). Complete each item by marking "x" in the appropriate box or by entering the information requested. If any item does not apply to the property being documented, enter "N/A" for "not applicable." For functions, architectural classification, materials, and areas of significance, enter only categories and subcategories from the instructions. Place additional entries and narrative items on continuation sheets (NPS Form 10-900a). Use a typewriter, word processor, or computer, to complete all items.

Other name/site number:	
2. Location	
212 East Washington Street	not for publication
St. Francis	vicinity
state Kansas code KS county Cheyenne code 0	
3. State/Federal Agency Certification	215 Code 07750
J. State/Federal Agency Certification	
standards for registering properties in the National Register of Historic Place and professional requirements set forth in 36 CFR Part 60.  In my opinion, the property X meets does not meet the National Register of I recommend that this property be considered significant nationally X state ( See continuation sheet for additional comments.)  Signature of certifying official Date  Kansas State Historical Society  State or Federal agency and bureau  In my opinion, the property meets does not meet the National Register of See continuation sheet for additional comments.)	criteria. cewidelocally.
Signature of commenting or other official Date	
State or Federal agency and bureau	<u> </u>
4. National Park Service Certification	
I, hereby, certify that this property as  entered in the National Register.  See continuation sheet  determined eligible for the National Register.	

Date of Action

Property Name Cheyenne County Courthouse

Property Name Cheyenne	County Courthouse		
County and State Cheyenne	County, Kansas		Page <u>2</u>
5. Classification			
Ownership of Property	Category of Property	No. of Resour	ces within Property
private	X building(s)	contributing	noncontributing
X public-local	district		buildings
public-State	site		sites
public-Federal	structure		structures
	object		objects
요 하고 15일 등에 가는 경기를 받는다. 11일 일이 15일 등록 15일 기업을 하는 10일 등			0 Total
Name of related multiple pr Enter "N/A" if property is multiple property listing.)	not part of a		buting resources previously National Register:
Historic County Courthouse	es of Kansas	0	
6. Functions or Use			
Historic Functions (Enter categories from inst	ructions.)	Current Functi (Enter categor	ons ies from instructions.)
GOVERNMENT: County C	Courthouse	<u>GOVERNME</u>	NT: County Courthouse
	가 많은 하다 하는 것이 있다. 그리는 것이 하를 받는 것이다. 기계 전혀 보다 하는 이 속에 있는 것이 하지 않았습니다.		
		- 1 1 1 1 1 1 1 1 1 1 1 1 1 1 1 1 1 1 1	
7. Description			
Architectural Classificatio		Materials	
(Enter categories from inst	가게 하는 그들만 하는 사람들이 하는 사람들이 가는 사람들이 가는 사람들이 가는 사람들이 되고 있다.		ries from instructions.)
LATE 19 <sup>TH</sup> AND EARLY 20 <sup>TH</sup> CENTURY REVIVALS: Classical Revival		Foundation S7	ΓΟΝΕ: Limestone
		walls BRICK	함께 맞고 화가를 들어 하는데 그렇게 되었다.
			:: Limestone
		하게 되는 사람들이 되는 것 보고 되었다.	R: Composite Material
		R001 <u>0111131</u>	C. Composite iviaterial
		Other	
Narrative Description (Desc	ribe the historic and current co	ndition of the prop	erty on one or more
continuation sheets.)	스 (1) 12 1일		
시 보고 있다는 100kg (100kg) 등 100kg (100kg) 	는 사이를 하고 말로 있는 것이 하는 것이다. 그리고 말이 되었습니다. 그런 그런 그리고 있는 것이 없는 것이다.		
	가 하게 되었습니다. 1948년 1955년 - 1950년 1958년	'에서 이 그를 하고 있는 것을 됐네. 건강 한 물론 이 이 없다는 것이라고	(1) : 1 - 1 - 1 - 1 - 1 - 1 - 1 - 1 - 1 - 1
			선물 등 전기에 있다는 사람들이 되었다. 그런 사람 참 사람들은 사람들은 사용하는 것 같은 사람들이 되었다.
USDI/NPS NRHP Registration	Form		

8. Statement of Significance		
Applicable National Register Criteria (Mark "property for National Register listing.)	x" in one or more boxes for the c	riteria qualifying the
$\underline{X}$ A Property is associated with events that of our history.	: have made a significant contribu	tion to the broad patterns
B Property is associated with the lives of	of persons significant in our past	
$\underline{\underline{X}}$ C Property embodies the distinctive charge or represents the work of a master, or and distinguishable entity whose components	possesses high artistic values, o	or represents a significant
D Property has yielded, or is likely to y	yield, information important in pr	ehistory or history.
Criteria Considerations (Mark "x" in all the	boxes that apply.)	
A owned by a religious institution or use	ed for religious purposes.	
B removed from its original location.		
C a birthplace or a grave.	[요] 10 - 10 - 10 10 - 10 - 10 - 10 - 10 -	현실을 보고 있다. 그 12일 등록 전기를 하는다. 10일 등에 자신하는 12일 등 기술을 보고 있다.
D a cemetery.	가게 되어야 하시 않는데 보다 하는데 보다를 생각하고 있다. 그 나타를 들어 있는데 기를 들었다. 나를 다 말했다고 있다.	마리 마리 가수를 하는 것이 하는 것이 되었다. 그리고 하고 있는 것이 되는 것이 되었다.
E a reconstructed building, object, or st	tructure.	15 기업 등 경기 기계 기업
F a commemorative property.		
G less than 50 years of age or achieved s	significance within the past 50 ye	ears.
Areas of Significance (Enter categories from instructions.)	Period of Significance	Significant Dates
ARCHITECTURE	1924/1925-50	N/A
POLITICS/GOVERNMENT		
	경영화 경영화 전 시간 등 등 경영화 기업 등 기업 등 등 기업 등 기업	
	Cultural Affiliation	
	<u>. N/A</u>	
	1일 : - 이번 1일 선생님은 보고 하는 보고 있는 것이 없었다. 1일 하는 1일 : - 1일 하는 1일 : -	4. 11. 14
Significant Person	Architect/Builder	(1985년) 전 1985년 (1985년) 1985년 (1985년) 1985년 1985년 (1985년) 1985년 (1985년) 1985년
N/A	Thomas W. Williamson & Co	ompany, Architect
	Thomas D. Howard, Contractor	[명화] 살아 있다는 그 그 나는 그 그 그 그 그 그 그 그 그 그 그 그 그 그 그 그

Narrative Statement of Significance (Explain the significance of the property on one or more continuation sheets.)

그가 보다가게 그는 문에 살아가 이 없다. 한눈에 가지 이 일본 때문의 말라겠다면 목록 걸리고 하고 있었다. 목을 다	교육이 배우 마르마를 보고 밝힌 내가 내용 나라가 되는 이 모르는 이 모든 모든 그렇다
USDI/NPS NRHP Registration Form	있으면 한다. 강화는 경화를 받았다고 하고 말을 받는데 하는데 하다. 성화는 경우 경우가 대한 성영을 하다고 하는데 생각하고 하다.
Property Name Cheyenne County Courthouse	
County and State Cheyenne County, Kansas	Page <u>4</u>
9. Major Bibliographical References	
(Cite the books, articles, and other sources used in preparing sheets.)	this form on one or more continuation
Previous documentation on file (NPS):	Primary location of additional data:
preliminary determination of individual listing	$\underline{X}$ State Historic Preservation Office
(36 CFR 67) has been requested	Other State agency
previously listed in the National Register	Federal agency
previously determined eligible by the National Register	Local government
designated a National Historic Landmark	University
recorded by Historic American Buildings	$X_{i}$ Other
Survey #	Specify repository:
recorded by Historic American Engineering	Library and Archives Division, Kansas
하는 것이 되었다. 이 사람들은 경우를 보고 있는 것이 되는 것이 없는 것이 없는 것이 없는 것이 없는 것이 되었다. 것이 있는 것이 되었다. 그는 것이 되었다. 그런 것이 되었다. 그런 것이 없는 것이 되었다. 그런 것이 되었다.	State Historical Society; Topeka, Kansas
Record #	
UTM References 1 1/4 2/6/0/2/6/0 4/4/0/6/2/8/0 3 / /// Zone Easting Northing Zone Easting 2 / //// / 4 / ///  See co	하고 하다 하는데 이번 중심하는데 이 눈은 그는 그는 때문에 가장되었다.
Verbal Boundary Description (Describe the boundaries of the pr	operty on a continuation sheet.)
Boundary Justification (Explain why the boundaries were select	ed on a continuation sheet.)
11. Form Prepared By name/title Dana Cloud and Sally F. Schwenk	
organization Historic Preservation Services, LLC	date <u>April 30, 2000</u>
street a number 818 Grand Boulevard, Suite 1150	telephone (816) 221-5133
city or town Kansas City	state <u>Missouri</u> zip code <u>64106</u>
Additional Documentation	
Submit the following items with the completed form:	
Continuation Sheets	
Maps A USGS map (7.5 or 15 minute series) indicating the proper A sketch map for historic districts and properties having Photographs Representative black and white photographs of the propert Additional items (Check with the SHPO or FPO for any additional	large acreage or numerous resources. Y.
Property Owner (Complete this item at the request of the SHPO	O or FPO.)
name Cheyenne County	

telephone <u>(785)332-8800</u>

\_ zip code <u>67756</u>

state <u>KS</u>

street & number 212 East Washington Street

city or town St. Francis

### NATIONAL REGISTER OF HISTORIC PLACES CONTINUATION SHEET

Section Number 7 Page 1

Historic County Courthouses of Kansas Cheyenne County Courthouse St. Francis, Kansas

#### DESCRIPTION

The Cheyenne County Courthouse is a Classical Revival style, four-story masonry structure that occupies the south portion of a full square block to the east of the Cheyenne, Kansas historic central business district [Figure 1: City Plan of St. Francis, Kansas]. The courthouse shares the block with a playground and a small portable shed located north of the courthouse. Located to the west of the courthouse is street parking. The courthouse is rectangular in plan and measures 100 feet wide by 84 feet deep by 35 feet high [Figure 2: Existing Site Plan]. Its primary elevation faces south onto Washington Street. The symmetrical structure has a buff colored brick wall surface and a dressed limestone raised foundation. The design also incorporates limestone windowsills, and a limestone belt course, entry pavilion, cornice and parapet. The courthouse has a flat roof. The decorative parapet screens the fourth-floor jail. Except for the window sash and exterior door replacements, this property retains a high degree of its original architectural integrity and retains nearly all of its original character-defining exterior and interior features [Photographs #2 and #3]. Erected in 1924 as a county courthouse, the structure continues to serve as a county courthouse.

The building has nine bays on the north and south façades and five bays on the east and west façades [Photographs #2 and #3]. The exterior is smooth, buff colored brick laid in running bond with dressed limestone detailing. Brick soldier coursing accents the window lintels, and dressed limestone highlights the foundation, belt course, and second- and third-floor windowsills. Dressed limestone also defines the decorative masonry features such as the entrance pavilion, arched door heads, decorative keystones, cornice, and parapet balustrade [Photograph #1].

New paired and tripartite, metal-clad sash windows with transom panels replaced the original paired and tripartite, one-over-one light, wood frame sashes with glazed transoms [Figure 3: c.1970 Photograph of Courthouse Showing Original Windows and Doors]. Sliding, single-glazed sashes now compose the majority of the paired window configurations. Various other sash configurations such as paired, one-over-one light sashes and tripartite, one-over-one light sashes with randomly inserted panels characterize the remaining windows [Photographs #2 and #3].

The primary façade features a slightly projecting pavilion with six quarter-engaged Tuscan columns on pedestals supporting a plain entablature inscribed with "Cheyenne County." Positioned between the four central columns are single doors with semi-circular door heads and ornamental keystones. Metal frame doors with sidelights replace the original wood doors, and opaque transom panels replace original glazed transoms [Figure 3: c.1970 Photograph of Courthouse Showing Original Windows and Doors]. A grand staircase, flanked with decorative torcheres [Photograph #4], rises from the ground level to an intermediate level between the ground and first floors. A limestone clock encasement, which has had its timepiece removed, rests upon the entablature along the parapet balustrade [Photograph #1].

The floor plan and use of the courthouse are typical of the majority of Kansas courthouses built during the same period. A grand staircase at the south side of the building and a smaller side staircase at the west side of the building provide access to the ground floor and the second floor. Each floor has a main east-west corridor. The ground floor has a grade-level entrance and a new handicapped accessible entrance on the west façade

Also called Neo-Classical Revival

### NATIONAL REGISTER OF HISTORIC PLACES CONTINUATION SHEET

Section Number 7 Page 2

Historic County Courthouses of Kansas Cheyenne County Courthouse St. Francis, Kansas

[Photograph #3]. The first floor houses the county clerk, register of deeds, and county commissioner offices. The second floor houses a courtroom, judge's chambers, jury room, and sheriff's office. The third floor, which is screened from exterior view by the decorative parapet balustrade, houses jail cells and storage rooms [Figures 4-7: Existing Floor Plans].

The interior finishes are also typical of the majority of Kansas courthouses built during the same period. Interior finishes consist of mosaic floor tiles, plaster walls and ceilings, oak doors and trim, marble stair treads and risers, and decorative iron balustrades at the staircases [Photographs #5, #6, #7, #8 and #9]. Original light fixtures and sconces also remain intact [Photographs #10 and #11].

The Cheyenne County Courthouse retains a high degree of architectural integrity. While metal-clad windows and doors replace the original wood frame windows and doors, the overall exterior appearance is not compromised as the remaining exterior features, such as the masonry, projecting pavilion, Tuscan columns, and roofline, are intact. All of the interior features of public spaces such as the mosaic floor tiles, plaster walls and ceilings, oak doors and trim, marble stair treads and risers, light fixtures, and decorative iron staircase balustrades are also intact. The floor plan of each floor is intact as well. Overall, the Cheyenne County Courthouse not only has excellent architectural integrity, it is also in excellent condition as a result of the care and attention given to the maintenance of the structure by a succession of county commissioners.

# NATIONAL REGISTER OF HISTORIC PLACES CONTINUATION SHEET

Section Number 7

Page 3

Historic County Courthouses of Kansas Cheyenne County Courthouse St. Francis, Kansas

PHOTO LOG

Photographer:

Date of Photographs:

**Location of Negatives:** 

**Dana Cloud** 

December 10, 1999

**Kansas State Historical Society** 

**Cultural Resources Division** 

6425 S. W. 6<sup>th</sup> Avenue

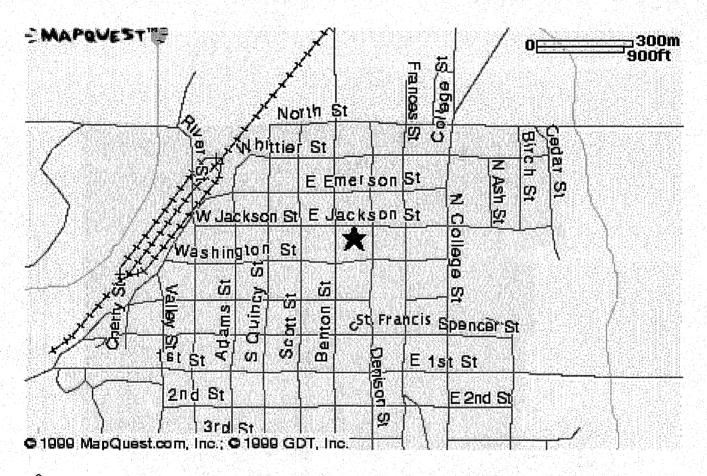
Topeka, Kansas 66615-1099

Photo #	Subject	Camera Direction
1.	Detail of South (Main) Entrance	North
2.	Exterior of Courthouse	Northwest
3.	Exterior of Courthouse	Southeast
4.	Detail of Torchere at South (Main) Entrance	Northeast
5.	Main First Floor Corridor	West
6.	Detail of Typical Wood Door	South
7.	Detail of Starting Newell of Main Staircase	East
8.	Main Staircase from First to Second Floor	Northeast
9.	Detail of Latticed Grille at Stair Landing	South
10.	Main Courtroom on Second Floor	Southeast
11.	Sconce in Main Courtroom	South

## NATIONAL REGISTER OF HISTORIC PLACES CONTINUATION SHEET

Section Number 7 Page 4

Figure 1: City Plan of St. Francis, Kansas





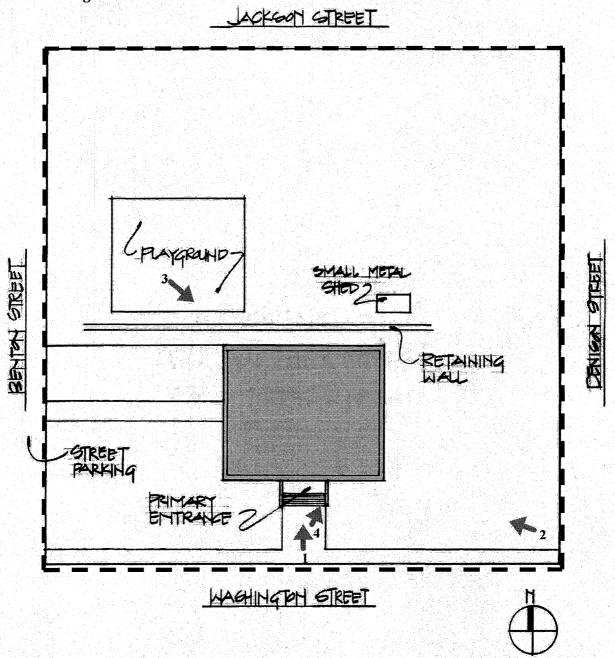
## NATIONAL REGISTER OF HISTORIC PLACES CONTINUATION SHEET

Section Number 7

Page 5

Historic County Courthouses of Kansas Cheyenne County Courthouse St. Francis, Kansas

Figure 2: Existing Site Plan



Approximate Scale: 1"=60'-0"

Boundary Line

# NATIONAL REGISTER OF HISTORIC PLACES CONTINUATION SHEET

Section Number 7

Page 6

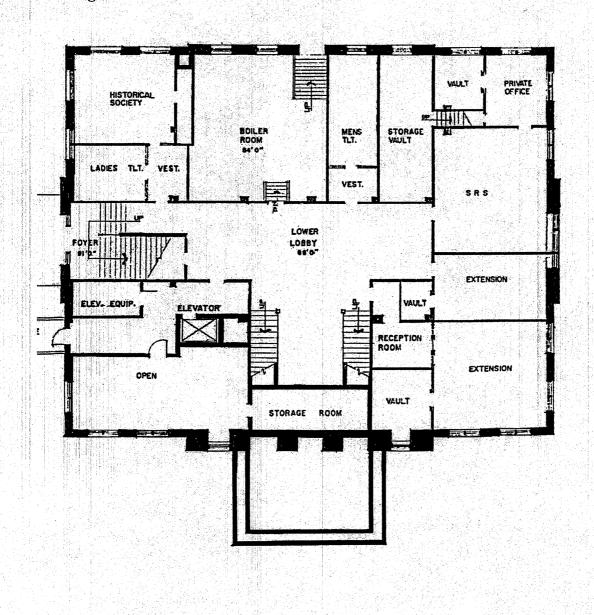
Figure 3: c.1970 Photograph of Courthouse Showing Original Windows and Doors



### NATIONAL REGISTER OF HISTORIC PLACES CONTINUATION SHEET

Section Number 7 Page 7

Figure 4: Existing Ground Floor Plan

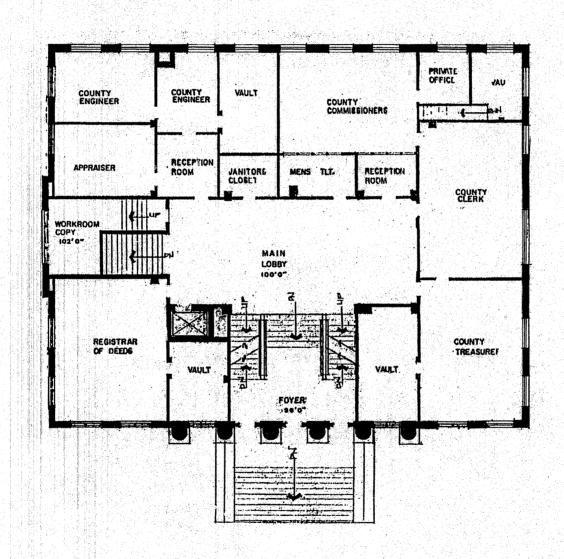


# NATIONAL REGISTER OF HISTORIC PLACES CONTINUATION SHEET

Section Number 7

Page 8

Figure 5: Existing First Floor Plan

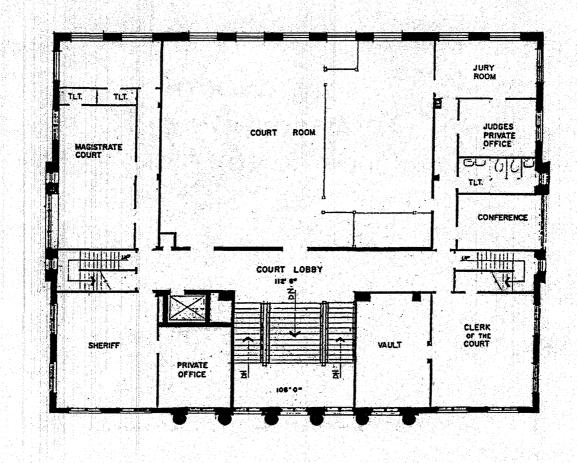


## NATIONAL REGISTER OF HISTORIC PLACES CONTINUATION SHEET

Section Number 7

Page 9

Figure 6: Existing Second Floor Plan

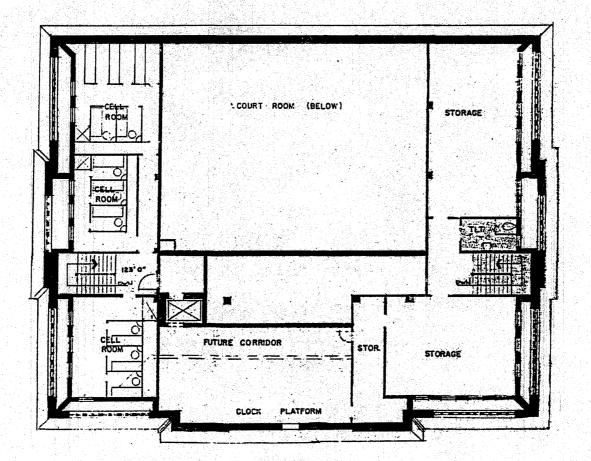


# NATIONAL REGISTER OF HISTORIC PLACES CONTINUATION SHEET

Section Number 7

Page 10

Figure 7: Existing Third Floor Plan



### NATIONAL REGISTER OF HISTORIC PLACES CONTINUATION SHEET

Section Number 8 Page 11

Historic County Courthouses of Kansas Cheyenne County Courthouse St. Francis, Kansas

#### STATEMENT OF SIGNIFICANCE

The Cheyenne County Courthouse, erected in 1924–1925, is historically significant under National Register Criterion A in the area of POLITICS/GOVERNMENT and under Criterion C in the area of ARCHITECTURE for its associations with the development of county courthouses in Kansas and with Thomas W. Williamson, an influential Kansas architect who designed and supervised the construction of a number of Kansas county courthouses in the early twentieth century. The historic significance of the Cheyenne County Courthouse is based on its associations with the history and development of Kansas county courthouses that is documented in the Multiple Property Form, "Historic County Courthouses of Kansas." In particular, the property has direct associations to the historic contexts established in the Multiple Property Form—"The Role of the County Courthouse in Kansas Communities 1856-1956," "Twentieth Century Kansas County Courthouses and Their Changing Use: 1900-1956," and the "Architecture of Kansas Courthouses 1861-1956." association with the evolution of Kansas County Courthouses and their design dates to its construction in 1924-1925 and continues to 2000, the arbitrary 50-year cutoff date for determining eligibility of National Register properties. The property reflects typical courthouse plans, siting, and restrained Classical Revival style designs found in Kansas after the end of World War I and before the onset of the Great Depression. In addition to its ability to physically covey associations with these contexts, this property enjoys a high degree of integrity and is a representative example of its property type. It exemplifies the work of a master courthouse architect noted for his Kansas courthouse designs. The property type and larger historic contexts relating to the significance of the Chevenne County Courthouse are fully documented in the Multiple Property Form. The following commentary expands upon these larger contextual themes as they specifically relate to the Cheyenne County Courthouse and documents the property's significance.

#### HISTORICAL BACKGROUND AND SIGNIFICANCE

Located in the extreme northwest corner of Kansas, with Colorado to the immediate west and Nebraska to the immediate north, Cheyenne County has two incorporated towns (St. Francis and Bird City) and one unincorporated town (Wheeler). Highway 36 runs east and west through the middle of the county and State Road 27 jogs diagonally north and south. The majority of the county's residents live in St. Francis and Bird City.<sup>1</sup>

Organized in 1886 with the creation of the Board of Commissioners appointed by the Governor of Kansas, the board consisted of three men: J. M. Ketcham, W.W. McKay and J. F. Murray. Their first responsibility was the establishment of three voting precincts for the May 15, 1886 election that filled the county's first positions of county clerk, treasurer, probate judge, attorney, clerk of district court, register of deeds, sheriff, superintendent of public instruction, surveyor, coroner, and three new commissioners.

Cheyenne County, Economic Development, State of Kansas, Department of Commerce, Kansas Small Cities Program, Community Development Block Grant, 1988 Application Summary, Application No. 88-PF-189, 1988, pg. 3 of 4. Kansas State Historical Society, Cultural Resources Division, Vertical Files.

NPS Form 10-900-a (8-86)

United States Department of the Interior National Park Service

### NATIONAL REGISTER OF HISTORIC PLACES CONTINUATION SHEET

Section Number 8 Page 12

Historic County Courthouses of Kansas Cheyenne County Courthouse St. Francis, Kansas

The history of Cheyenne County reflects turbulent beginnings. The lure of inexpensive land brought the earliest Anglo-European settlers who were primarily of Germanic and Russian cultures, many of whom settled areas further east in Kansas before making their way to Cheyenne County. As late as the 1890s, inhabitants of Cheyenne County suffered from famine and drought. In March and April of 1895, the county purchased oats, wheat, millet, corn seed, barley, sorghum seed, and potatoes to be distributed for planting. They also distributed carloads of coal, clothing and food to the needy. These early inhabitants survived and prevailed at establishing thriving towns that were linked through a network of roads and bridges.

The county first operated out of a building in Bird City leased from D.W. Cave, Benjamin Bird, and Charles I. Kerndt for \$75 a month. In July 1888, the Board of Commissioners purchased the building for \$2,827.50. The use of this building proved to be temporary. In February 1889, voters moved the county seat to St. Francis where a new courthouse was to be constructed. By October 1889, a new 40-by-60-foot, two-story, wood, frame, Italianate style structure opened for occupancy. No longer extant, the building stood where the band shell now stands in the park east of the present courthouse.<sup>2</sup>

In 1924, the county erected the current Classical Revival style courthouse at a cost of \$163,921. The architectural firm of Thomas W. Williamson and Company designed the courthouse and the construction firm of Thomas D. Howard erected the courthouse. With the exception of the replacement of original window sashes and casements, and the installation of a handicapped accessible entrance, the building appears much the same as when it was first constructed in 1924.<sup>3</sup>

#### **HISTORICAL SIGNIFICANCE**

The Cheyenne County Courthouse is a significant under Criterion A for its associations with the second and third generation courthouses erected in a wave of new courthouse construction that occurred in the early twentieth century in Kansas. These buildings replaced aged and obsolete courthouse buildings erected in the state's earlier settlement period. Its location on a Courthouse Square is representative of one of the typical practices of locating county courthouses in Kansas on open space in the center of commercial areas.

#### ARCHITECTURAL SIGNIFICANCE

The Cheyenne County Courthouse is significant under Criterion C as an example of the Kansas county courthouses designed by Thomas W. Williamson. Williamson, who practiced architecture for 50 years beginning in 1912, is noted for the design of his public buildings.<sup>4</sup> His large body of work is important as a reflection of the transitional period between the revival of classical or renaissance forms and the advent of the Modern Movement in public architecture in Kansas. The Cheyenne County Courthouse is one of 23 extant Classical Revival style courthouses built in Kansas after the end of World War I and the onset of the Great Depression. It is one of four courthouses in the State designed by the firm between 1917 and 1928. As a late example of his use of the style, this property conveys information about the progression of his use of the design idiom.

Shirley Bailey, "Early County Government," (Date Unknown): 15–16. Kansas State Historical Society, Cultural Resources Division, Vertical Files.

Author Unknown, Handwritten Notes. Kansas State Historical Society, Cultural Resources Division, Vertical Files.

The career and work of Thomas W. Williamson is documented in the Multiple Property Form.

### NATIONAL REGISTER OF HISTORIC PLACES CONTINUATION SHEET

Section Number 8 Page 13

Historic County Courthouses of Kansas Cheyenne County Courthouse St. Francis, Kansas

Williamson's courthouses are typically Classical Revival in style and feature buff brick or limestone masonry highlighted with limestone foundations, symmetrically placed columns at the primary façades, flat roofs and decorative parapet balustrades. Two of Williamson's four Kansas courthouses, including the Cheyenne County Courthouse, also display limestone clock encasements at the parapet wall above the primary entrance [Figure 8: Representative Examples of Kansas Courthouses Designed by Williamson]. The Cheyenne County Courthouse retains these exterior features and serves as a representative example of Williamson's Classical Revival style courthouses.

The Cheyenne County Courthouse is also architecturally significant for its retention of its original floor plan configuration and hierarchy of space, both of which are typical of many early twentieth century Kansas courthouses. Kansas courthouses of this period are generally defined by three or four floors, which have a hierarchy of functions that are located off a main corridor and accessed by one or more staircases. The ground floor is either at grade level or slightly sunken and houses the auxiliary functions such as the boiler room, facility manager's offices, toilets and storage. The finishes of this floor are often not as elaborate as the upper, more public floors. The first floor, which is the most highly utilized floor, is generally elevated from grade level and approached via an exterior grand staircase. The first floor houses offices frequently utilized by the public such as the county clerk, register of deeds, county treasurer, engineer, appraiser, and county commissioners' offices. The second floor houses the courtroom, judge's office, jury room, and the sheriff and court clerk's offices. The courtroom is nearly always on the opposite side of the primary entrance, facing the central grand staircase, and is 1½ or two stories in height. The third floor is typically not as obvious from the exterior and is occasionally part of the roofline. The third floor historically housed the jail, although many new sheriff and jail annexes replace those functions leaving space to expand in the original courthouse. The Cheyenne County Courthouse retains this hierarchy of space and the ground floor through third floor configurations, including the jail on the third floor, which is screened by a decorative parapet balustrade.

### NATIONAL REGISTER OF HISTORIC PLACES CONTINUATION SHEET


Section Number 8 Page 14

Historic County Courthouses of Kansas Cheyenne County Courthouse St. Francis, Kansas

### Figure 8: Representative Examples of Kansas Courthouses Designed by Williamson



Sheridan County 1917–1918



Smith County 1918-1920



Jackson County 1919–1921



Cheyenne County 1924-1925

### NATIONAL REGISTER OF HISTORIC PLACES CONTINUATION SHEET

Section Number 9, 10 Page 15

Historic County Courthouses of Kansas Cheyenne County Courthouse St. Francis, Kansas

#### BIBLIOGRAPHY

Author Unknown, Handwritten Notes. Kansas State Historical Society, Cultural Resources Division, Vertical Files.

Cheyenne County, Economic Development. State of Kansas, Department of Commerce, Kansas Small Cities Program, Community Development Block Grant, 1988 Application Summary. Application No. 88-PF-189, 1988, pg. 3 of 4. Kansas State Historical Society, Cultural Resources Division, Vertical Files

Bailey, Shirley. "Early County Government." (Date Unknown): 15–16. Kansas State Historical Society, Cultural Resources Division, Vertical Files.

#### VERBAL BOUNDARY DESCRIPTION

The nominated property includes the entirety of Block 23 in the Original Town of St. Francis, Cheyenne County, Kansas and is bounded by the following: on the south, the northern boundary of Washington Street; on the west, the eastern boundary of Benton Street; on the north, the southern boundary of Jackson Street; and on the east, the western boundary of Denison Street.

#### VERBAL BOUNDARY JUSTIFICATION

The boundary of the nominated property is based on the entirety of Block 23 for its traditional courthouse function. Natural boundaries are provided by Washington Street, Benton Street, Jackson Street, and Denison Street.