United States Department of the Interior National Park Service

National Register of Historic Places Inventory—Nomination Form

received OCT 1 8 1984 date entered NOV 1 5 1004

See instructions in *How to Complete National Register Forms*Type all entries—complete applicable sections

Type all elittles	S—complete applic	able se						
1. Nam	1e							
historic	Warnock, Wi	liam 1	P., House					
and/or common	Same							
2. Loca	ation							
street & number	501 S. Fifth	54.				N	/A_ not for	publication
city, town	Enterprise		_N/Avicinity	y of	Second	Congression	al Distri	ict
state	Oregon	code	41	county	Wallowa	l	C	ode 063
3. Clas	sification	1						
Category district _X building(s) structure site object	Ownership public private both Public Acquisition N/A in process N/A being consider		Status X occupied unoccupied work in pro Accessible X yes: restric yes: unrest	gress		ent Use agriculture commercial educational entertainment government industrial military	par _X_ priv reli sci	vate residence igious entific nsportation
4. Own	er of Pro	per	ty					
name	Christine An	n Bark	low Tsiatsos					
street & number	501 S. Fifth		•					
city, town	Enterprise		N/A_ vicinity	/ of		state	Oregon	97828
5. Loca	ation of L	ega	l Descr	ipti	on		- VI - W 9 VII	
courthouse, regi	stry of deeds, etc.	Wal	lowa County	Court	house			
street & number		101	River Stree	t				
city, town		Ent	erprise			state	0regon	97828
6. Repi	resentation	on i	n Existi	ng (Surv	eys		
title	Statewide Inv Historic Prop	•		this pro	perty bee	n determined el	igible?	yes _X_ n
date	1984					ederal _X_ sta	te col	untyloca
depository for su			istoric Pres <u>de Street SE</u>	ervati	ion Off	ice 		
city, town	Sa	ılem				state	_Oregon	97310

7. Description

Condition excellent _X_ good fair	deteriorated ruins unexposed	Check one unaltered _X_ altered	Check one _X_ original site moved date	N/A
tair	unexposea			

Describe the present and original (if known) physical appearance

The William P. Warnock House is a two-and-one-half story wood building of balloon-frame construction, with poured concrete foundation and partial basement. Its basic plan is rectangular, with the axis aligned east and west. A short and comparatively narrow wing projects from the eastern third of its north facade, continuing the east facade and forming an ell. Essentially a large vernacular farmhouse, it forms an unusual combination of several architectural styles that were either recent or contemporary at the date of construction: Queen Anne, Colonial Revival and Bungalow influences are all readily discernable.


Sited on a gentle slope at the southeastern edge of Enterprise, the house is located on portions of Lots 1 and 2 of Block 10, Wagner's Addition to the Town of Enterprise, Wallowa County, Oregon.

The wraparound porch or veranda, a Queen Anne concept, begins at the inner angle of the ell, extends across the north elevation, crosses the northwest corner diagonally, and extends across the west elevation. Broad steps are provided at the diagonal section; the formal entrance, also placed diagonally across the northwest corner, is approached directly by them. The untapered supporting columns, square in cross section and fitted with greatly simplified bases and capitals, reflect Colonial Revival influence; however, the high pedestals on which they rest are more characteristic of Bungalow design. Colonial Revival influence is also apparent in the porch balusters, which are square in cross section and repeat a form established by the columns.

The horizontal sliding consists of 1 x 6 inch matched lumber, leveled at its upper edge to resist moisture penetration. Corner trim is 1 x 6 inch, headed by simple mouldings to provide suggestion of capitals. It is surmounted by an undecorated frieze headed by a crown moulding. Side trim of windows and doors is also 1 x 6 inch; the 7 inch head trim extends beyond it approximately 1 inch on each side and is provided with drip ledge and 3 inch crown moulding. Windows on first and second floors are double-hung, one-over-one, with the upper sash half the height of the lower. The formal entrance is fitted with a simple one-light, three-panel door embellished with two small applied carvings. These elements are all typically Colonial Revival; however, in north and west parlor windows the upper lights consists of Queen Anne marginal sash, with narrow borders of square and rectangular panes in several colors. The west parlor windows consist of one wide window flanked by two narrower ones, an arrangement often found in bungalows.

The roof is a unified whole adapted from Colonial Revival and Bungalow architecture. Eaves are continuous, with exaggerated overhang; although there are actually three end gables and two gabled dormers, the illusion of an inset dormer is common to all. Depth of overhang equals that of the eaves. The gable soffits are covered with center-matched lumber (v-grooved at the edges) running parallel to the roof line; juncture with the gable wall is concealed by a crown moulding. The overhang of each gable is supported by three triangular open brackets constructed from 6 x 6 inch timbers, which occur at the apex and at the midpoint of either slope. In each bracket the diagonal strut is let into the vertical and horizontal members. Horizontal bracket members have rounded outer ends and projects beyond the vergeboard, suggesting exposed purlins. Vergeboards terminate, at their lower ends, in a curved fillet that allows them to merge gracefully with the roof surface. The two principal end gables (east and west) are provided with paired attic windows. These consist of double-hung, one-over-one sash, with upper and lower components of equal height. The end gable of the north wing is blind and, although equal

National Register of Historic Places Inventory—Nomination Form



Continuation sheet WILLIAM P. WARNOCK HOUSE

Item number

7

Page

in its proportions to the main gables, is necessarily scaled down and has a lower ridge line. It is flanked by a dormer of identical size and configuration, centered above the enclosed portion of the ell. A similar dormer is centrally located on the south slope of the main roof. These roof elements are a uniform pitch (10 in 12) and relatively steep, suggesting Bungalow treatment of a typically vernacular or Queen Anne design rather than a direct transfer. The face of each gable or dormer extends the vertical plane of the exterior wall below it without setback, and utilizes the same type of siding. Eave soffits are ceiled with center-matched lumber, v-grooved on the edge joints, laid parallel to the walls and bracketed. Brackets are horizontal, flush-mounted and scroll-sawn on the lower edge, of a type often found in Colonial Revival houses. In form they are deep in the center and curve upward toward the ends, flaring at the inner end where they meet the wall and terminating in a rounded boss at the outer. These terminal bosses depend well below the eave fascia, and provide a suggestion or exposed joists and rafters. They are repeated on the porch soffit.


Structural Modifications, Alterations, Additions

The building is solidly constructed of good materials and is structurally sound. It is well maintained and in excellent condition. There have been no alterations in the basic structure, and external appearance remains as it was at the time of completion. The 1946 addition of an attached two-car garage detracts measurably from the overall impressiveness but represents no modifications or changes to the house itself. It is compatible to the extent that its low-pitch roof continues a strong horizontal line already established by the porch. This garage replaced a detached rectangular building utilized as woodshed and storage facility. The latter was aligned north and south; siding and the pitch of its gabled roof matched those of the house. One small window in the house (ground floor bathroom, south elevation) was replaced with glass block c. 1946. This could be retrofitted with ordinary sash and a more appropriate form of translucent glass. Asphalt shingles have replaced the original cedar, but this change could be reversed when reroofing becomes necessary. One chimney (located in the north wing) has been eliminated by a previous owner. One window in the master bedroom (east elevation, second floor) has been replaced with a door, by a former owner who planned to install a deck above the garage. The original window still exists and can be reinstalled.

Interior Finish

Interior walls are lath and plaster. Interior doors are the five-panel type common to Bungalow and Colonial Revival houses, with hardware appropriate to the latter. Door and window trim is correspondingly plain, with simple head trim supported by a bullnose moulding and surmounted by a narrow crown moulding. Undecorated plinth blocks are utilized. Baseboards are offset at the upper edge with ornamental cap molding, and provide a Queen Anne accent. Two of the doors are fitted with transom sash, and are the only two that were originally so equipped. The dining room is provided with a chair rail. Many of the cupboards and cabinets are original. The enclosed stair is finished in Colonial Revival style, with stairhead balusters and newel resembling the porch work. The newel is built up to produce simple inset panels. It is probable that nearly all lumber used in the house is pine and fir, produced locally, and that sash and doors (and part of the flooring) were shipped in from Portland or elsewhere. Interior woodwork was originally varnished, the finish color being light to medium rather than dark. Oak flooring occurs in living room and dining room areas, with pine utilized elsewhere.

National Register of Historic Places Inventory—Nomination Form



Continuation sheet WILLIAM P. WARNOCK HOUSE

Item number

7

Page

3

Interior Alterations and Modifications

There have been few interior changes. The area currently utilized as a living room was originally occupied by two parlors separated by double pocket doors. These and the related partition were removed c. 1930 by a previous owner. The house was designed for central heating and the furnace, although now converted from coal to oil, is probably original. Supplementary heating is provided by wood stoves (a space heater in the living room and a range in the kitchen). These installations include protective floor and wall surfaces composed of used brick. The second floor originally housed six bedrooms; the smallest was subsequently converted to a bathroom, and a more adequate master bedroom was later created through removal of a partition between two of the others. A few of the second floor plaster walls have been resurfaced with gypsum board, several others with plywood paneling. Removal of the plywood paneling will be undertaken in the near future. Original doors and trim have fortunately been preserved along with much of the original hardware; all interior woodwork, with the exception of floors, has been painted. Some of the areas have been carpeted.

None of the noted changes are irreversible, and only the two partition removals represent actual structural modification. Replacement of these partitions does not appear desirable or practical at the present time. The house has never been subjected to drastic remodeling or modernization.

8. Significance

1500–1599 1600–1699 1700–1799 1800–1899	,,	community planning conservation economics education engineering X exploration/settlement	literature military music philosophy politics/government	religion science sculpture social/ humanitarian theater transportation other (specify)
Specific dates	1010	Builder/Architect	Cal Knowten builde	c (attributed)

Statement of Significance (in one paragraph)

The William P. Warnock House, at 501 S. Fifth Street in Enterprise, Wallowa County, Oregon, was constructed in 1910. Basically a two-and-one-half story balloon-frame farm-house, the elevations reflect an amalgam of styles. Queen Anne, Colonial Revival and Bungalow elements are combined in the Warnock House, which is the largest residence in Enterprise. Having retained a high degree of interior and exterior integrity, and being locally significant architecturally, the property meets Criterion "c." In addition, the house is equally significant under Criterion "b" for its associations with Wallowa County pioneer W. P. Warnock, who erected the building so that his children could attend school in Enterprise.

Historical Significance

The first permanent white settlers in the Wallowa Valley began to arrive in 1873, and these people acquired the best homesteads. Nearly all the valley land had been taken up by 1878. Later arrivals settled along creek and river bottoms outside the valley and on the higher prairies to the north. Among these outlying districts were Imnaha, Crow Creek and the Chesnimnus area.

As the valley population grew, several communities established themselves. Enterprise was not the first of these towns; however, it was destined to become the largest.

Initially known as Bennett Flat because of its location, its name was later changed to Enterprise. It was an active settlement by 1887, when its first postmaster was appointed. It became the governmental and commercial center of the valley after arrival of the Oregon Railroad and Navigation Company rail line in 1908. It was among the first valley communities to establish a high school, which soon gained an excellent reputation.

On March 10, 1981, Alonzo M. Wagner filed for a patent on one hundred fifty and ninety-six one-hundredths acres. His patent was received September 11, 1893. Wagner, one of the founders and builders of Enterprise, arrived at Bennett Flat October 20, 1886; in 1887 he erected the townsite's first permanent residence and a building that served as its first schoolhouse. He began business in the valley by manufacturing washing machines, on which the settlement's name, Bennett Flat, was stenciled. On April 30, 1888 Wagner sold the property to David and Nancy Shaffer. William P. Warnock purchased it on April 13, 1909.

William Perry ("Billy") Warnock was born in Dickerson County, Kansas, November 6, 1866 to William Perry and Nancy (Dickerson) Warnock. He was the eighth child in a family of nine: Tom, Celinda, Dick, Alex, Dan, Mary, Rubama, Billy and Bob. When Billy was three years old (1869) his father drowned while trying to cross Chapman Creek during a flash flood. In 1874 the mother married Jonathan Armontrout and the family moved to Armontrout's homestead. In May, 1879, the Warnocks, with three covered wagons, a few saddle horses and a little money, joined a ninety wagon emigrant train to Oregon. Their destination was the Wallowa Valley; the oldest son, Tom, had arrived there the previous year and had filed a homestead claim near the present site of Joseph.


9.	Maj	or	Biblio	gra	phical	References
----	-----	----	---------------	-----	--------	------------

Interview with Mrs. Rita Reavis (daughter)

Wallowa County Chieftain, May 30, 1963. Article by Ben Weathers on the Warnock family.

10.	Geograp	hical Data			
Acreage of	of nominated proper	ty less than one			
_	gle name Enterpr			C	Quadrangle scale 1:62500
UTM Refe	erences				
A 1 0 Zone	4 7 8 9 6 0 Easting	5 ₁ 0 2 ₁ 9 5 ₁ 6 ₁ 0	B Zone	Easting	Northing
clil			D I I		
EL			F i , i		
$G \bigsqcup$			H		
Vorbal b	oundary descript	ion and justification			
verbai b	oundary descript	ion and justification			
See co	ontinuation she	eet			
List all s	states and counti	es for properties over	apping state or c	ounty bou	ındaries
state	None	code	county	•	code
-4-4-					
state	None None	code	county		code
<u>11.</u>	Form Pre	epared By			
name/title			_		
	John W.	Evans, Director of	f Libraries and	Irene	Barklow
organizat		Oregon State Colle	ege d	ate	
street & n		, Box 28H eet ang K Avenue	te	elephone	(503) 426-3965 Irene (503) 963-1523 Jack
	Enterpri		•		Oregon 97828
city or tov	Eddi direk			tate	Oregon 97850
<u>12.</u>	State His	storic Pres	ervation	Offic	er Certification
The evalu	ated significance of	this property within the	state is:		
	national	state	_X local		
As the de	signated State Histo	oric Preservation Officer	for the National History		vation Act of 1966 (Public Law 89– y that it has been evaluated
according	g to the criteria and (property for inclusion in to procedures set forth by t	he National Park Sp	rvice	y that it has been evaluated
State Hist	toric Preservation O	fficer signature	V WMA	HUW	
				V	
title [Deputy State Hi	storic Preservatio	on Officer		date September 21, 1984
For NF	PS use only		ha Aladiawal Dawiadaw		
	ereby certify that this	property is included in t	Entered in the		date //-/5-84
Kan	er of the National Re	egister .	National Regis	ter	date //-/-3 - 6 9
)		-Aioréi			•
Attest					date
Chief (of Registration				

National Register of Historic Places Inventory—Nomination Form



Continuation sheet WILLIAM P. WARNOCK HOUSE

Item number

Page

In the fall of 1880 the family located on Crow Creek. During the next two years they regularly milked eighty-seven cows, made butter in a water-powered dasher churn (sixty pounds at a time), and hauled it to Baker, Portland, and Walla Walla. A two-pound roll sold for thirty-five cents. The W. P. Warnock Ranchhouse is still standing and is in fair condition.

In 1891, Billy married Lucy Angeline Shields, daughter of Albert and Susannah (Ault) Shields. Billy and Lucy spent the first two years of their married life at Temperance Ranch on Snake River. Their first child, James Elmer, was born December, 1891. In the spring of 1893 they moved into a two-room log cabin on the Imnaha River, four miles upstream from the settlement of Imnaha. They paid Bill Schroeder \$100.00 for the improvements and relinquishment of his homestead claim, for which they would later receive a patent. Their second child, Perry Albert, was born November, 1894; he was followed by Henry Earl (February, 1897), Jesse Oscar (November, 1898), Vernon Ernest (December, 1900), Nina Etta (October, 1902) and Rita Agnes (March, 1907).

The number of their cattle increased and the Warnocks accordingly bought adjoining property, raising hay on the bottom land. Their cattle were driven to the Chesnimnus area for summer grazing. Billy later became one of the original permittees on that range.


It was important to the Warnocks that their children receive a high school education and the oldest, James Elmer, was accordingly boarded in Enterprise for two years. This arrangement was not entirely satisfactory, and it was decided to establish a home in Enterprise. The property was acquired in 1909 and the house was built in 1910. Other members of the Warnock family had taken up property in the Zumwalt, Chesnimnus and Crow Creek areas. Enterprise, although distant, was the nearest population center and these families all had children ready for high school. These students all roomed and boarded at the Billy Warnock home; as many as sixteen lived there while attending Enterprise High School. Rita Warnock Reavis recalls that the stable (still standing behind the house) "was always full of horses, with their riders staying overnight at the Warnocks's." Friends and family, coming into town to shop, spent the night there and returned home the next day. During the winter, such visits often had to be extended several days. The Warnock children attending high school were: James Elmer, Perry, Harry Earl, Jesse Oscar, Vernon Earnest, Nina and Rita.

When the house was first built it was on the edge of town, with pasture for the horses of family and visitors. At that time the Wallowa Valley's principal road went past the Warnock's front door, west of the house; the highway was later relocated and the old road is now a quiet city street.

The Warnocks were successful stockmen and highly regarded in Wallowa County. They were known for their extensive herds of cattle and the quality of their horses. William P. Warnock died on September 15, 1951.

The house was not sold until December 3, 1952, when it was purchased by Dean B. Erwin. Owner of the Erwin Real Estate and Insurance firm in Enterprise, he was active in community affairs and served the valley ranchers for many years. Dr. William D. Morgan

National Register of Historic Places Inventory—Nomination Form



Continuation sheet WILLIAM P. WARNOCK HOUSE

Item number


8

Page

3

and his wife Betty purchased the property from Erwin April 9, 1957. Morgan came to Enterprise in 1940 and was "cowtester" for the U. S. Bureau of Animal Industry. In 1950 he established his own veterinary clinic. He sold the property to Loy Hatch, owner of the Western Auto Store in Enterprise, on May 5, 1977. With the exception of the Erwins, who had one child, all previous owners had large families. The Morgans had ten children and there were thirteen in the Hatch family. The present owner, who is owner and operator of Pizza Emporium in Enterprise, acquired the property in March of 1983.

National Register of Historic Places Inventory—Nomination Form



Continuation sheet WILLIAM P. WARNOCK HOUSE

Item number

10

Page₁

Commencing at the Northwest corner of Block 10 of A. M. Wagner's Addition to the Town of Enterprise, Wallowa County, Oregon, as shown by the plat thereof on file and of record in the office of the County Clerk of said County and State in Book C of Deeds, pate 287; thence South 3°36' East along the West line of said Block 10 a distance of 115 feet; thence South 89°51' East, 240 feet; thence North 3°36' West 115 feet; thence North 89°51' West a distance of 240 feet to the point of beginning.

ALSO: That portion of Cliff Street and First South Street as vacated by Ordinance No. 392, as recorded in Book 91 of Deeds, page 566, and more particularly described as follows: COMMENCING at the Northeast corner of the above described tract, and which point is the Southwest corner of the intersection of Eugene Street and Cliff Street, which point is the point of beginning; thence Northwesterly along a partial circle described as a portion of a circle whose centerpoint is situated on the South boundary of First South Street, 24 feet West of the above described point of beginning, and whose radius is 24 feet, and which begins at said point of beginning and ends at a point 24 feet North of said centerpoint; thence Westerly on a course parallel with the South boundary of First South Street and Cliff Street to a point 24 feet North of the Northeast corner of said Block 10; thence Easterly along the South boundary of First South Street and the boundary of Cliff Street 240 feet more or less to the point of beginning; EXCEPTING THEREFROM the following described tract: BEGINNING at the Northeast corner of the above described tract, which point is the intersection of First South Street and Eugene Street; thence West 72 feet; thence South 60 feet; thence West to the Southeast corner of Lot 1 Block 10, A. M. Wagner's Addition to the town of Enterprise, thence South along the East boundary of Lot 2 Block 10 of said A. M. Wagner's Addition a distance of 55 feet; thence East 120 feet and thence North a distance of 115 feet to the point beginning; ALSO EXCEPTING that part of a Cliff Street and First South Street adjoining on the north of said above tract as vacated by Ordinance No. 392 as recorded in Book 91 of Deeds, page 566.