

Kentucky Heritage Council Frankfort, Kentucky 40601

Group Nomination Stanford Commercial District Historic Property Name Address 200 block of W. Main Street, Stanford Photographer William Gus Johnson Kentucky Heritage Council Negative Location Northeast View View or Elevation


Date Taken _____ April 1986



Kentucky Heritage Council Frankfort, Kentucky 40601

Group Nomination Stanford Commercial District Historic Property Name Address 200 block of W. Main Street, Stanford Photographer William Gus Johnson Kentucky Heritage Council Negative Location Northwest View View or Elevation





Date Taken

Kentucky Heritage Council Frankfort, Kentucky 40601

Group Nomination		Stanford Commercial District
Historic Property Name		
Address	200 block of W. Main Street, Stanford	
Photographer		William Gus Johnson
Negative Location		Kentucky Heritage Council
View or Elevation		North View



Kentucky Heritage Council Frankfort, Kentucky 40601

Group Nomination Stanford Commercial District
Historic Property Name
Address 200 block of W. Main Street, Stanford
Photographer William Gus Johnson
Negative Location Kentucky Heritage Council
View or Elevation Southeast View

Date Taken ______April 1986



Kentucky Heritage Council Frankfort, Kentucky 40601

Group Nomination <u>Stanford Commercial District</u> Historic Property Name

 Address ______ 200 block of W. Main Street, Stanford ______

 Photographer ______ William Gus Johnson ______

 Negative Location ______ Kentucky Heritage Council ______

View or Elevation Southwest View



Kentucky Heritage Council Frankfort, Kentucky 40601

Group Nomination <u>Stanford Commercial District</u> Historic Property Name

Address 200 block of W. Main Street, Stanford

Photographer William Gus Johnson

Negative Location Kentucky Heritage Council

View or Elevation South View

April 1986



Kentucky Heritage Council Frankfort, Kentucky 40601

Group Nomination Stanford Commercial District Historic Property Name Address Streetscape of 100 block of West Main St. Photographer William Gus Johnson Negative Location Kentucky Heritage Council View or Elevation Northwest View



Date Taken

Kentucky Heritage Council Frankfort, Kentucky 40601

Group Nomination <u>Stanford Commercial District</u> Historic Property Name ______ Address <u>Streetscape of 100 block of W. Main St.</u> Photographer <u>William Gus Johnson</u> Negative Location <u>Kentucky Heritage Council</u> View or Elevation <u>Northwest View</u>



Date Taken


Kentucky Heritage Council Frankfort, Kentucky 40601

Group Nomination Stanford Commercial District Historic Property Name Address 100 block of West Main Street, STanford Photographer William Gus Johnson Kentucky Heritage Council **Negative Location** Northwest View View or Elevation



Kentucky Heritage Council Frankfort, Kentucky 40601

Group Nomination Stanford Commercial District Historic Property Name Address 100 Block of West Main Street, Stanford Photographer William Gus Johnson **Negative Location** Kentucky Heritage Council View or Elevation Northeast View



Kentucky Heritage Council Frankfort, Kentucky 40601

Group Nomination Stanford Commercial District Historic Property Name Address _103 West Main Street, Stanford, KY Photographer William Gus Johnson Kentucky Heritage Council Negative Location View or Elevation North View

April 1986



Kentucky Heritage Council Frankfort, Kentucky 40601

Group Nomination Stanford Commercial District Historic Property Name Address _____Streetscape of 100 Block of West Main____ Photographer William Gus Johnson Negative Location _____ Kentucky Heritage Council____ View or Elevation Southwest View

April 1986



Date Taken

Kentucky Heritage Council Frankfort, Kentucky 40601

Group Nomination <u>Stanford Commercial District</u> Historic Property Name Address <u>118 West Main Street, Stanford, Ky</u> Photographer <u>William Gus Johnson</u> Negative Location <u>Kentucky Heritage Council</u> View or Elevation <u>South View</u>



Site # Photo #

Kentucky Heritage Council Frankfort, Kentucky 40601

Group Nomination Stanford Commercial District Historic Property Name Address 116-114 West Main Street, STanford, KY Photographer William Gus Johnson Kentucky Heritage Council Negative Location View or Elevation Southeast View



Site # _____ Photo # 15

Date Taken

Kentucky Heritage Council Frankfort, Kentucky 40601

Group Nomination <u>Stanford Commercial District</u> Historic Property Name ______ Address <u>114 West Main Street, Stanford, Kentucky</u> Photographer <u>William Gus Johnson</u> Negative Location <u>Kentucky Heritage Council</u> View or Elevation <u>South view of castiron storefront</u>



Site # _____
Photo # 16

Kentucky Heritage Council Frankfort, Kentucky 40601


Group NominationStanford Commercial District Historic Property Name Address 114 West Main Street, Stanford, KY Photographer William Gus Johnson Negative Location Kentucky Heritage Council View or Elevation South view of detail of castiron storefront Date Taken April 1986



Site # _____ Photo # 17 Kentucky Heritage Council Frankfort, Kentucky 40601

Group NominationStanford Commercial District Historic Property Name Address Streetscape of 100 block of E.Main St. Photographer William Gus Johnson Negative Location Kentucky Heritage Council View or Elevation Northeast View





Kentucky Heritage Council Frankfort, Kentucky 40601

Group NominationStanford Commercial District

Historic Property Name

Address 103-107 East Main Street, Stanford, KY

Photographer William Gus Johnson

Negative Location Kentucky Heritage Council

View or Elevation Northwest View

April 1986