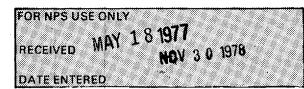
Form No. 10-300 (Rev. 10-74)

UNITED STATES DEPARTMENT OF THE INTERIOR NATIONAL PARK SERVICE

NATIONAL REGISTER OF HISTORIC PLACES INVENTORY -- NOMINATION FORM



SEE	INSTRUCTIONS IN HOW TYPE ALL ENTRIES	TO COMPLETE NATION COMPLETE APPLICABI		5
1 NAME			· · · · · · · · · · · · · · · · · · ·	
HISTORIC				
Man AND/OR COMMON	Mound (47 Sk-27)		· · · · · · · · · · · · · · · · · · ·	<u>.</u>
	Mound Park			
2 LOCATIO	N E of Bana	lato off WIS	3	
STREET & NUMBER	-This site is located	on Man Mound road,	2.5 miles east of	County
CITY, TOWN	Trunk Highway "T"	4	NOT FOR PUBLICATION CONGRESSIONAL DISTR	
	m-of-Greenfieldx	-vicinity of City of Ba		
STATE		CODE	COUNTY	CODE
	sconsin	55	Sauk	11/1
3 CLASSIFI	CATION			,
CATEGORY	OWNERSHIP	STATUS	PRES	
DISTRICT	X_PUBLIC	OCCUPIED	AGRICULTURE	MUSEUM
BUILDING(S)	PRIVATE	XUNOCCUPIED	COMMERCIAL	
STRUCTURE	вотн	WORK IN PROGRESS	EDUCATIONAL	PRIVĂTE RESIDENC
X_SITE	PUBLIC ACQUISITION		ENTERTAINMENT	RELIGIOUS
OBJECT	IN PROCESS	XYES: RESTRICTED		SCIENTIFIC
	BEING CONSIDERED	YES: UNRESTRICTED		TRANSPORTATION
		NO	MILITARY	OTHER:
	FPROPERTY (Join	-	1- Country	
NAME	ounty Historical Societ don Willson, President	-	ık County ık County Courthou	se
STREET & NUMBER 133 11t	h Street			
CITY, TOWN Baraboo			STATE	
			Wisconsin	53913
5 LOCATIO	N OF LEGAL DESCI	RIPTION		
COURTHOUSE, REGISTRY OF DEEDS	S,ETC. Sauk County Cour	rthouse		8
STREET & NUMBER			i	
CITY, TOWN			STATE	·····
	Baraboo		Wisconsin	53913
6 REPRESEN	NTATION IN EXIST	'ING SURVEYS		
TITLE		:		
Wiscon	sin Inventory of Histo	oric Places		
DATE		EEDERAL X'S	TATE COUNTY LOCAL	······································
1976 DEPOSITORY FOR	····		DIATECOUNTYLOCAL	······································
SURVEY RECORDS	State Historical Soc	ciety of Wisconsin		
CITY, TOWN			STATE	E 2 70 6
	Madison		Wisconsin	53706

7' DESCRIPTION

CONDITION		CHECK ONE	CHECK ONE	
EXCELLENT	DETERIORATED	UNALTERED X_ORIGINA	LSITE	
XGOOD	RUINS	X_ALTERED	MOVED	DATE
FAIR	UNEXPOSED			

DESCRIBE THE PRESENT AND ORIGINAL (IF KNOWN) PHYSICAL APPEARANCE

The Man Mound is located on the broad floodplain of an intermittent tributary of the Baraboo River. The mound, in the shape of a human figure, was originally discovered in 1859 by W. H. Canfield during a land survey. Canfield reported his discovery to Increase A. Lapham who published a brief report on the site entitled "Man-Shaped Mounds in Wisconsin" (1859: 365-368). According to Lapham the mound had the following appearance:

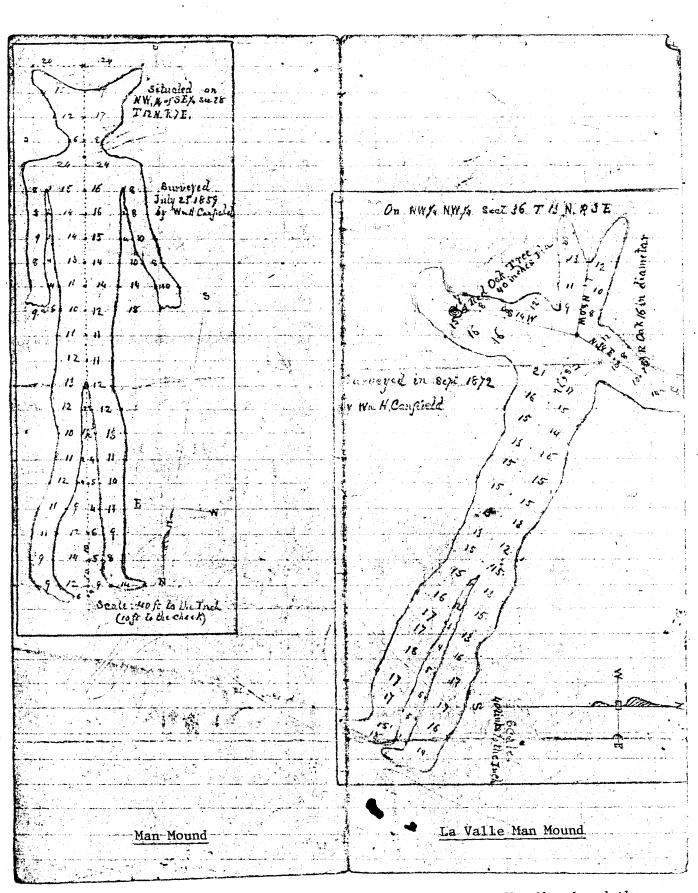
It represents, very clearly and decidedly, the human form, in the act of walking, and with an expression of boldness and decision which cannot be mistaken. The figure is no less than two hundred and fourteen feet in length; the head is thirty feet long, the body one hundred, and the legs eighty-four. The head lies towards the south, and the motion is westward. All the lines of this most singular effigy are curved gracefully, much care having been bestowed upon its construction. The head is ornamented with two projections or horns, giving a comical expression to the whole figure (1859: 365)." (See attached manuscript map by Canfield)

By 1905, a town road had been constructed across the mound, destroying most of the legs and feet -- the northernmost fifty feet of the mound. In 1907, the site and surrounding property were acquired by the Sauk County Historical Society and the Wisconsin Archeological Society and were dedicated as a park on August 8, 1908 (Brown 1906; 1908). (See attached map of site by A. B. Stout).

With the exception of the destruction of its legs sometime prior to 1905 the Man Mound remains as it was originally described by Lapham in 1859. The mound is approximately two and one-half feet high.

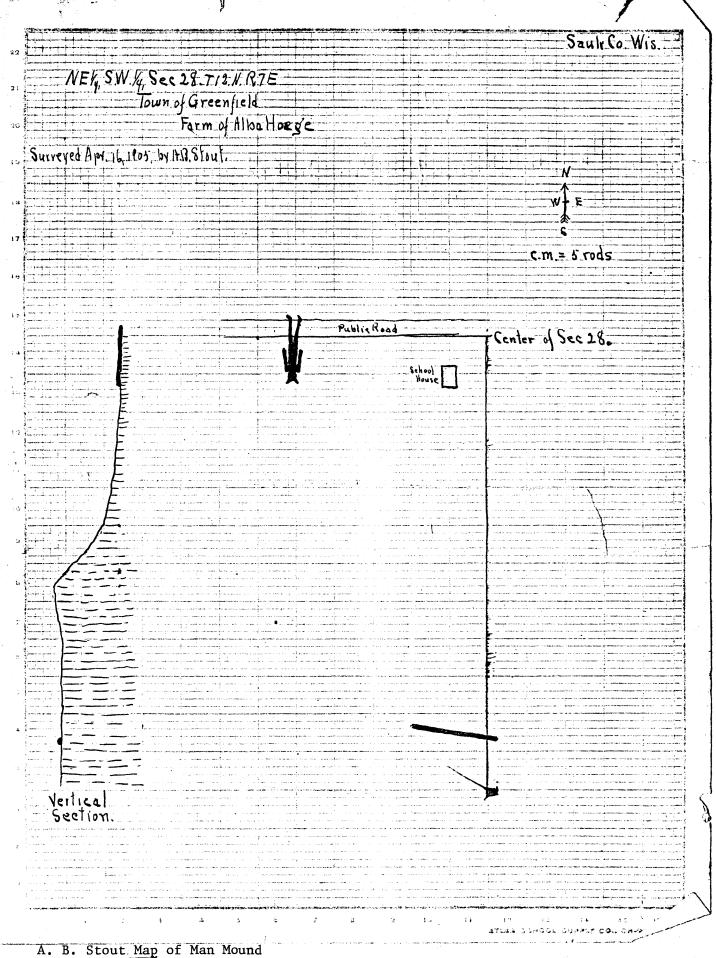
No professional archeological excavations have been undertaken in or near this site and there is no evidence of any nonprofessional excavations. With the exception of the brush and trees cleared from the mound and park area in 1908, the erection of a viewing platform (date unknown) and several other park improvements away from the mound itself, [see attached sketch map provided by the Sauk County Planning Commission] there are no other known alterations that have occurred at this site.

Continuation Sheet 1.



Copies by W. H. Canfield, of his original surveys of the Man Mound and the La Valle Man Mound.

N.D. Charles E. Brown Manuscript Collection (Sauk County), State Historical Society of Wisconsin.



1905

Charles E. Brown Manuscript Collection (Sauk County), Archives Division State Historical Society of Wisconsin

PERIOD AREAS OF SIGNIFICANCE -- CHECK AND JUSTIFY BELOW X PREHISTORIC XARCHEOLOGY-PREHISTORIC __COMMUNITY PLANNING __LANDSCAPE ARCHITECTURE ___RELIGION ___CONSERVATION __1400-1499 ___ARCHEOLOGY-HISTORIC __LAW SCIENCE -1500-1599 ___AGRICULTURE __ECONOMICS __LITERATURE XSCULPTURE ___1600-1699 ___ARCHITECTURE __EDUCATION __MILITARY ___SOCIAL/HUMANITARIAN __1700-1799 ___ART ___ENGINEERING ___MUSIC ___THEATER ___COMMERCE ___EXPLORATION/SETTLEMENT ___PHILOSOPHY ___TRANSPORTATION __1900-__COMMUNICATIONS __INDUSTRY ___POLITICS/GOVERNMENT __OTHER (SPECIFY) __INVENTION SPECIFIC DATES BUILDER/ARCHITECT

STATEMENT OF SIGNIFICANCE

8 SIGNIFICANCE

The significance of this site rests entirely in its sculptured form. Earth mounds constructed by the Effigy Mound Culture in Wisconsin (AD 700 to AD 1000) commonly represent various animals or linear and conical forms. Upon excavation, these mounds are usually found to contain human burials.

This human effigy mound is a rare example of effigy mound construction in Wisconsin and is the only remaining prehistoric monumental representation of the human form in the United States.

Based on an analysis of mythology and existing pictographs and petroglyphs, Peet (1898) speculated that the effigy mounds in Wisconsin were constructed by the ancestors of the Dakota Indians. Since certain mound types occur only in certain geographical areas and others appear to be clustered in certain areas, Peet felt that these represented various clan territories. This remains the most acceptable explanation for the distribution of effigy mounds.

Peet claimed that there were a total of fifteen human effigy mounds in the southcentral Wisconsin area of Dane, Sauk and Columbia Counties. This figure cannot be verified by any of the documentation in his book, nor by the archeological site records and manuscript collections housed at the State Historical Society of Wisconsin. Doubtlessly, Peet fell prey to the common nineteenth century error of mistaking certain bird effigy forms for human forms.

The only documented human effigy mounds known in Wisconsin are the Man Mound and the La Valle Man Mound (Brown 1908: 140-141, Plate 3; see attached sketch by Canfield). The La Valle Man Mound was obliterated by agricultural activity in the late nineteenth century.

9 MAJOR BIBLIOGRAPHICAL REFERENCES

	sin Archeologist, 6(2)): 45-46.		
Brown, Charles E. 19 7(4): 139-154.	08, "The preservation	of the Man Mound	, wisconsin Archeo.	IOGISC,
Brown, Charles E., Ma Historical Society		(Sauk County), Ar	chives Division, St	ate
10 GEOGRAPHICAL ACREAGE OF NOMINATED PRO UTM REFERENCES	1 70	Bacre - see 11-	20-78 phone report	5
A [1,6] [2] 8, 4[0,2] ZONE EASTING C [] [] 1] 1		B ZONE EASTING		
VENDAL BOONDANT DES				• ·
The boundaries of Mound Park.	the nominated propert	y coincide with t	those of the Man	
LIST ALL STATES AN	ID COUNTIES FOR PROPERTIES	S OVERLAPPING STATE	OR COUNTY BOUNDARIES	 ;
STATE	CODE	COUNTY	CODÉ	Ę
STATE	CODE	COUNTY	CODE	
11 FORM PREPARE NAME / TITLE Richard W. Dexter				
	Preservation Division Society of Wisconsin		DATE Duary 3, 1976	
STREET & NUMBER	SUCLELY OF WISCONSIN		TELEPHONE	,
816 State Street		608	3/262-2732 STATE	
Madison		Wis	sconsin 53706	
STATE HISTORI	C PRESERVATION	OFFICER CER	TIFICATION	
	ALUATED SIGNIFICANCE OF TH			
NATIONAL X	STATE_		LOCAL	
-	Preservation Officer for the Nati for inclusion in the National Reg by the National Park Service.			
STATE HISTORIC PRESERVATION		Mellind	1 among	<u>`</u>
TITLE Acting Direct State Histori FOR NPS USE ONLY	or . <u>cal Society of Wiscon</u>	<u>sin</u>	DATE 5/14/77)
	IS PROPERTY IS INCLUDED IN	THE NATIONAL REGIST	'ER	
Charles	alter 1		DATE 11.30. 28	-
ATTESTIZICY D. 7	nanklin	SERVATION {	DATE 11,24,78	REGISTER
Keren of Jile NATIONAL	· · · ·			GPO 892-453

. .

UNITED STATES DEPARTMENT OF THE INTERIOR NATIONAL PARK SERVICE

NATIONAL REGISTER OF HISTORIC PLACES INVENTORY -- NOMINATION FORM

FOR NPS USE ONLY MAY 1 8 1977

NOV 3 0 1978

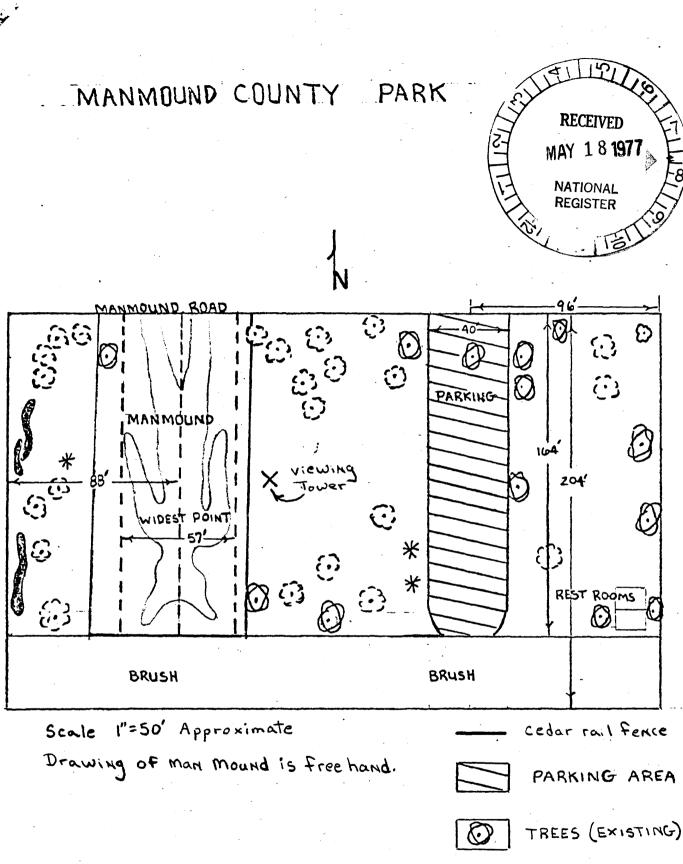
CONTINUATION SHEET 3 ITEM NUMBER 9 PAGE 1

Lapham, Increase A. 1859, "Man-shaped mounds in Wisconsin," <u>Wisconsin Historical</u> Collections, 4: 365-368.

Peet, Stephen D. 1898, Prehistoric America, Vol. II. Emblematic mounds and animal effigies, Chicago: American Antiquarian Office.

Stout, A. B. 1906, "Summary of the archaeology of eastern Sauk County, Wisconsin," Wisconsin Archeologist 5(2): 246-247.

1





TREES To be planted



Contraction of the second

Conifers To be planted

Sumac To be planted

This sketch provided by the Sauk County Planning Department.