


Boston National Ship Yard- April 1960 Charlestown Navy Yard Boston National Historical Park Photo Navy 1960 BNHP Neg. .HIN 1 1 1979 View South



Navy Yard Wall. West Bourdry Charlestown Navy Yard Boston National Historical Park Dick Fear, 6/78 MARO BNHP Neg. JUN 1 1 1979 View South



Navy Yard Wall, South West Boundry Charlestown Navy Yard Boston National Historical Park Dick Fear, 6/78 MARO BNHP Neg. JUN 1 1 1979 View North East



Gate 2, Yard Wall, Gate 1, Building 5 Charlestown Navy Yard Boston National Historical Park Dick Fear, 7/78 MARO BNHP Neg. JUN 1 1 1979 View South West



2nd Ave. Charlestown Navy Yard Boston National Historical Park Dick Fear 7/78 MARO JUN 1 1 1979 BNHP Neg. View North East



Gate 4 Charlestown Navy Yard Boston National Historical Park Dick Fear, 6/78 MARO JUN 1 1 1979 BNHP Neg. View East



Ship Way 2 (at right) Charlestown Navy Yard Boston National Historical Park Dick Fear, 6/78 MARGUN 1 1 1979 BNHP Neg. View North



Building 10 Crave 65 Dry Dock 1 Bldg. 24 Charlestown Navy Yard Boston Natioal Historical Park Dick Fear, 7/78 MARO JUN 1 1 1979 BNHP Neg. View North



Building 24, Dry Dock 1, Crave 65 Charlestown Navy Yard Boston National Historical Park Dick Fear, 6/78 MARO JUN 1 1 1979 BNHP Neg. View South East



Building 197, Dry Dock 2 Bldg 125, 24 Charlestown Navy Yard Boston National Historical Park Dick Fear, 6/78 MARO BNHP Neg. South East Elevation JUN 1 1 1979



Building 22, Building 24 Charlestown Navy Yard Boston National Hsitorical Park Dick Fear, 6/78 MARO BNHP Neg. JUN 1 1 1979 South West Elevations



Crame 65, Building 24 Charlestown Navy Yard Beston National Historical Park Dick Fear, 6/78 MARO BNHP Negt JUN 1 1 1979



Building 31, Building 120 Charlestown Navy Yard Boston National Historical Park Dick Fear, 6/78 MARO JUN 1 1 1979 BNHP Neg. View West



Building 32. Charlestown Navy Yard Boston National Historical Park Dick Fear, 6/78 MARO BNHP Neg. JUN 1 1 1979 View East



Building 33, 2nd Ave. Building 34 Charlestown Navy Yard Boston National Historical Park Dick Fear, 6/78 MARO

BNHP Neg.

View North East

JIN 1 1 1979




Building 34, Building 200 Charlestown Navy Yard Boston National Historical Park Dick Fear, 6/78 MARO BNHP Neg. North East Elevation JUN 1 1 1979



Building 42 Charlestown Navy Yard Boston National Historical Park Dick Fear, 6/78 MARO BNHP Neg. JUN 1 1 1979 View North



Building 53, West Boundry Charlestown Navy Yard Boston National Historical Park Dick Fear, 6/78 MARO BNHP Neg. JUN 1 1 1979 View South



Building 58 Charlestwon Navy Yard Boston NAtioanl Historical Park Jack Bouchêr Historic American Engineeri Record, H.C.R.S. U.S Dept. of Interior Interior View

JUN 1 1 1979



Building 60, Building 58 Charlestown Navy Yard Boston National Historical Park Dick Fear, 6/78 MARO BNHP Neg. JUN 1 1 1979 View South



Building 62, Building 60, Building 58 Charlestown Navy Yard Boston National Hisotrical Park Dick Fear, 6/78 MARO JUN 1 1 1979 BNHP Neg. View South



Building 67, Building 143 Charlestown Navy Yard Boston National Historical Park Dick Fear, 7/78 MARO BNHP Neg. JUN 1 1 1979 View North East



2nd Ave Building 75 Charlestown Navy Yard Boston National Historical Park Dick Fear, 6/78 MARO BNHP Neg. FIN 1 1 1979 View South West



Bridge accross Ship way No. 1, Bldg.103 Charlestown Navy Yard Boston National Historical Park Dick Fear, 6/78 MARO BNHP Neg. View West JUN 1 1 1979



Building 79 Charlestown Navy Yard Bosong National Historical Park Dick Fear, 6/78 MARO BNHP Neg. JUN 1 1 1979 View South



Bldg. 103, Shipway 1, Bldg 105, Bldg. 104 Charlestown Navy Yard Baston National Historical Park Dick Fear, 6/78 MARO BNHP Neg. JUN 1 1 1079 View North West



Building 103 Charlestown Navy Yard Boston National Historical Park Dick Fear, 6/78 MARO BNHP Neg. JUN 1 1 1979 View South




Building 104 Charlestown Navy Yard Boston National Historical Park Dick Fear, 6/78 MARO BNHP Neg. JIIN 7 1 1979 North East Elevation



Building 105 Charlestown Navy Yard Boston National Historical Park Dick Fear, 6/78 MARO BNHP Neg. JUN 1 1 1979 View South West



Building 105 JUN 1 1 1979 Charlestown Navy Yard Boston National Historical Park Dick Fear, 6/78 MARO BNHP Neg. South West Elevation



Building 105 JUN 1 1 1979 Charlestown Navy Yard Boston National Historical Park Jack Boucher, Historic American Engineering Record HCRS, U.S. Dept. of Interior, Interior View



Building 107 and 3rd Ave. Charlestown Navy Yard Boston National Historical Park Dick Fear, 6/78 MARO BNHP Neg. JUN 1 1 1979 View North East



Building 107 Charlestown Navy Yard Boston National Historical Park Dick Fear, \$/78 MARO BNHP Neg. JUN 1 1 1979 View North



Building 108 Charlestown Navy Yard Boston National Historical Park Dick Fear, 6/78 MARO BNHP Neg. JUN 1 1 1979 View West



Building 120 .Charlestown Navy Yard Boston National Historical Park Dick Fear, 6/78 MARO JUN 1 1 1979 BNHP Neg. South East Elevation



Building 120, Building 58 Charlestown Navy Yard Boston National Historical Park Dick Fear, 6/78 MARO JUN 1 1 1979 BNHP Neg. View West



Building 123 Charlestown Navy Yard Boston National Historical Park Dick Fear, 6/78 MARO JUN 1 1 1979 BNHP Neg. View North East



Building 136 Charlestown Navy Yard Boston National Historical Park Bick Fear, 6/78 MARO JUN 1 1 1979 South West Elevation



Building 197 Charlestown Navy Yard Boston National Historical Park Dick Fear, 7/78 MARO BNHP Neg. FFP 1 1 1070 South EAst Elevation



Building 198 Charlestown Navy Yard Boston National Historical Park Dick Fear, 6/78 MARO BNHP Neg. JUN 1 1 1979 View East



Gate 5, Building 199, Building 79 Charlestown Navy Yard Boston National Historical Park Dick Fear, 6/78 MARO BNHP Neg. JUN 1 7 1979 View East



Building 199, GAte 5, Buildin 77 Charlestown Navy Yard Boston National Historical Park Dick Fear, 6/78 MARO BNHP Neg. JUN 1 1 1979 View South



Building 199, Bldg 62, Bldg. 149 Charlestown Navy Yard Boston National Historical Park Dick Fear, 6/78 MARO 11 1979 BNHP Neg. View South



Building 199 Charlestown Navy Yard Boston National Historical Park Dick Fear, 6/78 MARO BNHP Neg. JUN 1 1 1979 View East



Barracks I, Parade, Building 136 Charlestown Navy Yard Boston National Historical Park Dick Fear, 6/78 MARO ATER & L BNHP Neg. JUN 11 19793 View North



Barracks I Charlestown Navy Yard Boston National Historical Park Dick Fear, 6/78 MARO BNHP Neg. JUN 1 1 1979 South East Elevation



Yard Wall, Quarters G Charlestown Navy Yard Boston National Historical Park Dick Fear, 6/78 MARO JUN 1 1 1979 BNHP Neg. View South



Quarters G Charlestown Navy Yard Boston National Historical Park Dick FEar, 6/78 MARO IIIN 11 1979 BNGP Neg. View North West



Quarters L, M, N, O. Charlestown Navy Yard Boston National Historical Park Dick Fear, 7/78 MARO JUN 1 1 1979 BNHP Neg. View West Vior IIna



An aerial photograph of the Boston Naval Shipyard, Boston, Massachusetts. The yard lies above the elevated road. Dry Dock Number 1 is on the right in the picture and the ropewalk is the long structure that parallels the elevated road in the center of the picture.

Courtesy U. S. Navy



Aerial Views of the Charlestown Navy Yard from the south, 1975.

JUN 1 1 1979



AS A HELICOPTER from the South Weymouth Naval Air Station hovered over USS Springfield (CLG-7), a photographer made this picture of the beehive of Shipyard activity extending from Pier 7 to "Old Ironsides" at Pier 1. Reading from front to back, the ships visible are USS Springfield USS Albany (CG-10), USS Egret (MSCO-46), USS Cardinal (MSCO-4), USS


(CLG-7), USS Boston (CAG-1), USS Perry (DD-844), USS Mitscher (DL-2), Hazelwood (DD-531), USS Skywatcher (AGR-3), USS Miller (DD-535), USS Hissem (DER-400), and USS Skylark (ASR-20).

(Photograph taken 1 April 1960



ALIVE WITH SHIPS was the north end of the Shipyard's waterfront when this aerial view was made several weeks age. This picture shows Piers 4 through ll. Reading from front to back, the ships visible are USS Skywatcher (AGR-3), USS Yosemite (AD-19), USS Albany (CG-10), USS Mitscher (DL-2), USS Perry (DD-844), USS Springfield (CLG-7), USS Thor (ARC-4), USS Hugh Purvis (DD-709), USS Macon (CA-132),

ARD-16, and USS Wasp (CVS-18). (Photograph taken 1 April 1960)



Dry Dock Number 1. The original portion of the dry dock begins where the cement

Courtesy U. S. Navv

walls end.




FOT N2
Navy Yard Boston

Main Entrance from the West

Que 10. 1899

NY2 4719-5-3- (L) SUPLECT Mais entrance from the West LO A LON Many Yard, Boston





Seneral view showing Cours,



View in Boston Naval Shipyard showing Bunker Hill Monument and training ship Wabash. Photograph taken in 1900.