National Register of Historic Places Inventory—Nomination Form

Continuation sheet

Item number

Inventory

For NPS use of

received

date enter

Page ¹⁴

INVENTORY

NAME: Ed Biederman Fish Camp

LOCATION: Left bank of the Yukon approximately 1/2 mile downriver across from the Kandik River.

UTMs: 07.725005.393025

QUADRANGLE: Charley River B-4 SCALE: 6:63 360

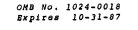
ACREAGE AND BOUNDARY DESCRIPTION: One and a guarter acres, boundary drawn in a square: 250' along the Arver bank; 250' back from the river to include all identified cultural resources. Two resources are excluded, a meat cache and upriver cabin, because their location was not verified in the field.

OWNERSHIP: The Biederman site was selected under the Native Allotment Act for tentative conveyance to a private party.

DESCRIPTION

The Ed Biederman Fish Camp was a highly evolved camp located almost opposite the Kandik River. The landscape had all the elements of the fish camp: good cliffs for eddys in which to place fish nets; a high birch terrace for the camp above water and ice; on a fresh water creek, as the Yukon itself is very silty; and plenty of wood. The landing was on a fifteen-to twenty-foot sloping gravel beach with a rather steep path thirty to forty feet leading up to the main cabin. There was an outdoor cookspot with benches and table in the shade of the willows looking out over the river. The site was comprised of the main cabin, bunkhouse, an upriver cabin, cache, greenhouse, meat cellar, doghouses, and the accouterments of a fish camp: fishwheels, boats, and drying racks. (P29,34,35; I13)

Frank and Al Fish, Pete Sommerville, and Ed Biederman, ca. 1916, built the 17'6"X31' main cabin out of logs hewn on the inside, which extend the full 31' length of the building.



United States Department of the Interior National Park Service

National Register of Historic Places Inventory—Nomination Form

Continuation sheet

Item number

received date entered

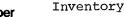
Page 15

For NPS use only

divided the interior into two rooms, They kitchen and bedroom, with logs notched into the exterior log wall. The lower portion of the kitchen wall was covered with oilcloth. By 1926, the original open porch was enclosed with a variety of materials: south side and a portion of the front, 3" (average diameter) poles; the remainder of the front, rough sawn planks; northside, a large sliding door, probably salvaged from Fort Egbert. Three windows were placed into the north (river) side wall, and one each on the south and west walls. The floor in the kitchen and bedroom was built of random width planking over stringers. The entry floor was built with constant sized planking set on grade. The roof deck was constructed of 4"-8" (average diameter) split poles supporting а layer of sod, eventually covered with corrugated metal. (P39,40; I14,15)

In 1918, the one room bunkhouse was built directly south of the main cabin. Ed Biederman used two dogs to haul the 7" (average diameter) logs, hewn on the inside, which were salvaged from Tom King's roadhouse on the other side of the river (Biederman). The flooring was built with planking set on grade. The door was placed in the east gable, and a window was placed in each of the other walls. The roof deck was constructed of 4"-6" (average diameter) split poles supporting sod, later covered with corrugated metal, which extended 8'3" in the front to create a porch over a dirt floor. (P41; I16)

Both constructed after 1926, the cache was located southeast and the greenhouse to the west of the main cabin. The cache, constructed of wood frame covered with irregular width planks laid diagonally, was raised on posts. (P42,43; I17) The greenhouse was constructed out of horizontal beaded siding, probably from Fort Egbert. It may also have been used as a tent frame. Another cabin, much the same as the bunkhouse, was built about 1/4 of a mile upriver. A meat cellar was carved into the hillside about 1/4 mile southeast of the campsite. (P47) Various A-frame doghouses, wooden boats, fishwheels, and drying racks were used at the camp.



National Register of Historic Places Inventory—Nomination Form

Continuation sheet

Item number

Inventory

dale enlered

Page16

For NPS use only

CONDITION

The Ed Biederman Fish Camp retains a high degree of historical integrity. It is used seasonally. Over time. there have been very few changes to the main cabin. The upriver cabin no longer has a roof. Doghouses, wooden boats, fishwheels, and drying racks are extant at the site. The site is clear, the cabin habitable with a new roof and sills. (P44,45,46)

HISTORICAL SIGNIFICANCE

Max Adolphus "Ed" Biederman ran the mail by dogsled from Circle to Eagle for over twenty years. Biederman used the site, whose buildings date from about 1916, as a summer fish camp, where he boarded dogs and caught fish for dog food. In the winter, he used the camp as a shelter on his mail route.

The Biderman family was representative of many families that settled into the river community. Ed Biederman was born September 19, 1861, in Bohemia. When he was 13 he immigrated to the U.S. In 1899 he joined the gold rush to Nome. He found all the land staked and turned to alternative forms of income on the lower Yukon. In 1910 Biederman carried mail by dogsled for the Northern Commercial Company around Rampart and Tanana. In 1912 Biederman assumed the Circle to Eagle route which he ran until 1925, when he lost his toes to frostbite from a trail accident. His son, Horace, finished the year. A member of the Biederman family held the mail contract from 1912 until 1938, except for four years lost to Johnny Palm and four years to Pacific airlines. In 1938 the airplane permanently replaced the dog sled for mail deliveries (Biederman; Scott, "Adolph Biederman"; Grauman, "Yukon Frontiers," 161-164; Springer).

Ed Biederman made the round trip between Eagle and Circle thirteen times in the winter. It was a six-day trip, one way on the trail, with a one day layover at Eagle and Circle. The first night out from Eagle Biederman spent at Frank "Heine" Miller's wood camp at the Tatonduk River. The second night was spent at Nation Roadhouse, and the third at his

OMB No. 1024-0018 Expires 10-31-87



NPS Form 10-900-a


fish camp. There he would switch dog teams. The fourth night out he spent at Woodchpper Roadhouse, then 26-Mile camp, and finally into Circle. Biederman stocked the roadhouses and shelter cabins for his own use. He generally carried over five hundred pounds of mail on a sled pulled by six to nine dogs (Biederman; Scott; Springer). The frequent mail trips it open, over the winter traìl kept providing а transportation route for miners, trappers, and other winter travelers. The trail was never more than a winter trail because most of it was on the frozen river.

Biederman kept twenty-four dogs of his own and often boarded up to sixty. Because dogs were virtually useless in the summer, mìners and trappers boarded their dogs with Biederman. (P32) Dogs had to be fed, so for Ed Biederman that meant a summer of fishing. The Biederman fish operation was impressive in its scale. He had two fishwheels, with 12'baskets that reached 8' into the water. (P36) They were pulled from the water by an enormous windlass built by Alfred Johnson. Biederman cleaned the fish at the river, then sent them to the drying racks on an overhead trolley. The drying racks were tiered, and could smoke 3600 fish at a time over three fires. (P30) On July 24, 1920, he wrote, "The fish [salmon] have been running heavy for six days but are slacking off now. I have got 900 up to date" (A. Biederman to C. Ott). A few years later he wrote, "The Dog Salmon being coming so fast I had to stop the wheel for two days. The last day's run she caught 900 in 12 hours. That was a little too much for me and Horace to handle.... (A. Biederman to C. Ott, August 25, 1924). Biederman sold the dried fish as far away as Eagle and Circle. He baled them in 65-pound bundles (C. Biederman; Scott; Knutson).

The Biederman operation was a family operation. He married Bella Roderick in 1916 and they had five children. In the winters, they lived in Eagle, where the children attended school. They left Eagle for the fish camp on the first of June and returned on the last boat before freeze-up at the end of September. (P37) When his sons took over the mail route, Biederman continued working for the N.C. Company,

United States Department of the Interior National Park Service

National Register of Historic Places Inventory—Nomination Form



Continuation sheet

Item number Inventory

Page ¹⁸

serving as a trouble shooter. The fish camp was active annually until Ed Biederman's death on March 4, 1945.

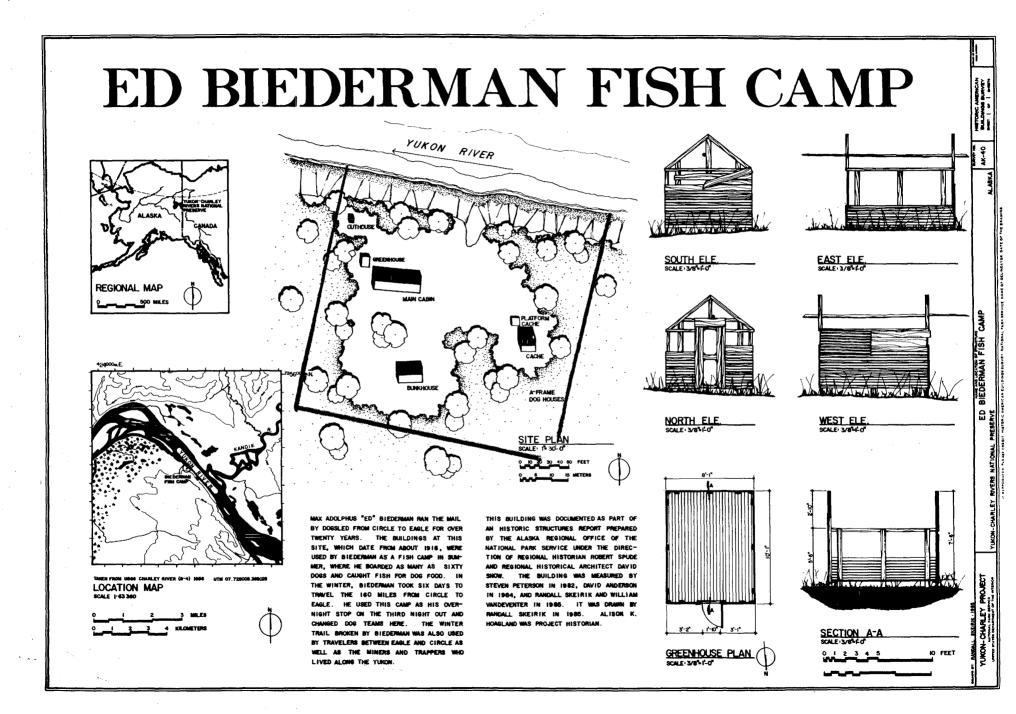
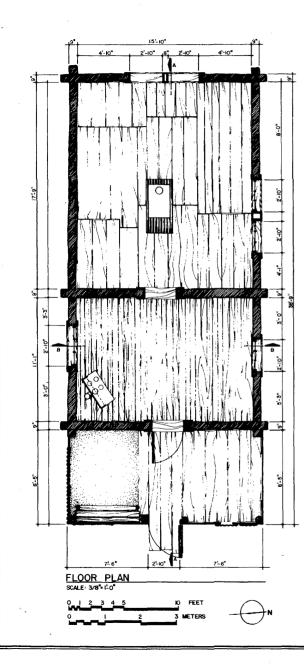



ILLUSTRATION 13 Ed Biederman Fish Camp, site plan, with boundary Yukon River Lifeways Randall Skeirik National Park Service, 1985

÷.

. W. W. Y.






EAST ELEVATION SCALE: 3/8"= 1-0" WEST ELEVATION SCALE : 3/8"=F0"

MATERIALS NOTES

- WALLS: ENTRY ORIGINALLY AN OPEN PORCH, THE ENTRY HAS BEEN ENCLOSED USING A VA-RIETY OF MATERIALS. THE SOUTH SIDE AND A PORTION OF THE FRONT ARE EN-CLOSED WITH 3' AVG. DIAMETER POLES. THE REMAINDER OF THE FRONT IS COVERED WITH 1' RANDOM WIDTH ROUGH SAWN PLANKS. THE NORTH SIDE REUSES A LARGE SLIDING DOOR POSSIBLY FROM FT. EGBERT. <u>KITCHEN AND BEDROOM</u> BOTH ROUGH SAWN METER LOGS HEWN ON THE INSIDE. THE LOWER PORTION OF THE KITCHEN WALL HAS BEEN COVERED WITH OILCLOTH.
- FLOOR: <u>ENTRY</u>- THE FLOORING IS 3"x12" PLANKING SET ON GRADE. <u>KITCHEN</u>- THE FLOORING IS 1/2" RAN-DOM WIDTH PLANKING NAILED TO STRINGERS SET ON GRADE AT 1"-0" O. C. <u>BEDROOM</u>- THE BEDROOM FLOOR IS COM-POSED OF PLANKING VARVING IN BOTH WIDTH AND LENGTH. STRINGERS ARE UNNYOWN.
- ROOF THE ROOF DECK IS OF 4"-8" AVG. DIAMETER SPLIT POLES SUPPORTING A LAYER OF SOD SUBSEQUENTLY COVERED WITH CORRUGATED METAL.



NC AMENICAN INGS BURVEY

ΞΞ.

AK- 40 A

BIEDERMAN MAIN CABIN

ED

YUKON-CHARLEY RIVERS NATIONAL

PROJECT

YUKON-CHARLEY

ALASKA

SECTION A-A SCALE: 3/8"+ 1-0" ILLUSTRATION 14 Ed Biederman Fish Camp, main cabin Yukon River Lifeways Randall Skeirik National Park Service, 1985

_/

k

·

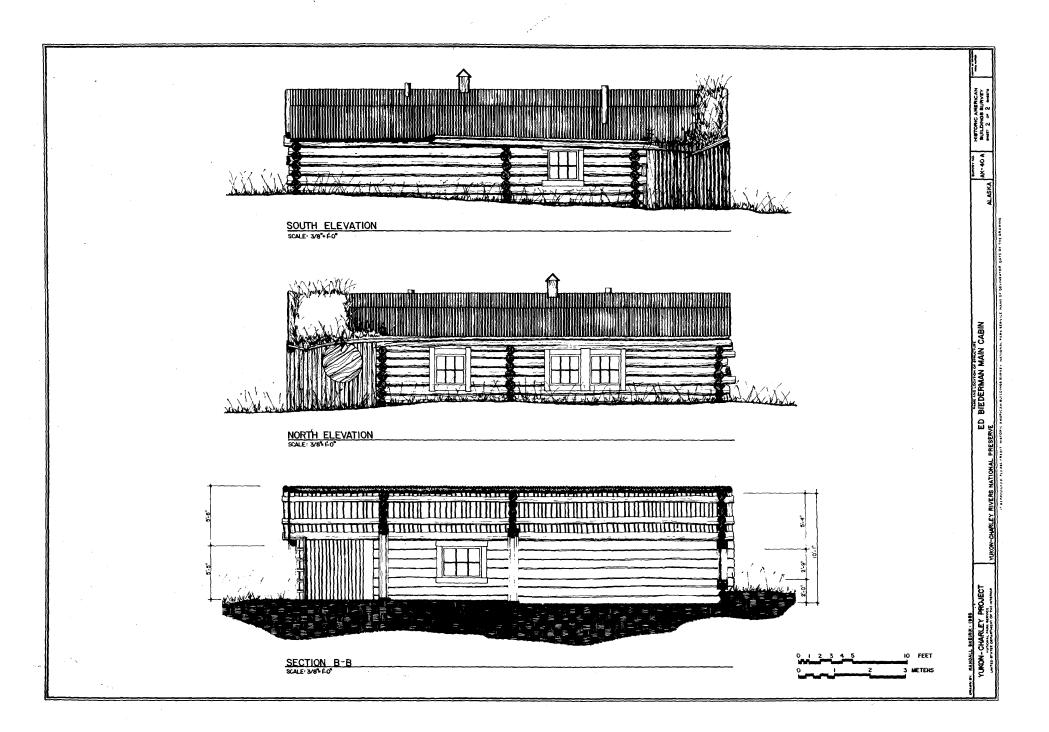


ILLUSTRATION 15 Ed Biederman Fish Camp, main camp Yukon River Lifeways Randall Skeirik National Park Service, 1985

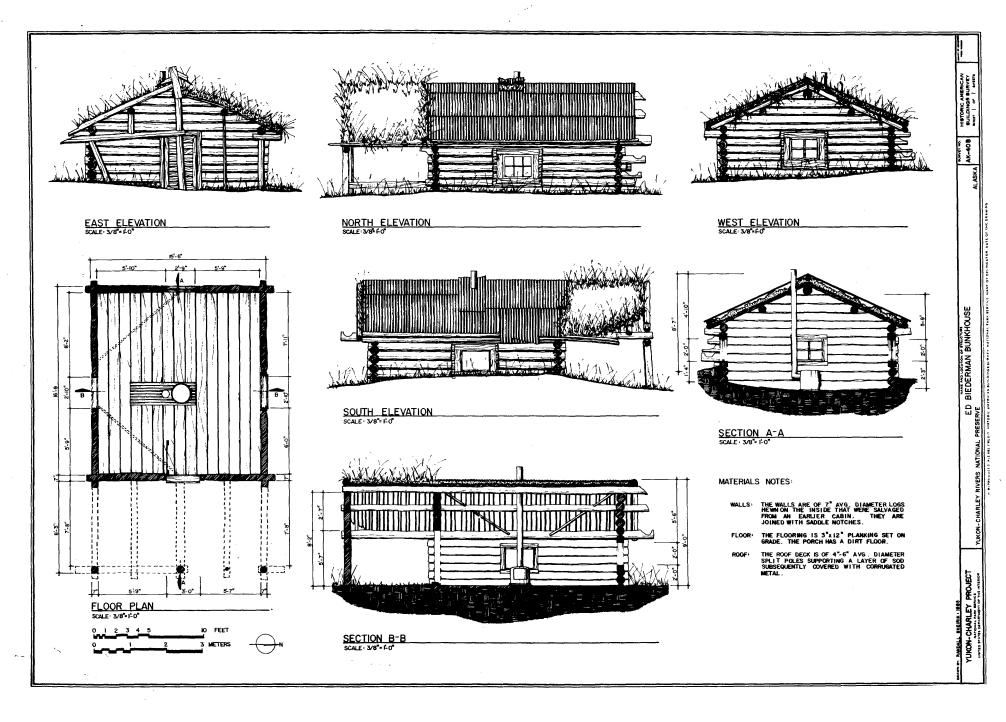


ILLUSTRATION 16 Ed Biederman Fish Camp, bunkhouse Yukon River Lifeways Randall Skeirik National Park Service, 1985

ì

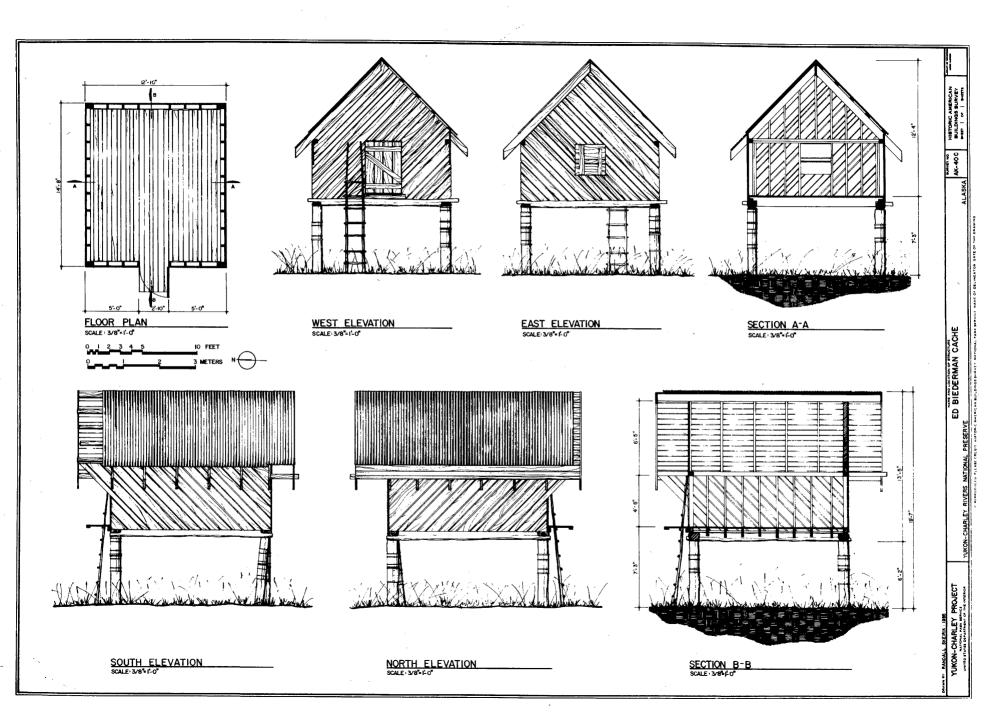


ILLUSTRATION 17 Ed Biederman Fish Camp, cache Yukon River Lifeways Randall Skeirik National Park Service, 1985