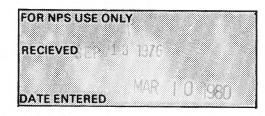


### UNITED STATES DEPARTMENT OF THE INTERIOR NATIONAL PARK SERVICE

# NATIONAL REGISTER OF HISTORIC PLACES PROPERTY PHOTOGRAPH FORM



### SEE INSTRUCTIONS IN HOW TO COMPLETE NATIONAL REGISTER FORMS TYPE ALL ENTRIES -- ENCLOSE WITH PHOTOGRAPH

1 NAME

HISTORIC

Winfield Mining Camp

AND/OR COMMON

2 LOCATION

Chaffee

COUNTY Road 390, Clear Creek, NE 1/4 Sec 28 T12S R81W, 6th PM

6th PM COUNTY

3 PHOTO REFERENCE

PHOTO CREDIT U.S.F.S.

DATE OF PHOTO 10/30/69

NEGATIVE FILED AT U.S. Forest Service, Pike & San Isabel National Forests 910 Hwy. 50 West, Pueblo, Colorado

4 IDENTIFICATION

DESCRIBE VIEW, DIRECTION, ETC. IF DISTRICT, GIVE BUILDING NAME & STREET


PHOTO NO.

Old school house at Winfield Photo looking northwest One of original buildings



### UNITED STATES DEPARTMENT OF THE INTERIOR NATIONAL PARK SERVICE

## NATIONAL REGISTER OF HISTORIC PLACES PROPERTY PHOTOGRAPH FORM



### SEE INSTRUCTIONS IN HOW TO COMPLETE NATIONAL REGISTER FORMS TYPE ALL ENTRIES -- ENCLOSE WITH PHOTOGRAPH

1. NAME

HISTORIC

Winfield Mining Camp

2

AND/OR COMMON

2 LOCATION

CITY, TOWN

\_\_\_VICINITY OF

Colorado

Chaffee

County Road 390, Clear Creek, NE 1/4 Sec 28 T12S R81W, 6th PM

3 PHOTO REFERENCE

PHOTO CREDIT U.S.F.S.

DATE OF PHOTO 10/30/69

NEGATIVE FILED AT U.S. Forest Service, Pike & San Isabel National Forests 910 Hwy. 50 West, Pueblo, Colorado

#### 4 IDENTIFICATION

DESCRIBE VIEW, DIRECTION, ETC. IF DISTRICT, GIVE BUILDING NAME & STREET

PHOTO NO.

Cabin identified as lot G on Winfield Summer Home Group map. Looking southwest One of original buildings

GPO 892-454



UNITED STATES DEPARTMENT OF THE INTERIOR
NATIONAL PARK SERVICE

# NATIONAL REGISTER OF HISTORIC PLACES PROPERTY PHOTOGRAPH FORM

RECIEVED SEP 3 3 1976

MAR 1 D 1980

## SEE INSTRUCTIONS IN HOW TO COMPLETE NATIONAL REGISTER FORMS TYPE ALL ENTRIES -- ENCLOSE WITH PHOTOGRAPH

1. NAME

HISTORIC

Winfield Mining Camp

3

AND/OR COMMON

**2 LOCATION** 

CITY. TOWN

\_\_VICINITY OF STATE

Chaffee

County Road 390, Clear Creek, NE 1/4 Sec 28 T12S R81W, 6th PM

3 PHOTO REFERENCE

PHOTO CREDIT U.S.F.S.

DATE OF PHOTO 10/30/69

NEGATIVE FILED AT U.S. Forest Service, Pike & San Isabel National Forests 910 Hwy. 50 West, Pueblo, Colorado

#### 4 IDENTIFICATION

DESCRIBE VIEW, DIRECTION, ETC. IF DISTRICT, GIVE BUILDING NAME & STREET

PHOTO NO.

Cabin identified as lot N on Winfied Summer Home Group map Looking northeast
One of original buildings

GPO 892-454



UNITED STATES DEPARTMENT OF THE INTERIOR NATIONAL PARK SERVICE

#### NATIONAL REGISTER OF HISTORIC PLACES PROPERTY PHOTOGRAPH FORM

FOR NPS USE ONLY

RECIEVED 2 2 1978

DATE ENTERED MAR 1 0 980

SEE INSTRUCTIONS IN HOW TO COMPLETE NATIONAL REGISTER FORMS

TYPE ALL ENTRIES -- ENCLOSE WITH PHOTOGRAPH

1. NAME

Winfield Mining Camp

AND/OR COMMON

2 LOCATION

CITY, TOWN

\_\_\_VICINITY OF

COTO

Chaffee

County Road 390, Clear Creek, NE4 Sec 28, T12S, R81W 6th P.M.

3 PHOTO REFERENCE

PHOTO CREDIT

U.S.F.S.

**NEGATIVE FILED AT** 

DATE OF PHOTO

10/30/69

U.S. Forest Service, Pike & San Isabel National Forests, 910 Hwy 50 West, Pueblo, CO

4. IDENTIFICATION

DESCRIBE VIEW, DIRECTION, ETC. IF DISTRICT, GIVE BUILDING NAME & STREET

PHOTO NO.

Representative Cabin (Lot B on Winfield Summer Home Group map) showing recent construction approximately 1960's



### UNITED STATES DEPARTMENT OF THE INTERIOR NATIONAL PARK SERVICE

#### NATIONAL REGISTER OF HISTORIC PLACES PROPERTY PHOTOGRAPH FORM

FOR NPS USE ONLY

RECIEVED EB 2 8 1978

DATE ENTERED MAR | 0 1980

## SEE INSTRUCTIONS IN HOW TO COMPLETE NATIONAL REGISTER FORMS TYPE ALL ENTRIES -- ENCLOSE WITH PHOTOGRAPH

1. NAME

HISTORIC

Winfield Mining Camp

AND/OR COMMON

### 2 LOCATION

Colo.

Chaffee county

County Road 390, Clear Creek, NE<sup>3</sup>/<sub>4</sub> SEC 28, Tl2S, R81W 6th P.M.

3 PHOTO REFERENCE

PHOTO CREDIT U.S.F.S.

DATE OF PHOTO

10/30/69

U.S. Forest Service, Pike & San Isabel National Forests, 910 Hwy 50 West, Pueblo, CO

#### 4 IDENTIFICATION

DESCRIBE VIEW, DIRECTION, ETC. IF DISTRICT, GIVE BUILDING NAME & STREET

Representative Cabin (Lot C on Winfield Summer Home Group map) showing recent construction approximately 1960's

PHOTO NO.



### UNITED STATES DEPARTMENT OF THE INTERIOR NATIONAL PARK SERVICE

## NATIONAL REGISTER OF HISTORIC PLACES PROPERTY PHOTOGRAPH FORM

FEB 10 1978

DATE:ENTERED MAR | 0 1980

## SEE INSTRUCTIONS IN HOW TO COMPLETE NATIONAL REGISTER FORMS TYPE ALL ENTRIES -- ENCLOSE WITH PHOTOGRAPH

#### 1. NAME

Winfield Mining Camp

AND/OR COMMON

### 2 LOCATION

Colo.

Chafee

County Road 390, Clear Creek, NE<sup>1</sup>/<sub>4</sub> SEC 28, T12S, R81W 6th P.M.

3 PHOTO REFERENCE

PHOTO CREDIT U.S.F.S.

DATE OF PHOTO 10/30/69

U.S. Forest Service, Pike & San Isabel National Forests, 910 Hwy 50 W., Pueblo, CO

#### 4 IDENTIFICATION

DESCRIBE VIEW, DIRECTION, ETC. IF DISTRICT. GIVE BUILDING NAME & STREET
Cabin on Lot K of Winfield Summer Home Group map. Age unknown. However, more recent than schoolhouse or Lots G or N cabins. (Said to have been constructed in 1930's)



UNITED STATES DEPARTMENT OF THE INTERIOR
NATIONAL PARK SERVICE

## NATIONAL REGISTER OF HISTORIC PLACES PROPERTY PHOTOGRAPH FORM

FOR NPS USE ONLY
RECIEVED FEB 2 8 1980

MAR 1 0 1980

DATE ENTERED

### SEE INSTRUCTIONS IN HOW TO COMPLETE NATIONAL REGISTER FORMS TYPE ALL ENTRIES -- ENCLOSE WITH PHOTOGRAPH

1. NAME

HISTORIC WINFIELD MINING CAMP

AND/OR COMMON

**2 LOCATION** 

15 mile N.W. of Buena Vista, CO
CITY TOWN \_\_\_\_VICINITY OF

STATE Colorado

COUNTY Chaffee

on County Road 390, Clear Creek, NE's Sec. 28, T12S, R81W, 6th PM

3 PHOTO REFERENCE

PHOTO CREDIT U.S. Forest Service

DATE OF PHOTO

**NEGATIVE FILED AT** 

U.S. Forest Service, Pike and San Isabel National Forests, Pueblo, CO

4 IDENTIFICATION

DESCRIBE VIEW, DIRECTION, ETC. IF DISTRICT, GIVE BUILDING NAME & STREET

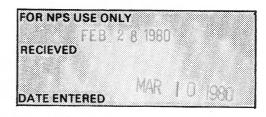
PHOTO NO.

LOT A, Showing recent construction, 60's



UNITED STATES DEPARTMENT OF THE INTERIOR NATIONAL PARK SERVICE

#### NATIONAL REGISTER OF HISTORIC PLACES PROPERTY PHOTOGRAPH FORM



### SEE INSTRUCTIONS IN HOW TO COMPLETE NATIONAL REGISTER FORMS TYPE ALL ENTRIES -- ENCLOSE WITH PHOTOGRAPH

#### 1. NAME

HISTORIC

WINFIELD MINING CAMP

AND/OR COMMON

### 2 LOCATION

COUNTY Pood 390 Clear Creek NEW See S

STATE Colorado

COUNTY Chaffee

County Road 390, Clear Creek, NE1/4 Sec. 28, T12S, R81W., 6th PM

#### 3 PHOTO REFERENCE

PHOTO CREDIT U.S. Forest Service

DATE OF PHOTO 1969

**NEGATIVE FILED AT** 

U.S. Forest Service, Pike and San Isabel National Forests, Pueblo, CO

#### 4. IDENTIFICATION

DESCRIBE VIEW, DIRECTION, ETC. IF DISTRICT, GIVE BUILDING NAME & STREET


PHOTO NO.

Cabin on Lot J, Winfield Summer Home Group Winfield Mining Camp Cabin Constructed approx. 1881



#### UNITED STATES DEPARTMENT OF THE INTERIOR NATIONAL PARK SERVICE

#### NATIONAL REGISTER OF HISTORIC PLACES PROPERTY PHOTOGRAPH FORM



#### SEE INSTRUCTIONS IN HOW TO COMPLETE NATIONAL REGISTER FORMS TYPE ALL ENTRIES -- ENCLOSE WITH PHOTOGRAPH

#### **NAME**

HISTORIC WINFIELD MINING CAMP

AND/OR COMMON

#### LOCATION

CITY TOWN 15 mi. N.W. of Buena Vista CO VICINITY OF on County Road 390, Clear Creek, NE' Sec. 28, T12S, R81W, 6th PM

STATE Colorado

COUNTY Chaffee

**PHOTO REFERENCE** 

PHOTO CREDIT U.S. Forest Service

DATE OF PHOTO

**NEGATIVE FILED AT** 

U.S. Forest Service, Pike and San Isabel National Forests, Pueblo, CO

#### IDENTIFICATION

DESCRIBE VIEW, DIRECTION, ETC. IF DISTRICT, GIVE BUILDING NAME & STREET

PHOTO NO.

Lot N. Recent construction, Possibly 1950's



UNITED STATES DEPARTMENT OF THE INTERIOR
NATIONAL PARK SERVICE

## NATIONAL REGISTER OF HISTORIC PLACES PROPERTY PHOTOGRAPH FORM

FOR NPS USE ONLY
FEB 2 8 1980

RECIEVED

MAR 1 0 1980

SEE INSTRUCTIONS IN HOW TO COMPLETE NATIONAL REGISTER FORMS

TYPE ALL ENTRIES -- ENCLOSE WITH PHOTOGRAPH

1. NAME

HISTORIC Winfield Mining Camp

AND/OR COMMON

2 LOCATION

15 miles Northwest of Buena Vista to County Road 390
Then 11 miles West to Winfield Mining Camp.

Cemetery in approx. SE & Sec. 21, T12S R81W 6th PM

COUNTY Chaffee

Cemetery in approx. SE & Sec. 21, 1125 Roll (

**3 PHOTO REFERENCE** 

PHOTO CREDIT U.S.F.S.

DATE OF PHOTO 6/77

NEGATIVE FILED AT U.S. Forest Service, Pike & San Isabel National Forests, 910 Hwy 50 West, Pueblo, CO

4 IDENTIFICATION

DESCRIBE VIEW, DIRECTION, ETC. IF DISTRICT, GIVE BUILDING NAME & STREET

PHOTO NO.

Winfield Cemetary looking Northwest from East side.



### UNITED STATES DEPARTMENT OF THE INTERIOR NATIONAL PARK SERVICE

# NATIONAL REGISTER OF HISTORIC PLACES PROPERTY PHOTOGRAPH FORM

FOR NPS USE ONLY
FEB 2 8 1980
RECIEVED

MAR [ 0 1980
DATE ENTERED

SEE INSTRUCTIONS IN HOW TO COMPLETE NATIONAL REGISTER FORMS

TYPE ALL ENTRIES -- ENCLOSE WITH PHOTOGRAPH

1. NAME

HISTORIC

WINFIELD MINING CAMP

AND/OR COMMON

2 LOCATION

CITY. TOWN 15 mi N.W. of Buena \_\_\_\_\_VICINITY OF Vista, CO

STATE Colorado

COUNTY Chaffee

3 PHOTO REFERENCE

PHOTO CREDIT Unknown

DATE OF PHOTO Unknown - probably about 1916

NEGATIVE FILED AT (Copy of Negative)

U.S. Forest Service, Pike and San Isabel National Forests, Pueblo, CO

4. IDENTIFICATION

DESCRIBE VIEW, DIRECTION, ETC. IF DISTRICT, GIVE BUILDING NAME & STREET

PHOTO NO.

View of Winfield mining camp from the south side looking north.