UNITED STATES DEPARTMENT OF THE INTERIOR NATIONAL PARK SERVICE

NATIONAL REGISTER OF HISTORIC PLACES INVENTORY -- NOMINATION FORM

FOR NPS USE ONLY

RECEIVED JAN 2 9 1980

DATE ENTERED

JUL 3

1980

	SEE II	NSTRUCTIONS IN <i>HOW TO</i> TYPE ALL ENTRIES O			3
1	NAME				
	HISTORIC				
	Bisbee Histor	ric District			
	AND/OR COMMON				
	sam	ie .			
	LOCATION	U.S. 80	o Programs Culab Tak	tomohomos on II C	II aba 00 e
	STREET & NUMBER	north and west of the in an irregular area	_	_	
	SINCE! & NUMBER	Clawson Avenue	bounded by Hain 50	·	, and
	CITY, TOWN	Olawson Avenue		NOT FOR PUBLICATION CONGRESSIONAL DISTR	ICT
	Bisbee		VICINITY OF	#2	101
	STATE		CODE	COUNTY	CODE
	Arizona		04	Cochise	003
	CLASSIFICA	ATION			
	CATEGORY	OWNERSHIP	STATUS	PRES	ENT USE
	_XDISTRICT	PUBLIC	XOCCUPIED	AGRICULTURE	X_MUSEUM
	BUILDING(S)	PRIVATE	XUNOCCUPIED	X_COMMERCIAL	X PARK
	STRUCTURE	X вотн	WORK IN PROGRESS	X_EDUCATIONAL	X_PRIVATE RESIDENCE
	SITE	PUBLIC ACQUISITION	ACCESSIBLE	X ENTERTAINMENT	
	OBJECT	IN PROCESS	YES: RESTRICTED	X government	SCIENTIFIC
		BEING CONSIDERED	XYES: UNRESTRICTED	INDUSTRIAL	_TRANSPORTATION
			NO	MILITARY	OTHER:
	OWNER OF	PROPERTY			
	NAME				
		rship: see appended	nronerty inventory		
	STREET & NUMBER	iship: see appended	property inventory		
	No federally	owned property			
	CITY, TOWN			STATE	
		·	VICINITY OF		
į	LOCATION	OF LEGAL DESCR	IPTION		
Ī	COURTHOUSE,				
		^{TC.} Cochise County Cour	thouse		
	STREET & NUMBER				
		Quality Road and Qua	arry Canyon		
	CITY, TOWN			STATE	
		Bisbee		Arizona	
6	REPRESEN'	TATION IN EXISTI	ING SURVEYS		
	TÎTLE				
	See continuat	ion sheet			
	DATE				
			FEDERAL	STATECOUNTYLOCAL	
	DEPOSITORY FOR SURVEY RECORDS				
	CITY, TOWN			STATE	
	CITT, ICTVIV			JIAIL	

CONDITION

CHECK ONE

CHECK ONE

XEXCELLENT

XFAIR

X_DETERIORATED
__RUINS
__UNEXPOSED

X_UNALTERED X_ALTERED X_ORIGINAL SITE
__MOVED DATE_____

DESCRIBE THE PRESENT AND ORIGINAL (IF KNOWN) PHYSICAL APPEARANCE

Nestled in a relatively flat section of Tombstone Canyon, a narrow gorge in the Mule Mountains of southeastern Arizona, the Bisbee Historic District contains the essential features of a prosperous, early twentieth century mining town. The core of the area is a dense amalgamation of contiguous commercial buildings pressed together along several narrow streets---principally Main Street and lower Brewery Gulch. Interspersed among the business blocks, usually on prominent sites, are a variety of institutional structures housing much of the community's governmental, educational, and religious activity. Residences make up the remainder of the buildings in the district. A few of these are multi-storied lodging houses but most are single family cottages clustered on narrow terraced lots along winding This pattern is typical of the main residential area which extends northwest of the district up Tombstone Canyon. Although a few of the buildings in the district are of recent vintage the bulk of the structures date from a period beginning about 1890 and ending about 1915. During these two and half decades Bisbee was the center of a booming mining district, the proceeds of which supported a relatively high quality and style of development in comparison with the region as a whole.

In rough terms the Historic District may be envisioned as an irregular wedge pointing in a northwesterly direction. The apex, which is formed by the intersection of Main Street and Clawson Avenue, is distinguished as the setting for the Cochise County Courthouse (Bi-5), St. Patrick's Church (Bi-3), and the Loretto Academy The base of the wedge, at the opposite end of the District, is formed by O.K. Street and its more prominent parallel, Brewery Gulch. A historic City Park (Bi-174) and the Phelps Dodge General Office Building (Bi-38) mark the approximate intersections of Brewery Gulch with Clawson Avenue and Main Street, respectively. In between the three perimeter streets is a web of major and minor roadways. of these drives were originally dry stream beds. However, as buildings were erected along side them, the major washes were eventually named, graded, and paved. Where the grade was too steep, steps were put in rather than the pavement. All of these properties and most of the structures adjacent to the outer streets are included The only exception to this pattern is a section north of Clawson Avenue between Howell (Shearer) Avenue and Opera Drive in which the height of the building terraces elevate the associated structures above the general line of the streetscape.

A more detailed accounting of the Historic District property begins with the red brick Phelps Dodge General Office Building (NR Bi-38) on the north side of Queen Avenue. On the south side of the plaza is the Phelps Dodge Mercantile (Bi-35), a Streamline Modern structure built in 1931 which contrasts strongly with the style of most other commercial properties in the District. To the west of the Plaza are entrances to Subway Alley and Main Street. Subway Alley is actually a secondary access to Main, Beginning across from the old Copper Queen Hospital (Bi-40), it parallels Main for several hundred feet before hooking between the Fair Building (Bi-58) and its annex (Bi-60) to meet Main.

FHR-8-300A (11/78)

UNITED STATES DEPARTMENT OF THE INTERIOR HERITAGE CONSERVATION AND RECREATION SERVICE

NATIONAL REGISTER OF HISTORIC PLACES INVENTORY -- NOMINATION FORM

FOR HCRS USE ONLY
RECEIVED JAN 2 9 1980
DATE ENTERED JUL 3

CONTINUATION SHEET

ITEM NUMBER 6

PAGE 1

The nomination is based upon intermittent survey work done from 1976 to 1979 by an architect, a historian, and an art historian. All were under contract with the Arizona SHPO. Records from the survey are on file at the offices of the Heritage Conservation Section, Arizona State Parks Board, 1688 W. Adams, Phoenix, Arizona 85007. One property in the district, the Phelps Dodge General Office Building (Bi-38), is already listed on the National Register.

UNITED STATES DEPARTMENT OF THE INTERIOR HERITAGE CONSERVATION AND RECREATION SERVICE

NATIONAL REGISTER OF HISTORIC PLACES INVENTORY -- NOMINATION FORM

FOR HCRS USE ONLY
RECEIVED JAN 2 9 1980
DATE ENTERED JUL 3 1980

CONTINUATION SHEET

ITEM NUMBER 7

PAGE 2

Main Street itself is entered between two prominent landmarks: the Bank of Bisbee (Bi-48) and the Copper Queen Library and Post Office (Bi-34). Initially Main Street is strongly commercial in character: two to three story structures built flush with the rights-of-way. Density is high and visibility limited as the street bends westerly at the Anguis Building (Bi-26), opposite the Subway Alley intersection. At the First Baptist Church (Bi-20), Main Street winds northerly past Castle Rock and the Castle Rock Hotel (Bi-17). From this point on, the district along Main Street is highly residential, white one and two story houses dotting the street level and the hillsides. After another turn to the west Main reaches the Clawson Avenue intersection and the Courthouse.

Proceeding easterly along Clawson, the district rises steeply and the visual impression is one of single story houses half hidden by trees and shrubbery. Climbing past Bisbee High School (Bi-117), Clawson crests at Howell (Shearer) Avenue and begins a gradual descent in a southeasterly direction toward Opera Drive. From its intersection with Clawson, Howell meanders east of St. John's Episcopal Church (Bi-129), loops around a parking lot, passes in front of the YWCA Building (Bi-41) and the Copper Queen Hotel (Bi-161) to terminate at Brewery Gulch. Just beyond St. John's, Howell meets with Sowle Avenue which serves primarily as the main drive to the church. Mansfield, another short street, connects with Clawson north of the high school and provides vehicular access to a housing cluster on Clawson Hill.

Opera Drive, which forms the District boundary after its intersection with Clawson, begins where Howell passes the YWCA Building. Moving uphill past the YMCA (Bi-157), the drive zig-zags around Central School (Bi-156) before heading easterly past the old City Park (Bi-174). On the opposite side of the park Brewery Gulch and O.K. Street run back downhill toward Queen Avenue and Naco Road. The streetscape in this area is dense with buildings and, at least on the upper stretches, cottonwood trees. About in the middle of the block, the clock tower of the Pythian Castle (Bi-215) rises above the roof tops to provide a point of orientation for much of the town.

Near the Pythian Castle a number of contiguous-one-room dwellings line the street. These structures, known as lodging houses, were common to the town. They were not, however, the kind of boarding house known in the East which provided full residential accommodations for both couples and single people. Rather these structures were built to provide minimal sleeping space for the town's bachelor miners. No dining or cooking facilities were included. By way of contrast, the levels cut into Chihuahua Hill east of O.K. Street were the sites for a few single family residences. Not the least of the distinguishing features of these buildings is a commanding view of the Historic District set against the backdrop of Tombstone Canyon and Bisbee's northern development.

UNITED STATES DEPARTMENT OF THE INTERIOR HERITAGE CONSERVATION AND RECREATION SERVICE

NATIONAL REGISTER OF HISTORIC PLACES INVENTORY -- NOMINATION FORM

FOR HCRS USE ONLY
RECEIVED JAN 2 9 1980
DATE ENTERED. JUL 3' 1980

CONTINUATION SHEET

ITEM NUMBER

PAGE 3

The Bisbee Historic District contains numerous building types: hotels, social lodges, schools, churches, commercial structures, residences, and governmental buildings. Residences and smaller commercial buildings are predominantly of frame, adobe, or block. Larger structures are usually made of more substantial materials such as brick, steel, or concrete. Most of the buildings are rather plain but there are noteworthy examples which show the features of particular stylistic conventions. Among those styles represented in the District are Victorian Italianate, Second Renaissance Revival, Gothic Revival, Neo-Classical Revival, Streamline Modern, Mission Revival, Sullivanesque, Art Deco, and Colonial Revival. Although a few buildings were executed with close attention to the precepts of one of these various styles, most structures are better characterized as having been simply influenced by a respective model, or two. In the majority of cases, influence is primarily evidenced by applied design elements. The greatest amount of attention to style is visible in the commercial and institutional properties. About two-thirds of these buildings were architect designed.

PERIOD

AREAS OF SIGNIFICANCE -- CHECK AND JUSTIFY BELOW

PREHISTORIC	ARCHEOLOGY-PREHISTORIC	COMMUNITY PLANNING	LANDSCAPE ARCHITECTURE	RELIGION
1400-1499	ARCHEOLOGY-HISTORIC	CONSERVATION	LAW	SCIENCE
1500-1599	AGRICULTURE	ECONOMICS	LITERATURE	SCULPTURE
1600-1699	XARCHITECTURE	EDUCATION	MILITARY	X.SOCIAL/HUMANITARIAN
1700-1799	ART	ENGINEERING	MUSIC	THEATER
X 1800-1899	COMMERCE	EXPLORATION/SETTLEMENT	PHILOSOPHY	TRANSPORTATION
X.1900-	COMMUNICATIONS	XINDUSTRY	POLITICS/GOVERNMENT	_OTHER (SPECIFY)
		INVENTION		

SPECIFIC DATES

BUILDER/ARCHITECT

STATEMENT OF SIGNIFICANCE

The significance of the Bisbee Historic District is ultimately derived from the community's close association with Phelps Dodge Company, one of the great industrial corporations of the twentieth century. Although Bisbee was founded before Phelps Dodge began its operations in the area, the town's physical and social development were closely intertwined with that of the company. As a result the Historic District exhibits many of the characteristics of an early-twentieth-century, company-dominated mining town. These include segregated housing areas, numerous high quality public buildings, and a stylish commercial center—all of which are substantially intact. In addition to the social and architectural value which is consequently tied to the District, Bisbee is also noteworthy for the national prominence it acquired during the labor strike of 1917 which resulted in the notorious Bisbee Deportation.

The rich ores of the Mule Mountains, which fueled the economy of the town and the company, were discovered by an Army scouting party in August, 1877. Civilian prospectors soon followed. The original Copper Queen Mine was located in December of 1877 and the first smelter was built in 1878. Within a year capitalists from San Francisco and the East Coast had begun to invest heavily in the district. An informal camp quickly developed, became a town of sorts, and eventually took the name of Judge DeWitt Bisbee, one of the more prominent investors. At the time the town was not very imposing, but the mining activity there and in nearby Tombstone had drawn a sizable percentage of the territory's small population into a rather remote region. In recognition of the consequent need for more immediate governmental administration a new county, called Cochise, was formed in February, 1881, with Tombstone as the county seat.

It was about this time that the Phelps Dodge Company, through the person of James Douglas, began to influence the history of Bisbee. Douglas, who had developed innovations in ore porcessing for mines in Pennsylvania, first received a sample of copper from the Copper Queen Mine in 1880. He was impressed by its quality, and made a point to visit Bisbee early in 1881. On his recommendation, the Phelps Dodge Company purchased the claim adjoining the Copper Queen and began its venture into the copper business. Douglas was put in charge of the operations. Both Douglas and the company achieved outstanding success. By 1970, \$2 billion worth of ore had been produced in the Bisbee mining district——most of it from properties owned by Phelps Dodge. The company is now one of the giants of the industry and the Douglas family one of national recognition.

9 MAJOR BIBLIOGRAPHICAL REFERENCES

See continuation sheet

		UTM NOT	VERIFIED	
10 GEOGRAPHICAL D	ATA	ACREAGE NO	T VERIFIFN	
ACREAGE OF NOMINATED PROPERT				
QUADRANGLE NAME Bisbe	ee, Ariz.	-	QUADRANGLE SCALE	1:24,000
A 1, 2 6 0, 3 4, 2, 0	3, 4, 7, 9, 1, 6, 0	в 1, 2 6 0	3 4 2 0 3 4 7	8 7 5 0
zone EASTING c 1, 2 6 0, 2 4, 6, 0	NORTHING 3, 4, 7, 8, 7, 4, 0	ZONE EAST D 1, 2 6 0	ing NORTHIN 2 4, 6, 0 3, 4 7,	vg 9 7, 5, 0
EL L	Lililil	FL.	للثا لتلا	Lul
G VERBAL BOUNDARY DESCRIP	PTION	н[] [بلنا لبنا	<u> </u>
See continuation sheet	t ersi			1.30 1.33
LIST ALL STATES AND C	OUNTIES FOR PROPE	RTIES OVERLAPPING STA	ATE OR COUNTY BOUN	DARIES
STATE	CODE	COUNTY		CODE
STATE	CODE	COUNTY		CODE
NAME/TITLE Janet Stewart, James Garrison ORGANIZATION Heritage Conservation	n, Contract Hist	orical Architect;		al Historian othweiler, Regist
STREET & NUMBER	Section, AZ Sta	Le raiks board	TELEPHONE	
1688 West Adams	<u> </u>	<u> </u>	(602) 23 STATE	14 −4174
Phoenix			Arizona	85007
12 STATE HISTORIC P	RESERVATIO	ON OFFICER CE	ERTIFICATION	J
THE EVALUA	ATED SIGNIFICANCE O	F THIS PROPERTY WITH	IN THE STATE IS:	
NATIONAL X	STA	ATE	LOCAL	
As the designated State Historic Pre hereby nominate this property for in criteria and procedures set forth by t	nclusion in the National	Register and certify that		
STATE HISTORIC PRESERVATION OFFI	CER SIGNATURE	amesly	Uo	
TITLE	SHPO	<u> </u>	DATE 3/1	Dec 1979
FOR NPS USE ONLY I HEREBY CERTIFY THAT THIS P	ROPERTY IS INCLUDE	D IN THE NATIONAL REC	DATE 7/3	180
ATTEST: KEEP PR OF THE NATIONAL	REGISTER LYN TO	Towner	DATE 6/2	10/80
-CHIPT OF RECESTION	U	-	1	/

UNITED STATES DEPARTMENT OF THE INTERIOR HERITAGE CONSERVATION AND RECREATION SERVICE

NATIONAL REGISTER OF HISTORIC PLACES INVENTORY -- NOMINATION FORM

FOR HCRS USE ONLY
RECEIVED JAN 2 9 1980
DATE ENTERED JUL 3 980

CONTINUATION SHEET

ITEM NUMBER 8

PAGE 2

Transportation and smelting were big problems in the early years. In 1880 ore was shipped by wagon to the nearest railhead at Benson and from there to New York. The next year it was found to be cheaper to send it west from Benson to San Francisco and then by ship to New York. Finally it was discovered that an even less expensive route was by rail to Guaymas, a Mexican seaport. By 1886 the first smelters proved to be inadequate. A new one was built which produced over one million pounds of ore a month. As this amounted to over 100 tons of freight a day, Phelps Dodge asked the Santa Fe to build a branch line to Bisbee. The suggestion was refused so the company built its own railroad from Bisbee to Fairbank and eventually to Benson. By 1900 it was again necessary to increase the smelting operations. The lack of sufficient water at Bisbee led to the construction of a new smelter town, Douglas, on the Mexican border.

The fortunes of Bisbee closely followed that of the copper industry. town had a population of 300 people, nearly all living in tents. Three years later there were 500 people and tents were beginning to be replaced by wood and adobe By 1890 there were over 1500 residents, the mining industry had acquired an air of permanence, and Main Street's wood false fronts were being replaced with substantial brick buildings with intricate ornamentation. Hillsides were now dotted with miner's frame cottages, creating part of the town's special character. who could afford finer houses escaped the congested sections on the east side of the canyon and built in prominent locations such as Quality Hill and Higgins Hill. One of the most congested areas was lower Brewery Gulch. As the name suggests, it was a center of activity for many of the bachelor miners. Saloons, shops, and multiple storied lodging houses were packed together along a narrow roadway. Further up the Gulch was the red light district and beyond that, residences for less affluent The town was incorporated in 1902 and the new municipal government soon had brick paving laid on Main, Howell, and Brewery. Previously the streets were either dust or mud with stepping stones placed for pedestrians to cross the morass. By 1904 Bisbee had over 10,000 people and was rapidly adding more brick buildings. Electric lights and gas were added the same year. Streetcars were installed in 1908 and ran until 1927 when they were replaced by buses. The prominence of the community was recognized in 1929 when voters chose to move the county seat from Tombstone to Bisbee. An Art Deco courthouse (Bi-5), completed in 1931 according to the design of Tucson architect Roy Place, elegantly symbolized Bisbee's stature as a mining center.

Of course, Bisbee's growth was not without its setbacks. Floods and fires were the greatest threat to life and property. Built as it was in a steep canyon the town was naturally subject to periodic water flow. This condition was worsened by smelter fumes which denuded the hillsides of vegetation and so increased surface

UNITED STATES DEPARTMENT OF THE INTERIOR HERITAGE CONSERVATION AND RECREATION SERVICE

NATIONAL REGISTER OF HISTORIC PLACES INVENTORY -- NOMINATION FORM

FOR HCRS USE ONLY
RECEIVED JAN 2 9 1980
DATE ENTERED JUL 3 1980

CONTINUATION SHEET

ITEM NUMBER 8

PAGE 3

runoff. Heavy floods consequently inundated the district in 1886, 1890, and 1908. In the flood of 1890 a 20 foot wall of water roared down the canyon in one memorable night. The 1908 flood deposited several feet of mud and debris in the post office before passing on. That same year a fire did \$500,000 worth of damage in the commercial district along Main Street. Bond issues were passed thereafter to pay for subways and retaining walls to keep the rush of water out of the streets and buildings. About the same time a water system was installed which assured adequate fire protection.

The most notable single event in the history of Bisbee was the Deportation of 1917. part of a long concerted effort by the mining companies to crush organized labor in It was a vigilante action, financed and directed primarily by Phelps Dodge, which grossly violated the civil liberties of all the workers involved. national scandal and international embarrassment for the United States, its implications were contained only because of the far greater importance of the War. of the trouble was apparently caused by company-hired detectives posing as Industrial Workers of the World, but there were real grievances as well. protested that the companies were evading the anti-blacklist law by sending men for physical examinations and telling the doctor which ones to turn down. asked that blasting not be allowed during working shifts, that there be no discrimination against union members, and that the men receive a flat minimum wage rather than a sliding scale. The companies refused to meet with the grievance committee and said that the War made such demands "treasonable". A strike was subsequently called for June 27, 1917. Two weeks later, on July 12, sheriff Harry Wheeler broke the strike, with the help of a 1200 man posse organized by mine managers under the direction of Walter Douglas. More than 1000 workers from the district were rounded up, herded into cattle and box cars especially provided by the El Paso and Southwestern Railroad (a Phelps Dodge subsidiary), and removed from the town. tion to the mass kidnapping, the vigilantes conducted kangaroo courts and maintained tight control over the district for the next three months. No one was ever punished for the violations or for the flagrant disobediance of the state and federal laws which occurred.

Although Bisbee remained a vital mining town for nearly three-quarters of the twentieth century, the end of World War I marked the end of large scale physical development in the community and lowered production in the mines. Initially the local economy was depressed by a slump in the copper market caused by high wartime stockpiles, the lack of a further military market, and the discovery of new copper deposits in South America. However, the industry revived gradually in the 1920's only to be setback again by the Great Depression. This slump was partially offset by a tariff on imported copper imposed in 1934. Throughout this period the

UNITED STATES DEPARTMENT OF THE INTERIOR HERITAGE CONSERVATION AND RECREATION SERVICE

NATIONAL REGISTER OF HISTORIC PLACES **INVENTORY -- NOMINATION FORM**

FOR HCRS USE ONLY JAN 2 9 1980 RECEIVED JUL 3. *lun*n DATE ENTERED

CONTINUATION SHEET

ITEM NUMBER

PAGE

4

grade of ore was gradually declining. This forced the industry to continually Open pit mining at Bisbee was started develop new methods for copper extraction. in 1917 at Sacramento Hill (Pit). Steamshovel operations there ceased in 1929. The famous Lavender Pit, one of the largest open pit copper mines in the world, was opened in 1951 and continued in operation until 1974. The Copper Queen Mine closed down in the summer of 1975. By the 1970's the Bisbee operation had become a minor part of Phelps Dodge production, but the closing of the mines was a serious blow to the town. County offices have continued to operate out of Bisbee and there is some hope that tourism, settlement by retirees, and housing for people stationed at Fort Huachuca will help keep the town alive.

The architecture of Bisbee reflects its economic history. A few miner's cabins still perch on the hillsides and the scarcity of post World War I buildings demonstrates the town's lack of growth after 1920. In fact, the Historic District is essentially turn-of-the-century, roughly 1895 to 1915, when the community had the resources and stability for major construction. In most towns these buildings would have been razed or drastically remodeled by now. but in Bisbee economic conditions have not warranted such an investment. Generally speaking the remaining buildings can be divided into five categories. First are the public and semi-public facilities erected by or with partial support from Phelps Dodge. These include the Copper Queen Hospital (Bi-40), Copper Queen Hotel (Bi-161), YMCA (Bi-157), and the Copper Queen Library and Post Office (Bi-34). Second are the many commercial structures erected by industrious merchants who were ready to speculate on a strong economy Noteworthy business blocks include the Citizens Bank and Trust for the district. (Bi-53), the Letson Block (Bi-30), the Medigovich Building II (Bi-163), the Muheim Block (Bi-241), and the Johnson Building (Bi-64). Several of the best commercial buildings were built after the 1908 fire on Main Street. A third group consists of religious, social, and education facilities such as Covenant Presbyterian Church (Bi-160), BPOE Building (Bi-65), and the Central School (Bi-156). A high percentage of buildings in the preceeding three categories were designed by architects. The two most active designers were Henry Trost, a prominent El Paso architect who was much influenced by the Chicago School, and Frederick C. Hurst, a local architect who had a special affinity for cut stone. The final two building categories-lodging houses and single family residences--usually show little evidence of much attention to formal architectural styles. Noteworthy exceptions include Castle Rock Hotel (Bi-17), the Billy Brophy House (Bi-112) and the Spencer Clawson Residence (Bi-93).

In recognition of its heritage, the City of Bisbee is taking an active part in historic and architectural preservation. The city-owned, Phelps Dodge General Office Building has been in the process of restoration and rehabilitation for several years and is now being used as a community center and museum. Daily tours are also being

FHR-8-300A (11/78)

UNITED STATES DEPARTMENT OF THE INTERIOR HERITAGE CONSERVATION AND RECREATION SERVICE

NATIONAL REGISTER OF HISTORIC PLACES INVENTORY -- NOMINATION FORM

FOR HCRS USE ONLY

RECEIVED JAN 2 9 1980

DATE ENTERED.

JUL 3, 300

CONTINUATION SHEET

ITEM NUMBER 8

PAGE 5

made through the restored Copper Queen Mine, which is on the west side of U.S. 80 opposite Queen Avenue. To further encourage Preservation of the old town center the City has established a historic zone, the boundaries of which include the limits of the proposed National Register District. The City has cooperated fully in the preparation of the Historic District nomination.

UNITED STATES DEPARTMENT OF THE INTERIOR NATIONAL PARK SERVICE

FOR NPS USE ONLY RECEIVED JAN 2 9 1980 JUL 3 (86)

NATIONAL REGISTER OF HISTORIC PLACES INVENTORY -- NOMINATION FORM

CONTINUATION SHEET

ITEM NUMBER 9 PAGE]

Arizona Historical Foundation. Photo Collection.

Arizona Historical Society. Archives.

Bisbee Chamber of Commerce. Bisbee Mining District, 1923.

Bisbee City Directory, 1914 & 1916.

Bisbee Civic Center Museum. Archives.

Bisbee Daily Review, 1914

Bisbee Evening Miner, 1905-1910

Bisbee Ore, 1915

Boroweic, Margaret L. Bisbee's Historic Homes, 1976

Burgess, Opie Rundle. <u>Bisbee</u>, Not So Long Ago, 1967

Byrkit, James. "Life and Labor in Arizona". Unpublished PhD dissertation, 1972

Carnapas, Evelyn. First National Bank historian. Personal communication, August, 1978

City of Bisbee. Records.

Cleland, Robert G. History of Phelps Dodge 1834-1950. 1952.

County of Cochise. Records.

Cox, Annie M. "History of Bisbee, 1877 to 1937". 1938

Ferguson, Morris & Associates. Comprehensive Plan (HUD Project AZ PO46), Bisbee, Arizona. Phoenix, 1971.

Keith, Stanton B. <u>Index of Mining Properties in Cochise County, Arizona</u>, 1973

Laughton, H.H. James Douglas: A Memoir, 1940

Newkirk, William W. "Historical Geography of Bisbee, Arizona", 1966

University of Arizona, College of Architecture, <u>Bisbee</u>, <u>Arizona - Architectural</u> Potentials, Summer, 1972

UNITED STATES DEPARTMENT OF THE INTERIOR NATIONAL PARK SERVICE

NATIONAL REGISTER OF HISTORIC PLACES INVENTORY -- NOMINATION FORM

FOR NPS USE ONLY
RECEIVED JAN 2 9 1980
DATE ENTERED JUL 3 1980

CONTINUATION SHEET

ITEM NUMBER

PAGE

2

Wentworth, Frank L. Bisbee with the Big B, 1938

White, Edward T. Register of Historic Places Inventory, c. 1974

UNITED STATES DEPARTMENT OF THE INTERIOR HERITAGE CONSERVATION AND RECREATION SERVICE

NATIONAL REGISTER OF HISTORIC PLACES INVENTORY -- NOMINATION FORM

FOR HCRS USE ONLY

RECEIVED JAN 2 9 1980

DATE ENTERED U 3 90

CONTINUATION SHEET

ITEM NUMBER

PAGE

10

2

Verbal Boundary Description

The boundary of the Historic District begins at the intersection of Taylor Avenue and Brewery Gulch; proceeds east between Blocks 12 and 13 to the NE corner of Lot 43. Block 12; thence south to include Lots 45, 33, 32, 8, 9 and 11 of Block 12; continues south to include Lots 22, 23, 24, 25, 26, 32, 31, 7, 3, 35, and 39 of Block 1; continues southerly to include Lots B, C and D of Nancy Hanks; thence from the SE corner of Lot D, Nancy Hanks to the lot lines behind the Jomanovich Building (Bi-234) and its two adjacent structures; thence SW to the center line of Naco Road; follows Naco Road westerly to Queen Avenue; thence south along the east lot line of the Phelps Dodge Annex property to the City of Bisbee Town limits; thence westerly along the City limit to Commerce Alley; continues westerly along the center line of Commerce Alley to the northern boundary of the Copper Prince; thence parallel to Main Street (Tombstone Canyon) along the rear lot lines of the properties fronting that road to the SW corner of Lot 32B, Block Q; proceeds westerly in a straight line to the South corner of Lot 48, Block Q; follows the West Lot lines of Lot 48 and 47. Block O to Oak Avenue; proceeds NW along the center line of Oak Avenue to the flume which parallels Lots 22, 25 and 26, Block Q; proceeds NE up the flume to Main Street; follows the center line of Main Street to western boundary of the Molyina Mine: then North and East on the Molyina boundaries to Howell Avenue; thence to the SW corner of Lot 17, Block 9; proceeds North and East to encompass Lots 17, 18, 19, 16, 13, 10, 7, and 6 of Block 9; thence along the center line of Clawson Avenue to Opera Avenue; follows Opera Avenue to Taylor Avenue around the City Park to P.O.B.

UNITED STATES DEPARTMENT OF THE INTERIOR HERITAGE CONSERVATION AND RECREATION SERVICE

NATIONAL REGISTER OF HISTORIC PLACES INVENTORY -- NOMINATION FORM

FOR HCRS USE ONLY
RECEIVED JAN 2 9 1980
DATE ENTERED

CONTINUATION SHEET

ITEM NUMBER

PAGE

Appendix A: Property Inventory

The following inventory provides basic information about the buildings in the Bisbee Historic District. Each property is identified by a number with the prefix Bi-. The rating of the structures is given in code: (S) significant, (C) contributing, and (I) intrusion. Addresses indicated correspond to the 1930 Sanborn fire insurance map. No other systematic method of verifying street addresses was available at the time of the nomination. Legal descriptions are based upon assessor's maps from Cochise County. Because of overlying patented mining claims (Nancy Hanks, Copper Jack, Copper Prince, and Molvina Mines) and consolidation of property by Phelps Dodge Corporation some of the original subdivision designations have been pre-empted. In such instances the property is simply identified as "Pt. of"-- implying that the actual legal description can probably be traced or demarked based upon much earlier maps.

Appendix B: Maps

Map B1: USGS Map of the Bisbee quadrangle

Map B2: Portion of Cochise County General Highway Map

Map B3: Bisbee Historic District Reference Map

United States Department of the Interior National Park Service

National Register of Historic Places Continuation Sheet80004487

Section number _____ Page ____ BISBEE HISTORIC DISTRICT Bisbee, Cochise County, Arizona

ADDITIONAL DOCUMENTATION:

APPROVAL 80004487 NPS Form 10-900 (Rev. 10-90)

United States Department of the Interior National Park Service

RECEIVED

NATIONAL REGISTER OF HISTORIC PLACES REGISTRATION FORM

NOV 1 5 1993

NATIONAL

REGISTER

This form is for use in nominating or requesting determinations for individual properties and districts. See instructions in How to Complete the National Register of Historic Places Registration Form (National Register Bulletin 16A). Complete each item by marking "x" in the appropriate box or by entering the information requested. If any item does not apply to the property being documented, enter "N/A" for "not applicable." For functions, architectural classification, materials, and areas of significance, enter only categories and subcategories from the instructions. Place additional entries and narrative items on continuation sheets (NPS Form 10-900a). Use a typewriter, word processor, or computer, to complete all items.

historic name	Correction to	the Bisbee H	listoric District			
other names/site n	umber					
	·					
2. Location						====
	========				==========	====
street & number	105 A Clawso	n Avenue		no	t for publication	
city or town	Bisbee	anda A7		vicinity	code <u>003</u>	
zip code 85603	ona	code_ <u>AZ</u> _	county	Cocnise	code <u>003</u>	
•					=========	====
3. State/Federal						
As the designated that this X no for registering propprofessional require	authority under to mination reties in the Nation hends	e====== the National H request for de tional Register in 36 CFR Pa	listoric Preser termination of of Historic P rt 60. In my	vation Act of 19 feligibility meet laces and meet opinion, the pro	986, as amended, I he sthe documentation state procedural and perty X meets	ereby c standar
As the designated that this X no for registering properofessional requirence meet the Nationally statewide	authority under to mination reties in the Nationements set forth nal Register Criteral _X_locally. (the National Hequest for de ional Register in 36 CFR Paeria. I recomm	listoric Preser termination of of Historic P rt 60. In my nend that this uation sheet fo	vation Act of 19 feligibility meet laces and meet opinion, the property be corradditional cor	986, as amended, I he is the documentation so the procedural and inpertyX_ meets considered significant	ereby c standar
As the designated that thisX no for registering propprofessional require not meet the Nationationally statewide Signature of certifications.	authority under to mination reties in the Nation all Register Critical reties in the National Register Critical reties reties in the National Register Critical reties	the National Hequest for de ional Register in 36 CFR Paeria. I recomm See continu	listoric Preser termination of of Historic P rt 60. In my nend that this uation sheet fo	vation Act of 19 feligibility meet laces and meet opinion, the property be corradditional cor	986, as amended, I he is the documentation so the procedural and inpertyX_ meets considered significant	ereby c standar
As the designated that thisX no for registering properties on the National statewide Signature of certifications.	authority under to mination reties in the Nation all Register Critical reties in the National Register Critical reties reties in the National Register Critical reties	the National Hequest for de ional Register in 36 CFR Paeria. I recomm See continu	listoric Preser termination of of Historic P rt 60. In my nend that this uation sheet fo	vation Act of 19 feligibility meet laces and meet opinion, the property be corradditional cor	986, as amended, I he is the documentation so the procedural and inpertyX_ meets considered significant	ereby c standar
As the designated that thisX no for registering properties on the National requires not meet the Nationationally statewide Signature of certife ARUCAN	authority under to mination reties in the Nation all Register Critical X locally. (Ying official	the National Hequest for de ional Register in 36 CFR Paeria. I recomm See continu	listoric Preser termination of of Historic P rt 60. In my nend that this uation sheet fo	vation Act of 19 feligibility meet laces and meet opinion, the property be corradditional cor	986, as amended, I he is the documentation so the procedural and inpertyX_ meets considered significant	ereby c standar
As the designated that thisX no for registering propprofessional require not meet the Nationationally statewide Signature of certifications.	authority under to mination reties in the Nation all Register Critical X locally. (Ying official	the National Hequest for de ional Register in 36 CFR Paeria. I recomm See continu	listoric Preser termination of of Historic P rt 60. In my nend that this uation sheet fo	vation Act of 19 feligibility meet laces and meet opinion, the property be corradditional cor	986, as amended, I he is the documentation so the procedural and inpertyX_ meets considered significant	ereby c standar
As the designated that thisX no for registering properofessional require not meet the Nationationally statewide Signature of certification of the state of t	authority under to mination reties in the Nation all Register Critical reties in the National Register Critical reties in the National Register Critical reties in the National Register Critical reties a finite in the National Register Critical	the National Hequest for de ional Register in 36 CFR Paeria. I recomm See continue Date PARICS meets	listoric Preser termination of thistoric Port 60. In my nend that this liation sheet for 27049	vation Act of 19 eligibility meet laces and meet opinion, the property be corrected additional corrected.	986, as amended, I he is the documentation so the procedural and inpertyX_ meets considered significant	ereby c

NPS Form 10-900-a (8-86)

United States Department of the Interior National Park Service

NATIONAL REGISTER OF HISTORIC PLACES CONTINUATION SHEET

Section Correction

Page _1___

name of property
Cochise, Arizona
county and State
Bisbee Historic District
name of historic district listing

Correction to the Bisbee Historic District, listed in the National Register of Historic Places on July 3, 1980.

CONTRIBUTING PROPERTY

ADDRESS

105A Clawson Avenue

SURVEY SITE NO.

Bi 242

UTM Zone 12 E 602 860 N 3479 090

The above property was not listed when the Bisbee Historic District, Cochise County, Arizona, nomination was sent to the Keeper in 1980. The property was in poor condition so was left off the district map and was not mentioned as either a contributor, or a non-contributor.

A review of the property has been conducted by the Bisbee Design Review Board and approved by the City Council in respective public hearings on July 21 and August 3, 1993. Documentation was reviewed by staff of the State Historic Preservation Office who concur that the property should now be listed as a contributor to the historic district by virtue of its age and integrity. The property lies within the boundaries of the historic district.

The Arizona State Historic Preservation Officer requests the Keeper to add the property listed above to the contributor list in the Bisbee Historic District nomination.

Bi-37 Property Name: Commercial Building Rating:

Address: 18 Main Street and me s-17

Owner:

Mary Ortega

P.O. Box 1916; Bisbee, AZ 85603

Legal Description: Bisbee Townsite; Block 4; Lot 20

Notes: Built 1905 along with 14 Main Street; one story volume with

three arches

Parcel # 103-62-167

Bi-38 Property Name: Phelps Dodge General Office Building Rating: NR 1

Address: 5 Queen Avenue

Owner: City of Bisbee

Legal Description:

Built 1894 listed in the National Register Notes:

See National Register nomination for this property

Bi-39Property Name: Nurses Home Rating: C

Address: 20 Howell Avenue, Southside

Arthur and Valerie Small Owner:

P.O. Box 64; Bisbee, AZ 85603

Legal Description: Bisbee Townsite; Block 4; Pt. Lot 4

Built 1904; one story masonry structure; originally used to house

nurses employed at the Copper Queen Hospital

Bi-40 Property Name: Copper Queen Hospital (3rd)

Rating: S

23 Queen Avenue Address:

Owner: Covenant Presbyterian Church

Drawer CH; Bisbee, AZ 85603

Legal Description: Bisbee Townsite; Block 4; Lots 3-4

small classical detailing; elaborate brickwork in facade

Built c. 1914; Neo-Colonial influence; 2 story masonry structure;

See Philips

Bi-109 Property Name: Cunningham House

Rating: S

Address: 123 Clawson Avenue

Owner: Phelps Dodge Corporation

Copper Queen Branch; Bisbee, AZ 85603

Legal Description: Part of Block P; Molvina Mine

Notes: Built pre-1906; single story frame building, projecting bays,

porch with turned posts, built by Michael J. Cunningham, the

founder of the Bank of Bisbee

Bi-110 Property Name:

Rating:

Address:

Owner:

VOID NUMBER

Legal Description:

Notes:

Bi-111 Property Name:

Rating:

Address:

Owner:

VOID NUMBER

Legal Description:

Notes:

Bi-112 Property Name: Billy Brophy House

Rating: S

Address: 115 Clawson Avenue

Owner: Douglas B. and Doris E. Lemke

P.O. Box 511; Bisbee, AZ 85603

Legal Description: Bisbee Townsite; Block 9; Lot 11, 12, and 13; Pts. of

Lots 14, 15, and 16

Notes: Built pre-1901; one and a half story frame structure with major

addition, Queen Anne influences, hipped and gabled roof, with deep overhangs, octagonal porch with columns, built by William H. Brophy, member of the Irish immigrant family which become one

of Arizona's most influential families

Parcel # 103-62-52

Bi-113 Residence Property Name:

Rating: C

Address: 113 Clawson Avenue

Owner:

Ida T. Power

P.O. Box 861; Bisbee, AZ 85603

Legal Description: Bisbee Townsite; Block 9; Lots 8, 9, and 10

Built approx. 1910; single story, rectangular plan with porches

at front and rear

Parcel # 103-62-51

Bi-114 Property Name: Residence Rating: C

Address: 111 Shearer Avenue

Owner:

Tom Cernohouz

P.O. Box 104; Bisbee, AZ 85603

Legal Description: Bisbee Townsite; Block 9; Lots 6 and 7

Built prior to 1901; single story frame house, gabled roof,

porches with columns

Parcel # 103-62-050

Bi-115 Property Name: Residence Rating: C

Address: 103 Shearer Avenue

Richard D. and Maria Luisa Tate Owner:

P.O. Box 1315; Bisbee, AZ 85603

Legal Description: Bisbee Townsite; Block 9; Lot 3

Built pre-1931; slump block building with flat roof

Parcel # 103-62-75

Bi-116 Property Name: Residence Rating: C

Address: 101 Shearer Avenue

Richard D. and Maria Luisa Tate Owner:

P.O. Box 1315; Bisbee, AZ 85603

Legal Description: Bisbee Townsite; Block 9; Pts. of Lots 1 and 2; Block 10;

Pts. of Lots 21 and 22

Built pre-1901; one story bungaloid structure, gabled roof, exposed Notes:

rafters at overhangs, front porch

Bi- 117 Property Name: Bisbee High School

Rating: S

Address: 104 Clawson

Owner: Bisbee School District #2

Bisbee, AZ 85603

Legal Description: Bisbee Townsite; Lots 22-28 Inc.; Block 5; Lots 36-44

Inc.; Block 25; Lots 34, 34b, 33 and 35, Block 5

Notes: Built 1914; rebuilt 1920; four stories, flat-roof, decorative

cornice, corner entry, rounded corners on two sides L-shaped plan

Bi- 118 Property Name: Residence

Rating: C

Address: 6 Mansfield Avenue

Owner: James J. Vernan Platner

4008 N. 34th Street; Phoenix, AZ 85018

<u>Legal Description</u>: Bisbee Townsite; Block 5; Lot 32

Notes: Built 1910; single story concrete structure, square plan with

porches at front and rear

Bi- 119 Property Name: Residence

Rating: C

Address: 12 A Mansfield Avenue

Owner: Maria Economy

P.O. Box 42; Bisbee, AZ 85603

Legal Description: Bisbee Townsite; Block 5; Lots 29-30

Notes: Built 1903; single story concrete block; rectangular plan;

front and rear porches

Bi- 120 Property Name: Residence

Rating:

Address: 14 Mansfield Avenue

Owner: Maria and Agnes Economy Garcia

P.O. Box 42; Bisbee, AZ 85603

Legal Description: Bisbee Townsite; Block 5; Lot 10

Notes: Built 1910; single story; concrete block structure

Bi- 121 Property Name: Residence

Rating: C

Address: 57B Anguis Avenue

Owner:

Patricia A. Robison

Box 1175; Bisbee, AZ 85603

Legal Description: Bisbee Townsite; Block 5, Lot 11

Notes: Built pre-1931, Concrete block

Bi- 122 Property Name: Residence

Rating: C

Address: Anguis Avenue

Owner:

Mary C. Croft

General Delivery; Bisbee, AZ 85603

Legal Description: Bisbee Townsite; Block 5; Lot 13

Notes: Built pre-1931; single story; rectangular plan

Bi- 123 Property Name: Residence

Rating: C

Address: 57C Anguis Avenue

Owner:

William V. Imrich

P.O. Box 1228; Bisbee, AZ 85603

Legal Description: Bisbee Townsite; Block 6; Lot 14

Notes: Built 1904, single story, concrete block structure, irregular plan

Bi- 124 Property Name: Anguis House

Rating: C

Address: 55A Anguis Avenue

Owner:

Danitza Anguis

P.O. Box 1175; Bisbee, AZ 85603

Legal Description: Bisbee Townsite; Block 5; Lots 14, 16, 17 and 18

Notes: Built 1908 by State Senator Anguis; gabled roof, front facade with articulated stickwork

Bi- 125 Property Name: Residence

Rating: C

Address: 53B Tack Avenue

Owner: Geneva M. Eppele

R.R. 1 Mulberry Lane; Bisbee, AZ 85603

Legal Description: Bisbee Townsite; Block 5; Lot 15

Notes: Single story concrete building; porch at front entry

Built 1906

Bi- 126 Property Name: Oliver Boarding House

Rating: C

Address: 76 Tack Avenue

Owner: Vison Quest, Inc.

P.O. Box 12906; Tucson, AZ 85732

Legal Description: Bisbee Townsite; Block 5; Lots 19, 20 and 21

Notes: Built 1910; two story brick, hipped roof, east side veranda,

central hallway

Bi- 127 Property Name: Residence

Rating:

С

Address: 23 S

23 Sowles Avenue

Owner:

Santos Leon

P.O. Box 2; Bisbee, AZ 85603

Legal Description: Bisbee Townsite; Block 7; Lot 29 and Pts. of Lots

30 and 31

Notes: Built pre-1901; single story adobe, front porch

Bi- 128 Property Name: Residence

Rating: C

Address: 48 Howell (Shearer) Avenue, South side

Owner:

Santos Leon

P.O. Box 2; Bisbee, AZ 85603

Legal Description: Bisbee Townsite; Block 7; Lot 33 and Pt. of Lot 32

Notes: Built 1900; two story frame, veranda

MR

JAN 29 1980

Bi-129 Property Name: St. John's Episcopal Church Rating: S

Address: 19 Sowle Avenue

Owner: St. John's Episcopal Church

P.O. Box 1291; Douglas, AZ 85607

Legal Description: Bisbee Townsite; Block 7; Lots 25, 26, 27 and 28

Notes: Built 1904; single story frame church, cruciform plan, roof forms include gabled, hipped and pyramidal; eleven stained glass windows dedicated 1941. Church built as a memorial to

Phelps Dodge Chief Surgeon, Dr. F.A. Sweet.

Bi-130 Property Name: Residence Rating: C

Address: 45 Howell Avenue (Shearer Avenue)

Owner: Susan W. Armstrong

P.O. Box 994; Bisbee, AZ 85603

Legal Description: Bisbee Townsite; Block 7; Lots 15, 14 and Pt 13.

Notes: Built c. 1892, porch extends across three sides

Bi-130A Property Name: Garage

Rating: C

Address: 43-45 Howell Avenue; entered off of Clawson

Owner: Winifred Hughes Estate & Mary Ridgeway Susan W. Armstrong P.O. Box 1687; Bisbee, AZ 85603 P.O. Box 994; Bisbee, AND

AZ 85603

Legal Description: Bisbee Townsite; Block 7, Part of Lots 12, 13, 14, 15. This is not a separate parcel from Bi-130 or Bi-131;

rather, it consists of portions from both.

Single story structure with corrugated metal garage doors and Notes:

roofing.

Bi-131 Property Name: Residence Rating: C

Address: 43 Howell Avenue (Shearer Avenue)

Owner: Winifred Hughes Estate and Mary Ridgeway

P.O. Box 1687; Bisbee, AZ 85603

Legal Description: Bisbee Townsite; Block 7; Lots 12 and Part of 13.

Notes: Built 1905; single story frame, gable roof with porch.

Bi-132 Property Name: Residence

Rating: C

Address: 19 Clawson Avenue

Owner: Harvey W. and Dena J. Turpin

4406 S. 3035 E.; Salt Lake City, Utah 84117

Legal Description: Bisbee Townsite; Block 7; Lot 11

Notes: Built 1900; single story; porch at rear

Bi-133 Property Name: Residence

Rating: C

Address: 39A Howell Avenue (Shearer Ave.)

Owner: David C. and Margo Walsh

P.O. Box 638; Bisbee, AZ 85603

Legal Description: Bisbee Townsite; Block 7; Pt. of Lot 16 Beg. at

Corner of Lot 16

Notes: Original one story adobe structure built 1911, major addition 1914

Bi-134 Property Name: Residence

Rating: C

Address: 39 Howell Avenue (Shearer Ave.)

Owner: Susan W. Armstrong

P.O. Box 994; Bisbee, AZ 85603

Legal Description: Bisbee Townsite; Block 7; Pt. of Lot 16 Beg. at

Corner of Lot 16

Notes: Built pre-1908; single story, frame, gable roof with porch

Parcel # 103-62-122

Bi-135 Property Name: Residence

Rating: C

Address: 16 Clawson Avenue

Owner: Pedro C. Yanez

P.O. Box 1822; Bisbee, AZ 85603

Legal Description: Bisbee Townsite; Block 7; Lot 10

Notes: Built 1906; single story with veranda

Bi- 136 Property Name: Church of Christ

Rating: C

Address: 38A Opera Drive

Owner: Therold S. Lindquist, Jr. and Marlene Herr

227 Chestnut Street; Fredonia, N.Y. 14063

Legal Description: Bisbee Townsite; Block 7; Lots 17 and 18

Notes: Built 1905, single story adobe, square plan

Bi- 137 Property Name: Residence

Rating: C

Address: 33-37 Howell Avenue (Shearer Ave.)

Owner: Joyce E. Mitchell

P.O. Box U; Bisbee, AZ 85603

Legal Description: Bisbee Townsite; Block 7; Lot 19

Notes: Built pre-1931, single story, gypsum block, rectangular plan

Bi- 138 Property Name: Residence

Rating: C

Address: 12 Clawson Avenue

Owner: Church Catholic Diocese of Tucson

Box 31; Tucson, AZ 85701

Legal Description: Bisbee Townsite; Block 7; Lot 9

Notes: Built 1900; one story building, front porch

Bi- 139 Property Name: Residence

Rating: C

Address: 48 Opera Drive

Owner: Herbert J. and Dolores Decker

P.O. Box 501; Bisbee, AZ 85603

Legal Description: Bisbee Townsite; Block 7, Lots 7 and 8

Notes: Built 1900; single story, porch on three sides

Bi-140 Property Name: Residence

Rating: C

Address: 31 Howell Avenue

Owner:

Joyce E. Mitchell

P.O. Box U; Bisbee, AZ 85603

<u>Legal Description</u>: Bisbee Townsite; Block 7; Lot 19

Notes: Built 1890; two story, adobe, veranda across three sides, frame

additions, turned columns, hipped roof, originally a rooming

house

Bi-141 Property Name: Residence

Rating: C

Address: 44 Opera Drive

Owner:

Willard and Louise Spence

P.O. Box 3441; West Sedona, AZ 85340

Legal Description: Bisbee Townsite; Block 7; Lot 4

Notes: Built 1900, by Henry M. Woods, carpenter for the Copper Queen,

single story frame building, veranda encircling structure,

hipped and gabled roof

Bi-142 Property Name: Residence

Rating: C

Address: 52 Opera Drive

Owner: Roger N. Weller

P.O. Box 1871; Bisbee, AZ 85603

Legal Description: Bisbee Townsite, Block 3, Lots 52-53

Notes: Built 1889-1892; single story, frame, gabled roof, veranda

Bi-143 Property Name: Residence

Rating: C

Address: 54 Opera Drive

Owner: Mercedes E. Valenzuela

P.O. Box 165; Bisbee, AZ 85603

Legal Description: Bisbee Townsite; Block 3; pt. of Lot 51

Notes: Built 1914, single story frame, gable roof

Bi-144 Property Name: Residence Rating: C

Address: 56 Opera Drive

Owner: William F. and Helen V. Ott

Rte. 1, Border Road; Bisbee, AZ 85603

Legal Description: Bisbee Townsite; Block 3; Pt. of Lots 50 and 51

Notes: Built c. 1901; single story frame structure, gable roof

Bi-145 Property Name: Social Center Rating: C

Address: 58 Opera Drive

Owner: Edwin J. Smart

P.O. Box 799; Aspen, CO 81611

Legal Description: Bisbee Townsite; Block 3; Pt. of Lots 50 and 51

Built prior to 1906; two story building of reinforced concrete, Notes:

rectangular plan

Bi-146 Property Name: Residence Rating: С

60 Opera Drive Address:

Blas O. and Ameida Rojo Owner:

P.O. Box 1591; Bisbee, AZ 85603

Legal Description: Bisbee Townsite; Block 3; Lots 48 and 49

Notes: Built 1900; two story, concrete, square plan

Bi-147 Property Name: Taylor Residence Rating: C

Address: 64 Opera Drive

Owner: Margo Walsh

P.O. Box 638; Bisbee, AZ 85603

Legal Description: Bisbee Townsite; Block 3; Lot 46 and Pt. of Lots 46 and

47

Built 1900 by John S. Taylor, an early mayor; square plan; one of Notes:

the earliest buildings constructed of cement block, second story

veranda, hipped roof of corrugated metal

Bi-148 Property Name: Residence

Rating: C

Address: 67 Opera Drive

Owner: Charles E. Reddan and Catherine M. Schaefer

Box 1891; Bisbee, AZ 85603

Legal Description: Bisbee Townsite; Block 3; Lot 25

Notes: Built pre-1908; two story, with veranda on two sides

Bi-149 Property Name: Residence

Rating: C

Address: 65 Opera Drive

Owner: John A. Phelan III and Patricia L. Ekberg

P.O. Box 820; Fairway; El Paso, Texas 79925

Legal Description: Bisbee Townsite; Block 3; Lot 26

Notes: Built 1900; two story, with porch

Bi-150 Property Name: Residence

Rating: C

Address: 63 Opera Drive

Owner: Margo Walsh

P.O. Box 638; Bisbee, AZ 85603

Legal Description: Bisbee Townsite; Block 3; Lot 27

Notes: Built pre-1908; two stories, side porch

Bi-151 Property Name: Residence

Rating: C

Address: 61 Taylor Drive

Owner: Mary Goodrich Taylor

P.O. Box 373; Aspen, CO 81611

Legal Description: Bisbee Townsite; Block 3; Lot 28

Notes: Built 1925; one story, side porch, rectangular plan

Bi- 152 Property Name: Residence

Rating: C

Address: 57 Taylor Avenue

Owner: Mary Goodrich Taylor

P.O. Box 373; Aspen CO 81611

Legal Description: Bisbee Townsite; Block 3; Lot 29

Notes: Built 1905; single story adobe front and side porch

Bi- 153 Property Name: Residence

Rating: C

Address: 28c Broadway

Owner: Ernest and Jessie Macias

P.O. Box 361; Bisbee, AZ 85603

Legal Description: Bisbee Townsite; Block 3; Lot 30

Notes: Built pre-1901, single story adobe

Bi- 154 Property Name: Residence

Rating: C

Address: 26c Broadway

Owner: Ernest and Jessie Macias

P.O. Box 361; Bisbee, AZ 85603

Legal Description: Bisbee Townsite; Block 3; Lot 31

Notes: Built 1901, two story house, T plan, side porch

Bi- 155 Property Name: Residence

Rating: C

Address: 22 B. Broadway

Owner: Pete et ux Kosminsky

P.O. Box 774; Bisbee, AZ 85603

Legal Description: Bisbee Townsite, Block 3 pts. of Lots 6 and 7

Notes: Built c. 1901; single story, side porches

Bi- 156 Property Name: Central School

Rating: S

Address: 47 Opera Drive

Owner: Bisbee School District #2

Bisbee, AZ 85603

Legal Description: Bisbee Townsite; Block 3; Lot 54; Block 7; Lot 6

Notes: Built 1905, first school constructed with bond issue money, two

stories, gypsum block, hipped roof, belfry, symmetrical plan with

Italianate influence, built by local architect F.C. Hurst

Bi- 157 Property Name: YMCA Building

Rating: S

Address: 39 Opera Drive

Owner: Phelps Do

Phelps Dodge Corporation

Copper Queen Branch; Bisbee, AZ 85603

Legal Description: Bisbee Townsite; Block 3 Lots 39, 40, 43, 44, 45 and

pts. of Lots 37, 38, 41 and 42

Notes: Built 1905; three stories, brick, hipped roof, bracketed cornice,

arched window openings arranged in pairs, originally constructed

by Phelps Dodge as an employee gymnasium

Bi- 158 Property Name: Residence

Rating: C

Address: 19A Howell Ave.

Owner: Ri

Rudolph M. and Alice Silva

Bisbee, AZ 85603

Legal Description: Bisbee Townsite; Block 3, Lot 7 and pt. of Lot 8

Notes: Built c. 1905, single story, rectangular plan

Bi- 159 Property Name: Residence

Rating: C

Address: Howell Ave.

Owner:

Rudolph M. and Alice Silva

Bisbee, AZ 85603

Legal Description: Bisbee Townsite, Block 3 Lot 7 and Pts. of Lot 8

Notes: Built c. 1931, single story, concrete block

6/200

philo#12

P. 1. 17

Bi-160 Property Name: Covenant Presbyterian Church

19 Howell Avenue

Rating:

Address:

Owner:

Covenant Presbyterian Church

Drawer CH; Bisbee, AZ 85603

Legal Description: Bisbee Townsite; Block 3; Lots 39-40 and Pts. of 37 and 38

Built 1903-04; single story brick, stained glass windows, steeple, Notes:

steeply pitched slate roof, dormer windows; architects Parrish and Schroeder designed building following study of Dutch Reformed Churches in Holland; North European Gothic Revival influence

Bi-161 Property Name: Copper Queen Hotel Rating: S

7-13 Howell Avenue Address:

Richard A. and Virginia Hort Owner:

Drawer CQ; Bisbee, AZ 85603

Legal Description: Bisbee Townsite; Block 3; Pts. of Lots 33, 34, 35, 36, 37, 38

Built 1898, Italianate influence, originally arranged around a Notes: central courtyard; extensively remodeled in 1905; four story, brick and stucco, symmetrical plan with 44 rooms, pyramidal roofs with red tiles cover two towers, third tower was a later addition,

> original glass and woodwork remain; Built by the Copper Queen Co. (Phelps Dodge)

Bi-162 Postal Telegraph Building Property Name: Rating:

> Address: 5 Howell Avenue

> > mr.

Richard A. and Virginia Hort Owner:

Drawer CQ; Bisbee, AZ 85603

Legal Description: Bisbee Townsite; Block 3; Lot 33 and portion of Copper

Jack

Built 1906; two story, brick and stucco structure, hipped roof

with red tiles, style is similar to adjacent Copper Queen Hotel

Bi-163 Property Name: Medigovich Building II Rating: S

> 2-6 Brewery Gulch Address:

Owner: Highgrade Enterprises, Ltd., Albert A. Hadley, Pres.

Box 1111; Bisbee, AZ 85603

Legal Description: Bisbee Townsite; Block 3; S. portion of Lot 1

Notes: Built 1902; two story brick corner building, extended cornice,

second story windows have elliptical concrete lintels

PROPERTY INVENTORY

JAN 2 9 1980

Bi-164 Property Name: Medigovich Building I

Rating: S

Address: 8-10 Brewery Gulch

MR

Owner:

Cactus Canyon Equity Trust

6008 S. College Ave.; Tempe, AZ 85281

Legal Description: Bisbee Townsite; Block 3; Pt. Lot 1

Notes: Built 1902; two story brick commercial building; similar in

style to adjacent Medigovich Building II

Bi-165 Property Name: Heating Plant Annex

Rating: C

Address: 5A Howell Avenue

Owner: Richard A. and Virginia Hort

Drawer CQ; Bisbee, AZ 85603

Legal Description: Bisbee Townsite; Block 3; Lots 33 and Pt. 34

Notes: Built pre-1908; single story, concrete block structure; houses

mechanical system for Copper Queen Hotel (Bi-161)

Bi-166 Property Name: Brewery Gulch Hotel

Rating: C

Address: 14-16 Brewery Gulch

Owner: Maria L. Corella

1805 S. Craycroft Rd., Lot 6; Tucson, AZ 85711

Legal Description: Bisbee Townsite; Block 3; Lot 4

Notes: Built 1904; three story brick building, arched side windows

with shutters, front windows have stone heads and lugsills

MR

Bi-167 Property Name: Bisbee Cleaners

Rating: C

Address: 18

18 Brewery Gulch

Owner:

Betty Timson

Box 1802; Bisbee, AZ 85603

Legal Description: Bisbee Townsite; Block 3; Lot 5

Notes: Built 1939; single story, gypsum block; irregular shape wedged

into lot

Bi-168 Property Name: Commercial Building

Rating: C

Address: 24 Brewery Gulch

Owner: Maria Luisa Corella

1805 S. Craycroft Rd., Lot 6; Tucson, AZ 85711

Legal Description: Bisbee Townsite; Block 3; Lot 9

Notes: Built 1900; two story commercial building

Bi-169 Property Name: Commercial Building

Rating: C

Address: 26-28 Brewery Gulch

Owner: Manuel Quevedo Jr.

2502 E. Warwick Vista; Tucson, AZ 85713

Legal Description: Bisbee Townsite; Block 3; Lots 10, 11, and 12

Notes: Built 1904; two story commercial building

Bi-170 Property Name: Commercial Building

Rating: C

Address: 30-34 Brewery Gulch

Owner: Stephen V. and Marcia L. Hutchinson

Drawer CQ; Bisbee, AZ 85603

Legal Description: Bisbee Townsite; Block 3; Lots 13 and 14

Notes: Built 1906; two story commercial building

Bi-171 Property Name: Commercial Building

Rating: C

Address: 36-38 Brewery Gulch

Owner: Douglas Rowley et al

Bisbee, AZ 85603

Legal Description: Bisbee Townsite; Block 3; Lots 15 and 16

Notes: Built 1905; two story commercial building

PROPERTY INVENTORY

JAN 2 9 1980

Bi-172 Property Name: Commercial Building

Rating: C

Address: 42-46 Brewery Gulch

Owner: St. Elmo, Inc.

Box BN; Bisbee, AZ 85603

Legal Description: Bisbee Townsite; Block 3; Lots 17, 18, 19, and 20

Notes: Built pre-1931; single story commercial building; rectangular

plan

Bi-173 Property Name: Miners Hotel

Rating: C

Address: 48-50 Brewery Gulch

Owner: Toni D. Sodersten and Sigmund Krauthamer

Box 561; Bisbee, AZ 85603

Legal Description: Bisbee Townsite; Block 3; Lot 21

Notes: Built c. 1905; three story commercial brick building

Bi-174 Property Name: City Park

Rating: C

Address: 66-72 Brewery Gulch

Owner: City of Bisbee

Bisbee, AZ 85603

Legal Description: Bisbee Townsite; Block 11; Lots 1 and 2

Notes: Built 1916; originally the Bisbee Cemetery; irregularly shaped

paved and raised area, enclosed by ornamental iron fence with

MR

decorative street lamps

Bi-175 Property Name: Residence

Rating: C

Address: 101 A Brewery Gulch

Owner: James B. and Irene M. Widner

566 Kansas Street; San Francisco, CA 94107

Legal Description: Bisbee Townsite; Block 12, Lot 40

Notes: Built 1900; single story adobe, with front porch

Bi-176 Property Name: Residence

Rating: C

Address: 103 B Brewery Gulch

Owner: Carmen L. Chavez

P.O. Box 1340; Bisbee, AZ 85603

Legal Description: Bisbee Townsite; Block 12; Lot 41

Notes: Built 1900; single story with porch area

Bi-177 Property Name: Residence

Rating: (

Address: 101 B Brewery Gulch

Owner: Carmen L. Chavez

P.O. Box 1340; Bisbee, AZ 85603

Legal Description: Bisbee Townsite; Block 12; Lot 42

Notes: Built pre-1901; single story with porch

Bi-178 Property Name: Residence

Rating: C

Address: 71 A Brewery Gulch

Owner: Reginaldo M. Gonzalez et ux

P.O. Box 1160; Bisbee, AZ 85603

Legal Description: Bisbee Townsite; Block 12; Lots 36, 37, and 38

Notes: Built 1900; single story with additions

Bi-179 Property Name: Commercial Building

Rating: C

Address: 65 Brewery Gulch

Owner: Laura B. Goodson

5131 N. 83rd St.; Scottsdale, AZ 85653

Legal Description: Bisbee Townsite; Block 2; Lot 25

Notes: Built pre-1908; two story concrete, first story porches

IAN 9 9 1980

Bi-180 Property Name: Lodging House Rating:

Address: 61-63 Brewery Gulch

Pete and Mary Sherman Owner:

P.O. Box 301; Bisbee, AZ 85603

Legal Description: Bisbee Townsite; Block 2; Lot 24

Notes: Built 1898; two story frame structure with gabled roof, veranda

Bi-181 Property Name: Residence Rating: C

Address: 57 Brewery Gulch

Owner:

Warren K. Pincock

5457 E. 3rd Street; Tucson, AZ 85711

Legal Description: Bisbee Townsite; Block 2; Lot 23

Notes: Built pre-1908; two story, front and rear porches

Bi-182 Property Name: Silver King Hotel Rating: С

Address: 45-47 Brewery Gulch

Owner:

Edward J. Abodeely and John A. and Danielle Chalikan P.O. Box 1356; Bisbee, AZ 85603

Legal Description: Bisbee Townsite; Block 2; Lots 21, 22 and Pt. of Lot 23

Built c. 1907; three story brick arched entryway

Parcel # 103-62-289

Bi-182A Property Name: Bottling Works

Rating: C

41 Brewery Gulch Address:

Owner:

Herbert C. and Elizabeth R. Faris

P.O. Drawer CF; Bisbee, AZ 85603

Legal Description: Bisbee Townsite; Block 2; Lot 20

Notes: Built 1908; two story concrete block building; ground floor windows

with 20-lights

PROPERTY INVENTORY

JAN 2 9 1980

Bi-183 Property Name: Commercial Building

Rating: C

Address: 37 Brewery Gulch

Owner: City of Bisbee

Bisbee, AZ 85603

Legal Description: Bisbee Townsite; Block 2; Lot 17

Notes: Built pre-1908; two story brick building

Bi-184 Property Name: Commercial Building

Rating: C

Address: 47 A Brewery Gulch

Owner: Edward J. Abodeely and John A. and Danielle Chalikan

P.O. Box 1356; Bisbee, AZ 85603

Legal Description: Bisbee Townsite; Block 2; Lots 21, 22 and Pt. of Lot

23

Notes: Built pre 1931; one story concrete building

Parcel # 103-62-289

Bi-185 Property Name: Commercial Building

Rating: C

Address: 67 B Brewery Gulch

Owner: Charles H. Nelson

P.O. Box 527; Bisbee, AZ 85603

Legal Description: Bisbee Townsite; Block 12; Lots 34, 35 and Pts. of

Lots 36, 37, and 38

Notes: Built 1899; single story frame building with porch

Bi-186 Property Name: Residence

Rating: (

Address: 83 B OK Street

Owner: Mark Berkich

P.O. Box 308; Comptiche, CA 95427

Legal Description: Bisbee Townsite; Block 12; Lot 43

Notes: Built 1890; two story T-shaped building, first story of stone,

adobe second story

Bi- 187 Property Name: Residence

Rating: C

Address: 81-83 OK Street

Owner: James M. and Marlep A. Howard

3614 W. Sahuaro; Pheonix, AZ 85029

Legal Description: Bisbee Townsite; Block 12; pt. of Lot 44

Notes: Built 1910; two story concrete building

Bi- 188 Property Name: Residence

Rating: C

Address: 79 OK Street

Owner: Angela Godinez

P.O. Box 1230; Bisbee, AZ 85603

Legal Description: Bisbee Townsite; Block 12; Lot 45 and pt. of Lot 44

Notes: Built 1910; single story adobe

Bi- 189 Property Name: Residence

Rating: C

Address: 77 OK Street

Owner: Manuel Querado Jr.

2502 E. Warwick Vista; Tucson, AZ 85713

<u>Legal Description</u>: Bisbee Townsite; Block 12; Lot 33

Notes: Built pre-1901; single story adobe, front porch

Bi- 190 Property Name: Residence

Rating: C

Address: 75 A OK Street

Owner: George E. King

P.O. Box 1444; Carmel, CA 93921

<u>Legal Description</u>: Bisbee Townsite; Block 12; Lot 31

Notes: Built c. 1901; single story adobe with later concrete additions

Bi-191 Property Name: Residence

JAN 2 9 1980 Rating: C

Address: 75 C OK Street

Owner:

Ruben M. Vasquez et ux

P.O. Box 564; Naco, AZ 85620

Legal Description: Bisbee Townsite; Block 12; Lot 8

Notes: Built 1906; single story; rectangular plan, porches

Parcel # 103-62-295

Bi-192 Property Name: Residence

Rating: C

Address: 69 F OK Street

Owner:

Conrad Garcia Chavez

P.O. Box 966; Bisbee, AZ 85603

Legal Description: Bisbee Townsite; Block 12; Lot 11

Notes: Built 1916; single story with veranda

Parcel # 103-62-296

Bi-193 Property Name: Residence

Rating: C

Address: 69 E OK Street

Owner:

Conrad Garcia Chavez

P.O. Box 966; Bisbee, AZ 85603

Legal Description: Bisbee Townsite; Block 12; Lot 10

Notes: Built 1912; single story; rectangular plan

Parcel # 103-62-296

Bi-194 Property Name: Residence

Rating: C

Address: 69 B OK Street

Owner:

Sandra M. Kahn

OMSR 4570; Oracle, AZ 85632

Legal Description: Bisbee Townsite; Block 12; Lot 4

Notes: Built pre-1908; single story, L-shaped plan, porch

Bi-195 Property Name: Residence

Rating: С

Address: 63 C OK Street

Jess Y. Vasquez et ux Owner:

P.O. Box 843; Bisbee, AZ 85603

Legal Description: Bisbee Townsite; Block 12; Lot 3

Notes: Built 1919; single story, porches

Bi-196 Property Name: Residence Rating: С

63 B OK Street Address:

Owner: Mary Pitsche

P.O. Box 1794; Bisbee, AZ 85603

Legal Description: Bisbee Townsite; Block 12; Lots 1-2

Notes: Built 1915; concrete block with porches

Bi-197 Property Name: Residence Rating: C

65 B OK Street Address:

Owner: Guillermo A. Lugo

Bisbee, AZ 85603

Legal Description: Bisbee Townsite; Block 12; Lot 5

Notes: Built 1918; single story; building with porch

Bi-198 Property Name: Residence

Rating:

Address: 69 OK Street

Tom M. Kentera et ux Owner:

Box 1207; Bisbee, AZ 85603

Legal Description: Bisbee Townsite; Block 12; Lot 6

Notes: Built 1910; two story; square plan

Bi-199 Property Name: Residence Rating: C

65 OK Street

Address:

Owner: Pete C. Hurtado et ux

63 OK Street; Bisbee, AZ 85603

Legal Description: Bisbee Townsite; Block 1; Lot 17

Notes: Built 1906; single story, front porch

Bi-200 Property Name: Residence Rating: C

Address: 68 OK Street

Pete C. Hurtado et ux Owner:

63 OK Street; Bisbee, AZ 85603

Legal Description: Bisbee Townsite; Block 1; Lot 17

Notes: Built 1906, single story with porch

Bi-201 Property Name: Brooks Apartments Rating: S

Address: 55 OK Street

John C. Timbers Owner:

608 Powell; Bisbee, AZ 85603

Legal Description: Bisbee Townsite; Block 1; Lots 15-16

Built 1914; three-story reinforced concrete buildings, triple Notes:

veranda, arcades at first story example of early apartments

MR

built to house miners and their families

Bi - 202Property Name: Commercial Rating: C

Address: 55 A OK Street

Edwin J. Smart Owner:

Box 2891; Bisbee, AZ 85603

Legal Description: Bisbee Townsite; Block 1; Lots 18, 19, and 20

Built pre-1908; single story; irregular plan, front porch Notes:

Bi-203 Property Name: Residence

Rating: C

Address: 53 C OK Street

Owner: Gary and Laurie S.R. Giangreggorio

P.O. Box 1245; Bisbee, AZ 85603

Legal Description: Bisbee Townsite; Block 1; Pt. of Lot 22

Notes: Built pre-1908; two story concrete block building, veranda

Bi-204 Property Name: Residence

Rating: 0

Address: 51 B OK Street

Owner: Lupe L. Chavez et ux

P.O. Box 202; Bisbee, AZ 85603

Legal Description: Bisbee Townsite; Block 1; Pt. Lot 24

Notes: Built 1912; single story concrete building, front and rear

porch

Bi-205 Property Name: Residence

Rating: C

Address: 51 C OK Street

Owner: Josephine Lugue

P.O. Box 1816; Bisbee, AZ 85603

Legal Description: Bisbee Townsite; Block 1; Lot 24

Notes: Built 1912; single story concrete building, porch

Bi-206 Property Name: Residence

Rating: C

Address: 47 B OK Street

Owner: Lupe L. Chavez

P.O. Box 1446; Bisbee, AZ 85603

Legal Description: Bisbee Townsite; Block 1; Lot 26

Notes: Built 1916; two story concrete building; square plan, front porch

Bi-207 Property Name: Residence Rating: C

Address: 43B OK Street

Owner: Robert R. Rivera

P.O. Box 632; Thatcher, AZ 85552

<u>Legal Description</u>: Bisbee Townsite; Block 1; pt. of Lot 26

Notes: Built 1910; two story concrete building with porch

Bi-208 Property Name: Residence

Rating: C

Address: 39B OK Street

Owner: Dorothy Pumpelly

1280 Riverside Drive; Aspen, CO 81611

<u>Legal Description</u>: Bisbee Township; Block 1; Lots 32, 33 and 34

Notes: Built 1905; two story concrete building with veranda

Bi-209 Property Name: Residence Rating: C

Address: 41A OK Street

Owner: James Casillas

P.O. Box 1765; Bisbee, AZ 85603

<u>Legal Description</u>: Bisbee Townsite; Block 1; pts. of Lots 29 and 30

Notes: Built 1908; two story concrete structure with porch

Bi-210 Property Name: Residence Rating: C

Address: 41B OK Street

Owner: James and Bert Casillas

P.O. Box 1765; Bisbee, AZ 85603

<u>Legal Description</u>: Bisbee Townsite; Block 1; Lot 28

Notes: Built 1908; two story concrete structure with porch

Bi-211 Property Name: Residence

Rating: C

Address: 47 A OK Street

Owner: James and Bert Casillas

P.O. Box 1765; Bisbee, AZ 85603

Legal Description: Bisbee Townsite; Block 1; Lot 28

Notes: Built 1908; two story concrete structure with porch

Bi-212 Property Name: Hotel Building

Rating: C

Address: 45 OK Street

Owner: Frank O. Bone

25 W. Simpson; Tucson, AZ 85701

Legal Description: Bisbee Townsite; Block 1; Lots 11-12

Notes: Built 1905; two story brick building; paired windows; recessed

entryway

Bi-213 Property Name: Commercial Building

Rating: C

Address: 39-41 OK Street

Owner: Lytha (King) Owens

Rt. 1, Box 440; Bismark, Arkansas 71929

Legal Description: Bisbee Townsite; Block 1; Pt. of Lot 10

Notes: Built 1919; single story

Parcel # 103-62-313

Bi-214 Property Name: Commercial Building

Rating: C

Address: 37 OK Street

Owner: Albert C. Romero et ux

P.O. Box 4364; Bisbee, AZ 85603

Legal Description: Bisbee Townsite; Block 1; Lot 31

Notes: Built 1905; two story building with front and side porches

Bi-215 Property Name: Pythian Castle

Rating: S

Address: 29-33 OK Street

Owner: Walt and Lisa A. Cherry

Box 361; Woodacre, CA 94973

Legal Description: Bisbee Townsite; Block 1; Lot 7-8

Notes: Built 1904; two story brick building; designed by local architect

Fred Hurst; arched windows, extended cornice, octagonal clock tower with spire and finial; used as Knights of Pythias Lodge

until 1914

Bi-216 Property Name: Philadelphia Hotel

Rating: C

Address: 21 OK Street

Owner: Carmen M. Megeath and Peter F. Young

Box 715; Bisbee, AZ 85603

Legal Description: Bisbee Townsite; Block 1; Lots 1-5

Notes: Built 1906; two story concrete block faced with brick, extended

cornice

Parcel # 103-62-316

Bi-217 Property Name: Residence

Rating: C

Address: 21 A OK Street

Owner: Barent and Betsy Gjelshess

2820 E. 6th St., Apt. 108; Tucson, AZ 85716

Legal Description: Bisbee Townsite; Block 1; Lot 35

Notes: Built pre-1901; I story adobe and frame structure; low pitched

gabled roof

Parcel # 103-62-320

Bi-218 Property Name: Caretto Residence

Rating: S

Address: 11 B OK Street

Owner: John Clayton Timbers

608 Powell Avenue; Bisbee, AZ 85603

Legal Description: Bisbee Townsite; Block 1; Lot 36

Notes: Built 1905; 1½ story block and frame house; three dormers in front

pitch of broad gable roof; arched colonade on two sides; built by

Baptisto Caretto, successful saloon keeper and contractor

Bi-219 Property Name: Residential Ruins

Rating: C

Address: 7E, 7F and 7G OK Street

Owner: Frank B. Sanchez

P.O. Box 5251; Bisbee, AZ 85603

Legal Description: Bisbee Townsite; Block 1; Lots B, C, and D;

(Nancy Hanks Mine)

Notes: Ruins of three concrete residences, built 1920's

Parcel # 103-62-276

Rating:

S

Bi-220 Property Name: Jail

mR.

Address: 9 OK Street

Owner: John C. Green and Sabrina D. Williamson

1412 E. Columbia; Seattle, WA 98122

Legal Description: Bisbee Townsite; IMP LOC between SLY Line of

Block 1; Lot 1 and NLY Line of Block A, Lot 2

Notes: Built 1904; 2 story brick structure faced with stone on first

floor; stepped parapet with corbelled brickwork; barred windows;

stone lugsills; building little changed

Parcel # 103-62-272

Bi-221 Property Name: Commercial Building

Rating: C

Address: 9A OK Street

Owner: Kevin W. Behm and Gabrielle Morris

P.O. Box 105; Bisbee, AZ 85603

Legal Description: Bisbee Townsite; IMP LOC between SLY Line of Block 1,

Lot 1 and NLY Line of Block A, Lot 2

Notes: Built pre-1901; 2 story brick structure; rectangular massing

Bi-222 Property Name: Brophy Building/OK Street

Rating: (

Address: 3-7 OK Street

Owner: Paul Shiver

P.O. Box 1355; Bisbee, AZ 85603

Legal Description: Bisbee Townsite; Block A; Lot 2 (Copper Jack Mine)

Notes: Built 1905; 2 story brick structure, divided into two store

bays; three pairs of windows in upper portion of facade, central pediment in parapet; designed by Fred Hurst

Phin # 14

PNT0 #14

PMID 7

IAN 2 9 1980

Bi- 223 Property Name: Bisbee Improvement Company Rating:

Address: 100-180 Naco Road

Owner: Phelps Dodge Corporation

Copper Queen Branch; Bisbee, AZ

Legal Description: Bisbee Townsite; Block A; Lots 4 and 5

Notes: Built pre-1906; 2 story structure of concrete block and cut

stone; rectangular facade penetrations; irregular plan; short

projecting cornice; designed by Fred Hurst

Bi- 224 Property Name: Rating:

Rating:

S

Address:

Owner:

VOID NUMBER

Legal Description:

Notes:

B1-225 Property Name: City Hall

110-112 Naco Road Address:

City of Bisbee Owner:

Bisbee, AZ 85603

Legal Description: Bisbee Townsite (Copper Jack Mine)

Notes: Built 1905; two story stone and concrete building; Italianate

influence; designed by F.C. Hurst; originally housed city

offices and fire department

Bi-226 Sheriff's Office and Justice Court Property Name:

Rating:

116 Naco Road Address:

Owner: City of Bisbee

Bisbee, AZ 85603

Legal Description: Bisbee Townsite; Copper Jack Mine

Built 1918; two story building; Classical Revival facade

featuring 4 Ionic columns, dentiled cornice and elliptical

arches over 2nd story windows.

Bi-227 Property Name: Residence

Rating: C

Address: 7B OK Street

Owner: Reuben B. Whitlock, et ux

20135 Purling Brook Road; Livonia, MI 48152

Legal Description: Bisbee Townsite (Nancy Hanks Mine)

Notes: Built pre-1905; one story house

Bi-228 Property Name: Residence

Rating: C

Address: 9B OK Street

Owner: Doris Silverstein

P.O. Box 775; Bisbee, AZ 85603

Legal Description: Bisbee Townsite; Block 1; Lot 38

Notes: Built pre-1901; small adobe structure, gable roof

Bi-229 Property Name: Residence

Rating: C

Address: 7H OK Street

Owner: John S. Green and J. Sabrina Williamson

1412 E. Columbia; Seattle, WA 98122

Legal Description: Bisbee Townsite; Block A; Pt. Lot 2 (Copper Jack Mine)

Notes: Built pre-1901; small rock structure, rubble course, gable roof

Parcel # 103-62-272

Bi-230 Property Name: Residence

Rating: C

Address: 7A OK Street

Owner: Phelps Dodge Corporation

Copper Queen Branch; Bisbee, AZ 85603

Legal Description: Copper Jack Mine

Notes: Built about 1910, portions may be 19th century; 1 story frame

structure

C

C

Bi-231 Property Name: Residence

Rating:

Address: 108H Naco Road

Owner:

Phelps Dodge Corporation

Copper Queen Branch; Bisbee, AZ 85603

Legal Description: Copper Jack Mine

Notes: Built about 1910; small frame structure

Bi-232 Property Name: Residence

Rating:

Address: 112 A Naco Road

Owner:

Phelps Dodge Corporation

Copper Queen Branch, Bisbee, AZ 85603

Legal Description: Copper Jack Mine

Notes: Built before 1901, additions about 1905; small frame structure

Bi-233 Property Name: Commercial Building

Rating: C

Address: 118 h

118 Naco Road

Owner:

Phelps Dodge Corporation

Copper Queen Branch; Bisbee, AZ 85603

Legal Description: Copper Jack Mine

Notes: Built pre-1901, second story added after 1908; frame construc-

tion; commercial space below, lodging above; narrow rectangu-

lar plan.

Bi-234 Property Name: Jovanovich Building

Rating: S

and the second of the second

Address: 120-122 Naco Road

Owner:

Phelps Dodge Corporation

Copper Queen Branch; Bisbee, AZ 85603

Legal Description: Copper Jack Mine

Notes: Built c. 1903; two story brick structure; hipped roof with attic

gables; two story porch structure in front facade; substan-

tially unchanged; rare local example of type.

Bi-235 Property Name: Commercial Building

Rating: C

Address: 124 Naco Road

Owner: Phelps Dodge Corporation

Copper Queen Branch; Bisbee, AZ 85603

Legal Description: Copper Jack Mine

Notes: Built before 1930; 1½ stories; stepped end gable

Bi-236 Property Name: Commercial Building

Rating: C

Address: 14-18 Naco Road

Owner: Hugh Dugan, Jr.

Drawer DC; Bisbee, AZ 85603

Legal Description: Copper Jack Mine; Block 2; Part Lot 20B

Notes: Built about 1910; 2 story brick structure; glass and steel

commercial front on ground floor; 4 pairs of double hung

windows above; cast cornice

Bi-237 Property Name: Commercial Building

Rating: C

Address: 18-20 OK Street

Owner: Hugh Dugan, Jr.

Drawer DC; Bisbee, AZ 85603

Legal Description: Bisbee Townsite; Block 2; Lot 1

Notes: Built about 1910; 2 story brick structure

Bi-238 Property Name: Lyric Theater

Rating: C

Address: 6-10 Naco Road

Owner: John and Katina Diamos P.O. Box AF

Bisbee, AZ 85603

Legal Description: Bisbee Townsite; Block 2; Lots 3, 6 and Pt. of 2;

plus Copper Jack Mine and Block 2, Part Lot 20B

Notes: Built 1912-1914 by Nick and John Diamos, a Greek emigrant who

with his relative developed a chain of Arizona Theaters; 2 story

brick, balcony and stage intact

€ 1:

om in a many progra

JAN 2 9 1980

Bi-l Property Name: St. Patrick's School Classroom Building Rating: C

Address: 225 Oak Avenue

Owner: Catholic Diocese of Tucson

Box 31; Tucson, AZ 85701

<u>Legal Description</u>: Bisbee Townsite; Block Q; Lots 25-26

Notes: Two story masonry structure; rectangular plan; built about 1930

Bi-2 Property Name: Loretto Academy (St. Patricks School) Rating: S

Address: 225 Oak Avenue

Owner: Catholic Diocese of Tucson

Box 31; Tucson, AZ 85701

Legal Description: Bisbee Townsite; Block Q; Lot 22

Notes: Built 1907; 2 story structure, rectangular plan, hip roof; Mission

Style; designed by Henry Trost; originally a boarding and day

school operated by the Sisters of Loretto

Bi-3 Property Name: St. Patrick's Catholic Church Rating: S

Address: 217 Oak Avenue

Owner: Catholic Diocese of Tucson

Box 31; Tucson, AZ 85701

Legal Description: Bisbee Townsite; Block Q; Lot 23

Notes: Late Gothic Revival; brick structure built 1916; cruciform plan;

has original stained glass; designed by architect Albert Martin

of Los Angeles

Bi-4 Property Name: Courthouse Annex Rating: C

Address: Quality Hill Road at Oak Avenue

Owner: Cochise County Board of Supervisions

Box 225; Bisbee, AZ 85603

Legal Description: Bisbee Townsite; Block Q; Lot 48

Notes: Built during the 1930's; 2 story masonry structure; rectangular

plan; Art Deco detailing

ghi

Bi-5 Property Name: Cochise County Courthouse (2nd)

Rating: S

Address: Quality Hill Road at Oak Avenue

Owner: Cochise County Board of Supervisors

Box 225

Bisbee, AZ 85603

Legal Description: Bisbee Townsite; Block Q; Lot 47.

Notes: Built 1931; designed by Tucson architect Roy Place; 4 story with

basement; Art Deco; decorative motif based on stylized native cacti; symmetrical rectangular plan, concrete structure; elaborate

entry with copper doors.

Bi-6 Property Name: Restaurant

Rating: C

Address: 202 Upper Main Street

Owner: Continental Service Corporation, Marlene H. Reilly

P.O. Box 125

Bisbee AZ 85603

Legal Description: Bisbee Townsite; Block Q

Notes: Built about 1930 as a Lodging house; one story, rectangular

plan

Bi-7 Property Name: Gas Station Building

Rating: C

Address: 200 Upper Main Street

Owner: Bob and Janet Watkins

Box AX; Bisbee, AZ 85603

Legal Description: Bisbee Townsite; Part Block Q

Notes: Built in 1921; frame structure; "L"- shaped plan consists of

rectangular garage and office with projecting canopy over

pumps; has been modified.

Bi-8 Property Name: Residence

Rating:

С

Address: 146 Upper Main Street

Owner: Phelps Dodge Corporation

Copper Queen Branch; Bisbee, AZ 85603

<u>Legal Description</u>: Bisbee Townsite; Part of Block P., (Molvina Mine)

Notes: Built pre-1905; one story frame cottage with medium pitch gable

roof

Bi-9 Property Name: Residence Rating: C

Address: 142 Upper Main Street

Owner: Phelps Dodge Corporation

Copper Queen Branch; Bisbee, AZ 85603

Legal Description: Bisbee Townsite; Part of Block P, (Molvina Mine)

Notes: Built pre-1898; one story board and batten cottage, hip roof

with attic gable; interior core of adobe

Bi-10 Property Name: Residence Rating: C

Address: 140 Upper Main Street

Owner: Phelps Dodge Corporation

Copper Queen Branch; Bisbee, AZ 85603

Legal Description: Bisbee Townsite; Part of Block P,

(Molvina Mine)

Notes: Built c. 1905; one story frame cottage, rectangular plan, medium

pitch gable roof parallel to road; continuous front porch

Bi-11 Property Name: Residence Rating: C

Address: 136 Upper Main Street

Owner: Phelps Dodge Corporation

Copper Queen Branch; Bisbee, AZ 85603

Legal Description: Bisbee Townsite; Part of Block P

(Molvina Mine)

Notes: Built c. 1900; one story frame cottage, "L" shaped plan; intersect-

ing gable roofs; porch with small ornamental detailing, triangular

dormer

Bi-12 Property Name: Residence Rating: C

Address: 134 Upper Main Street

Owner: Phelps Dodge Corporation

Copper Queen Branch; Bisbee, AZ 85603

Legal Description: Bisbee Townsite; Part of Block P,

(Molvina Mine)

Notes: Built pre-1905; one story frame cottage; gable roofs

Bi-13 Property Name: Residence

Rating: C

Address: 130 Upper Main Street

Owner: Phelps Dodge Corporation

Copper Queen Branch; Bisbee, AZ 85603

Legal Description: Bisbee Townsite; Part of Block P. (Molvina Mine)

Notes: Built c. 1905; one story frame cottage; medium pitch gable roof

parallel to road; continuous front porch with balustrade

Bi-14 Property Name: Residence

Rating: C

Address: 126 Upper Main Street

Owner: Phelps Dodge Corporation

Copper Queen Branch; Bisbee, AZ 85603

Legal Description: Bisbee Townsite; Part of Block P

(Molvina Mine)

Notes: Built c. 1905; one story frame cottage with adobe core

Bi-15 Property Name: Residence

Rating: C

Address: 118 Upper Main Street

Owner: Phelps Dodge Corporation

Copper Queen Branch; Bisbee, AZ 85603

Legal Description: Bisbee Townsite; Part of Block P

(Molvina Mine)

Notes: Built pre-1905; one story frame cottage; medium pitch gable roof;

continuous front porch; basic plan is rectangular

Bi-16 Property Name: Residence

Rating: C

Address: 114 Upper Main Street

Owner: Phelps Dodge Corporation

Copper Queen Branch; Bisbee, AZ 85603

Legal Description: Bisbee Townsite; Part of Block P

(Molvina Mine)

Notes: Built c. 1906; one story frame cottage, gable roofs; irregular plan

Ohrejo + 12

JAN 2 9 1980

Bi-17 Property Name: Castle Rock Hotel

Rating: S

Address: 112 Upper Main Street

Owner:

Marjorie T. Babcock and Dwight R. Shellmas, Jr.

Box 63; Aspen, CO 81611

MR

Legal Description: Bisbee Townsite; Block P; Lot 49

Notes: Built c. 1895; 2 story frame structure; longitudinal center hall;

hipped roof; three-sided veranda; wood detailing derived from

Victorian Italianate

Bi-18 Property Name: Lodging House

Rating: C

Address: 108 Upper Main Street

Owner: Phelps Dodge Corporation

Copper Queen Branch, Bisbee, AZ 85603

Legal Description: Bisbee Townsite; Part of Block P

(Molvina Mine)

Notes: Built 1910's; two story frame lodging house

Bi-19 Property Name: Residence

Rating: C

Address: 102 Upper Main Street

Owner: Phelps Dodge Corporation

Copper Queen Branch; Bisbee, AZ 85603

Legal Description: Bisbee Townsite; Part of Block P

(Molvina Mine)

Notes: Built before 1930; one story frame cottage

Bi-20 Property Name: Baptist Church

Rating: C

Address: 94 Main Street

Owner: First Baptist Church of Bisbee

94 Main Street; Bisbee, AZ 85603

Legal Description: Bisbee Townsite; Part of Copper Prince Mine

Notes: Built c. 1918; Mission Style; rectangular plan with flanking

towers; major addition to west side in 1948

Bi-21 Property Name: Commercial Building

Rating: C

Address: 92-83 Main Street

Owner: Phelps Dodge Corporation

Copper Queen Branch, Bisbee, AZ 85603

Legal Description: Bisbee Townsite; Part of Copper Prince Mine

Notes: Built pre-1930; one story brick structure, modified facade

Bi-22 Property Name: Commercial Building

Rating: C

Address: 86-84 Main Street

Owner: Phelps Dodge Corporation

Copper Queen Branch, Bisbee, AZ 85603

Legal Description: Bisbee Townsite; Part of Copper Prince Mine

Notes: Built pre-1930; one story structure, modified facade

Bi-23 Property Name: Commercial Building

Rating: C

Address: 82-80 Main Street

Owner: Phelps Dodge Corporation

Copper Queen Branch, Bisbee, AZ 85603

Legal Description: Bisbee Townsite; Part of Copper Prince Mine

Notes: Built pre-1930; two story brick structure; modified facade

Bi-24 Property Name: Commercial Building

Rating: (

Address: 78-72 Main Street

Owner: Phelps Dodge Corporation

Copper Queen Branch, Bisbee, AZ 85603

Legal Description: Bisbee Townsite; Part of Copper Prince Mine

Notes: Built pre-1930; one story brick structure; modified facade

Bi-25 Property Name: KLM Building (Golden Hotel)

Rating: C

Address: 54-40 Main Street

Owner: Arizona Insurance Agency

Box 1817, Bisbee, AZ 85603

Legal Description: Bisbee Townsite; Block 4, Lots 28-29

Notes: Built c. 1910; concrete structure with brick facade; pedimented

parapet; first floor for commercial uses, second for lodging

Parcel # 103-62-160A

Bi-26 Property Name: Anguis Building (J.C. Penney, Co.)

Rating: C

Address: 38-36 Main Street

Owner: Danitza Anguis and Ernest Beyer, Trustees

c/o First National Bank of AZ Trust Department; Box 3009, Tucson AZ

85702

Legal Description: Bisbee Townsite; Block 4; Lots 25-27

Notes: Built c. 1909; two stories, brick structure; glass facade; applied

plaster consoles and cartouches show Neo-Classical Revival influ-

ence; stepped parapet

Parcel # 103-62-160A

Bi-27 Property Name: Commercial Building

Rating: C

Address: 32 Main Street

Owner: Joan

Joan Werner

Box 317; Bisbee, AZ 85603

Legal Description: Bisbee Townsite; Block 4, W 12 ft. of Lot 24

Notes: Built 1904; narrow one story brick structure; very similar in

design and ornamentation to the Anguis Building (Bi-26)

Parcel # 103-62-162

Bi-28 Property Name: Commercial Building

Rating: C

Address: 30 Main Street

Owner: Stephen and Marcia Hutchinson

Drawer CQ; Bisbee, AZ 85603

Legal Description: Bisbee Townsite; Block 4; E. 17.02 ft. of Lot 24

Notes: Built 1904; 2 story brick structure; rectangular plan, symmetrical

facade with pair of 2nd story windows, glass block panels, display

windows with recessed entry, bracketed cornice

JAN 9 9 1980

Bi-29 Property Name: Moose Hall Rating: C

Address: 28 Main Street

Owner: Nicholas Devore III

P.O. Box 812; Aspen CO 81611

Mit-

Legal Description: Bisbee Townsite; Block 4; Lot 23

Notes: Built 1904; 2 story brick structure; symmetrical facade with band of three windows in upper story, cornice with pairs of oversize consoles; inset panel of glass bricks, display windows with recessed entry, original copper moulding, windows, thick beveled

brass rail interior staircase

Parcel # 103-62-164

Bi - 30Property Name: Letson Block Rating:

20 Main Street Address:

Mary J. Hawkins Owner:

4388 Piedmont Dr.; San Diego, CA 92107

171

Legal Description: Bisbee Townsite; Block 4; Lot 22

Notes: Built 1902; best example of late Victorian commercial block in Bisbee; oriel windows, projecting cornice with brackets; articulated

brickwork in facade; cast iron columns; original street front intact

Parcel # 103-62-165

Bi-31 Property Name: Commercial Block

Rating: C

Address: 22-20 Main Street

Owner: Wm. F. Mann and Stephen A. Slatkow

Box BZ; Bisbee, AZ 85603

Legal Description: Bisbee Townsite; Block 4; Lot 21

Built 1904; pair of oriel windows, corbelled stringcourse in

brick facade; flat parapet line

Parcel # 103-62-166

Property Name: Office Bar, Orient Realty and Trading Co. Rating: S Bi-32

> 14 Main Street as 39 Address:

also" Pr Norfil Bank" sec

Wm. F. and Patricia Seibold Owner:

P.O. Box 805; Bisbee 85603

MR form S-17

Legal Description: Bisbee Townsite; Block 4; Lot 19

Built 1905; white oak carved mouldings, asymmetrical facade of Notes: rough cut stone in broken courses; south side: 2 story volume with rectangular openings; originally a men's club known as "The Office"

Bi-33 Property Name: Bisbee Review Building Rating:

Address: 12 Main Street

Owner: Phelps Dodge Corporation,

Copper Queen Branch; Bisbee, AZ 85603

Legal Description: Bisbee Townsite; Block 4; Lot 14

Notes: Built 1905; 2 story brick structure; symmetrical facade; cornice

> with heavy brackets, and crossets of contrasting material; originally used as clinic and pharmacy by Copper Queen doctors

Parcel # 103-62-168C

mR

1176-

Bi-34 Property Name: Copper Queen Library and Post Office

Rating: S

Address: 8-6 Main Street, South Side

City of Bisbee Owner:

118 Arizona Street; Bisbee, AZ 85603

Legal Description: Bisbee Townsite; Block 4; Lots 12-13

Built 1906; designed by architect Fred Hurst; three story structure Notes:

of concrete and gypsum block; exterior arcade on two sides behind

arched facade; small classical details

Parcel # 103-62-168A

Bi-35Property Name: Phelps Dodge Mercantile

Rating: MR

Address: Queen Avenue

Owner:

William C. and Gertrude E. Epler

Box 48; Bisbee, AZ 85603

Legal Description: Portion of Copper Jack Mine

Notes: Built 1939; 2 story concrete structure; Streamline Moderne style

erected by Del Webb who later developed Sun City; rounded corners;

banded windows

Bi-36Property Name: Phelps Dodge Mercantile Annex

Rating:

Address: Queen Avenue, South Side

Owner: William C. and Gertrude E. Epler

Box 48; Bisbee, AZ 85603

Legal Description: Portion of Copper Jack Mine

Notes: One story block structure; annex built c. 1930; major addition to

front in 1965; general character detracts from surrounding buildings

V.O.

JAN 2 9 1980

Bi-41 Property Name: YWCA Building

Rating: S

Address: 28 Howell Avenue

Owner: Phelps Dodge Corporation

Copper Queen Branch; Bisbee, AZ 85603

Legal Description: Bisbee Townsite; Block 4; Lots 8-9

Notes: Built 1915; four stories with basement; brick; concrete structure;

bracketed cornice and hoods on front elevation; Neo-Colonial

influence; endowed by Grace Dodge

Bi-42 Property Name: Allen Building

Rating: C

18.4

Address: 27 Subway Alley

Owner: Stanford H. and Camilla Johnson, and E.D. Kostome

Legal Description: Bisbee Townsite; Block 4; Lots 50-51

Notes: Built c. 1908; 2 story block structure; recessed sidewalk arcade

along Shearer Avenue; corner entry at Subway and Shearer; with

shop window

Bi-43 Property Name: Commercial Building

Rating: C

Address: Subway Alley 29-31

Owner: Stanford H. and Camilla Johnson, and E.D. Kostome

P.O. Box 1658; Bisbee, AZ 85603

Legal Description: Bisbee Townsite; Block 4; Lots 52-53

Notes: Built 1910; one story structure, two store fronts

Bi-44 Property Name: I.O.O.F. Building

Rating: S

Address: 33-35 Subway Alley

Owner: I.O.O.F. Lodge #10, Trustees

Bisbee Lodge 19; Bisbee, AZ 85603

Legal Description: Bisbee Townsite; Block 4; Lots 54-55

Notes: Built 1918; front - three story; back - one story; recessed shop entry on south and lodge entry on north; central pediment and cornice with paired brackets; stories marked by belt courses

Bi-45 Property Name: Apartment Building

Rating: C

Address: 37-41 Subway Alley

Owner: Elmer L. Mosteller

P.O. Box 862; Bisbee, AZ 85603

Legal Description: Bisbee Townsite; Block 4; Lots 56-57

Notes: Built 1910; two story masonry structure

Bi-46 Property Name: Storage Building

Rating: C

Address: 43 Subway Alley

Owner: Minnie Brehm and Eunice Roberts

P.O. Box BC; Bisbee, AZ 85603

Legal Description: Bisbee, Townsite; Block 4; Pt. Lot 37

Notes: Built c. 1905; one story

Bi-47 Property Name: Commercial Building

Rating: C

Address: 45 Subway Alley

Owner: Edwin and Myrtle Smart

P.O. Box 799; Aspen, CO 81611

Legal Description: Bisbee Townsite; Block 4; Pt. Lot 36

Notes: Built pre-1906; one story

Bi-48 Property Name: Bank of Bisbee

Rating: S

Address: 1 Main Street

MR

Owner: Arizona Bank

P.O. Box 2511; Phoenix, AZ 85002

Legal Description: Bisbee Townsite; Block 4; Lots 48-49

Notes: Built 1904-1906; Second Renaissance Revival style; two story brick

and concrete structure; founded by W.H. Brophy, J.S. Douglas, and

M.J. Cunningham

Bi-49 Property Name: Antlers Building

Rating: C

Address: 3-5 Main Street

Owner: Don and Maxine Fry

Charles F. Roberts

P.O. Box 1185; Bisbee, AZ 85603

Drawer CR; Bisbee, AZ 85603

<u>Legal Description</u>: Bisbee Townsite; Block 4; Lots 46 and 47

Notes: Built c. 1906; designed by Fred Hurst; two story brick building;

bracketed cornice; decorative brickwork; 2 recessed store fronts

at street level

Bi-50 Property Name: Miners and Merchants Bank

Rating: S

Address: 7-11 Main Street

Owner: First National Bank of Arizona, Dept. 917

First National Bank Plaza; Phoenix, AZ 85003

Legal Description: Bisbee Townsite; Block 4; Lots 43-45

Notes: Built 1904, major addition and remodeling, pre-1930; good example

of Neo-Classical Revival; bank founded by Lem Shattuck and Joseph

Muheim

Parcel # 103-62-172

Bi-51 Property Name: Commercial Building

Rating: C

Address: 13 Main Street, North side

Owner: Isabell McGregor

Bisbee, AZ 85603

Legal Description: Bisbee Townsite; Block 4; Pt. Lot 42

Notes: One story masonry structure; plaster; glass facade with recessed

entry; devoid of ornament; dentist office

Parcel # 103-62-172A

Bi-52 Property Name: Commercial Building

Rating: C

Address: 15 Main Street

Owner: James D. and Marlene Altenstadter

447 Crestview Drive; Bisbee, AZ 85603

<u>Legal Description</u>: Bisbee Townsite; Block 4; E. 12 ft. of Lot 41

Notes: Built c. 1906; one story wood frame structure; plaster and glass

facade with recessed entry; devoid of ornamentation; no wood frame

buildings built since 1910 due to ban by city ordinance

Parcel # 103-62-173 Parcel # 103-62-173A

Bi-53 Property Name: Citizens Bank and Trust

Rating: S

Address: 21 Main Street

ME

Owner:

Dave I. Jovanovich et al, and Darinka Jovanovich

4036 Euclid Avenue; San Diego, CA 92105

Legal Description: Bisbee Townsite; Block 4; E. 12 ft. of Lot 39 and W. 10

ft. of Lot 40

Notes: Built 1910; one story concrete block building; facade features

large arch over a recessed entry and plate glass window; central

cartouche; designed by Henry Trost; Sullivanesque influence

Bi-54 Property Name: Brophy Main Street Building

Rating: C

Address: 23-25 Main Street

Robert L. Johnson

Owner: Eunice and Minnie Roberts Rol P.O. Box BC; Bisbee, AZ 85603 P.O.

P.O. Box 47; Bisbee, AZ 85603

Legal Description: Bisbee Townsite; Block 4; all of Lot 38 and West half

of Lot 39

Notes: Built 1910; one story brick structure, with recessed entryways

MK

and flat roof with low parapet

Bi-55 Property Name: Royal Theater

Rating: C

Address: 27 Main Street

Owner: Harold O. Johnson, Trustee

2444 Sonoita Pl.; Tucson, AZ 85712

Legal Description: Bisbee Townsite; Block 4; Lot 37

Notes: Built 1910; one story brick building with recessed entry and

marquee

Bi-56 Property Name: Costello Building I

Rating: S

Address: 31-33 Main Street

Owner: Edwin J. and Myrtle M. Smart

P.O. Box 799; Aspen, CO 81611

Legal Description: Bisbee Townsite; Block 4; Lots 34-36

Notes: Built 1907; three story brick building with a pediment and extended cornice; similar in style to the adjacent Henniger-Johnson Building;

MR

designed by Henry Trost

Bi-57 Property Name: Henninger-Johnson Building Rating:

Address: 35 Main Street

Owner: Edward Rojo

P.O. Box 1591; Bisbee, AZ

Legal Description: Bisbee Townsite; Block 4; Lot 33

Notes: Built 1907; three story brick building with basement; extended

> cornice and central pediment; front facade consists of threebays; arched central bay features decorative window spandrels;

designed by Henry Trost

Bi-58 Property Name: Fair Store

Owner:

Rating:

Address: 37 Main Street

Bisbee Restoration Assn. and Historical Society

P.O. Box 30, Bisbee, AZ 85603

Legal Description: Bisbee Townsite; Block 4; Lots 31-32

Notes: Built 1907-1909. Three story brick building; Front facade consists

of three bays; second story windows are paired and surmounted by concave semicircular shell motifs; Third floor window is arched

and decorated w/metal railing

Bi-59 Property Name: Commercial Building Rating: C

41 Main St. and Subway Alley Address:

Ralph Dawson Owner:

15 Curtis Avenue; San Rafael, CA 94901

Legal Description: Bisbee Townsite; Block 4; Lot 30

Notes: Built c. 1906. Two story brick building with recessed entry;

paired second story windows capped with arched radiating voussoirs

Bi-60 Property Name: Fair Store Annex Rating: C

Address: 57 Subway Alley

Ser B7-58 American Legion LA Engle #6 Owner:

Department of Arizona; Box AS, Bisbee AZ 85603

Legal Description: Bisbee Townsite; Block 5; Lots 1-2

Built 1915. Two story brick building on a polygonal plan to fit Notes:

irregular lot; Street facade features cornice with brackets joined by

garlands

Bi-61 Property Name: Warner Hotel

Rating: C

Address: 57H Subway Alley, North Side

Owner: Sundance Land and Cattle Co., c/o Spencer De Pree

Lee Hill Drive, Jamestown Street Route; Boulder, CO 80302

Legal Description: Bisbee Townsite; Block 5; Lots 3-5

Notes: Built c. 1908; two story structure constructed of gypsum block and

stone

Parcel # 103-62-185

Bi-62 Property Name: Jack Building

Rating: C

Address: 45-51 Main Street and 65 Subway Alley

John Satre, W. Cantrell and

P.O. Box 340; Bisbee, AZ 85603 Dave Draper

P.O. Box 2662; Aspen, CO 81600

Legal Description: Bisbee Townsite; Block 6; Lots 1-3

Notes: Built c. 1931; one story brick structure; corner entry consists of

recessed double arches

Bi-63 Property Name: Costello Building II

Rating: C

Address: 53-55 Upper Main Street

Owner:

Owner:

Robert Lugo

Robert Lugo

P.O. Box 340; Bisbee, AZ 85603

Legal Description: Bisbee Townsite; Block 6; Lots 4-5

Notes: Built 1909; two story brick building, bracketed cornice, windows

on front facade arranged in triplets

Bi-64 Property Name: Johnson Building

Rating: C

Address: 57-65 Main Street

Owner:

Stanford H. and Camila K. Johnson

P.O. Box 406; Aspen, CO 81611

Legal Description:

Bisbee Townsite; Block 6; Lot 8 and Pt. of Lot 7;

Block 33, Lot 3

Notes:

Built 1909; two story concrete building faced with brick, five bay facade, central bay is recessed and pedimented; Designed by local

architect F.C. Hurst

Bi-65 Property Name: B.P.O.E. Building

Rating: S

Address: 61 Main Street

Owner: Action Development and Investment Co., Inc.

Box CZ; Barnett Rd., 115; Bisbee, AZ 85603

Legal Description: Bisbee Townsite; Block 33; Lot 4, Lot 58; Block 6,

corner of Lot 8

Piwer D

V # 12

B/ve, is

Notes: Built 1910; two story brick building; classical revival influence;

bracketed cornice, arched second story windows with french doors;

MIR

metal balconies; designed by F.C. Hurst

Bi-66 Property Name: Bisbee Exchange

Rating: C

Address: 69-77 Main Street

Owner: Faith Fellowship, Inc.

O.K. Street; Bixbee, AZ 85603

Legal Description: Bisbee Townsite; Block 33; Lot 5

Notes: Built c. 1910; three story brick building; three bays, central bay

has arched windows; recessed entry

Bi-67 Property Name: Building - Parking Garage

Rating: C

Address: 85 Main Street

Owner: Anthony and Mary Lepore

P.O. Box 10520; Bisbee, AZ 85603

Legal Description: Bisbee Townsite; Block 33; Lot 13; Copper Prince, Lot 12

Notes: Built c. 1901; this multi-storied concrete structure is screened

from Main Street by the earlier commercial blocks

Bi-68 Property Name: Masonic Temple

Owner:

Rating: C

Address: 87-91 Main Street

Perfect Ashlar Lodge #12 F & AM

P.O. Box 697; Bisbee, AZ 85603

Legal Description: Bisbee Townsite; (Copper Prince), Lot 13

Notes: Built 1910; three story concrete building; front facade finished

with brick and plaster facing, cartouches, ornamental entry gate;

DIE

designed by local architect F.C. Hurst

Bi-69 Property Name: Building-Commercial Rating: С

> 93 Main Street Address:

Phelps Dodge Corporation Owner:

Copper Oueen Branch; Bisbee, AZ 85603

Legal Description: Bisbee Townsite; (Copper Prince Mine)

Built c. 1931; single story concrete structure Notes:

Bi-70 Property Name: Building-Commercial Rating: С

> 93½ Main Street Address:

Phelps Dodge Corporation Owner:

Copper Queen Branch; Bisbee, AZ 85603

Legal Description: Bisbee Townsite; (Copper Prince Mine)

Notes: One story frame structure, gabled roof

Bi-71 Property Name: Building-Commercial Rating: C

> Address: 95 Main Street

Phelps Dodge Corporation Owner:

Copper Queen Branch; Bisbee, AZ 85603

Legal Description: Bisbee Townsite (Copper Prince Mine)

Notes: Single story structure with parapet; entry with double doors

Bi-72Property Name: Residence Rating: C

> 103-105 Main Street Address:

Phelps Dodge Corporation Owner:

Copper Queen Branch; Bisbee, AZ 85603

Legal Description: Bisbee Townsite; (Copper Prince Mine)

Built c. 1931; single story building, gypsum block construction Notes:

Bi-73 Property Name: Double Residence

Rating: C

Address: 105A-105B Upper Main Street

Owner: Phelps Dodge Corporation

Copper Queen Branch; Bisbee, AZ 85603

Legal Description: Bisbee Townsite; Copper Prince Mine

Notes: Two story frame structure three sided veranda with railing and

turned wooden posts; gabled roof; built before 1930

Bi-74 Property Name: Residence

Rating: C

Address: 93A Main Street

Owner: Edward O. Rojo

P.O. Box 1591; Bisbee, AZ 85603

Legal Description: Bisbee Townsite; Block 33; Lot 20

Notes: Built pre-1930; one story, rectangular plan

Bi-75 Property Name: Residence

Rating: C

Address: 79A Main Street

Owner: Craig V. McConnell

Box 1001; Bisbee, AZ 85603

Legal Description: Bisbee Townsite; Block 33, Lot 11

Notes: Built c. 1916; one story structure of gypsum block; rectangular

plan; porch on 2 sides

Parcel # 103-62-42

Ratino:

Bi-76 Property Name: Residence

Owner:

Address: 79B-1-2 Main Street

Craig V. McConnell

Box 1001; Bisbee, AZ 85603

Legal Description: Bisbee Townsite; Block 33; Lot 10

Notes: Built c. 1916; one story concrete block structure; rectangular

plan; porch on 2 sides

Bi-77 Property Name: Residence

Rating: C

Address: 79C Main Street

Owner: Greg P. Boyko

P.O. Box 1891; Bisbee, AZ 85603

Legal Description: Bisbee Townsite; Block 33, Lots 8-9

Notes: Built c. 1908; one story concrete block structure; irregular plan;

corner porch with entry

Bi-78 Property Name: Residence

Rating: C

Address: 81B Main Street

Owner: Cristobal M. Vasquez et ux

P.O. Box 925; Bisbee, AZ 85603

Legal Description: Bisbee Townsite; Block 33; Lot 15

Notes: Built 1908; one story concrete block structure; irregular plan;

corner porch with entry

Bi-79 Property Name: Residence

Rating: C

Address: 81C-1-2 Main Street

Owner: Theodore Lee Clark

P.O. Box 1762; Bisbee, AZ 85603

Legal Description: Bisbee Townsite; Block 33; Lot 16, SW Corner Lot 26

Notes: Built c. 1908; one story concrete block structure; rectangular

plan includes veranda on 3 sides

Bi-80 Property Name: Residence

Rating: C

Address: A-20-B Mansfield

Owner: Robert I. Rowe

P.O. Box 1328; Bisbee, AZ 85603

Legal Description: Bisbee Townsite; Block 6; Between Lots 25-26 and

common to Lots 27, 34 and 40

Notes: Built c. 1915; one story structure; rectangular plan includes

porch on NE corner

Bi-81 Property Name: Residence

Rating: C

Address: 17 Mansfield Avenue

Owner: Josephine Lytle

P.O. Box 973; Bisbee, AZ 85603

Legal Description: Bisbee Townsite; Block 6; Pts. of Lots 32, 33, 34

and beginning at SW corner of Lot 34

Notes: Built pre-1930; one story structure of gypsum block; rectangular

plan with front and rear porches

Bi-82 Property Name: Residence

Rating: C

Address: 15 Mansfield Avenue

Owner: Taylor A. Quinn

Box 1824; Bisbee, AZ 85603

Legal Description: Bisbee Townsite; Block 6; Pts. Lots 29, 30 and 31

Notes: Built pre-1930; one story structure with basement; concrete block;

irregular plan; front porch on south

Bi-83 Property Name: Residence

Rating: C

Address: 20 Mansfield Avenue

Owner: Esther C. Flippen

Box 900; Bisbee, AZ 85603

Legal Description: Bisbee Townsite; Block 6; Lot 20

Notes: Built pre-1930; two story frame structure; hipped roof with

cross center gable, first story porch with railings

Parcel # 103-62-12

Bi-84 Property Name: Residence

Rating: C

Address: 18A Mansfield Avenue

Owner: Jack and Frances McEwen

P.O. Box 1157; Bisbee, AZ 85603

Legal Description: Bisbee Townsite; Block 6; Lot 16, 17

Notes: Built pre-1930; 1½ story structure; may be adobe; rectangular

plan; front porch

JAN 2 9 1980

Bi-85 Property Name: Residence

Rating: C

Address: 16 Mansfield Avenue

Owner: Ted W. and Margaret S. White

P.O. Box 1064; Bisbee, AZ 85603

Legal Description: Bisbee townsite; Block 6; Lot 9

Notes: Built c. 1910; rectangular plan with corner porch, additions to

rear; one story structure of concrete block

Bi-86 Property Name: Residence

Rating: C

Address: 13 Mansfield Avenue

Owner: Harry C. Morgan, et ux

P.O. Box 1684; Bisbee, AZ 85603

Legal Description: Bisbee Townsite; Block 6; Pt. of Lots 29, 30, and 31

Notes: Built c. 1908; one story structure of concrete block; irregular

plan

Bi-87 Property Name: Residence

Rating: C

Address: 134 Mansfield Avenue

Owner: C.A. Cota, et ux

P.O. Box 306; Bisbee, AZ 85603

Legal Description: Bisbee Townsite; Block 6; N. points of Lots 32, 33,

and 34

Notes: Built c. 1916; one story concrete block structure with verandas

on 3 sides

Bi-88 Property Name: Residence

Rating: C

Address: 138 Mansfield Avenue

Owner: Garey and Jean Redmond

P.O. Box 1115; Bisbee, AZ 85603

Legal Description: Bisbee Townsite; Block 6; Pts. of Lots 35, 36, 37, 38

39, 41, 46, 47, 48, 49, 50, 51, 52, and 53

Notes: Built before 1907; small one story structure

JAN 29 1980

Bi-89 Property Name: Residence

Rating: C

Address: Clawson Hill behind 116 Clawson Avenue

Owner: Garey and Jean Redmond

P.O. Box 1115; Bisbee, AZ 85603

Legal Description: Bisbee Townsite; Block 6; Pts. of Lots 35-53 incl.

Notes: Built before 1907; small one story structure

Bi-90 Property Name: Residence

Rating: C

Address: 11 Mansfield Avenue

Owner: Phelps Dodge Corporation

Copper Queen Branch; Bisbee, AZ 85603

Legal Description: Bisbee Townsite; Block 6; Lots 43 and 44

Notes: Built about 1915; concrete block structure, one story irregular

plan; Neo-Classical Revival porch

Bi-91 Property Name: Residence

Rating: C

Address: 5 Mansfield Avenue

Owner: Charles J. and Mary A. Persons

P.O. Box 286; Bisbee, AZ 85603

Legal Description: Bisbee Townsite; Block 6; Lots 54-55

Notes: Built 1901; one story frame structure; irregular plan; corner

porch on east

Bi-92 Property Name: Residence

Rating: C

Address: 114 Clawson Avenue

Owner: Frank and Charlotte Taylor

Bisbee, AZ 85603

Legal Description: Bisbee Townsite; Block 6, Pts. Lots 51, 52, and 53

Notes: Built about 1920; rectangular plan, three stories on one side,

and two stories on other side

Bi-93 Property Name: Spencer Clawson Residence Rating: S

Address: 116 Clawson Avenue

Owner: Garey and Jean Redmond

P.O. Box 1115; Bisbee, AZ 85603

Legal Description: Bisbee Townsite; Block 6; Pts. of Lots 35, 36, 37,

38, 39, 41, 46, 47, 48, 49, 50, 51, 52, and 53

Notes: Built c. 1895-6; originally a one story frame structure with

three sided porch; gabled second story added in 1920's; many interior features intact; built for Copper Queen Mine Manager

Spencer W. Clawson

Bi-94 Property Name: Residence Rating: C

Address: 103 Upper Main Street

Owner: Phelps Dodge Corporation

Copper Queen Branch; Bisbee, AZ 85603

Legal Description: Bisbee Townsite; Part of Block P; Molvina Mine

Notes: Built c. 1906; single story frame house; hipped roof

Bi-95 Property Name: Residence Rating: C

Address: 123 Upper Main Street

Owner: Phelps Dodge Corporation

Copper Queen Branch; Bisbee, AZ 85603

Legal Description: Part of Block P.; Molvina Mine

Notes: Built c. 1905; single story frame house, gabled roof, exterior of

board and batten

Bi-96 Property Name: Residence Rating: C

Address: 127 Upper Main Street

Owner: Phelps Dodge Corporation

Copper Queen Branch; Bisbee, AZ 85603

Legal Description: Part of Block P; Molvina Mine

Notes: Built pre-1906; single story; porch along two sides

Bi- 97 Property Name: Residence

Rating: C

Address: 127 A Upper Main Street

Owner:

Phelps Dodge Corporation

Copper Queen Branch; Bisbee, AZ 85603

Legal Description: Part of Block P; Molvina Mine

Notes: Built pre-1931; Single story, rectangular plan

Bi- 98 Property Name: Residence

Rating: C

Address: 131 A Upper Main Street

Owner:

Phelps Dodge Corporation

Copper Queen Branch; Bisbee, AZ 85603

Legal Description: Part of Block P; Molvina Mine

Notes: Built pre-1906; two story, frame, hipped roof, two story veranda

Bi- 99 Property Name: Residence

Rating:

Address:

129 Upper Main Street

Owner:

Phelps Dodge Corporation

Copper Queen Branch; Bisbee, AZ 85603

Legal Description: Part of Block P; Molvina Mine

Notes: Built pre-1906; single story frame structure, gabled roof,

broad porch, multiple doors, elongated plan, one-room deep

Bi- 100 Property Name: Residence

Rating:

Address:

133 Upper Main Street

Owner:

Phelps Dodge Corporation

Copper Queen Branch; Bisbee, AZ 85603

Legal Description: Part of Block P; Molvina Mine

Notes: Built pre-1906; single story frame, L-shaped plan

С

JAN 2 9 1980

Bi- 101 Property Name: Residence

Rating:

Address: 135 Upper Main Street

Owner:

Phelps Dodge Corporation

Copper Queen Branch; Bisbee, AZ 85603

Legal Description: Part of Block P; Molvina Mine

Notes: Built pre-1906; single story frame, front porch

Bi- 102 Property Name: Residence

Rating: C

Address: 139 Upper Main Street

Owner:

Phelps Dodge Corporation

Copper Queen; Bisbee, AZ 85603

Legal Description: Part of Block P; Molvina Mine

Notes: Built pre-1906; single story, frame, square plan, with additions

Bi- 103 Property Name: Residence

Rating: (

Address: 143 Upper Main Street

Owner:

Phelps Dodge Corporation

Copper Queen; Bisbee, AZ 85603

Legal Description: Part of Block P; Molvina Mine

Notes: Built pre-1931; single story, rectangular plan, siting is flush

with street

Bi- 104 Property Name: Residence

Rating: C

Address: 139 Clawson Avenue

Owner:

Phelps Dodge Corporation

Copper Queen; Bisbee, AZ 85603

Legal Description: Part of Block P; Molvina Mine

Notes: Built pre-1906; single story, T-shape plan

Bi- 105 Property Name: Residence

Rating:

Address: 139A Clawson Avenue

Owner:

Phelps Dodge Corporation

Copper Queen; Bisbee, AZ 85603

Legal Description: Part of Block P; Molvina Mine

Notes: Built pre-1906; single story with additions, constructed on

sloping site

Bi- 106 Property Name: Residence

Rating: C

Address: 131 Clawson Avenue

Owner:

Phelps Dodge Corporation

Copper Queen; Bisbee, AZ 85603

Legal Description: Part of Block P; Molvina Mine

Notes: Built pre-1906; single story frame structure, gabled roof

Bi- 107 Property Name: Residence

Rating:

C

Address: 129A Clawson Avenue

Owner:

Phelps Dodge Corporation

Copper Queen; Bisbee, AZ 85603

Legal Description: Part of Block P; Molvina Mine

Notes: Built pre-1910; single story structure, gabled roof, front porch

over entryway

Bi- 108 Property Name: Tippets House

Rating: C

Address: 127 Clawson Avenue

Owner:

Phelps Dodge Corporation

Copper Queen; Bisbee, AZ 85603

Legal Description: Part of Block P; Molvina Mine

Notes: Built pre-1906; single story frame building, roof both hipped and gabled, porch area on two sides, basic square plan with

projecting bay.

С

JAN 29 1980

Bi-239 Property Name: Miners Store

Rating:

Address: 2-4 Naco Road

Owner: Alfred E. Tuell, et ux

P.O. Box 1898; Bisbee, AZ 85603

Legal Description: Copper Jack Mine; Block 2; Lot 20A

Notes: Built about 1901; 2 story brick structure, irregular plan; front

facade covered with metal siding

Bi-240 Property Name: Dixie Garage

Rating: (

Address: 7 Brewery Gulch

Owner: Goar Service and Supply, Inc.

P.O. Box 5804; Tucson, AZ 85703

Legal Description: Bisbee Townsite; Block 2; Lots 4-5

Notes: May have been built about 1907 as the Orpheum Theater, converted

to a garage by 1930, 2 story volume; irregular plan.

Bi-241 Property Name: Muheim Block

Rating: S

Address: 13-17 Brewery Gulch

Owner: Richard Hort

P.O. Drawer CQ; Bisbee, AZ 85603


Legal Description: Bisbee Townsite; Block 2; Lot 7

Notes: Built 1905; Victorian Italianate influence in commercial brick

structure, exterior substantially intact; built to house the

Bisbee Stock Exchange; a major local landmark.

Second Renaissance Revival Influence



PHYSICAL DESCRIPTION

SIGNIFICANT DATES

1907

Newspaper Office

The two-story brick building with basement has dressed keystones over second floor windows and a bracketed cornice. The entry is flanked by applied brackets and low finialed pilasters.


STATEMENT OF SIGNIFICANCE

The original Copper Queen dispensary on this site was torn down in February 1907 and the present building constructed for the same purpose. As mining activity increased, a new clinic was needed. When the medical staff moved into larger quarters across the street in November 1914, the building became the home of the Bisbee Review.

VERBAL BOUNDARY DESCRIPTION

Bisbee Block 4 Lot 14

PROPERTY NAME **Brooks Apartments** LOCATION OK Street CITY/TOWN/VICINITY COUNTY Bisbee Cochise OWNER John C. Timbers OWNER'S ADDRESS 608 Powell Bisbee. AZ 85603 FORM COMPLETED BY Marjorie H. Wilson ADDRESS Arizona State Parks Board 1688 West Adams Phoenix, AZ 85007 PHOTO BY DATE Jan Stewart 1977 VIEW looking NE PRESENT USE ACREAGE apartments STYLE OR CULTURAL PERIOD SIGNIFICANT DATES 1914



PHYSICAL DESCRIPTION

The three-story reinforced concrete building has a triple veranda arcaded on the first level. Porches have plain wood railings and a shingle roof. Decoration is minimal.


STATEMENT OF SIGNIFICANCE

The building was constructed by J.L. Brooks with the expectation that the reinforced concrete would not succumb to fire as readily as previous lodging houses in the area had.

VERBAL BOUNDARY DESCRIPTION

Bisbee Block 1 Lots 13 & 14

PROPERTY NAME St. John's Episcopal Church LOCATION Sowle Avenue CITY/TOWN/VICINITY COUNTY Bisbee Cochise OWNER St. John's Episcopal Church OWNER'S ADDRESS Box 1291 Douglas, AZ 85607 FORM COMPLETED BY Marjorie H. Wilson ADDRESS Arizona State Parks Board 1688 West Adams Phoenix, AZ 85007 PHOTO BY DATE Jan Stewart 1977 VIEW looking SE ACREAGE church STYLE OR CULTURAL PERIOD Gothic Revival Influence SIGNIFICANT DATES 1904



5-30

PHYSICAL DESCRIPTION

The cruciform plan frame church is one-story high and has eleven stained glass memorial windows dedicated December 7, 1941. Roof forms include gabled, hipped, and pyramidal.

STATEMENT OF SIGNIFICANCE

The church was built as a memorial to Phelps Dodge chief surgeon, Dr. F.A. Sweet.

VERBAL BOUNDARY DESCRIPTION

Bisbee Block 7 Lots 26 & 27

ARIZONA STATE HIS	STORIC	PROPERTY	INVEN	NTORY_
PROPERTY NAME				C-1
Allen Building				C-1
LOCATION		CURRENT PHOTOGRA	APH	
Subway & Shearer	(
CITY/TOWN/VICINITY COUN	NTY			
Bisbee	Cochise		•	
OWNER .				
Stanford H. & Camilla K. Johns	on			
OWNER'S ADDRESS				
Box 1658			<i>,</i>	
Bisbee, AZ 85603				
FORM COMPLETED BY			NA	
Marjorie H. Wilson			No lo	
ADDRESS			0 200	
Arizona State Parks Board			, X) ·	
1688 West Adams		1		
Phoenix, AZ 85007		\		
РНОТО ВУ	DATE		· ·	
VIEW		7		
		 		
PRESENT USE	ACREAGE	7		
Commercial				
STYLE OR CULTURAL PERIOD		┪		

PHYSICAL DESCRIPTION

SIGNIFICANT DATES

1905

The two-story commercial and office building was constructed of blocks made by the Bisbee Cement Company. The rectangular plan building has a flat roof and low parapet. Windows have concrete lintels and lugsills.

STATEMENT OF SIGNIFICANCE

Local entrepreneur L.R. Allen and his brother, C.W. Allen of El Paso, purchased the lot from the I.O.O.F. The building was constructed by Boston & Brown Contractors. In 1910, the building was purchased by Dr. G.F. Floyd of Texas for \$75,000. The Allen Building has housed a variety of commercial firms and offices including a restaurant, a retail store, a printer, a barber, a milliner, a candy store, a realtor, a broker, a tailor, a druggist, and a music store. It even had a small cigar factory at one time.

VERBAL BOUNDARY DESCRIPTION

Bisbee Block 4 Lots 50, 51

PHYSICAL DESCRIPTION

SIGNIFICANT DATES

1918

STYLE OR CULTURAL PERIOD

Neo Classical Revival Influence

The three-story brick building has a recessed shop entry on the right and lodge entry on the left with pediment and labels. The roof line is marked by a central pediment and a cornice with paired brackets. Initials of the order appear above the upper belt course. The lower belt course is corbeled and all three courses are accented by bands of vertical bricks.

STATEMENT OF SIGNIFICANCE

The local I.O.O.F. lodge met in the Henninger-Johnson Building on Main Street for many years before constructing a separate building. Other lodges and local groups also use the building.


VERBAL BOUNDARY DESCRIPTION

Bisbee Block 4 Lots 54, 55

PROPERTY NAME Fair Store Annex LOCATION Subway Alley CITY/TOWN/VICINITY COUNTY Bisbee Cochise OWNER American Legion LA Engle #6 OWNER'S ADDRESS Department of Arizona Box AS Bisbee, AZ 85603 FORM COMPLETED BY Marjorie H. Wilson ADDRESS Arizona State Parks Board 1688 West Adams Phoenix, AZ 85007 PHOTO BY DATE 1977 Jan Stewart VIEW looking north PRESENT USE ACREAGE C1ubhouse STYLE OR CULTURAL PERIOD Commercial with Neo Classical detail SIGNIFICANT DATES

Bi-60 (SUBI-58) C-12

CIMPENT PROTOCRAPH



PHYSICAL DESCRIPTION

c. 1915

The two-story brick building was constructed on an irregular polygonal plan to fit the available lot. The street facade is distinguished by a cornice with paired brackets joined by garlands. Above the cornice are four brief pilasters. The second floor overhangs the entry. Side windows of the flat-roofed building have elliptical arches.


STATEMENT OF SIGNIFICANCE

The building was constructed as an annex to the Fair Store across Subway Alley and is connected to it by a second floor hallway over the street.

VERBAL BOUNDARY DESCRIPTION

Bisbee pt of Lot 1 and all of Lot 2 by M&B beg at NW cor of Lot 2 S 68Deg 30Min E 52.04' S 5Deg 35Min W 52.25' S 46Deg 16Min W 53.29' N 25Deg 23Min W 22.10' N 25Deg 06Min E 18' N 13Deg 34Min W 12.66' N 72Deg 48Min E 7.69' N 7Deg 36Min W 57.73' to beg Blk 5.

PROPERTY NAME Bottling Works LOCATION CURRENT PHOTOGRAPH OK Street CITY/TOWN/VICINITY COUNTY Bisbee Cochise OWNER Herbert C. & Elizabeth R. Faris OWNER'S ADDRESS Bisbee, AZ 85603 FORM COMPLETED BY Marjorie H. Wilson ADDRESS Arizona State Parks Board 1688 West Adams Phoenix, AZ 85007 PHOTO BY DATE 1977 Jan Stewart VTEW looking east PRESENT USE ACREAGE Commercial STYLE OR CULTURAL PERIOD



PHYSICAL DESCRIPTION

Commercial
SIGNIFICANT DATES

1908

The two-story concrete block building has a flat roof and a concrete foundation. The ground floor facade has been altered but retains the iron posts and 20-light windows. The upstairs is reached by a side entrance. Second-floor windows are underscored by a concrete belt course and topped by concrete lintels.

STATEMENT OF SIGNIFICANCE

The building was constructed as a bottling works by Prahl & Johnson of concrete block to minimize the danger from the fires that frequently threatened the district.

VERBAL BOUNDARY DESCRIPTION

Bisbee Block 2 Lot 20

<u> </u>	
PROPERTY NAME	
Pythian Castle	
LOCATION	1
OK Street	
CITY/TOWN/VICINITY	COUNTY
Bisbee -	Cochise
OWNER	
Old Bisbee Corporation	
OWNER'S ADDRESS	
Drawer DF	•
Bisbee, AZ 85603	
FORM COMPLETED BY	
Marjorie H. Wilson	
ADDRESS	
Arizona State Parks Board	
1688 West Adams	
Phoenix, AZ 85007	
PHOTO BY	DATE
Jan Stewart	1977
VIEW	
looking SE	
PRESENT USE	ACREAGE
none	
STYLE OR CULTURAL PERIOD	
Neo Classical Revival Influe	nce
SIGNIFICANT DATES	
1904	



5-29

PHYSICAL DESCRIPTION

The two-story brick building has two recessed shop entrys on the first floor and six arched windows with stone accents on the second floor. Dentiled cornice and belt courses contrast with the verticality of the windows and the clock tower. The octagonal tower has clocks, louvers, a flagpole, and a belled dome. The second floor was a lodge hall used by several local groups.


STATEMENT OF SIGNIFICANCE

The Pythian Castle was designed by local architect F.E. Hurst and was used by the Knights of Pythias and numerous other lodges and unions. The building was constructed by Sparks Brothers of Douglas. The clock tower cost \$2700 and the clock was made by E. Howard Company.

VERBAL BOUNDARY DESCRIPTION

Bisbee Block 1, Lots 7 & 8

PROPERTY NAME		
Jail		
LOCATION		
OK Street		
CITY/TOWN/VICINITY	COUNTY	
Bisbee OWNER	<u> </u>	Cochise
Edwin J. & Myrtle Smart		
OWNER'S ADDRESS		
Box 20891		
Phoenix, AZ		
FORM COMPLETED BY		
Marjorie H. Wilson		
ADDRESS		
Arizona State Parks Board		,
1688 West Adams		
Phoenix, AZ 85007		
PHOTO BY	Ī	ATE
Jan Stewart		1977
VIEW		
looking NE		
PRESENT USE	14	CREAGE
none		
STYLE OR CULTURAL PERIOD		
SIGNIFICANT DATES		



5-20

PHYSICAL DESCRIPTION

The two-story brick building is faced with stone on the first floor facade. Upstairs windows have stone lugsills and lintels and are placed in a corbeled recess. The slight parapet has capstones. The entry door has four panels and a transom. All windows are barred.

STATEMENT OF SIGNIFICANCE

The jail has been little altered. The original board roof was replaced with sheet steel in 1907 because several prisoners escaped. The building's use as a jail ended in 1930.

VERBAL BOUNDARY DESCRIPTION

IMP LOC on parcel of land bounded on the north by the SLY LINE of Lot 1 Blk 1 and on the south by the NLY LINE of the Copper Jack patent Lode mining claim owned by Phelps Dodge

PROPERTY NAME

Brophy OK Street Building

LOCATION

OK Street

CITY/TOWN/VICINITY

COUNTY

Bisbee

OWNER

Cochise

John C. Green & Sabrina J. Williamson

OWNER'S ADDRESS

Box 344

Bisbee, AZ 85603

FORM COMPLETED BY

Marjorie H. Wilson

ADDRESS

Arizona State Parks Board

1688 West Adams

Phoenix, AZ 85007

PHOTO BY DATE

Jan Stewart 1977

VIEW

looking east

PRESENT USE ACREAGE

Store

STYLE OR CULTURAL PERIOD

Commercial

SIGNIFICANT DATES

1905

CURRENT PHOTOGRAPH



6-10

PHYSICAL DESCRIPTION

The Brophy Building shares a wall with the Bisbee Improvement Company Building constructed the same year. The store has a three-bay facade, two recessed shop entrys, a flat roof, and a lot parapet. The building is plain with minimal exterior design in brick.


STATEMENT OF SIGNIFICANCE

The building was designed by local architect Fred Hurst for W.H. Brophy. Brophy came to the U.S. from his native Ireland as a penniless immigrant and became a wealthy merchant, rancher, banker, and investor.

VERBAL BOUNDARY DESCRIPTION

Bisbee Block A Lot 2

PROPERTY NAME Letson Block LOCATION CURRENT PHOTOGRAPH Main Street CITY/TOWN/VICINITY COUNTY Bisbee Cochise OWNER David Garth Helen McWallace OWNER'S ADDRESS 6760 College Street 4388 Piedmont Dr. Beaumont, Texas 77707 San Diego, CA 92107 FORM COMPLETED BY <u>Marjorie H. Wilson</u> ADDRESS Arizona State Parks Board 1688 West Adams Phoenix, AZ 85007 PHOTO BY DATE VIEW PRESENT USE ACREAGE Shops & Apartments STYLE OR CULTURAL PERIOD Late Victorian Melange SIGNIFICANT DATES 1902, 1904



5-21

PHYSICAL DESCRIPTION

The Letson Block is two adjacent buildings of similar style and materials. Each building has a pair of oriel windows set in a corbeled recess. Ornamentation on the west (1902) building is slightly more elaborate than on the later building. The earlier building has a recessed entry and pressed metal pilasters. The cornice of the earlier building is bracketed, while that on the 1904 building is dentiled.

STATEMENT OF SIGNIFICANCE

These adjacent buildings were built by the Letson family, whose members were prominent in the commercial life of Bisbee. The building on the west was constructed in 1902 and the other one in 1904.

VERBAL BOUNDARY DESCRIPTION

Bisbee Block 4 Lots 22 & 21

PROPERTY NAME KLM Building			C-15
LOCATION Main Street	ı	CURRENT PHOTOGRAPH	
CITY/TOWN/VICINITY Bisbee	COUNTY Cochise		
OWNER Arizona Insurance Agenc	y	or vitner of the Best round Clin on Earth and Clin on Earth and Estimate the State of Estimate the State of Estimate the State of Estimate the Estim	
OWNER'S ADDRESS Box 1817 Bisbee, AZ 85603		THE PARTY OF THE P	
FORM COMPLETED BY Marjorie H. Wilson			
ADDRESS		THE PARTY OF THE P	
Arizona State Parks Boa 1688 West Adams 'Phoenix, AZ 85007	rd		
РНОТО ВУ	DATE		
Jan Stewart	1977		
VIEW looking east			
PRESENT USE Shops and hotel	ACREAGE		
STYLE OR CULTURAL PERIOD		The state of the s	
Commercial SIGNIFICANT DATES			
1910			

PHYSICAL DESCRIPTION

The two-story concrete building has a flat roof and brick facing. The facade features a pedimented parapet and bracketed cornices over the second floor windows. First floor shop and office entrys are recessed. The second floor is a hotel.

STATEMENT OF SIGNIFICANCE


The KLM Building was constructed by Klein, Letson, and Marks, prominent Bisbee merchants, and replaces previous structures lost in the 1908 fire. The building was designed by local architect Fred Hurst and originally housed the Vienna Bakery and a branch of Lowell's Busy Bee Cafe.

VERBAL BOUNDARY DESCRIPTION

Bisbee Lots 28, 29, parcel of land west of Lot 29 in Block 4 by M&B beg N 86Deg 20Min W 485' from NE cor of Copper Prince survey #285 N 31Deg 54Min E 61.68' S 57Deg 25Min W 44.94' S 10Deg 31Min E 28.63' to beg.

PROPERTY NAME Moose Hall LOCATION Main Street CITY/TOWN/VICINITY COUNTY Bisbee Cochise OWNER Nicholas Devore III OWNER'S ADDRESS Box 812 Aspen, CO 81611 FORM COMPLETED BY Marjorie H. Wilson ADDRESS Arizona State Parks Board 1688 West Adams Phoenix, AZ 85007 PHOTO BY DATE Jan Stewart 1977 VIEW looking SW PRESENT USE ACREAGE Commercial STYLE OR CULTURAL PERIOD Commercial SIGNIFICANT DATES

C-18



PHYSICAL DESCRIPTION

c.1905

The two-story brick building has a heavy bracketed cornice. It is rectangular in plan and has a flat roof. The first floor is used for shops and the second floor has lodge rooms.

STATEMENT OF SIGNIFICANCE

The Moose Hall was originally a commercial building but was purchased by the Moose Lodge and remodeled sometime between 1908 and 1913.

VERBAL BOUNDARY DESCRIPTION

Bisbee Block 4 Lot 22

Bisbee, AZ 85603

DATE

ACREAGE

1977

Box 805



5-17

PHYSICAL DESCRIPTION The two buildings have a unified facade and a common wall. Granite for the facade was imported from Texas. The one-story bank portion has a three bay facade with arched windows and attached stone columns. The two-story Office Bar has an angular facade. Side walls are brick. The Office Bar interior retains the original art nouveau stained glass, quartered oak woodwork, balustrade, balcony and mosaic tile floor. The front window base is Italian marble.

STATEMENT OF SIGNIFICANCE

STYLE OR CULTURAL PERIOD

Neo Classical Revival Influence

Box 1916

ADDRESS

PROTO BY

Shops

1906

VIEW

Bisbee, AZ 85603

FORM COMPLETED BY

1688 West Adams Phoenix, AZ 85007

Jan Stewart

looking SW

SIGNIFICANT DATES

Marjorie H. Wilson


Arizona State Parks Board

The short life of the First National Bank ended in 1908 when the bank was ordered closed because of embezzlement, misapplication of funds, and falsification of records. The Citizens Bank & Trust leased the quarters briefly in 1910 while waiting for its own new building. The building was later the Bisbee Smokehouse and sometime before 1930 became a dress shop. The bank safe was sold to the county. The buildings were constructed by Bisbee saloonkeepers George Roberts and Scott Whaley. Upstairs rooms were used for meetings of the Bartenders International League Local 597. The building was designed by Bisbee architect Fred Hurst.

VERBAL BOUNDARY DESCRIPTION

Bisbee Blk 4 Lot 19, 20

PROPERTY NAME U.S. Post Office & Copper Queen Library LOCATION Main Street CITY/TOWN/VICINITY COUNTY Bisbee Cochise WNER City of Bisbee OWNER'S ADDRESS 118 Arizona Street Bisbee, AZ 85603 FORM COMPLETED BY Marjorie H. Wilson ADDRESS Arizona State Parks Board 1688 West Adams Phoenix, AZ 85007 PHOTO BY DATE Jan Stewart 1977 VIEW looking SE PRESENT USE ACREAGE Post office & library STYLE OR CULTURAL PERIOD Second Renaissance Revival Influence SIGNIFICANT DATES 1906-1907



PHYSICAL DESCRIPTION

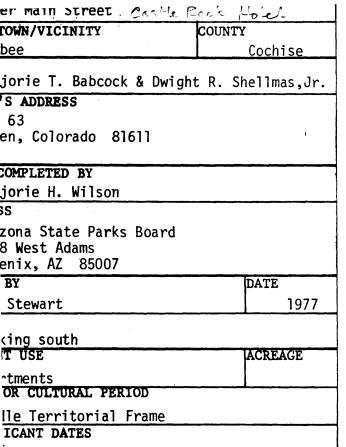
The three-story rectangular-plan building has a rusticated facade and Classical Revival columns. There are second and third floor porches on the north and east sides. The simple cornice is denticulated and bracketed. The first floor is used as a post office. The second floor has reading, game, and card rooms. The third floor is used for a library. The building is constructed of concrete and gypsum block. The gypsum block, which varies in size from 12" x 24" to 16" x 32", was made in Douglas and treated to look like brownstone.


STATEMENT OF SIGNIFICANCE

The Post Office/Library was designed by local architect Fred Hurst. The building was not occupied until January 1907 because of a delay in receiving supplies. A postal service official announced in 1906 that the post office was unique in three respects: (1) it was "the only post office in a town this size without a city delivery"; (2) it was "the only post office in the U.S. operated exclusively by female clerks"; and (3) "it had more boxes than any other post office" in the U.S.

VERBAL BOUNDARY DESCRIPTION

Bisbee Block 4 Lots 12 & 13





AL DESCRIPTION

two-story frame building has a double 3-sided veranda and a hipped roof. The ed roof was originally gabled but the gable has been removed. The veranda is acterized by a wood balustrade and scrollwork brackets on colonettes. The central plan was common in the SW.

ENT OF SIGNIFICANCE

hotel was built by J. Muirhead, a miner who was also Bisbee's first mayor. Mrs. head ran the hotel and also sold hats. The building was constructed over a ng discovered by army scout, John Dunn in 1877 when he discovered ore in the ee area.

BOUNDARY DESCRIPTION Lot 49 on Molvina & Copper Prince Surf to a depth of 40' of a Molvina Sur #959 & Copper Prince Sur #285 Pat Mines in Warren Mng Dist by M&BBeg at *#3 of Copper Prince S 71Deg 18 ½Min E 78.34' N 48Deg 32 ½Min E 45.79' N 35Deg W 40.5' N 26Deg 34Min W 10,64' N 38Deg 08Min W 73' S 81Deg 18Min W 39.53' N 77Deg n W 27.56' S 62Deg 06Min W 53.86' S 37Deg 46 ½Min E 110.18' to Beg Blk P

STATE HISTORIC PROPERTY INVENTORY

: Church Biptist	S-16
treet Main County Cochise Church of Bisbee S 5603	
D BY Wilson Late Parks Board Adams AZ 85007	
DATE 1977	
ACREAGE TURAL PERIOD ival DATES	
CRIPTION	

SCRIPTION

plan one-story building is constructed of concrete and stuccoed. The western the building was added before 1930. Twin towers create a double entry. Let on the addition matches that on the original building. Entrys on the sheltered by tiled toldos. Roofs are low pitched. Tower windows are

F SIGNIFICANCE

I church on this site burned in the fire of 1908. The new building cted by J.A. Kenaar.

TARY DESCRIPTION

THE WIND INCIDENT HAVENION LY

PROPERTY NAME

Bank of Bisbee

LOCATION

1 Main Street

CITY/TOWN/VICINITY

Bisbee

Cochise

OWNER

Arizona Bank

OWNER'S ADDRESS

Box 2511 Phoenix, AZ 85002

FORM COMPLETED BY
Marjorie H. Wilson

ADDRESS

Arizona State Parks Board 1688 West Adams Phoenix, AZ 85007

PHOTO BY DATE
Jan Stewart

Jan Stewart VIEW

looking NW PRESENT USE

Bank

ACREAGE


1977

STYLE OR CULTURAL PERIOD

Second Renaissance Revival

SIGNIFICANT DATES

1904, 1906



5-2

PHYSICAL DESCRIPTION

The main part of the bank was constructed in 1904 and was a two-story brick & concrete building on a symmetrical plan. In 1906, the building was extended to the west, the central entry was widened and the slender Ionic columns were replaced by massive fluted and tapered columns. Front windows are capped by a stylized keystone design. Entry doors are plate glass and copper. Both the cornice and the belt course are dentiled. Second floor windows have brick labels. The first floor window area on the east side is slightly bowed.

STATEMENT OF SIGNIFICANCE

The Bank of Bisbee was founded by W.H. Brophy, J.S. Douglas, and M.J. Cunningham. Brophy arrived penniless in the U.S. in 1881 and became a wealthy merchant, banker, and rancher. Douglas was the son of Dr. James Douglas, general manager of the Phelps Dodge Company and prime architect of its tremendous success in mining. Young James developed the fabulous UVX mine at Jerome. Cunningham was raised by his aunt, the famous Nellie Cashman of Tombstone. In 1913 Douglas refused to allow the bank to join the federal reserve system and it did not until it was sold in the late 1930s. In the 1930s, after Brophy died. Douglas suddenly liquidated the bank simply because of his antipathy to the

Bisbee Block 4. Lots 48 & 49

Roosevelt administration and its fiscal policies. The building is now occupied by the Bank of Arizona. Famous labor lawyer William B. Cleary had his office here before the Bisbee Deportation.

PROPERTY NAME		
Masonic Temple		
LOCATION		CURRENT PHOTOGRAPH
Upper Main Street		
CITY/TOWN/VICINITY	COUNTY	
Bisbee	Cochise	F10.
OWNER		
Perfect Ashlar Lodge #12 F&A	\M	
OWNER'S ADDRESS		
Box 697		
Bisbee, AZ 85603		
FORM COMPLETED BY		
Marjorie H. Wilson		TEIT
ADDRESS		1, 1, 1, 1,
Arizona State Parks Board		
1688 West Adams		
Phoenix, AZ 85007		*
РНОТО ВУ	DATE	
Jan Stewart	1977	
VIEW		3.4
looking north		
PRESENT USE	ACREAGE	
Lodge		
STYLE OR CULTURAL PERIOD		
-		A STATE OF THE PARTY OF THE PAR
SIGNIFICANT DATES		11



5-23

PHYSICAL DESCRIPTION

1910

The two-story concrete building with brick facing has an applied cornice, cartouches, and an ornamental entry gate. The front elevation is arcaded. Lodge rooms are on the second floor of the keystone plan building. The ground floor was designed for shops.

STATEMENT OF SIGNIFICANCE


The Masonic Temple was designed by Bisbee architect Fred Hurst and constructed by Olson Contracting and Building Company. Buildings in this area were destroyed in the 1908 fire. The Temple was dedicated October 13, 1910.

VERBAL BOUNDARY DESCRIPTION

Lot on Copper Prince surf to a depth of 40' of a pt of Copper Prince Sur Pat Mine in Warren Mining District by M&B beg S 86Deg 18Min E 372.35' from NW cor #3 of Copper Prince S 9Deg 51Min W 84.09' S 84Deg 48Min E 59.24' N 81Deg 29Min E 35.13' N 18Deg 53½Min W 84.18' N 86Deg 18Min W 52.23' to beg Lot 108 Block P

CURRENT PHOTOGRAPH

PROPERTY NAME Jack Building LOCATION Subway & Main CITY/TOWN/VICINITY COUNTY Bisbee Cochise OWNER John Satre, Dave Draper, Wesley Cantrell OWNER'S ADDRESS Box 2662 Aspen, Colorado 81600 FORM COMPLETED BY Marjorie H. Wilson ADDRESS Arizona State Parks Board 1688 West Adams Phoenix, AZ 85007 PHOTO BY DATE Jan Stewart 1977 VIEW looking NW PRESENT USE ACREAGE Store STYLE OR CULTURAL PERIOD Commercial



C-13

PHYSICAL DESCRIPTION

SIGNIFICANT DATES

1909

The one-story brick commercial building has a recessed corner entry with double arches. The flat-roofed building houses several shops.

STATEMENT OF SIGNIFICANCE

James H. Jack built this building on the site of the Grand Hotel, which burned in the 1908 fire. Wells Fargo was one of the first occupants. Other shops were occupied by a plumber and tinsmith, a music store, and a broker. Jack built Arizona's first wireless telegraph station in nearby Lowell in 1909.

VERBAL BOUNDARY DESCRIPTION

Portion of Lots 1, 2, & 3 Blk 6 Bisbee Townsite beg at SW cor Lot 3 Blk 6 th N 58De 18Min E 1.7' to POB th N 27Deg 20Min 36Sec W 7.71' th N 27Deg 20Min 36Sec W 52' N 63De 43Min 20Sec E 89.81' S 29Deg 05Min E 3' S 13Deg 31Min W 68.14' S 58Deg 18Min W 45.44' to POB

Johnson Building LOCATION Upper Main Street CITY/TOWN/VICINITY Bisbee COUNTY COUNTY Cochise CWNER

Stanford H. & Camila K. Johnson

OWNER'S ADDRESS

Box 406 Aspen, CO 81611

FORM COMPLETED BY

Marjorie H. Wilson

ADDRESS

Arizona State Parks Board 1688 West Adams

Phoenix, AZ 85007

РНОТО ВУ

Jan Stewart

1977

DATE

AIÉM

looking NW

PRESENT USE ACREAGE

Health studio


STYLE OR CULTURAL PERIOD

Neo Classical Revival Influence

SIGNIFICANT DATES

1909

CURRENT PHOTOGRAPH



PHYSICAL DESCRIPTION

The two-story concrete building is faced with brick. The five-bay facade features a recessed balcony with french doors and a pediment. There are brackets under the four bowed windows and under the heavy cornice. The center entry has a dressed stone label. Shop entrys are recessed. There is a pressed metal ceiling.

STATEMENT OF SIGNIFICANCE

The building was constructed on the site of the Johnson Hotel which burned in the 1908 fire. It housed a variety of shops including a meat market, ice cream and candy maker photographer, shoe repairman, and dry cleaner. The building was constructed by day labor and not by a contractor.

VERBAL BOUNDARY DESCRIPTION

Bisbee PT of Lot 7 by M&B beg S 29Deg 46Min W 1.22' from NE cor of Lot 7 Blk 6 Bisbee Twns S 29Deg 46Min w 25.60' S 49Deg 03Min W 5' S 27Deg 33Min E 83.50' N 62Deg 23Min E 28.02' N 27Deg 33Min W 88.93' S 62Deg 11Min W .45' N 29Deg 47Min W 16.80' to beg all of Lot 8 Blk 6 all of Lot 3 Block 33

- SHEWAY STATES

PROPERTY NAM C-11 Costello Building II CURRENT PHOTOGRAPH LOCATION Upper Main Street CITY/TOWN/VICINITY COUNTY Bisbee Cochise OWNER Robert Lugo OWNER'S ADDRESS Box 340 Bisbee, AZ 85603 FORM COMPLETED BY Marjorie H. Wilson ADDRESS Arizona State Parks Board 1688 West Adams Phoenix, AZ 85007 PHOTO BY DATE VIEW PRESENT USE ACREAGE Music Store STYLE OR CULTURAL PERIOD Neo Classical Revival Influence SIGNIFICANT DATES

PHYSICAL DESCRIPTION

1909

The two-story brick and concrete building has a bracketed cornice. Second floor windows are arranged in groups of 3 and their exaggerated verticality is broken by a concrete belt course. Windows are slightly arched.

STATEMENT OF SIGNIFICANCE

The original building on this site was the Norton House, which burned in the 1908 fire. Martin Costello, a millionaire mining man from Tombstone, owned several commercial lots in Bisbee and rebuilt on them immediately after the fire.

VERBAL BOUNDARY DESCRIPTION

Bisbee Lots-1, 2, 3, 4, 5 a pt of Lot 7 and a pt of B1k 6 by M&B beg at SE cor of Lot 7 N 61Deg 24Min E 2.69' N 27Deg 33Min W 108.37' S 62Deg 11Min W 4.33' S 29Deg 47Min E 19.30' N 62Deg 11Min E 45' S 27Deg 33Min E 88.93' to beg less a por by M&B beg N 58Deg 18Min w 1.7' and N 27Deg 20Min 36Sec W 7.71' of SW cor of Lot 3 n 27Deg 20Min W 52' N 63Deg 43Min 20Sec E 89.81' S 29Deg 05Min E 3' S 13Deg 31Min W 68.14' S 58Deg 18Min W 45.44' to beg

PROPERTY NAME Fair Store

LOCATION

Main Street

CITY/TOWN/VICINITY

Bisbee

Cochise

COUNTY

OMNER

Bisbee Restoration Assn. & Historical Society OWNER'S ADDRESS

P.O. Box 30

Bisbee, AZ 85603

FORM COMPLETED BY

Mariorie H. Wilson

ADDRESS

Arizona State Parks Board 1688 West Adams

Phoenix, AZ 85007

PHOTO RY

DATE

Jan Stewart

1977

VIEW

looking NW

PRESENT USE

ACREAGE


museum

STYLE OR GULTURAL PERIOD

Neo Classical Revival Influence

SIGNIFICANT DATES

1907-1909



PHYSICAL DESCRIPTION

The three-story brick building has a basement, a flat roof with low pediment, and a three-bay facade with recessed entry. The arched balcony on the 3rd floor has french doors with fanlight and a wrought iron railing. Twin concave semicircular shelf motifs top the second floor windows. Second and third floor bays are divided by pilasters. Horizontality is provided by decorative belt courses and a frieze. The cornice has bee removed. The rectangular plan building is 36'x 70'. The 1909 glass brick sidewalk remains

STATEMENT OF SIGNIFICANCE

The original 1907 Fair Store on this site was almost entirely destroyed by fire in 1908. Remaining walls and foundation were incorporated into the 1908 building. The bricks were selected to match the Heninger-Johnson Building next door. Contractors Olsen and Mott completed the building for \$20,000 for owner Martin Costello. Frankenberg Brothers and Newman of Cincinnati operated a women's clothing store in this build ing, as they had in the 1907 building. Newman was a brother-in-law of the Frankenberg The partners also owned a department store in Tombstone. Local architect, Fred Hurst, designed the reconstructed facade. The original building was designed by El Paso arch tect Henry Tros

Bisbee Block 4. Lots 31 & 32

and the second second

PROPERTY NAME Henninger-Johnson Building & Costello Bldg. I LOCATION Main Street CITY/TOWN/VICINITY COUNTY Bisbee Cochise MNEK Edwin J. & <u>Myrtle M. Smart</u> Edward Ro.io OWNER'S ADDRESS Box 799 Box 1591 Aspen. CO 81611 Bisbee, AZ 85603 FORM COMPLETED BY Marjorie H. Wilson **ADDRESS** Arizona State Parks Board 1688 West Adams Phoenix, AZ 85007 PHOTO BY DATE Jan Stewart 1977 VIEW looking NW PRESENT USE ACREAGE Commercial STYLE OR CULTURAL PERIOD Sullivanesque Influence SIGNIFICANT DATES



5-18

PHYSICAL DESCRIPTION

1907

The adjacent three-story buildings have some unity of style and materials. The bricks came from St. Louis and were the first hydraulic pressed bricks to be used in the territory. The Henninger-Johnson (or Maze) Building has a three bay facade with a heavy cornice, small pediments, arched central windows, and some Sullivanesque elements. The ground floor has plate glass show windows and recessed entrys. The Costello Building has a flat roof. The Henninger-Johnson Building roof is flat in front and gabled in the rear. There are light wells on the east and west sides.


STATEMENT OF SIGNIFICANCE

The buildings were designed by Henry Trost of El Paso. The Costello Building I was intended for use by Frankenberg Borthers and Newman, who owned the Fair Store on the west. The Henninger-Johnson Building housed the Maze Bar, offices, and lodge rooms.

VERBAL BOUNDARY DESCRIPTION

Block 4 Lots 33, 34, 35, 36

Miners & Merchants Bank LOCATION Main Street CITY/TOWN/VICINITY COUNTY Bisbee Cochise OWNER First National Bank of Arizona OWNER'S ADDRESS Department 917 First National Bank Plaza Phoenix, AZ 85003 FORM COMPLETED BY Marjorie H. Wilson ADDRESS Arizona State Parks Board 1688 West Adams Phoenix, AZ 85007 PHOTO BY DATE Jan Stewart 1977 VIEW looking NW PRESENT USE ACREAGE Bank STYLE OR CULTURAL PERIOD Neo-Classical Revival Influence SIGNIFICANT DATES 1904 & 1906



5-26

PHYSICAL DESCRIPTION

The original building had a dentiled pediment supported by four Ionic columns. That facade has been replaced by a dentiled entablature supported by two Corinthian columns. The two-story brick Bisbee Drug Building to the west is now part of the bank. The saloon building on the 22-foot lot between the two buildings was removed and the original bank was expanded into that space sometime before 1930.

STATEMENT OF SIGNIFICANCE

The Miners and Merchants Bank was founded by two of Bisbee's most prominent citizens, Lem Shattuck and Joe Muheim. The bank opened July 30, 1902 in quarters shared with jeweler, C.M. Henkel on the south side of Main Street and moved into the present location when the building was completed in 1904 on a lot purchased from Otto W. Geisenhofer. The Waldorf Boardinghouse on the site was removed. On February 3, 1956, the Miners & Merchants Bank merged with the First National Bank of Arizona.

VERBAL BOUNDARY DESCRIPTION

Bisbee Block 4, Lots 43, 44 & 45

PROPERTY NAME C-9 **Brophy Main Street Building** CURRENT PHOTOGRAPH LOCATION Main Street CITY/TOWN/VICINITY COUNTY Bisbee Cochise OWNER Eunice Roberts Minnie Robert L. Johnson OWNER'S ADDRESS Box BC Box 47 Bisbee, AZ 85603 Bisbee, AZ 85603 FORM COMPLETED BY Marjorie H. Wilson ADDRESS Arizona State Parks Board 1688 West Adams Phoenix, AZ 85007 PHOTO BY DATE 1977 Jan Stewart VIEW looking NW PRESENT USE ACREAGE Commercial STYLE OR CULTURAL PERIOD Commercial SIGNIFICANT DATES 1910

PHYSICAL DESCRIPTION

The one-story rectangular plan building houses two stores, each with a recessed entry. The building has a flat roof and a low parapet.

STATEMENT OF SIGNIFICANCE

The building was designed by local architect Fred Hurst and constructed by Olson Contracting Company. It was designed to match the new Royal Theatre to the west. Previou buildings on these lots were burned by an arsonist in 1910. The Brophy Building replaces the English Kitchen, which, until the fire, was the oldest restaurant in Bisbee. The west half of the store was immediately occupied by Robert Sasse, local candy and ice cream maker, who liked the location next to the new theatre. The East half was leased by C.M. Henkel, longtime Bisbee jeweler.

VERBAL BOUNDARY DESCRIPTION

Bisbee Block 4
All of Lot 38 and West half of Lot 39

PROPERTY NAME Royal Theatre LOCATION CURRENT PHOTOGRAPH Main Street CITY/TOWN/VICINITY COUNTY Bisbee Cochise OWNER Harold O. Johnson, Trustee
OWNER'S ADDRESS 5841 East 9th Tucson, AZ 85711 FORM COMPLETED BY Marjorie H. Wilson ADDRESS Arizona State Parks Board 1688 West Adams Phoenix, AZ 85007 PHOTO BY DATE Jan Stewart 1977 VIEW looking NE PRESENT USE ACREAGE STYLE OR CULTURAL PERIOD Commercial SIGNIFICANT DATES 1910



C-20

PHYSICAL DESCRIPTION

The one-story brick building has a recessed entry and a marquee. The flat roof has a slight parapet. The brick was selected to match that of the Brophy Building next door, which was built at the same time.


STATEMENT OF SIGNIFICANCE

The original building on this site burned in 1910 because of arson in the English Kitchen next door. The theater was designed by local architect Fred Hurst and built by contractor John R. Bryan.

VERBAL BOUNDARY DESCRIPTION

Bisbee Block 4 Lot 37

LUZOIVI SIMIL	1 113 1	
PROPERTY NAME		
BPOE Building		
LOCATION		
Main Street		
CITY/TOWN/VICINITY	COUNTY	7
Bisbee	Cochise	
OWNER		
Bushmasters Club of Bisbee		
OWNER'S ADDRESS		
Box 247 Bisbee, AZ 85603		
FORM COMPLETED BY		
Marjorie H. Wilson		
ADDRESS		
Arizona State Parks Board 1688 West Adams Phoenix, AZ 85007		
РНОТО ВУ		DATE
Jan Stewart		1977
VIEW looking north		
PRESENT USE		ACREAGE
club		



5-1

PHYSICAL DESCRIPTION

SIGNIFICANT DATES

1910

STYLE OR CULTURAL PERIOD

Neo Classical Revival Influence

The two-story brick and concrete building with basement has a recessed entry supported by exaggerated consoles. The second floor facade has a bracketed cornice and arched windows and french doors. The cartouches shown in the photo have recently been removed. There is a low brick parapet in front and brick pilasters on the east side of the building.

STATEMENT OF SIGNIFICANCE

The original lodge on this site was built in 1906 and burned in the big fire of 1908. The present building was designed by local architect F.C. Hurst and constructed by James & Phillips, Contractors at a cost of \$20,000.

WERBAL BOUNDARY DESCRIPTION
Bisbee all of Lot 4 Blk 33 All Lot 58 Pt of Lots 21,22 Blk 6
& all of Unnumbered Lot nwly of Lot 4 Blk 33 by M&B Beg S 28Deg 14Min E 10.95' from NW cor of Lot 8 Blk 6 Bisbee Twns S 62Deg 15Min W 41' N 28Deg 14Min W 37' N 62Deg 15Min E 41' S 28Deg 14Min E 37' to Beg; (k) on Copper Prince near Blk 33 Surf to a depth of 40' of a pt of Copper Prince Survey #285 Pat Mine in Warren Mng Dist by M&B Beg S 27Deg 11Min E 55.46' from NW Cor of Lot 4 Blk 33 Bisbee Twns S 27Deg 11Min E 7.1' N 62Deg 49Min E 12.27' N 86Deg 20Min W 12.59' to Beg; cntr pt of Lot 21 Drainageway by M&B Beg S 54Deg 46Min W 6.68' from SE Cor of Lot 10 Blk 6 Bisbee Twns S 65Deg 05Min E 4.88' S 82Deg 09 Min E 3.50' S 54Deg 46Min W 43' N 28Deg 14Min W 7' N 54Deg 46Min E 37.23' to Beg

PROPERTY NAME			C-3
Antlers Building			
LOCATION		CURRENT PHOTOGRAPH	
Main Street			- may general distributed
CITY/TOWN/VICINITY	COUNTY		
Bisbee	Cochise		
OWNER			NU -
Don & Maxine Fry OWNER'S ADDRESS	Charles F. Roberts		
1	and the second s	a marie	
Box 1185	Drawer CR		
Bisbee, AZ 85603	Bisbee, AZ 85603		

FORM COMPLETED BY			
Marjorie H. Wilson			
Address			
Arizona State Parks Board			
1688 West Adams			
Phoenix, AZ 85007			- marine
PHOTO BY	DATE		·
Jan Stewart	1977		
VIEW			
looking NW			***
PRESENT USE	ACREAGE		
Commercial			
STYLE OR CULTURAL PERIOD			
Commercial			
SIGNIFICANT DATES		1	
1006		 Contract Contract Contract	

PHYSICAL DESCRIPTION

The two-story brick building has a dentiled cornice with pressed metal tiles. The low parapet of the flat-roofed building has decorative brick trim. Second-floor windows have brick frames with a stylized leaf medallion above. The first floor has two shops with recessed entrys set off by pilasters.

STATEMENT OF SIGNIFICANCE

The Antlers Building was designed by local architect Fred Hurst and was built on the site of St. Elmo's Saloon. The building has housed druggists, jewelers, brokers, and a cafe.

VERBAL BOUNDARY DESCRIPTION

Bisbee Block 4 Lots 46 & 47

PROPERTY NAME			5-8
Citizens Bank & Trust			3 0
LOCATION		CURRENT PHOTOGRAPH	
Main Street	<u> </u>		7. T. S.
CITY/TOWN/VICINITY	COUNTY		***************************************
Bisbee	Cochise		
OWNER			•
Dave I. Jovanovich et al & D	arinka Jovanovich		
OWNER'S ADDRESS			
4038 Euclid Avenue			
San Diego, California 92105			
			T
FORM COMPLETED BY		Anne	
Marjorie H. Wilson			
ADDRESS			
Arizona State Parks Board			
1688 West Adams			
Phoenix, AZ 85007			**
РНОТО ВУ	DATE		☑.
Jan Stewart	1977		
VIEW			
looking NW			
PRESENT USE	ACREAGE	No.	
commercial		Anna A	
STYLE OR CULTURAL PERIOD			
Sullivanesque Influence			
SIGNIFICANT DATES		11	

PHYSICAL DESCRIPTION

1910

The one-story concrete block building also has a concrete roof and floor. The facade features a large arch over a recessed entry, three cartouches, and granite trim. The central cartouche holds a flagpole.


STATEMENT OF SIGNIFICANCE

The Citizens Bank & Trust was originally (1906) located at Brewery Avenue and Naco Road. While waiting for this building to be completed in 1910, the bank occupied the temporarily vacant First National Bank on Main Street. The new Citizens Bank & Trust building was designed by El Paso architect, Henry Trost and cost \$18,000 to construct. The lot was purchased from William Brophy.

VERBAL BOUNDARY DESCRIPTION Bisbee El2' of Lot 39 and 1N W10' of Lot 40 by M&B Beg N 83De 25Min W14' from SE cor of Lot 40 Blk 4 Bisbee Twns N83Deg 25Min W 22' N 06Deg 35Min E t NW cor Lot 40 S 77Deg 49Min E 22.14' S 06Deg 35Min W 83.71' to beg

PROPERTY NAME Bisbee Exchange LOCATION Upper Main Street CITY/TOWN/VICINITY COUNTY Bisbee Cochise OWNER Faith Fellowship Inc. OWNER'S ADDRESS OK Street Bisbee, AZ 85603 FORM COMPLETED BY Marjorie H. Wilson ADDRESS Arizona State Parks Board 1688 West Adams Phoenix, AZ 85007 PHOTO BY DATE Jan Stewart 1977 VIEW looking NE PRESENT USE ACREAGE Commercial STYLE OR CULTURAL PERIOD Classical Revival Influence SIGNIFICANT DATES





Probably 1910 PHYSICAL DESCRIPTION

The three-story brick building has a three-bay facade and recessed entry. The first and second story floors are concrete and the third level floor is wood. The first floor has iron columns and the other two have wood posts. Center windows at the third level are arched. The second floor has small square 12-light windows. Four cartouches decorate the first belt course. The cornice is plain and topped by a low parapet with medallions. Brick pilasters divide the bays.

STATEMENT OF SIGNIFICANCE

The building was constructed after the 1908 fire and was originally for auto sales.

VERBAL BOUNDARY DESCRIPTION

Bisbee Block 33 Lot 5

CURRENT PHOTOGRAPH

PROPERTY NAME Angius Building LOCATION Main Street CITY/TOWN/VICINITY COUNTY Bisbee Cochise OWNER Danitza Angius & Ernest Beyer, Trustees OWNER'S ADDRESS c/o First National Bank of AZ Trust Dept. Box 3009 Tucson, AZ 85702 FORM COMPLETED BY Marjorie H. Wilson ADDRESS Arizona State Parks Board 1688 West Adams Phoenix, AZ 85007 PHOTO BY DATE Jan Stewart 1977 VTEW looking SE PRESENT USE ACREAGE Department Store STYLE OR CULTURAL PERIOD Commercial with Neo Classical Detail SIGNIFICANT DATES 1909



PHYSICAL DESCRIPTION

The two-story brick store building with basement is now a J.C. Penney Company store. The facade has an angled parapet, applied consoles and cartouche and iron posts at the recessed entry.

STATEMENT OF SIGNIFICANCE


The site has been owned by the Angius family since the early days of Bisbee. The previous building on this site, the Angius Hotel, was destroyed by fire in 1908.

VERBAL BOUNDARY DESCRIPTION

Bisbee Block 4 Lots 25, 26 & 27

Bi-2

PROPERTY NAME Loretto Academy LOCATION Oak Avenue CITY/TOWN/VICINITY COUNTY Bisbee Cochise OWNER Diocese of Tucson OWNER'S ADDRESS 192 South Stone Avenue Box 31 Tucson, AZ 85702 FORM COMPLETED BY Marjorie H. Wilson **ADDRESS** Arizona State Parks Board 1688 West Adams Phoenix, AZ 85007 PHOTO BY DATE Jan Stewart 1977 VIEW looking NE PRESENT USE ACREAGE School 3 STYLE OR CULTURAL PERIOD Mission Revival SIGNIFICANT DATES 1907



PHYSICAL DESCRIPTION


The two-story brick school has a curvilinear gable and a hipped roof. First floor windows and doorways are arched. The rectangular plan building has a full basement and is 46'x 82'. The basement contains kitchen, dining rooms, and pantry. The first floor with its transecting halls contains classrooms and public rooms. The second floor was designed for dormitories, infirmary, baths, art studio, and chapel.

STATEMENT OF SIGNIFICANCE

The school was designed by prominent architect Henry Trost of Tucson and El Paso. Ground for the school was donated by Thomas Higgins and the building cost \$20,000. The school was under the jurisdiction of the Sisters of Loretto until recently, when the declining economy of Bisbee led to its closing. The building is now occupied by the Sisters of Charity and used for parish functions.

VERBAL BOUNDARY DESCRIPTION Lot on Aurora Surf to a depth of 40' of a pt of Aurora Sur #1387 Pat Mine in Warren Mng Dist by M&B Beg N27Deg 42Min E248.84' from SW cor #5 of Aurora N27Deg 42Min E169.77' S61Deg 27Min E183.26' S17Deg 29Min W132.51' N72Deg 18Min W209.96' to Beg being St Patricks Convent & School Lot 22 Blk Q '6970 sq ft Exempt. See Parcel 103-61-267A for taxable

PROPERTY NAME St. Patrick's Catholic Church Oak Avenue CITY/TOWN/VICINITY COUNTY Bisbee Cochise OWNER Diocese of Tucson OWNER'S ADDRESS 192 South Stone Avenue Box 31 Tucson, AZ 85707 FORM COMPLETED BY Marjorie H. Wilson **ADDRESS** Arizona State Parks Board 1688 West Adams Phoenix, AZ 85007 PHOTO BY DATE Jan Stewart 1977 VIEW looking NE PRESENT USE ACREAGE church STYLE OR CULTURAL PERIOD Gothic Revival SIGNIFICANT DATES 1916



S-31

PHYSICAL DESCRIPTION

The brick Gothic Revival church is constructed on a cruciform plan with side aisles and a central nave. Stained glass windows have pointed arches. Sides are supported by buttresses.

STATEMENT OF SIGNIFICANCE

Ground was broken in September of 1915 and much of the work was done by volunteers. Architect Albert Martin of Los Angeles designed the building after St. Begh's in Whitehaven an Irish district in England.

#1387 Pat Mine in Warren Mng Dist by M&B beg N 27Deg 42Min E 248.84' from SW Cor #5 of Aurora th S 72Deg 18Mine 209.96' to true POB N 17Deg 29Min e 132.51' S 66Deg 44Min E 113.60' S 7Deg 44Min W 104.50' S 72Deg 18Min W 22.90' S 68Deg 10Min W 8.50' N 72Deg

PROPERTY NAME			B1-5	<i>S</i> -
Cochise County Courthouse			B1-3	Annual to the Manual Committee
LOCATION				
Oak Avenue				
CITY/TOWN/VICINITY	COUNTY		k	
Bisbee		Cochise		
OWNER			in the same of the	
Cochise County Board of Su	upervisor	`S	A LA RES	
OWNER'S ADDRESS				
Box 225 Bisbee, AZ 85603				41
FORM COMPLETED BY				
Marjorie H. Wilson				ir figur T ara
ADDRESS				
Arizona State Parks Board 1688 West Admas Phoenix, AZ 85007				
РНОТО ВУ		DATE		
Jan Stewart		1977		Andrew Comments
VIEW				
looking SW		·		
PRESENT USE		ACREAGE		
Courthouse				
STYLE OR CULTURAL PERIOD				
Art deco				
SIGNIFICANT DATES				
1 1931			 	

PHYSICAL DESCRIPTION


The concrete courthouse is decorated with a relief of stylized cacti by WPA artists. The copper doors have matching stylized figures of Justice. There are geometric art deco exterior lamps and a tympanum with a stylized cactus figure topped by reliefs of miners. The roof is copper.

STATEMENT OF SIGNIFICANCE

The courthouse was designed by prominent Tucson architect Roy Place, who also designed the National Register Pima County Courthouse. The county seat had formerly been in Tombstone. Land for the new courthouse was donated by the mining company. Governor G.W.P. Hunt was the keynote speaker at the dedication in August of 1931. The "Iron Man" statue in front is a monument to Bisbee miners by Scottsdale sculptor Philip Sanderson. It was dedicated in 1935 by Arizona Congresswoman Isabella Greenway.

VERBAL BOUNDARY DESCRIPTION Courthouse Lot on Aurora Surface to a depth of 40' of Aurora Survey #1387 Pat Mine in Warren Mining Dist by M&B Beg S 38Deg OOMin V/325' from NVCor (#1) of Molvina Sur #959 S 42Deg OOMin W 84' S 44Deg OOMin W 250'N 68Deg OOMin W 192' N 20Deg OOMin E 152' S 69Deg OOMin E122' N 71Deg OOMin E 243' S 57Deg O5Min E 14.60' to Beg Lot 47; Blk Q

PROPERTY NAME Brewery Avenue Hotel LOCATION Brewery Avenue CITY/TOWN/VICINITY COUNTY Bisbee Cochise OWNER Edwin J. & Myrtle M. Smart OWNER'S ADDRESS Drawer V Bisbee, AZ 85603 FORM COMPLETED BY Marjorie H. Wilson ADDRESS Arizona State Parks Board 1688 West Adams Phoenix, AZ 85007 PHOTO BY DATE Jan Stewart 1977 VIEW looking SW PRESENT USE ACREAGE commercial STYLE OR CULTURAL PERIOD Second Renaissance Revival Influence SIGNIFICANT DATES



C-8

PHYSICAL DESCRIPTION

1904

The three-story hotel bilding has a roughly L-shaped plan and is built on an irregular lot. Second and third floor front windows have dressed stone lids and lugsills. Stone belt courses separate the floors. Side windows are arched and shuttered. The ground floor has a pressed metal ceiling and a concrete floor. The side cornice is dentiled.

STATEMENT OF SIGNIFICANCE

Historical information, including the original name of the building, is not available yet.

VERBAL BOUNDARY DESCRIPTION

Bisbee Block 3, Lot 4

PROPERTY NAME		
Bisbee Cleaners		
LOCATION Brewery Avenue		
CITY/TOWN/VICINITY	COUNTY	Y
Bisbee	1 '	Cochise
OWNER		
Betty Timson		
OWNER'S ADDRESS		
21670 Encina Road Topanga, CA 90290		
FORM COMPLETED BY Marjorie H. Wilson		
ADDRESS		
Arizona State Parks Board 1688 West Adams Phoenix, AZ 85007		
РНОТО ВУ		DATE
Jan Stewart		19 7 7
VIEW		
looking SW PRESENT USE		
PRESENT USE		ACREAGE
Shop		
STYLE OR CULTURAL PERIOD		·
Commercial		
SIGNIFICANT DATES		

CURRENT PHOTOGRAPH



C-4

PHYSICAL DESCRIPTION

1939

The one-story gypsum-block commercial building was constructed for use by a dry cleaner. The flat-roofed building has a low crenellated parapet with panel and a three-bay facade.


STATEMENT OF SIGNIFICANCE

The building style, scale, and material contribute to the district.

VERBAL BOUNDARY DESCRIPTION

Bisbee Block 3 Lot 5

PROPERTY NAME Miners Hotel LOCATION CURRENT PHOTOGRAPH Brewery Avenue CITY/TOWN/VICINITY COUNTY Bisbee Cochise Toni Sodersten & Sigmund Krauthamer OWNER'S ADDRESS Box 561 Bisbee, AZ 85603 FORM COMPLETED BY Marjorie H. Wilson ADDRESS Arizona State Parks Board 1688 West Adams Phoenix, AZ 85007 PHOTO BY DATE Jan Stewart 1977 VIEW looking SW PRESENT USE ACREAGE Apartments & Shop STYLE OR CULTURAL PERIOD



C-17

PHYSICAL DESCRIPTION

Commercial
SIGNIFICANT DATES

1905

The three-story brick hotel has a flat roof with a low parapet and a heavy plain cornice. A dentiled belt course and two medallions separate the second and third floor windows. Side windows have elliptical arches. Front windows have multipaned top lights. The ground floor facade features a recessed shop entry and a side entrance to the upstairs hotel.

STATEMENT OF SIGNIFICANCE

The Miners Hotel contributes to the district in style, scale, setback, and materials. The building originally had furnished rooms on the third floor and a furniture store on the other two floors.

VERBAL BOUNDARY DESCRIPTION

Bisbee Block 3 Lot 21

PROPERTY NAME Medigovich Building I LOCATION Brewery Avenue CITY/TOWN/VICINITY COUNTY Bisbee Cochise OWNER Cactus Canyon Equity Trust OWNER'S ADDRESS 6008 South College Avenue Tempe, AZ 85283 FORM COMPLETED BY Marjorie H. Wilson ADDRESS Arizona State Parks Board 1688 West Adams Phoenix, AZ 85007 PHOTO BY DATE 1978 George R. Adams VIEW looking west PRESENT USE ACREAGE Commercial STYLE OR CULTURAL PERIOD Neo Classical Revival Influence SIGNIFICANT DATES

5-24

CURRENT PHOTOGRAPH



PHYSICAL DESCRIPTION

1902

The two-story brick building has a dentiled and bracketed cornice with finialed pilasters at either end and a pediment. Second floor windows have elliptical arches. The lower half of the upstairs doorway has been bricked over. The first floor entry has double doors and a recessed entry.

STATEMENT OF SIGNIFICANCE

V.G. Medigovich was an early and prominent Bisbee merchant. The building has served a variety of commercial purposes and is still in use.

VERBAL BOUNDARY DESCRIPTION

Bisbee Block 3 Northern portion of Lot 1

PROPERTY NAME

Medigovich Building II

LOCATION

Brewery Avenue

CITY/TOWN/VICINITY

COUNTY Bisbee

OWNER

Robert L. & Joan P. Oordt

OWNER'S ADDRESS

Box 287

Bisbee, AZ 85603

FORM COMPLETED BY

Marjorie H. Wilson

ADDRESS

Arizona State Parks Board

1688 West Adams

Phoenix, AZ 85007

PHOTO BY

DATE

George R. Adams

1978

Cochise

VIEW

looking NW

PRESENT USE

ACREAGE

Commercial

STYLE OR CULTURAL PERIOD

Neo Classical Revival Influence

SIGNIFICANT DATES

1906

CURRENT PHOTOGRAPH



PHYSICAL DESCRIPTION

The two-story brick corner building is slightly lower than the first Medigovich building but has a matching cornice. Second floor windows have elliptical concrete lintels. The first floor has three shops.

STATEMENT OF SIGNIFICANCE

The Citizens Bank & Trust occupied the corner shop from 1906 until 1910. The north portion of the second floor was a lodge hall used by the F.O.E. and other groups for many years. Other upstairs rooms were used for professional offices. The ground floor was occupied by a variety of businesses through the years, including Western Union, Bisbee Fuel and Feed, a lunchroom, barbers, druggists, and grocers.

VERBAL BOUNDARY DESCRIPTION

Bisbee Block 3 Southern portion of Lot 1

PROPERTY NAME Muheim Block LOCATION Brewery Avenue CITY/TOWN/VICINITY COUNTY Bisbee Cochise OWNER Richard Hart OWNER'S ADDRESS Drawer CO Bisbee, AZ 85603 FORM COMPLETED BY Marjorie H. Wilson ADDRESS Arizona State Parks Board 1688 West Adams Phoenix, AZ 85007 PHOTO BY DATE Jan Stewart 1977 VIEW looking NE PRESENT USE ACREAGE none STYLE OR CULTURAL PERIOD Victorian Melange with Neo Classical Influ. SIGNIFICANT DATES



5-27

PHYSICAL DESCRIPTION

1905

The two-story brick building has a full basement and a steel frame. Exterior ornamentation includes belt courses, corbeled cornice, oriel window with balustrade, entry columns and pediment, arched windows and doors with alternating stone and brick surrounds, stone lugsills, decorative fanlights, and a small labeled parapet. The interior retains the original ornate gas fixtures and the zinc ceiling.

STATEMENT OF SIGNIFICANCE

The Muheim Block was built to house the Bisbee Stock Exchange and also contained a saloon, offices, lodgings, and the Edelweiss Cafe. The Western Union offices were here until 1910 and local architect Fred Hurst had his office in the building. In the 1920s, it became the Arizona Hotel. The building has been vacant for several years but the present owner hopes to restore it for commercial use.

VERBAL BOUNDARY DESCRIPTION

Bisbee Block 2, Lots 10, 11

PROPERTY NAME C-21 Silver King Hotel LOCATION Brewery Avenue CITY/TOWN/VICINITY COUNTY Bisbee Cochise OWNER Edward J. Abodeely OWNER'S ADDRESS John & Danielle Chalikian Fisher's Alley New Hope, PA 18938 FORM COMPLETED BY Marjorie H. Wilson ADDRESS Arizona State Parks Board 1688 West Adams Phoenix, AZ 85007 PHOTO BY DATE Jan Stewart 1977 VIEW looking SE PRESENT USE ACREAGE Apartments STYLE OR CULTURAL PERIOD Classical Revival Influence SIGNIFICANT DATES 1907 or 1908

PHYSICAL DESCRIPTION

The three-story flat roofed brick hotel has one ground floor shop space. The side entrance to the hotel is arched with a fan light over the double doors. There is a heavy plain cornice and decoration is minimal.

STATEMENT OF SIGNIFICANCE

The Silver King Hotel is typical of the commercial buildings in Brewery Gulch. The hotel is on the site of the old Colorado Lodgings.

VERBAL BOUNDARY DESCRIPTION

Bisbee Block 2 Lot 21

		كالمناقل والمراوي والمناوي وال	
PROPERTY NAME			6 10
Postal Telegraph Building			C-19
LOCATION	1	CURRENT PHOTOGRAPH	
Howell Avenue			•
CITY/TOWN/VICINITY	COUNTY		•
Bisbee	Cochise		
OWNER			
Richard A. & Virginia A. H	art		
OWNER'S ADDRESS			,
Duavion CO		ple	
Drawer CQ Bisbee, AZ 85603			
Bisbee, AZ 03003		101/2	
FORM COMPLETED BY			
Marjorie H. Wilson			
ADDRESS			
Arizona State Parks Board			
1688 West Adams			
Phoenix, AZ 85007			
РНОТО ВУ	DATE		
VIEW		- 1	
PRESENT USE	ACREAGE	1	
Commercial			
STYLE OR CULTURAL PERIOD		┨	
		l l	
Commercial SIGNIFICANT DATES		╣	
1906		}	

PHYSICAL DESCRIPTION

The two-story Postal Telegraph Building is adjacent to the Copper Queen Hotel and has a pressed brick facade. A 30 foot two-story addition was built in the rear in 1910.

STATEMENT OF SIGNIFICANCE

The building was constructed to house the postal telegraph office and various professional offices. E.E. Ellinwood, Counsel for Phelps Dodge had an office there. After the 1910 addition, Walter Douglas, general manager of Phelps Dodge, occupied the offices on the first floor.

VERBAL BOUNDARY DESCRIPTION

Bisbee Block 3 Lot 33 and portion of Copper Jack

PROPERTY NAME YWCA LOCATION Howell Avenue CITY/TOWN/VICINITY COUNTY Bisbee Cochise OWNER Phelps Dodge Corporation WOWNER'S ADDRESS Copper Queen Branch Bisbee, AZ 85603 FORM COMPLETED BY Mariorie H. Wilson ADDRESS Arizona State Parks Board 1688 West Adams Phoenix, AZ 85007 PHOTO BY DATE Jan Stewart 1977 VIEW looking east PRESENT USE ACREAGE YWCA STYLE OR CULTURAL PERIOD Colonial Revival Influence SIGNIFICANT DATES 1915



5-35

PHYSICAL DESCRIPTION

The four-story brick and concrete building has a full basement and is built on a rectangular plan. The fourth floor was added in 1918. The front elevation has a dentiled cornice. Horizontality is created by belt courses and by detached columns and marquee at the ground floor level. Main focus of the facade is on the central window panel at the second and third floor levels.

STATEMENT OF SIGNIFICANCE

The Bisbee YWCA opened in the old Douglas house just south of this location in June of 1908. The present building was built in 1915 with an endowment by Grace Dodge and dedicated on November 21 of that year as the Grace Dodge Memorial Home of the YWCA.

VERBAL BOUNDARY DESCRIPTION

Bisbee Block 4, Lots 8 & 9

ARIZONA STATE HISTORIC PROPERTY NAME

PROPERTY NAME				
Covenant Presbyterian Chur	rch			5-14
LOCATION Howell Avenue		· ·	· The task	
CITY/TOWN/VICINITY	COUNTY	4		1
Bisbee	Cochise	17.53	A	′ ′
OWNER	:			
Covenant Presbyterian Chu	rch			•
OWNER'S ADDRESS				
Drawer CH				
Bisbee, AZ 85603				
FORM COMPLETED BY			A	
Marjorie H. Wilson			In A	
ADDRESS				
Arizona State Parks Board				All De la Contraction de la Co
1688 West Adams				
Phoenix, AZ 85007				1
РНОТО ВУ	DATE			
Jan Stewart	19	77		Activities the same
VIEW				
looking NW				
PRESENT USE	ACREAGE		> .	
church				
STYLE OR CULTURAL PERIOD			. /	
N. European Gothic Revival	Influence			1
SIGNIFICANT DATES				
1903-04				·

PHYSICAL DESCRIPTION

The rectangular plan, slate-roofed, one-story brick building has lofts with hipped dormers. The hexagonal steeple is also ventilated by dormers. The main roof is gabled and hipped but the entry is steeply gabled. Entry and clerestory windows have decorative brick labels. Corners of the buildings are reinforced with buttresses.

STATEMENT OF SIGNIFICANCE

Architects Parrich & Schroeder designed the building after research on Dutch Reformed Churches in the Netherlands.

VERBAL BOUNDARY DESCRIPTION

Bisbee Block 3, Lots 39, 40 and pontion of 37 & 38 and portion of Copper Jack.

PROPERTY NAME		
Copper Queen Hotel		
LOCATION		
Howell Avenue	,	
CITY/TOWN/VICINITY	COUNTY	
Bisbee	Cochise	
OWNER		
Richard Hart		-
OWNER'S ADDRESS		
Box CQ		
Bisbee, AZ 85603		
FORM COMPLETED BY		
Marjorie H. Wilson		[-
ADDRESS		
Arizona State Parks Board		
1688 West Adams		
Phoenix, AZ 85007		
PHOTO BY	DATE	
Jan Stewart	1977	
'IEW		3-
looking east PRESENT USE		
	ACREAGE	
hotel		
STYLE OR CULTURAL PERIOD		100
Italianate Influence		
SIGNIFICANT DATES		i iii
1898, 1905		



5-13

PHYSICAL DESCRIPTION


The hotel was originally arranged around a central courtyard. The four-story brick and stucco building was extensively remodeled in 1905. There are 44 rooms and two dining rooms. The plan is symmetrical with central porches on the first three floors. Red accents are the tiled roof, brick quoins, and brick window surrounds. The original glass and woodwork remain.

STATEMENT OF SIGNIFICANCE

The hotel was built by the Copper Queen Company (now Phelps Dodge) to accommodate distinguished visitors and visiting company executives for a cost of \$100,000.

VERBAL BOUNDARY DESCRIPTION Bisbee: Por of Lots 33,34,35,36,37&38 in blk 3 & Por of Copper Jack Lode Mining Claim beg at Cor #1 whence then NE Cor of Copper Prince Lode Mining Claim Bears S27Deg 43Min 40Sec W381. 62' thn N05Deg 00Min 40Sec E98.91' to Cor #2 thn N84Deg 07Min 50Sec W45.87' to Cor #3 th N05Deg 31Min 10Sec E54.95' to Cor #4 th S84Deg 28Min 50Sec E66.19' to Cor #5 thn S05Deg 11Min 10Sec E22.11' to Cor #6 th S85Deg 26Min 20Sec E99.61' to Cor #7 th S04Deg 44Min 50Sec W33.35' to Cor #8 thn S84Deg 07Min 50Sec E4.69' to Cor #9 th S05Deg 24Min 10Sec W101.94' to Cor #10 th N83Deg 55Min W128.50' to Cor #1 & POB .461AC

COUNTY
Cochise
DATE
1976
ACREAGE



PHYSICAL DESCRIPTION

The two-story concrete building has recessed entrys and plate glass show windows on the first floor. Second floor offices are marked by a continuous band of windows. The NW corner is sheared to create a panel for the store's name. Other corners are rounded.


STATEMENT OF SIGNIFICANCE

The Phelps Dodge Mercantile was the first major commission for contractor Del Webb, who later developed Sun City. The store closed in May of 1976 because of the closing of the mines. The original copper lighting fixtures are still in place and the building has not been substantially altered.

VERBAL BOUNDARY DESCRIPTION

Portion of Copper Jack, Copper Queen Plaza

PROPERTY NAME Copper Queen Hospital LOCATION Copper Queen Plaza CITY/TOWN/VICINITY COUNTY Bisbee Cochise OWNER Covenant Presbyterian Church OWNER'S ADDRESS Drawer CH Bisbee, AZ 85603 FORM COMPLETED BY Mariorie H. Wilson ADDRESS Arizona State Parks Board 1688 West Adams Phoenix, AZ 85007 PHOTO BY DATE Jan Stewart 1977 VIEW looking north PRESENT USE ACREAGE STYLE OR CULTURAL PERIOD



5-12

B: 40

PHYSICAL DESCRIPTION

SIGNIFICANT DATES

1914

The rectangular-plan two-story brick building has a flat roof, dentiled cornice, and concrete belt courses. Brick courses are elaborate but this does not show in the photo. The foundation is concrete and there is a concrete lintel over the entry.


STATEMENT OF SIGNIFICANCE

The original Copper Queen Dispensary was on the lot where the Bisbee Review now stands on Main Street. The Review Building was the second dispensary and this building is the third.

VERBAL BOUNDARY DESCRIPTION

Bisbee Block 4 Lots 3 & 4

PROPERTY NAME City Park LOCATION Taylor & Brewery CITY/TOWN/VICINITY COUNTY Bisbee Cochise OWNER City of Bisbee OWNER'S ADDRESS Bisbee, AZ 85603 FORM COMPLETED BY Marjorie H. Wilson ADDRESS Arizona State Parks Board 1688 West Adams Phoenix, AZ 85007 PHOTO BY DATE Jan Stewart 1977 VIEW bandshell ACREAGE PRESENT USE Park STYLE OR CULTURAL PERIOD



5-10

PHYSICAL DESCRIPTION

SIGNIFICANT DATES

1916

The small, irregularly shaped park is edged with decorative iron balustrades and lighted by street lamps cast by El Paso Foundry and Machine Company in a fleur-de-lis pattern.

STATEMENT OF SIGNIFICANCE

The space was originally a cemetery but this high location caused public health problems and the cemetery was moved in late 1914. Money for the park was raised by a variety of community projects. The park was dedicated May 21, 1916. Governor G.W.P. Hunt was the featured speaker and was presented with a silver service by the workingmen of the district.

VERBAL BOUNDARY DESCRIPTION

Bisbee Block 11, Lots 1 & 2

PROPERTY NAME Central School

LOCATION

Opera Drive

CITY/TOWN/VICINITY COUNTY

Bisbee Cochise

Bisbee School District #2

OWNER'S ADDRESS

Bisbee, Arizona 85603

FORM COMPLETED BY

Marjorie H. Wilson

ADDRESS

Arizona State Parks Board

1688 West Adams

Phoenix, AZ 85007

PHOTO BY DATE

Jan Stewart 1977

VIEW

looking NE

PRESENT USE ACREAGE


Schoo1

STYLE OR CULTURAL PERIOD

Italianate Influence

SIGNIFICANT DATES

1905



PHYSICAL DESCRIPTION

The two-story gypsum block building has a stone foundation and a full raised basement. The plan is symmetrical with a square Italianate belfry. Lumber for the school was shipped by schooner from Oregon to San Francisco and then by rail to Arizona.

STATEMENT OF SIGNIFICANCE


Central was the first Bisbee school constructed with money from a bond issue. The building was designed by local architect F.C. Hurst and constructed by contractors, Boston & Brown, for a cost of \$52,000. The site was formerly occupied by an 1893 adobe school.

VERBAL BOUNDARY DESCRIPTION

Bisbee Block 3, Lot 54 a

PROPERTY NAME YMCA LOCATION Opera Drive CITY/TOWN/VICINITY COUNTY Bisbee Cochise OWNER Phelps Dodge Corporation OWNER'S ADDRESS Copper Queen Branch Bisbee, AZ 85603 FORM COMPLETED BY Marjorie H. Wilson ADDRESS Arizona State Parks Board 1688 West Adams Phoenix, AZ 85007 PHOTO BY DATE Jan Stewart 1977 VTEW looking east PRESENT USE ACREAGE recreation center STYLE OR CULTURAL PERIOD <u>Italianate</u> SIGNIFICANT DATES 1903

ממאתחשם הששפטויה



5-34

PHYSICAL DESCRIPTION

The L-shaped three-story brick building has a full basement, hipped roof, bracketed cornice, and frieze. The building originally had a large entry porch with Tuscan columns and a winding staircase. This was replaced by a small two-story addition. Original windows have low arches and decorative upper panes.

STATEMENT OF SIGNIFICANCE

Originally constructed by the mining company as an employee gymnasium, the building became a YMCA center in 1906. It is now a community recreation center.

VERBAL BOUNDARY DESCRIPTION

Bisbee Block 3, Lots 43, 44 & 45 \ \ \

PROPERTY NAME	
Bisbee Improvement Company	
LOCATION	
Naco Road and OK Street	
CITY/TOWN/VICINITY	COUNTY
Bisbee Owner	Cochise
Phelps Dodge	
OWNER'S ADDRESS	
Copper Queen Branch	
Bisbee, AZ 85603	
BODY COLOR PERSON DV	
FORM COMPLETED BY Marjorie H. Wilson	
ADDRESS	
Arizona State Parks Board 1688 West Adams	
Phoenix, AZ 85007	
PHOTO BY	DATE
Jan Stewart	1977
	13//
VIEW	1.54
looking NW - B.I.Co. on the	LACREAGE
Commercial & Office	
STYLE OR CULTURAL PERIOD	
Commercial Block SIGNIFICANT DATES	
1905	
1 300	



PHYSICAL DESCRIPTION

The two-story commercial building is constructed of locally made concrete blocks and has a facade of cut stone. It shares a wall with the City Hall on the east and the Brophy Building on the North. The company occupied part of the first floor and leased the rest to L.B. Angius for a grocery store. The second floor was used for the telephone exchange and for doctors' offices.

STATEMENT OF SIGNIFICANCE

The Bisbee Improvement Company furnished the town with electric lights, power, telephones, and ice. Before 1905, its offices were in the Copper Queen Hotel. The building was designed by local architect F.C. Hurst. The company was one of several such services owned by investors from Grand Rapids. At one time, Walter Douglas was president and William Brophy was vice president of the Bisbee company.


VERBAL BOUNDARY DESCRIPTION

Block A Lots 4 & 5

TATE HISTORIC PROPERTY INVENTORY 5-9 RD. NACO Bi-225 COUNTY Cochise)3 son 'arks Board 5007 DATE 1977 ACREAGE L PERIOD fluence TION stone and concrete building has a small Italianate belfry and four asters. Second floor windows have keystone arches. The fire engine en bricked in and the first floor is now used for offices. NIFICANCE ty Hall was designed by local architect F.C. Hurst and originally housed ces (2nd floor) and fire department (1st floor). A new city hall has ted in Warren.

DESCRIPTION On Copper Jack Surf to a depth of 40' of a pt of Copper Jack line in Warren Mng Dist by M&B Beg N 89Deg 36Min 30Sec W 424.53' frm Cor #2 N 38Deg 40Min E42.55' N51Deg 20Min W 2' N 38Deg 40Min E 20.05' S 43Deg S 47Deg 32Min W 60' N 42Deg 28Min W 44' to Beg; City Hall

PROPERTY NAME Sheriff's Office & City Justice Court LOCATION Naco Road CITY/TOWN/VICINITY COUNTY Bisbee Cochise OWNER City of Bisbee OWNER'S ADDRESS 112 Naco Road Bisbee, AZ 85603 FORM COMPLETED BY Marjorie H. Wilson ADDRESS Arizona State Parks Board 1688 West Adams Phoenix, AZ 85007 PHOTO BY DATE Jan Stewart 1977 VIEW looking NE PRESENT USE ACREAGE Police station STYLE OR CULTURAL PERIOD Neo-Classical Revival Influence SIGNIFICANT DATES



5-32

PHYSICAL DESCRIPTION

c. 1918

The two-story building has a Classical Revival facade with four Ionic columns flanked by squared pilasters. The building has a three-bay facade, a dentiled cornice, and elliptical arches with keystone designs over the second floor windows.

STATEMENT OF SIGNIFICANCE

The police department now occupies the building that was originally used by the Sheriff and the City Justice Court.

VERBAL BOUNDARY DESCRIPTION

On Copper Jack Surf to a depth of 40' of a pt of Copper Jack sur #1047 Pat Mine in Warren Mining District by M&B beg N 88Deg 37Min 30Sec E 649.75' from cor #4 of Copper Jack S 46Deg 32Min E 40' N 46Deg 29Min 30Sec E 44' N 24Deg 21Min 30Sec W 42.28' S 46Deg 29Min 30Sec W 60' to beg City Jail

PROPERTY NAME Lyric Theatre LOCATION Naco Road CITY/TOWN/VICINITY COUNTY Bisbee Cochise OWNER John & Katina Diamos OWNER'S ADDRESS Box AF Bisbee, AZ 85603 FORM COMPLETED BY Marjorie H. Wilson ADDRESS Arizona State Parks Board 1688 West Adams Phoenix, AZ 85007 PHOTO BY DATE Jan Stewart 1977 VIEW looking NE PRESENT USE ACREAGE Theater STYLE OR CULTURAL PERIOD Neo Classical Revival Influence



PHYSICAL DESCRIPTION

between 1912 and 1914

SIGNIFICANT DATES

The irregular plan two-story brick theater has a wood truss roof, a balcony, and a stage. The facade features a marquee, a dentiled cornice, and a stylized shell medallion. The theater entrance is flanked by two shops with slightly recessed entrys. The site was formerly occupied by a livery stable.

STATEMENT OF SIGNIFICANCE

The theater was built sometime between 1912 and 1914 by John and Nick Diamos. Nick Diamos was born in Greece in the 1880s and emigrated to the U.S. in 1900. He arrived in Tucson in 1912 and opened the Lyric Theatre there. The business did so well that he formed a partnership with his brothers and uncle to open a chain of theaters, including the National Register Grand Theatre in Douglas. The Bisbee theater is still in the Diamos family although the corporation was dissolved in 1962.

VERBAL BOUNDARY DESCRIPTION

Bisbee Block 2 part of Lot 2 and all of Lots 3 & 6, West half of Lot 20B

PROPERTY NAME	
Bisbee High School	
LOCATION	
Clawson Avenue	4
CITY/TOWN/VICINITY	COUNTY
Bisbee	Cochise
WNER .	
Bisbee School District #2	
DWNER'S ADDRESS	
Bisbee, AZ 85603	
FORM COMPLETED BY	
Marjorie H. Wilson	
ADDRESS	
Arizona State Parks Board	
1688 West Adams	
Phoenix, AZ 85007	
PHOTO BY	DATE
71EW	
	ji e
PRESENT USE	ACREAGE
High School	}



5-3

PHYSICAL DESCRIPTION

SIGNIFICANT DATES

1913

The flat-roofed L-shaped building is three stories high and has a denticulated cornice between the second and third floor windows. Corners on the NE and SE are rounded. The building contains offices, classrooms, a cafeteria, and a gym with a stage.

STATEMENT OF SIGNIFICANCE

Construction of the Bisbee High School began in 1913 and was completed in 1914. Some remodeling was done in 1920.

Bisbee City Lots 22 thru 28 inc Block 5; Lots 36 thru 44 in Blk 25; Lots 34, 34B, 33 and 35 Blk 5; N pt of Lot 31 Blk 5 by M&B beg at NE cor of Lot Blk 5 Bisbee Twns S 00Deg 00Min E 25 N 86Deg 06Min W 102.20' N 2Deg 00Min E 14.80' N 8 60Min E 2' S 90Deg 00Min 100' to beg; pt of Lots 30, 31 Blk 7 by M&B beg at NW cor of 31 Blk 7 Bisbee Twns S 21Deg 58Min W 14.76' S 37Deg 57Min E 22.30' S 58Deg 44Min E 57. N 61Deg 49Min E 8.35' N 18Deg 40Min W 18.43' N 47Deg 47Min W 12.37' N 62Deg 49Min W 31 N 5Deg 01Min W 19.43' S 82Deg 36Min W 19.75' to Beg; pt of Lot 32 Blk 7 by M&B beg at cor of Lot 32 Blk 7 Bisbee Twns N 16Deg 25Min E 40.77' S 9Deg 59½Min E 37.35' S 82Deg

