


> UNITED STATES DEPARTMENT OF THE INTERIOR NATIONAL PARK SERVICE

## NATIONAL REGISTER OF HISTORIC PLACES PROPERTY PHOTOGRAPH FORM



10636

#### SEE INSTRUCTIONS IN HOW TO COMPLETE NATIONAL REGISTER FORMS TYPE ALL ENTRIES --IENCLOSE WITH PHOTOGRAPH

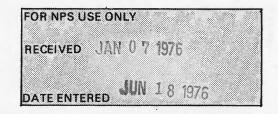
1 NAME			
HISTORIC	Vieter Orbert		
	Western Suburb		
AND/OR COMMON			
2 LOCATION			
CITY, TOWN Lexin	VICINITY OF	COUNTY Fayette	state Kentucky
<b>3 PHOTO REFE</b>	RENCE		
PHOTO CREDIT Lexingt	on-Fayette County Planning Com	mission DATE OF PHOTO 19	74
	ington-Fayette County Planning ington, Kentucky	Commission, 227 No	orth Upper,
<b>4</b> IDENTIFICAT	ION		
DESCRIBE VIEW, DIRECTION	ETC. IF DISTRICT. GIVE BUILDING NAME & STREE	г	рното NO. 1 В

Front view of structure of Old Harrison School at 614 West Main Street (northeast elevation).



> UNITED STATES DEPARTMENT OF THE INTERIOR NATIONAL PARK SERVICE

## NATIONAL REGISTER OF HISTORIC PLACES PROPERTY PHOTOGRAPH FORM



SEE INSTRUCTIONS IN HOW TO COMPLETE NATIONAL REGISTER FORMS TYPE ALL ENTRIES -- ENCLOSE WITH PHOTOGRAPH

The Western S	Suburb		
ND/OR COMMON Same			
LOCATION			
ыту, тоwn Lexington	VICINITY OF	county Fayette	state Kentucky
PHOTO REFERENC	Ε		
HOTO CREDIT Randy Myers		DATE OF PHOTO	May 31, 1975

# **4 IDENTIFICATION**

DESCRIBE VIEW, DIRECTION, ETC. IF DISTRICT, GIVE BUILDING NAME & STREET

РНОТО NO. -26


20136

Front view of St. Paul's Roman Catholic Church, 501 West Short Street.



> UNITED STATES DEPARTMENT OF THE INTERIOR NATIONAL PARK SERVICE

## NATIONAL REGISTER OF HISTORIC PLACES PROPERTY PHOTOGRAPH FORM



SEE INSTRUCTIONS IN HOW TO COMPLETE NATIONAL REGISTER FORMS TYPE ALL ENTRIES -- ENCLOSE WITH PHOTOGRAPH

#### 1 NAME

HISTORIC The Western Suburb

AND/OR COMMON

Same

2	LOCATION	N
_		

CITY, TOWN	VICINITY OF	COUNTY	STATE
Lexington		Fayette	Kentucky

# **3 PHOTO REFERENCE**

PHOTO CREDIT Randy Meyers

DATE OF PHOTO September 4, 1975

NEGATIVE FILED AT 3251 Sutherland Drive, Lexington

**IDENTIFICATION** 

DESCRIBE VIEW, DIRECTION, ETC. IF DISTRICT, GIVE BUILDING NAME & STREET

Facade of mid-nineteenth-century cottage at 716 West Short Street. House faces northeast.


30636

PHOTO NO. 25



> UNITED STATES DEPARTMENT OF THE INTERIOR NATIONAL PARK SERVICE

## NATIONAL REGISTER OF HISTORIC PLACES PROPERTY PHOTOGRAPH FORM



SEE INSTRUCTIONS IN HOW TO COMPLETE NATIONAL REGISTER FORMS TYPE ALL ENTRIES -- IENCLOSE WITH PHOTOGRAPH

HISTORIC	The Western Su	burb		
AND/OR COMM	Same			
LOCAT	ION			
CITY, TOWN	Lexington	VICINITY OF	соимтү Fayette	state Kentucky
	REFERENCE			
PHOTO CREDIT	Lexington-Fayet	te County Planning Com	1 <b>m.</b> DATE OF PHOTO 1	974

# **IDENTIFICATION**

DESCRIBE VIEW, DIRECTION, ETC. IF DISTRICT, GIVE BUILDING NAME & STREET

4 -7 36 . PHOTO NO. -24

Front view of ante-bellum cottage at 704 West Short Street. Main floor is elevated, with walk-out rooms from basement. House faces northeast.



UNITED STATES DEPARTMENT OF THE INTERIOR NATIONAL PARK SERVICE

## NATIONAL REGISTER OF HISTORIC PLACES PROPERTY PHOTOGRAPH FORM

7 1976
JUN 1 8 1976

#### SEE INSTRUCTIONS IN HOW TO COMPLETE NATIONAL REGISTER FORMS TYPE ALL ENTRIES -- ENCLOSE WITH PHOTOGRAPH

#### NAME

HISTORIC

The Western Suburb

AND/OR COMMON

Same

# 2 LOCATION

	Lexington		Fayette	Kentucky	
CITY, TOWN		VICINITY OF	COUNTY	STATE	

## PHOTO REFERENCE

PHOTO CREDIT Randy Myers

DATE OF PHOTO August 7, 1975

30136

**РНОТО NO.** -23

NEGATIVE FILED AT 3251 Sutherland Drive, Lexington

**IDENTIFICATION** 


DESCRIBE VIEW, DIRECTION, ETC. IF DISTRICT, GIVE BUILDING NAME & STREET

Looking east to downtown business district. 700 block, West Short Street.



> UNITED STATES DEPARTMENT OF THE INTERIOR NATIONAL PARK SERVICE

## NATIONAL REGISTER OF HISTORIC PLACES PROPERTY PHOTOGRAPH FORM



50136

PHOTO NO-21

#### SEE INSTRUCTIONS IN HOW TO COMPLETE NATIONAL REGISTER FORMS TYPE ALL ENTRIES -- ENCLOSE WITH PHOTOGRAPH

IISTORIC	The Western Subu	ırb		
ND/OR CO				
LOCA	TION			
CITY, TOWN	Lexington	VICINITY OF	соилту Fayette	state Kentucky

EGATIVE FILED AT Lexington-Fayette County Planning Commission, 227 North Upper, Lexington

## **IDENTIFICATION**

DESCRIBE VIEW, DIRECTION, ETC. IF DISTRICT, GIVE BUILDING NAME & STREET

View of original house at 118 Georgetown Street (also 646-648 West Short Street), and later additions on West Short Street.



#### Fayette Co. - <u>The Western Suburb</u> Photo 21 1974 Lexington-Fayette Co. Planning Commission

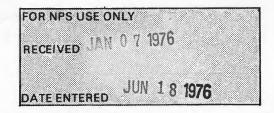
60636

DOE JUN 1 8 1976



> UNITED STATES DEPARTMENT OF THE INTERIOR NATIONAL PARK SERVICE

## NATIONAL REGISTER OF HISTORIC PLACES PROPERTY PHOTOGRAPH FORM



#### SEE INSTRUCTIONS IN HOW TO COMPLETE NATIONAL REGISTER FORMS TYPE ALL ENTRIES -- ENCLOSE WITH PHOTOGRAPH

1	NAME				
	HISTORIC	The Western Sub	urb		
_	AND/OR COMM	non Same	-		
2	LOCAT	ION			
	CITY, TOWN	Lexington	VICINITY OF	county Fayette	state Kentucky
3	РНОТО	REFERENCE			
	PHOTO CREDIT	Randy Myers		DATE OF PHOTO	ugust 7, 1975
	NEGATIVE FILE	DAT 3251 Sutherla	and Drive, Lexington,	Kentuc ky	

## IDENTIFICATION

DESCRIBE VIEW, DIRECTION, ETC. IF DISTRICT. GIVE BUILDING NAME & STREET Looking west to Henry Clay Monument in Lexington Cemetery. 700 block, West Short Street.

7131 PHOTO NO



> UNITED STATES DEPARTMENT OF THE INTERIOR NATIONAL PARK SERVICE

## NATIONAL REGISTER OF HISTORIC PLACES PROPERTY PHOTOGRAPH FORM





PHOTO NO 20

#### SEE INSTRUCTIONS IN HOW TO COMPLETE NATIONAL REGISTER FORMS TYPE ALL ENTRIES -- ENCLOSE WITH PHOTOGRAPH

1 NAME			
HISTORIC The Western Suburb			
and/or common Same			
2 LOCATION			
CITY, TOWN Lexington	VICINITY OF	county Fayette	state Kentucky
<b>3 PHOTO REFERENCE</b>			
PHOTO CREDIT Randy Myers		DATE OF PHOTO	May 31, 1975
NEGATIVE FILED AT Lexington-Faye	ette Co. Public Infor	rmation Dept., 140	Walnut, Lexington
<b>4</b> IDENTIFICATION			8736

DESCRIBE VIEW, DIRECTION, ETC. IF DISTRICT, GIVE BUILDING NAME & STREET

Detail of pegged window frame on facade at 632 West Short Street.



UNITED STATES DEPARTMENT OF THE INTERIOR NATIONAL PARK SERVICE 1 1 1 1

## NATIONAL REGISTER OF HISTORIC PLACES **PROPERTY PHOTOGRAPH FORM**

FOR NPS USE O	NLY
RECEIVED JAN	1.0 m
NECLIVED JAN	V 7 1976
DATE ENTERED	JUN 1 8 1976

SEE INSTRUCTIONS IN HOW TO COMPLETE NATIONAL REGISTER FORMS TYPE ALL ENTRIES -- ENCLOSE WITH PHOTOGRAPH

1 NAME				
HISTORIC	The Western Suburb	· · · · ·		
AND/OR COM	MON Same			
2 LOCAT	ION			
CITY, TOWN	Lexington	VICINITY OF	соимтү Fayette	state Kentucky
2 PHOTO	DEFEDENCE			

PHOTO CREDIT Lexington-Fayette Co. Planning Commission DATE OF PHOTO 1974

NEGATIVE FILED AT Lexington-Fayette County Planning Commission, 227 North Upper

#### **IDENTIFICATION**

DESCRIBE VIEW, DIRECTION, ETC. IF DISTRICT, GIVE BUILDING NAME & STREET

PHOTO NO 19

9 M, 36

Front view of 632 West Short (John W. Russell Rental House) after renovation.



> UNITED STATES DEPARTMENT OF THE INTERIOR NATIONAL PARK SERVICE

## NATIONAL REGISTER OF HISTORIC PLACES PROPERTY PHOTOGRAPH FORM

LY	
0 7 1976	
JUN 1 8 197	6
	07 19 <b>76</b> JUN 18 197

#### SEE INSTRUCTIONS IN HOW TO COMPLETE NATIONAL REGISTER FORMS TYPE ALL ENTRIES -- IENCLOSE WITH PHOTOGRAPH

# 1 NAME

HISTORIC

The Western Suburb

AND/OR COMMON Same

# 2 LOCATION

CITY, TOWN	VICINITY OF	COUNTY	STATE	
Lexington		Fayette	Kentucky	

# **PHOTO REFERENCE**

PHOTO CREDIT Lexington-Fayette Co. Planning Commission DATE OF PHOTO 1973

NEGATIVE FILED AT

Lexington-Fayette Co. Planning Commission, 227 North Upper, Lexington

**IDENTIFICATION** 

100336

DESCRIBE VIEW, DIRECTION, ETC. IF DISTRICT, GIVE BUILDING NAME & STREET

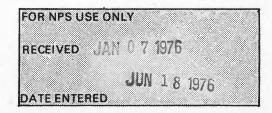
PHOTO NO. 18-

Front view of 632 West Short (John W. Russell Rental House) before renovation.



> UNITED STATES DEPARTMENT OF THE INTERIOR NATIONAL PARK SERVICE

#### NATIONAL REGISTER OF HISTORIC PLACES **PROPERTY PHOTOGRAPH FORM**



#### SEE INSTRUCTIONS IN HOW TO COMPLETE NATIONAL REGISTER FORMS TYPE ALL ENTRIES -- ENCLOSE WITH PHOTOGRAPH

1 NAME			
HISTORIC The Western Suburb			
and/or common Same			
LOCATION			
CITY. TOWN Lexington	VICINITY OF	county Fayette	state Kentucky
PHOTO REFERENCE		•	
PHOTO CREDIT Randy Myers		DATE OF PHOTO M	ay 31, 1975
NEGATIVE FILED AT Lexington-Fayette	County Public Inf	formation Dept., 140	Walnut, Lexington
IDENTIFICATION			110039
DESCRIBE VIEW DIRECTION ETC. IE DISTRICT GIVE	BUILDING NAME & STREE	т	PHOTO NO. 17

DESCRIBE VIEW, DIRECTION, ETC. IF DISTRICT, GIVE BUILDING NAME & STREET

Smokehouse at rear of house at 628 West Short Street.



UNITED STATES DEPARTMENT OF THE INTERIOR NATIONAL PARK SERVICE

## NATIONAL REGISTER OF HISTORIC PLACES PROPERTY PHOTOGRAPH FORM

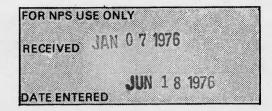


PHOTO NO. 15

#### SEE INSTRUCTIONS IN HOW TO COMPLETE NATIONAL REGISTER FORMS TYPE ALL ENTRIES -- IENCLOSE WITH PHOTOGRAPH

NAME		
HISTORIC The Western Suburb		
and/or common Same		
LOCATION		
CITY, TOWNVICINITY OF	COUNTY	STATE
Lexington	Fayette	Kentucky
PHOTO REFERENCE		
PHOTO CREDIT Randy Myers	DATE OF PHOTO	September 4, 1975
NEGATIVE FILED AT 3251 Sutherland Drive, Lexi	ngton	
IDENTIFICATION		1.3 0 30

DESCRIBE VIEW, DIRECTION, ETC. IF DISTRICT, GIVE BUILDING NAME & STREET

Facade, of 1850s house at 574 West Short and c. 1880 cottage at 578 West Short. Buildings face toward the northeast.



> UNITED STATES DEPARTMENT OF THE INTERIOR NATIONAL PARK SERVICE

## NATIONAL REGISTER OF HISTORIC PLACES PROPERTY PHOTOGRAPH FORM

FOR NPS I	JSE ON	LY			
	JAN	07	1976		
RECEIVED					
DATE ENT		JUN	118	1976	

#### SEE INSTRUCTIONS IN HOW TO COMPLETE NATIONAL REGISTER FORMS TYPE ALL ENTRIES -- ENCLOSE WITH PHOTOGRAPH


The Weste	rn Suburb		
AND/OR COMMON Same			
LOCATION		•	
CITY. TOWN Lexington	VICINITY OF	county Fayette	state Kentucky
PHOTO REFER	ENCE		
PHOTO CREDIT Randy M	yers	DATE OF PHOTO A	ugust 7, 1975
NEGATIVE FILED AT 3251 ST	utherland Drive, Lexington	-	

Corbel detail in First Baptist Church sanctuary.



> UNITED STATES DEPARTMENT OF THE INTERIOR NATIONAL PARK SERVICE

## NATIONAL REGISTER OF HISTORIC PLACES PROPERTY PHOTOGRAPH FORM



#### SEE INSTRUCTIONS IN HOW TO COMPLETE NATIONAL REGISTER FORMS TYPE ALL ENTRIES -- ENCLOSE WITH PHOTOGRAPH

NAME				
IISTORIC	The Western Subu	rb		
ND/OR COMMO	Same			·
LOCATIO	DN			
CITY, TOWN	Lexington	VICINITY OF	county Fayette	state Kentuc ky
PHOTOR	REFERENCE			
PHOTO CREDIT	Randy Myers		DATE OF PHOTO	August 7, 1975
NEGATIVE FILED A	J 3251 Sutherland I	Drive, Lexington		


# IDENTIFICATION

DESCRIBE VIEW, DIRECTION, ETC. IF DISTRICT, GIVE BUILDING NAME & STREET

РНОТО NO. 13

157136

Interior of First Baptist Church sanctuary, looking southwest to West Main Street entrance.



#### UNITED STATES DEPARTMENT OF THE INTERIOR NATIONAL PARK SERVICE

## NATIONAL REGISTER OF HISTORIC PLACES **PROPERTY PHOTOGRAPH FORM**

FOR NPS USE	ONLY				
RECEIVED	071	976			
		IN 1	0		
DATE ENTERE	<b>5</b> .	AN T	8 19	76	

#### SEE INSTRUCTIONS IN HOW TO COMPLETE NATIONAL REGISTER FORMS TYPE ALL ENTRIES -- IENCLOSE WITH PHOTOGRAPH

1 NAME		
HISTORIC The Western Suburb		
and/or common Same		
2 LOCATION		
CITY, TOWNVICINITY OF	county Fayette	state Kentucky
<b>3 PHOTO REFERENCE</b>	-	
PHOTO CREDIT Patterson Boyce	DATE OF PHOTO	August 1975
NEGATIVE FILED AT 187 Market, Lexington 40507		
4 IDENTIFICATION	-	1606 34
DESCRIBE VIEW, DIRECTION, ETC. IF DISTRICT, GIVE BUILDING NAME & STREET		рното NO. 12 В

DESCRIBE VIEW, DIRECTION, ETC. IF DISTRICT, GIVE BUILDING NAME & STREET

West Main Street facade of First Baptist Church (524-560 West Short Street).



> UNITED STATES DEPARTMENT OF THE INTERIOR NATIONAL PARK SERVICE

## NATIONAL REGISTER OF HISTORIC PLACES PROPERTY PHOTOGRAPH FORM

FOR NP		tillitte attact			
RECEIV	ED JI	IN O	7 1976		
DATE E		J	JN 18	3 1976	

#### SEE INSTRUCTIONS IN HOW TO COMPLETE NATIONAL REGISTER FORMS TYPE ALL ENTRIES -- ENCLOSE WITH PHOTOGRAPH

NAME		
HISTORIC The Western Suburb		
and/or common Same		
LOCATION		
CITY, TOWNVICINITY OFVICINITY OF	county Fayette	state Kentucky
PHOTO REFERENCE	1 4 9 0000	Renducky
PHOTO CREDIT Randy Myers	DATE OF PHOTO	August 7, 1975
NEGATIVE FILED AT 3251 Sutherland Drive, Lexington		

## **IDENTIFICATION**

DESCRIBE VIEW, DIRECTION, ETC. IF DISTRICT, GIVE BUILDING NAME & STREET


Early gas pump in front of 500 West Short Street.

70130 PHOTO NO.



> UNITED STATES DEPARTMENT OF THE INTERIOR NATIONAL PARK SERVICE

## NATIONAL REGISTER OF HISTORIC PLACES PROPERTY PHOTOGRAPH FORM



#### SEE INSTRUCTIONS IN HOW TO COMPLETE NATIONAL REGISTER FORMS TYPE ALL ENTRIES -- ENCLOSE WITH PHOTOGRAPH

NAME			
HISTORIC	The Western Suburb		
AND/OR COMMO	N Same		
LOCATI	ON		
CITY, TOWN	Lexington	county Fayette	state Kentucky
РНОТО І	REFERENCE		
	Randy Myers	DATE OF PHOTO N	1ay 31, 1975
NEGATIVE FILED	<sup>AT</sup> Lexington-Fayette Co. Public Info	ormation Dept., 140 V	Walnut, Lexington
IDENTIF	ICATION		1800
DESCRIBE VIEW	DIRECTION FTC IF DISTRICT, GIVE BUILDING NAME & STR	EET	PHOTO NO. 10-A-

Front view of house, at 504 West Short Street. House faces toward the northeast.



> UNITED STATES DEPARTMENT OF THE INTERIOR NATIONAL PARK SERVICE

### NATIONAL REGISTER OF HISTORIC PLACES PROPERTY PHOTOGRAPH FORM

FOR NPS USE (	NLY				
JAN	07	1976			
RECEIVED					
DATE ENTERED		UN 1	8 10	76	

#### SEE INSTRUCTIONS IN HOW TO COMPLETE NATIONAL REGISTER FORMS TYPE ALL ENTRIES -- ENCLOSE WITH PHOTOGRAPH

The Western St	uburb		
AND/OR COMMON Same			•
LOCATION			
CITY, TOWN Lexington	VICINITY OF	county Fayette	STATE Kentucky

NEGATIVE FILED AT Lexington-Fayette County Planning Commission, 227 North Upper, Lexington

# **IDENTIFICATION**

DESCRIBE VIEW. DIRECTION. ETC. IF DISTRICT. GIVE BUILDING NAME & STREET Front view of Robert King House at 520 West Short and house at 522 West Short. Houses face toward the northeast.



> UNITED STATES DEPARTMENT OF THE INTERIOR NATIONAL PARK SERVICE

### NATIONAL REGISTER OF HISTORIC PLACES PROPERTY PHOTOGRAPH FORM

FOR NPS U	SE ONL	× 7 19	76	
RECEIVED				
		JUN	1.0.4	

#### SEE INSTRUCTIONS IN HOW TO COMPLETE NATIONAL REGISTER FORMS TYPE ALL ENTRIES -- IENCLOSE WITH PHOTOGRAPH

HISTORIC			
The Western Suburb			· · · · ·
AND/OR COMMON Same			
LOCATION			
CITY, TOWN	VICINITY OF	COUNTY	STATE
Lexington		Fayette	Kentucky
PHOTO REFERENCE			
PHOTO CREDIT Randy Myers		DATE OF PHOTO	September 4, 1975
NEGATIVE FILED AT 3251 Sutherland	Drive, Lexington	40502	
IDENTIFICATION			20 0/36
	GIVE BUILDING NAME & STREE		<b>РНОТО NO.</b> 2



> UNITED STATES DEPARTMENT OF THE INTERIOR NATIONAL PARK SERVICE

#### NATIONAL REGISTER OF HISTORIC PLACES PROPERTY PHOTOGRAPH FORM

FOR NPS U	SE ONL	1		
RECEIVED	JAN O	7 1976		
				9.,
DATE ENTE		JUN 1	0 4070	

#### SEE INSTRUCTIONS IN HOW TO COMPLETE NATIONAL REGISTER FORMS TYPE ALL ENTRIES -- IENCLOSE WITH PHOTOGRAPH

BIAB (T				
NAME				
HISTORIC				
	The Western Sub	urb		
AND/OR COMM				
	Same			
LOCATI	ON			
CITY, TOWN		VICINITY OF	COUNTY	STATE
	Lexington		Fayette	Kentucky
РНОТО	REFERENCE			
PHOTO CREDIT	Randy Myers	· · ·	DATE OF PHOTO	May 31, 1975
NEGATIVE FILED	AT Lexington-Faye	tte County Public Inf	ormation Dept., 14	0 Walnut, Lexingto
IDENTI	FICATION			210/36
DESCRIBE VIEW	, DIRECTION, ETC. IF DISTRICT,	GIVE BUILDING NAME & STREET		PHOTO NO3-
	Dillon House at 611 og. House faces s	West Main Street.	Front view of hou	se, pre-1833,



> UNITED STATES DEPARTMENT OF THE INTERIOR NATIONAL PARK SERVICE

#### NATIONAL REGISTER OF HISTORIC PLACES PROPERTY PHOTOGRAPH FORM

at 621 West Main. Houses face toward the southwest.

FOR NPS U	SEONLY
	IAN 0 7 1976
RECEIVED	100 10.1
	UIN 1 9 1070
DATE ENTE	JUN 1 8 1976


#### SEE INSTRUCTIONS IN HOW TO COMPLETE NATIONAL REGISTER FORMS TYPE ALL ENTRIES -- ENCLOSE WITH PHOTOGRAPH

1 NAME				
HISTORIC				
	The Western Su	ıburb		
AND/OR COMMON	Same			
2 LOCATIO	N			
CITY, TOWN		VICINITY OF	COUNTY	STATE
L	exington		Fayette	Kentucky
PHOTO R	EFERENCE		-	
PHOTO CREDIT	Randy Myers		DATE OF PHOTO	September 4, 1975
NEGATIVE FILED AT	3251 Sutherland	Drive, Lexington	40502	
IDENTIFI	CATION			22073 PHOTO NO.4
DESCRIBE VIEW, DI	RECTION, ETC. IF DISTRICT.	GIVE BUILDING NAME & STR	ET	PHOTO NO. 4
Facade o	of Jasper Smith H	louse at 623 Wes	t Main, and late 19t	h century cottago



> UNITED STATES DEPARTMENT OF THE INTERIOR NATIONAL PARK SERVICE

### NATIONAL REGISTER OF HISTORIC PLACES PROPERTY PHOTOGRAPH FORM



23136

PHOTO NO -5

#### SEE INSTRUCTIONS IN HOW TO COMPLETE NATIONAL REGISTER FORMS TYPE ALL ENTRIES -- IENCLOSE WITH PHOTOGRAPH

NAME		-
HISTORIC The Western Suburb		
AND/OR COMMON Same		
LOCATION		
CITY, TOWNVICINITY OFVICINITY OF	county Fayette	state Kentucky
PHOTO REFERENCE		
PHOTO CREDIT Randy Myers	DATE OF PHOTO	May 31, 1975

# 4 IDENTIFICATION

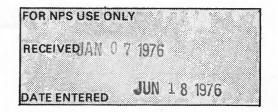
DESCRIBE VIEW, DIRECTION, ETC. IF DISTRICT, GIVE BUILDING NAME & STREET

West (left) side of Henry Ruckel Rental House No. 2 at 633-35 West Main Street. House faces toward the southwest.



> UNITED STATES DEPARTMENT OF THE INTERIOR NATIONAL PARK SERVICE

### NATIONAL REGISTER OF HISTORIC PLACES PROPERTY PHOTOGRAPH FORM



240836

PHOTO NO.

#### SEE INSTRUCTIONS IN HOW TO COMPLETE NATIONAL REGISTER FORMS TYPE ALL ENTRIES -- ENCLOSE WITH PHOTOGRAPH

NAME			
HISTORIC			
The Western Suburb			
LOCATION		-,	
CITY, TOWN Lexington	VICINITY OF	COUNTY Fayette	state Kentucky
Lexington      3 PHOTO REFERENCE			Kentucky
PHOTO CREDIT Randy Myers		DATE OF PHOTO	May 31, 1975

NEGATIVE FILED AT Lexington-Fayette Co. Public Information Dept., 140 Walnut, Lexington.

## **IDENTIFICATION**


DESCRIBE VIEW, DIRECTION, ETC. IF DISTRICT, GIVE BUILDING NAME & STREET

Front view of William Williams House at 707 West Main and house at 705. Houses face toward the southwest.



> UNITED STATES DEPARTMENT OF THE INTERIOR NATIONAL PARK SERVICE

### NATIONAL REGISTER OF HISTORIC PLACES PROPERTY PHOTOGRAPH FORM



25436

PHOTO NO.

#### SEE INSTRUCTIONS IN HOW TO COMPLETE NATIONAL REGISTER FORMS TYPE ALL ENTRIES --IENCLOSE WITH PHOTOGRAPH

NAME			
HISTORIC The Western Suburb			
AND/OR COMMON Same			
LOCATION			
сіту, тоwn Lexington	VICINITY OF	county Fayette	state Kentucky
PHOTO REFERENCE PHOTO CREDIT Randy Myers		DATE OF PHOTO	May 31, 1975
NEGATIVE FILED AT Lexington-Fayet	te Co. Public Infor	mation Dept., 140	

## **IDENTIFICATION**

DESCRIBE VIEW, DIRECTION, ETC. IF DISTRICT, GIVE BUILDING NAME & STREET

Detail of old brick drive in herringbone pattern on curb between 707 and 715 West Main Street.



UNITED STATES DEPARTMENT OF THE INTERIOR NATIONAL PARK SERVICE

### NATIONAL REGISTER OF HISTORIC PLACES PROPERTY PHOTOGRAPH FORM

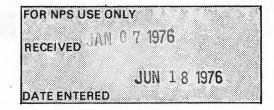



PHOTO NO. 8

#### SEE INSTRUCTIONS IN HOW TO COMPLETE NATIONAL REGISTER FORMS TYPE ALL ENTRIES -- ENCLOSE WITH PHOTOGRAPH

The Western Suburb AND/OR COMMON Same		
LOCATION		
CITY, TOWNVICINITY OF	county Fayette	state Kentucky
PHOTO REFERENCE		
PHOTO CREDIT Randy Myers	DATE OF PHOTO	September 4, 1975
NEGATIVE FILED AT 3251 Sutherland Drive, Lexington	40502	


DESCRIBE VIEW, DIRECTION, ETC. IF DISTRICT, GIVE BUILDING NAME & STREET

Facade of John Estes House, at 721 West Main and James C. Butler House at 719 West Main. Houses face toward the southwest.



UNITED STATES DEPARTMENT OF THE INTERIOR NATIONAL PARK SERVICE

### NATIONAL REGISTER OF HISTORIC PLACES PROPERTY PHOTOGRAPH FORM



#### SEE INSTRUCTIONS IN HOW TO COMPLETE NATIONAL REGISTER FORMS TYPE ALL ENTRIES -- IENCLOSE WITH PHOTOGRAPH

	NAME HISTORIC	The Western Subu	rb				
	AND/OR COM	<sup>MON</sup> Same					5
2	LOCAT	ION					
	CITY, TOWN	Lexington	VICINITY OF		county Fayette	state Kentucky	
3	PHOTO CRED	<b>REFERENCE</b> Randy Myers:			ране рерното	August 7, 1975	
	NEGATIVE FILE	ED AT 3251 Sutherla	nd Drive, Lexin	gton			

## IDENTIFICATION

DESCRIBE VIEW, DIRECTION, ETC. IF DISTRICT, GIVE BUILDING NAME & STREET

РНОТО NO. 27 736

Vaulted ceiling of aisle in interior of St. Paul's Roman Catholic Church, 501 West Short Street.



> UNITED STATES DEPARTMENT OF THE INTERIOR NATIONAL PARK SERVICE

### NATIONAL REGISTER OF HISTORIC PLACES **PROPERTY PHOTOGRAPH FORM**

FOR NPS USE ON	<b>√LY</b>		
RECEIVED	7 1976		
	N IM	1 8 1976	

SEE INSTRUCTIONS IN HOW TO COMPLETE NATIONAL REGISTER FORMS TYPE ALL ENTRIES -- IENCLOSE WITH PHOTOGRAPH

#### NAME

HISTORIC

The Western Suburb

AND/OR COMMON

Same

2 LOCATIO	ON		
CITY, TOWN	Lexington	county Fayette	state Kentucky
DUOTOI	DEFEDENICE		

### REFERENCE

Randy Myers PHOTO CREDIT

DATE OF PHOTO August 7, 1975

NEGATIVE FILED AT 3251 Sutherland, Lexington

**IDENTIFICATION** 

DESCRIBE VIEW, DIRECTION, ETC. IF DISTRICT, GIVE BUILDING NAME & STREET

- PHOTO NO. 28 736
- St. Paul's Roman Catholic Church, 501 West Short Street. Arched openings between nave and west aisle.



UNITED STATES DEPARTMENT OF THE INTERIOR NATIONAL PARK SERVICE

### NATIONAL REGISTER OF HISTORIC PLACES PROPERTY PHOTOGRAPH FORM

FOR NPS USE (	ONLY			
RECEIVED	N 0 7	1976		
	4112	1. 1	1070	
DATE ENTERED		18	1976	

#### SEE INSTRUCTIONS IN HOW TO COMPLETE NATIONAL REGISTER FORMS TYPE ALL ENTRIES -- ENCLOSE WITH PHOTOGRAPH

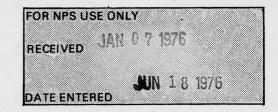
AND/OR COMM	ne Western Subur on me		-	
LOCATI	ON			
CITY, TOWN	exington	VICINITY OF	county Fayette	state Kentucky
рното	REFERENCE			
PHOTO CREDIT	Lexington-Fayet	te Co. Planning Comm.	DATE OF PHOTO	974
NEGATIVE FILED	AT Lexington-Fay	ette County Planning Co	ommission, 227 No	rth Upper, Lexingto

Street (southeast elevation).



UNITED STATES DEPARTMENT OF THE INTERIOR NATIONAL PARK SERVICE

#### NATIONAL REGISTER OF HISTORIC PLACES PROPERTY PHOTOGRAPH FORM



#### SEE INSTRUCTIONS IN HOW TO COMPLETE NATIONAL REGISTER FORMS TYPE ALL ENTRIES -- ENCLOSE WITH PHOTOGRAPH

1	NAME				
	HISTORIC	The Western Subur	b		
	AND/OR COMM		~		
2	LOCAT	ION			
	CITY, TOWN	Lexington	VICINITY OF	county Fayette	state Kentucky
3		REFERENCE Randy Myers		DATE OF PHOTO ${ m M}$	ay 31, 1975

NEGATIVE FILED AT Lexington-Fayette Co. Public Information Dept., 140 Walnut, Lexington

## IDENTIFICATION

DESCRIBE VIEW, DIRECTION, ETC. IF DISTRICT, GIVE BUILDING NAME & STREET

Octagonal pavilion with bonnet on west side of Parker Place (John B. Wilgus House) at 511 West Short Street. View from rear.

PHOTO NO. 30 736



1.000

UNITED STATES DEPARTMENT OF THE INTERIOR NATIONAL PARK SERVICE

### NATIONAL REGISTER OF HISTORIC PLACES PROPERTY PHOTOGRAPH FORM

1976

#### SEE INSTRUCTIONS IN HOW TO COMPLETE NATIONAL REGISTER FORMS TYPE ALL ENTRIES -- ENCLOSE WITH PHOTOGRAPH

### 1 NAME

HISTORIC

The Western Suburb

AND/OR COMMON

Same

# 2 LOCATION

Lexington		Fayette	Kentucky
CITY, TOWN	VICINITY OF	COUNTY	STATE

### **PHOTO REFERENCE**

PHOTO CREDIT Randy Myers

DATE OF PHOTO May 31, 1975

NEGATIVE FILED AT Lexington-Fayette County Public Information Dept., 140 Walnut, Lexington

## **IDENTIFICATION**

DESCRIBE VIEW, DIRECTION, ETC. IF DISTRICT, GIVE BUILDING NAME & STREET

Detail of gougework cornice on front of Stephen Holland Reid House at 575 West Short Street.

PHOTO NO. 31 736



> UNITED STATES DEPARTMENT OF THE INTERIOR NATIONAL PARK SERVICE

#### NATIONAL REGISTER OF HISTORIC PLACES PROPERTY PHOTOGRAPH FORM

NLY			
R 07 :	1976		
JHIN	1.8	1976	
	N 0 7 .	N 07 1976	

SEE INSTRUCTIONS IN HOW TO COMPLETE NATIONAL REGISTER FORMS TYPE ALL ENTRIES -- ENCLOSE WITH PHOTOGRAPH

1	NAME				
	HISTORIC	The Western Suburb			
	AND/OR COMMO	on Same			-
2	LOCATI	ON			
	CITY, TOWN	Lexington	VICINITY OF	соимтү Fayette	state Kentucky
3	рното	REFERENCE			
	PHOTO CREDIT	Randy Meyers		DATE OF PHOTO	August 7, 1975
	NEGATIVE FILED	<sup>AT</sup> 3251 Sutherland I	Drive, Lexington		
4	IDENTIE	FICATION			
	DESCRIBE VIEW,	, DIRECTION, ETC. IF DISTRICT, GI	VE BUILDING NAME & STREET		рното NO. 32 07 36

North side, 600 block (601, 609, 617, 623 West Short Street).



UNITED STATES DEPARTMENT OF THE INTERIOR NATIONAL PARK SERVICE

### NATIONAL REGISTER OF HISTORIC PLACES PROPERTY PHOTOGRAPH FORM

FOR NPS USE ONLY RECEIVED JAN 0 7 1976 JUN 18 1976 DATE ENTERED

SEE INSTRUCTIONS IN HOW TO COMPLETE NATIONAL REGISTER FORMS TYPE ALL ENTRIES -- ENCLOSE WITH PHOTOGRAPH

1 NAME	•
--------	---

HISTORIC

The Western Suburb

3 12

AND/OR COMMON

Same

2 LOCATION			45
CITY, TOWN	VICINITY OF	COUNTY	STATE
Lexington		Fayette	Kentucky

#### **PHOTO REFERENCE**

PHOTO CREDIT Lexington-Fayette Co. Planning Commission DATE OF PHOTO 1973

NEGATIVE FILED AT Lexington-Fayette County Planning Commission, 227 North Upper, Lexington

## **4 IDENTIFICATION**

DESCRIBE VIEW, DIRECTION, ETC. IF DISTRICT, GIVE BUILDING NAME & STREET

PHOTO NO. 33 736

Front view of Charles R. Thompson House before renovation (609 West Short Street). Southwest elevation.



UNITED STATES DEPARTMENT OF THE INTERIOR NATIONAL PARK SERVICE

### NATIONAL REGISTER OF HISTORIC PLACES PROPERTY PHOTOGRAPH FORM

OR NPS USE	ONLY			
RECEIVED	071	376		
DATE ENTERE		18	1976	

SEE INSTRUCTIONS IN HOW TO COMPLETE NATIONAL REGISTER FORMS TYPE ALL ENTRIES -- ENCLOSE WITH PHOTOGRAPH

1	NAME			
5	HISTORIC	The Western Suburb		
	AND/OR COMM	Same		
2	LOCATI	ON		
2	CITY, TOWN	VICINITY OF	COUNTY	STATE
		Lexington	Fayette	Kentucky
3		<b>REFERENCE</b> Lexington-Fayette Co. Planning Comm	nission DATE OF PHOTO	1974

NEGATIVE FILED AT Lexington-Fayette County Planning Commission, 227 North Upper, Lexington

## IDENTIFICATION

DESCRIBE VIEW, DIRECTION, ETC. IF DISTRICT, GIVE BUILDING NAME & STREET


**РНОТО NO.** 34

Front view of Charles R. Thompson House after renovation (609 West Short Street). Southwest elevation.



> UNITED STATES DEPARTMENT OF THE INTERIOR NATIONAL PARK SERVICE

### NATIONAL REGISTER OF HISTORIC PLACES PROPERTY PHOTOGRAPH FORM



#### SEE INSTRUCTIONS IN HOW TO COMPLETE NATIONAL REGISTER FORMS TYPE ALL ENTRIES --IENCLOSE WITH PHOTOGRAPH

1 NAME		
HISTORIC The Western Suburb		
AND/OR COMMON Same		
2 LOCATION		
CITY, TOWNVICINITY OF	соимтү Fayette	state Kentucky
<b>3 PHOTO REFERENCE</b> PHOTO CREDIT Lexington-Fayette Co. Planning Comm.		. 1074
PHOTO CREDIT Lexington-Fayette Co. Planning Comm. NEGATIVE FILED AT Lexington-Fayette County Planning Con	DATE OF PHOT mmission,227	
4 IDENTIFICATION		

DESCRIBE VIEW, DIRECTION, ETC. IF DISTRICT, GIVE BUILDING NAME & STREET

РНОТО NO. 35 736

Southeast view of Abel Headington House, log, 1810. 146 Georgetown Street.



> UNITED STATES DEPARTMENT OF THE INTERIOR NATIONAL PARK SERVICE

### NATIONAL REGISTER OF HISTORIC PLACES **PROPERTY PHOTOGRAPH FORM**

FOR NPS USE	ONLY
RECEIVED JA	N 0 7 1976
HLORIVED -	
	JUN 1 8 1976
DATE ENTERED	)

#### SEE INSTRUCTIONS IN HOW TO COMPLETE NATIONAL REGISTER FORMS TYPE ALL ENTRIES -- ENCLOSE WITH PHOTOGRAPH

1 NAME		
HISTORIC The Western Suburb		
and/or common Same		
2 LOCATION		
CITY, TOWNVICINITY OF Lexington	соимту Fayette	state Kentucky
3 PHOTO REFERENCE PHOTO CREDIT Randy Myers	DATE OF PHOTO	September 4, 1975
NEGATIVE FILED AT 3251 Sutherland Drive, Lexington		
4 IDENTIFICATION DESCRIBE VIEW, DIRECTION, ETC. IF DISTRICT, GIVE BUILDING NAME & STREET		рното NO. 36 7 3 с

DESCRIBE VIEW, DIRECTION, ETC. IF DISTRICT, GIVE BUILDING NAME & STREET

House faces east. Facade of James Crutcher House, at 147 Georgetown Street.