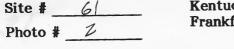


Site # 6 **Kentucky Heritage Council** Frankfort, Kentucky 40601 Photo # Shelby County MRA Group Nomination Historic Property Name _ Thomas House Address wile KY 43, 1/4 mi E of Mulberry Eminore Rd. Photographer C. Washim Negative Location KHC View or Elevation house from south wer Date Taken

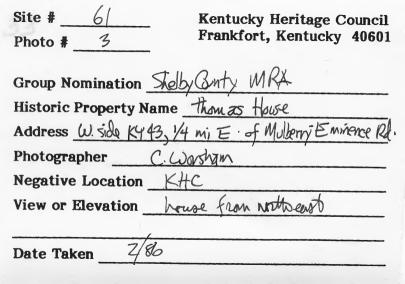




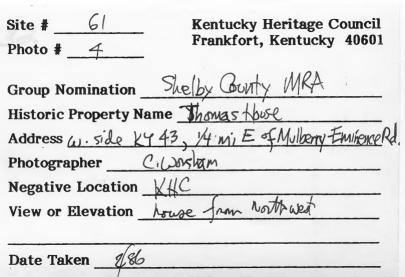
Kentucky Heritage Council Frankfort, Kentucky 40601

Group Nomination Shelby County MRA Historic Property Name Thomas tase Address Wside KY 43, 1/4 mi E. of Mulbern,- Emingree Re Photographer C. Workm Negative Location KHC View or Elevation house from Southeatt Date Taken

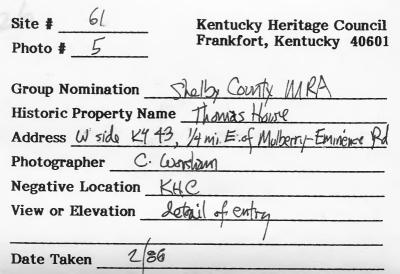















Site # 61 Photo # 6	Kentucky Heritage Council Frankfort, Kentucky 40601
Group Nomination	Shelby County MRA
Historic Property Name thomas House	
Address W. side	143, 1/4 min E. of Mulberrog Eminérice
Photographer	: Worsham Rd.
Negative Location KHC	
	detail of foundation

Date Taken

2/86



Site # 6/ **Kentucky Heritage Council** Frankfort, Kentucky 40601 Photo # 7 Group Nomination Shelby County MRS Historic Property Name Thowas House Address W. Sile Ky 43, 1/4mi E. & Mulberny-En Photographer C. Wortham Negative Location KH View or Elevation foundation at west camer four 186 **Date Taken**



Site # 6 **Kentucky Heritage Council** Frankfort, Kentucky 40601 Photo # Group Nomination Shelp, County Historic Property Name Thomas -1/4 mi E of Muller Address w. side KY 43 Emmence K Photographer C. Washam Negative Location KHC. View or Elevation detail nooging **Date Taken**