

UNITED STATES DEPARTMENT OF THE INTERIOR NATIONAL PARK SERVICE

NATIONAL REGISTER OF HISTORIC PLACES PROPERTY PHOTOGRAPH FORM

FOR NPS USE ONLY
RECEIVED

SEE INSTRUCTIONS IN HOW TO COMPLETE NATIONAL REGISTER FORMS

TYPE ALL ENTRIES -- ENCLOSE WITH PHOTOGRAPH

1 NAME

HISTORIC

Fort San Marcos de Apalache

AND/OR COMMON

Fort San Marcos de Apalache

2 LOCATION

St. Marks

___VICINITY OF

COUNTY Wakulla

STATE Florida

3 PHOTO REFERENCE

PHOTO CREDIT Florida Park Service

DATE OF PHOTO unknown

DATE ENTERED

NEGATIVE FILED AT 201 West Park Avenue Tallahassee, Florida

4 IDENTIFICATION

DESCRIBE VIEW, DIRECTION, ETC. IF DISTRICT, GIVE BUILDING NAME & STREET

PHOTO NO.

remnant of bastion wall on east bank of Wakulla River



UNITED STATES DEPARTMENT OF THE INTERIOR
NATIONAL PARK SERVICE

NATIONAL REGISTER OF HISTORIC PLACES PROPERTY PHOTOGRAPH FORM

FOR NPS USE ONLY
RECEIVED

DATE ENTERED

SEE INSTRUCTIONS IN HOW TO COMPLETE NATIONAL REGISTER FORMS

TYPE ALL ENTRIES -- ENCLOSE WITH PHOTOGRAPH

1 NAME

HISTORIC Fort San Marcos de Apalache

AND/OR COMMON San Marcos de Apalache

2 LOCATION

CITY. TOWN St. Marks

___VICINITY OF Wakulla

COUNTY Florida

STATE

3 PHOTO REFERENCE

PHOTO CREDIT Blanche Higgins Schroer, NPS


DATE OF PHOTO February 1975

NEGATIVE FILED AT Historic Sites Survey, NPS Washington, DC

4 IDENTIFICATION

DESCRIBE VIEW, DIRECTION, ETC. IF DISTRICT, GIVE BUILDING NAME & STREET walls of Spanish bombproof, taken from the southwest

PHOTO NO.



UNITED STATES DEPARTMENT OF THE INTERIOR NATIONAL PARK SERVICE

NATIONAL REGISTER OF HISTORIC PLACES PROPERTY PHOTOGRAPH FORM

FOR NPS USE ONLY
RECEIVED

DATE ENTERED

SEE INSTRUCTIONS IN HOW TO COMPLETE NATIONAL REGISTER FORMS

TYPE ALL ENTRIES -- ENCLOSE WITH PHOTOGRAPH

1 NAME

HISTORIC Fort San Marcos de Apalache

AND/ORCOMMON San Marcos de Apalache

2 LOCATION

CITY, TOWN St. Marks

___VICINITY OF

Wakulla

COUNTY Florida

STATE

3 PHOTO REFERENCE

PHOTO CREDIT Blanche Higgins Schroer, NPS

DATE OF PHOTO February 1975

NEGATIVE FILEDWAT Historic Sites Survey, NPS Washington, DC

4 IDENTIFICATION

DESCRIBE VIEW, DIRECTION, ETC. IF DISTRICT, GIVE BUILDING NAME & STREET

west bank of the St. Marks River, taken from the south, remains of wooden stockade wall exposed.



UNITED STATES DEPARTMENT OF THE INTERIOR
NATIONAL PARK SERVICE

NATIONAL REGISTER OF HISTORIC PLACES PROPERTY PHOTOGRAPH FORM

FOR NPS USE ONLY

RECEIVED

DATE ENTERED

SEE INSTRUCTIONS IN HOW TO COMPLETE NATIONAL REGISTER FORMS TYPE ALL ENTRIES -- ENCLOSE WITH PHOTOGRAPH

1 NAME

Fort San Marcos de Apalache

AND/ORCOMMON Fort San Marcos de Apalache

2 LOCATION

CITY TOWN St. Marks

_vicinity of Wakulla county Florida

3 PHOTO REFERENCE

PHOTO CREDIT Blanche Higgins Schroer

DATE OF PHOTO February 1975

NEGATIVE FILED AT Historic Sites Survey, NPS Washington, DC

4 IDENTIFICATION

DESCRIBE VIEW, DIRECTION, ETC. IF DISTRICT, GIVE BUILDING NAME & STREET

PHOTO NO.

STATE

entrance to park, museum and landscaped portion of the park, taken from the east

INT: 2983-75



> UNITED STATES DEPARTMENT OF THE INTERIOR NATIONAL PARK SERVICE

NATIONAL REGISTER OF HISTORIC PLACES PROPERTY PHOTOGRAPH FORM

FOR NPS USE ONLY RECEIVED

SEE INSTRUCTIONS IN HOW TO COMPLETE NATIONAL REGISTER FORMS TYPE ALL ENTRIES -- ENCLOSE WITH PHOTOGRAPH

NAME

HISTORIC Fort San Marcos de Apalache

AND/OR COMMON

Fort San Marcos de Apalache

LOCATION

CITY TOWN St. Marks

DATE ENTERED

STATE

PHOTO REFERENCE

PHOTO CREDIT Blanche Higgins Schroer, NPS DATE OF PHOTO February 1975

NEGATIVE FILED AT Historic Sites Survey, NPS, Washington, D.C.

IDENTIFICATION

DESCRIBE VIEW, DIRECTION, ETC. IF DISTRICT, GIVE BUILDING NAME & STREET


PHOTO NO.

superintendent Bill Russell at rear of museum



UNITED STATES DEPARTMENT OF THE INTERIOR NATIONAL PARK SERVICE

NATIONAL REGISTER OF HISTORIC PLACES PROPERTY PHOTOGRAPH FORM



SEE INSTRUCTIONS IN HOW TO COMPLETE NATIONAL REGISTER FORMS

TYPE ALL ENTRIES -- ENCLOSE WITH PHOTOGRAPH

1 NAME

HISTORIC

Fort San Marcos de Apalache

AND/OR COMMON

Fort San Marcos de Apalache

2 LOCATION

CITY, TOWN

____VICINITY OF

COUNTY Wakulla

STATE Florida

3 PHOTO REFERENCE

St. Marks

PHOTO CREDIT Blanche Higgins Schroer, NPS

DATE OF PHOTO February 1975

NEGATIVE FILED AT

Historic Sites Survey, NPS, Washington, D.C.

4 IDENTIFICATION

DESCRIBE VIEW, DIRECTION, ETC. IF DISTRICT, GIVE BUILDING NAME & STREET


PHOTO NO.

west bank of St. Marks River, taken from the south (from the point)



UNITED STATES DEPARTMENT OF THE INTERIOR NATIONAL PARK SERVICE

NATIONAL REGISTER OF HISTORIC PLACES PROPERTY PHOTOGRAPH FORM



SEE INSTRUCTIONS IN HOW TO COMPLETE NATIONAL REGISTER FORMS TYPE ALL ENTRIES -- ENCLOSE WITH PHOTOGRAPH

1 NAME

HISTORIC

Fort San Marcos de Apalache

AND/OR COMMON FORT San Marcos de Apalache

2 LOCATION

CITY, TOWN

__VICINITY OF

COUNTY Wakulla STATE Florida

3 PHOTO REFERENCE

PHOTO CREDIT National Park Service

DATE OF PHOTO ca. 1935

NEGATIVE FILED AT Historic Sites Survey, NPS Washington, D.C.

4 IDENTIFICATION

DESCRIBE VIEW, DIRECTION, ETC. IF DISTRICT, GIVE BUILDING NAME & STREET

PHOTO NO.

Bastion wall on east bank of Wakulla River



UNITED STATES DEPARTMENT OF THE INTERIOR

NATIONAL REGISTER OF HISTORIC PLACES PROPERTY PHOTOGRAPH FORM

FOR NPS USE ONLY
RECEIVED

DATE ENTERED

SEE INSTRUCTIONS IN HOW TO COMPLETE NATIONAL REGISTER FORMS

TYPE ALL ENTRIES -- ENCLOSE WITH PHOTOGRAPH

1 NAME

HISTORIC

Fort San Marcos de Apalache

AND/OR COMMON Fort San Marcos de Apalache

2 LOCATION

CITY, TOWN

St. Marks

___VICINITY OF

COUNTY Wakulla STATE Florida

PHOTO NO

3 PHOTO REFERENCE

PHOTO CREDIT Blanche Higgins Schroer, NPS


DATE OF PHOTO February 1975

NEGATIVE FILED AT Historic Sites Survey, NPS Washington, DC

4 IDENTIFICATION

DESCRIBE VIEW, DIRECTION, ETC. IF DISTRICT, GIVE BUILDING NAME & STREET

Bastion wall, taken from the southwest (from the boardwalk)



> UNITED STATES DEPARTMENT OF THE INTERIOR NATIONAL PARK SERVICE

NATIONAL REGISTER OF HISTORIC PLACES PROPERTY PHOTOGRAPH FORM

FOR NES USE ONLY RECEIVED DATE ENTERED

SEE INSTRUCTIONS IN HOW TO COMPLETE NATIONAL REGISTER FORMS TYPE ALL ENTRIES -- ENCLOSE WITH PHOTOGRAPH

NAME

HISTORIC Fort San Marcos de Apalache

AND/OR COMMON Fort San Marcos de Apalache

LOCATION

CITY, TOWN St. Marks

VICINITY OF

COUNTY Wakulla.

STATE Florida

February 1975

PHOTO REFERENCE

PHOTO CREDIT Blanche Higgins Schroer, NPS

NEGATIVE FILED AT Historic Sites Survey, NPS Washington, DC

DATE OF PHOTO

IDENTIFICATION

DESCRIBE VIEW, DIRECTION, ETC. IF DISTRICT, GIVE BUILDING NAME & STREET

PHOTO NO.

Confederate earthworks (right), taken from the east



UNITED STATES DEPARTMENT OF THE INTERIOR
NATIONAL PARK SERVICE

NATIONAL REGISTER OF HISTORIC PLACES PROPERTY PHOTOGRAPH FORM

FOR NPS USE ONLY
RECEIVED

DATE ENTERED

SEE INSTRUCTIONS IN HOW TO COMPLETE NATIONAL REGISTER FORMS

TYPE ALL ENTRIES -- ENCLOSE WITH PHOTOGRAPH

1 NAME

HISTORIC

Fort San Marcos de Apalache

AND/OR COMMON

Fort San Marcos de Apalache

2 LOCATION

CITY, TOWN

St. Marks

___VICINITY OF

COUNTY Wakulla

STATE Florida

3 PHOTOREFERENCE

PHOTO CREDIT Blanche Higgins Schroer, NPS

DATE OF PHOTO February 1975

NEGATIVE FILED AT Historic Sites Survey, NPS Washington, DC

4 IDENTIFICATION

DESCRIBE VIEW, DIRECTION, ETC. IF DISTRICT, GIVE BUILDING NAME & STREET

PHOTO NO.

magazine, taken from the northwest



> UNITED STATES DEPARTMENT OF THE INTERIOR NATIONAL PARK SERVICE

NATIONAL REGISTER OF HISTORIC PLACES PROPERTY PHOTOGRAPH FORM

FOR NPS USE ONLY RECEIVED DATE ENTERED

SEE INSTRUCTIONS IN HOW TO COMPLETE NATIONAL REGISTER FORMS TYPE ALL ENTRIES -- ENCLOSE WITH PHOTOGRAPH

NAME

HISTORIC

Fort San Marcos de Apalache

AND/OR COMMON Fort San Marcos de Apalache

LOCATION

city, town St. Marks

VICINITY OF

Wakulla.

COUNTY

DATE OF PHOTO

Florida

STATE

February 1975

PHOTO REFERENCE

PHOTO CREDIT

Blanche Higgins Schroer, NPS

NEGATIVE FILED AT Historic Sites Survey, NPS Washington, DC

IDENTIFICATION

DESCRIBE VIEW, DIRECTION, ETC. IF DISTRICT, GIVE BUILDING NAME & STREET

PHOTO NO.

limestone wall of Spanish bombproof, taken from the west



UNITED STATES DEPARTMENT OF THE INTERIOR NATIONAL PARK SERVICE

NATIONAL REGISTER OF HISTORIC PLACES PROPERTY PHOTOGRAPH FORM

FOR NPS USE ONLY
RECEIVED

DATE ENTERED

SEE INSTRUCTIONS IN HOW TO COMPLETE NATIONAL REGISTER FORMS

TYPE ALL ENTRIES -- ENCLOSE WITH PHOTOGRAPH

1 NAME

HISTORIC

Fort San Marcos de Apalache

AND/OR COMMON

Fort San Marcos de Apalache

2 LOCATION

CITY, TOWN

St. Marks

_VICINITY OF

COUNTY Wakulla STATE Florida

3 PHOTO REFERENCE

PHOTO CREDI Blanche Higgins Schroer, NPS

DATE OF PHOTO February 1975

NEGATIVE FILED AT Historic Sites Survey, NPS Washington, DC

4 IDENTIFICATION

DESCRIBE VIEW, DIRECTION, ETC. IF DISTRICT, GIVE BUILDING NAME & STREET excavated Section of limestone wall

PHOTO NO.



UNITED STATES DEPARTMENT OF THE INTERIOR NATIONAL PARK SERVICE

NATIONAL REGISTER OF HISTORIC PLACES PROPERTY PHOTOGRAPH FORM

FOR NPS USE ONLY

RECEIVED

DATE ENTERED

SEE INSTRUCTIONS IN HOW TO COMPLETE NATIONAL REGISTER FORMS

TYPE ALL ENTRIES -- ENCLOSE WITH PHOTOGRAPH

1 NAME

HISTORIC Fort San Marcos de Apalache

AND/OR COMMON Fort San Marcos de Apalache

2 LOCATION

CITY, TOWN St. Marks

___VICINITY OF

Wakulla county Florida STATE

3 PHOTO REFERENCE

PHOTO CREDIT Blanche Higgins Schroer, NPS

DATE OF PHOTO February 1975

NEGATIVE FILED AT Historic Sites Survey, NPS, Washington, DC

4 IDENTIFICATION

DESCRIBE VIEW, DIRECTION, ETC. IF DISTRICT, GIVE BUILDING NAME & STREET

PHOTO NO.

marshland, looking west towards Wakulla River from path