
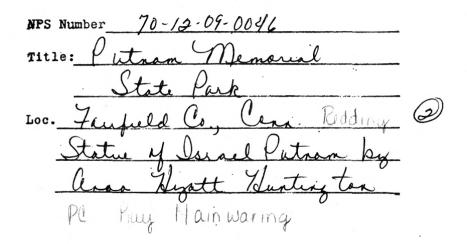



	UNITED STATES DEPARTMENT OF THE INTERIOR	STATE		
NATIONAL PARK SERVICE		Connecticut		
4	A ATIONAL REGISTER OF HISTORIC PLACES	Fairfield For NPS USE ONLY		
RECE				
	22 1970 PROPERTY PHOTOGRAPH FORM			
SLI Z	(Type all entries - attach to or enclose with photograph)	ENTRY NUMBER	DATE	
NAT	IONAL (6)	10,12,09.0046	12/291	
	NAME'R ANI.	· · ·		
S	COMMON & Putnam Memorial State Park			
+The	AND RUISTORIC:			
	LOCATION			
υ	STREET AND NUMBER:			
	Intersection of Routes 58 (Black Rock Turnpike)	and 107 (Park Road)		
	CITY OR TOWN:			
Ř	Redding			
	STATE: CODE COUNTY:		CODE	
S		rfield		
<u>ہ</u>		rfield		
S S	Connecticut 09 Fai:	rfield		
S S	Connecticut 09 Fai:	rfield		
S S	Connecticut 09 Fai: PHOTO REFERENCE PHOTO CREDIT: State Park and Forest Commission	rfield		
v Z	Connecticut 09 Fair PHOTO REFERENCE PHOTO CREDIT: State Park and Forest Commission DATE OF PHOTO: 1970 NEGATIVE FILED AT:			
S Z U U U	Connecticut 09 Fai: PHOTO REFERENCE PHOTO CREDIT: State Park and Forest Commission DATE OF PHOTO: 1970			
с Z U U U U U U U U U U U U U U U U U U	Connecticut 09 Fai: PHOTO REFERENCE PHOTO CREDIT: State Park and Forest Commission DATE OF PHOTO: 1970 NEGATIVE FILED AT: Park & Forest Commission, State Office Building			
S Z U U U	Connecticut 09 Fai: PHOTO REFERENCE PHOTO CREDIT: State Park and Forest Commission DATE OF PHOTO: 1970 NEGATIVE FILED AT: Park & Forest Commission, State Office Building DENTIFICATION DESCRIBE VIEW, DIRECTION, ETC.	, Hartford, Conn.		
S Z U U U	Connecticut 09 Fai: PHOTO REFERENCE PHOTO CREDIT: State Park and Forest Commission DATE OF PHOTO: 1970 NEGATIVE FILED AT: Park & Forest Commission, State Office Building IDENTIFICATION	, Hartford, Conn.		
S Z U U U	Connecticut 09 Fai: PHOTO REFERENCE PHOTO CREDIT: State Park and Forest Commission DATE OF PHOTO: 1970 NEGATIVE FILED AT: Park & Forest Commission, State Office Building DENTIFICATION DESCRIBE VIEW, DIRECTION, ETC.	, Hartford, Conn.		
S Z U U U	Connecticut 09 Fai: PHOTO REFERENCE PHOTO CREDIT: State Park and Forest Commission DATE OF PHOTO: 1970 NEGATIVE FILED AT: Park & Forest Commission, State Office Building DENTIFICATION DESCRIBE VIEW, DIRECTION, ETC.	, Hartford, Conn.		







UNITED STATES DEPARTMENT OF THE INTERIOR NATIONAL PARK SERVICE NATIONAL REGISTER OF HISTORIC PLACES			
PROPERTY PHOTOGRAPH FORM FOR NPS USE ONLY			
(Type all entries - attach to or enclose with photograph) TO, 12, 09, 0046 12, 29/-20 1. NAME			
COMMON: Putnam Memorial State Park			
LOCATION			
STREET AND NUMBER: Intersection of Routes 58 (Black Rock Turnpike) and 107 (Park Road) CITY OR TOWN:			
Redding			
Connecticut CODE COUNTY:			
3. PHOTO REFERENCE			
PHOTO CREDIT: Ray Mainwaring			
DATE OF PHOTO: 1970			
603 Wilmot Avenue, Bridgeport 7, Conn. REGISIE			
4 IDENTIFICATION			
The monument with cannon in foreground: view from southeast to northwest.			

CONN. STATE PARK & FOREST COMMISSION State Office Bldg., Hartford, Conn.