


Form No. 10-301a (Rev. 10-74)

#### UNITED STATES DEPARTMENT OF THE INTERIOR NATIONAL PARK SERVICE

## NATIONAL REGISTER OF HISTORIC PLACES PROPERTY PHOTOGRAPH FORM



SE	E INSTRUCTIONS IN HOW TO COMPLE TYPE ALL ENTRIES IENC	ETE NATIONAL REGISTE CLOSE WITH PHOTOGRA	R FORMS	
1 NAME				
HISTORIC	Stony Point Battlefield			
AND/OR COMMON	Stony Point Battlefield Res	ervation		
2 LOCATION	V			
CITY, TOWN	VICINITY OF Stony Point	county Rockland	state New York	
<b>3 PHOTO RE</b>	EFERENCE			
PHOTO CREDIT	R. E. Greenwood	DATE OF PHOTO	0 1975	
NEGATIVE FILED AT	NEGATIVE FILED AT Historic Sites Survey, National Park Service, 1100 L Street NW., Washington, D.C. 20240			
4 IDENTIFIC	CATION	it was and		
DESCRIBE VIEW, DIRECTION, ETC. IF DISTRICT, GIVE BUILDING NAME & STREET PHOTO				
View east from the western wall of the British fort.				

The marker to the left of the lighthouse indicates the site of the American blockhouse.


INT: 2983-75



Form No.-10-301a (Rev. 10-74)

> UNITED STATES DEPARTMENT OF THE INTERIOR NATIONAL PARK SERVICE

## NATIONAL REGISTER OF HISTORIC PLACES PROPERTY PHOTOGRAPH FORM



#### SEE INSTRUCTIONS IN HOW TO COMPLETE NATIONAL REGISTER FORMS TYPE ALL ENTRIES -- ENCLOSE WITH PHOTOGRAPH

	NAME
÷,	

HISTORIC

Stony Point Battlefield

AND/OR COMMON

Stony Point Battlefield Reservation

2	L	0	C.	A	TI	0	N
· ••							

CITY, TOWN	VICINITY OF	COUNTY	STATE	
	Stony Point	Rockland	New York	
<b>3</b> PHOTO R	EFERENCE			
PHOTO CREDIT	R. E. Greenwood	DATE OF PHOTO	1975	
NEGATIVE FILED AT	Historic Sites Survey, Nationa NW., Washington, D.C. 20240	11 Park Service, 11	00 L Street	

# **IDENTIFICATION**

DESCRIBE VIEW, DIRECTION, ETC. IF DISTRICT, GIVE BUILDING NAME & STREET

PHOTO NO.

View west over the interior of the British fort. The northwest corner of the fort is at right center.


INT: 2983-75



Form No. 10-301a (Rev. 10-74)

> UNITED STATES DEPARTMENT OF THE INTERIOR NATIONAL PARK SERVICE

## NATIONAL REGISTER OF HISTORIC PLACES PROPERTY PHOTOGRAPH FORM



	SEE INSTRUCTIONS IN HOW TO COMPLETE NATIONAL REGISTER FORMS TYPE ALL ENTRIES ENCLOSE WITH PHOTOGRAPH					
1	NAME					
	HISTORIC	Stony Point B	attlefield			
	AND/OR COMMON	Stony Point B	attlefield Reservat	ion		
2	LOCATION					
	CITY, TOWN	Stony Point		соимту Rockland	state New York	
3	<b>PHOTO REF</b>	ERENCE				
	PHOTO CREDIT	Châîles Shedd DATE OF PHOTO 1960, V 1975 R. E. Gree				
	NEGATIVE FILED AT	Historic Sites Survey, National Park Service, 1100 L Street NW., Washin tgn, D.C. 20240				
4	IDENTIFICA	TION				

DESCRIBE VIEW, DIRECTION, ETC. IF DISTRICT, GIVE BUILDING NAME & STREET

PHOTO NO.

A western slope of Stony Point; the hilltop marker indicates the site of a British redoubt.

INT: 2983-75