United States Department of the Interior

National Park Service

National Register of Historic Places Registration Form

This form is for use in nominating or requesting determinations for individual properties and districts. See instructions in National Register Bulletin, How to Complete the National Register of Historic Places Registration Form. If any item does not apply to the property being documented, enter "N/A" for "not applicable." For functions, architectural classification, materials, and areas of significance, enter only categories and subcategories from the instructions. Place additional certification comments, entries, and narrative items on continuation sheets if needed (NPS Form 10-900a).

OMB No. 1024-0018

1. Name of Property			
Historic name St. Mary's Catholic Church			
Other names/site number KHRI # 083-99			
Name of related Multiple Property Listing N/A			
2. Location			
Street & number 14920 SE 232 Road			not for publication
City or town Kinsley			vicinity
State Kansas Code KS County Hodgeman	Code	083 Zip co	Dr. 7 Tr. Martin
3. State/Federal Agency Certification			
for registering properties in the National Register of Historic requirements set forth in 36 CFR Part 60. In my opinion, the property _x _ meets does not meet be considered significant at the following level(s) of signification national statewide _x _ local Applicable Signature of certifying official/Title Patrick Zollner, Deputy SHPO Kansas State Historical Society State or Federal agency/bureau or Tribal Government In my opinion, the property meets does not meet the National Register of Historical Society In my opinion, the property meets does not meet the National Register of Historical Society	t the National Register Crit ance: e National Register Criteria 2-16-15 Date	teria. I recomme	end that this property
Signature of commenting official	Date	_	
Title State	or Federal agency/bureau or Tri	ibal Government	
4. National Park Service Certification	or redoral agonoyibareda or ri	ibar Severimon	
I hereby certify that this property is: entered in the National Register determined not eligible for the National Register		ble for the National F	
other (explain:) Bladd Signature of the Keeper	Date of Action	14115	

St. Mary's Catholic Church Name of Property

Hodgeman County, Kansas

Count	v and	State

Ownership of Property Check as many boxes as apply.)	Category of Property (Check only one box.)	Number of Resources within (Do not include previously listed resources)	
		Contributing Noncontril	buting
x private	x building(s)	1	buildings
public - Local	district		sites
public - State	site		structures
public - Federal	structure	-	objects
	object	10	Total
		Number of contributing resolisted in the National Regist	
		0	
6. Function or Use			
Historic Functions Enter categories from instructions.)		Current Functions (Enter categories from instructions.)	
Religious: Religious Facility		Social: Meeting Hall	
7 Description			
7. Description Architectural Classification		Materials	
Enter categories from instructions.)		(Enter categories from instructions.)	
		foundation: Stone: Limesto	ne
_ate 19 th & Early 20 th Century	Revivals:	walls: Stone: Limestone; Bri	ick
Late Gothic Revival			
		roof: Tile; Metal	
		other:	

United States Department of the Interior
NPS Form 10-900

St. Mary's Catholic Church

Name of Property

Hodgeman County, Kansas

County and State

Narrative Description

(Describe the historic and current physical appearance and condition of the property. Describe contributing and noncontributing resources, if applicable. Begin with **a summary paragraph** that briefly describes the general characteristics of the property, such as its location, type, style, method of construction, setting, size, and significant features. Indicate whether the property has historic integrity.)

Summary

St. Mary's Church is an early 20th century Gothic Revival-style building located the southeast corner of rural Hodgeman County at the junction of two gravel roads, approximately 7.5 miles north of Highway 50. It is approximately 14 miles northeast of Spearville (population 773, 2010), 20 miles southeast of Jetmore (population 867, 2010), and 20 miles northwest of Kinsley (population 1,457, 2010). (Figures 1 and 2) The church was built in 1904 and substantially rebuilt following a fire in 1928. The small rural church features a stone exterior, Gothic-arch windows, a red tile gable roof, and a center bell tower. The nominated area is restricted to the church and the land upon which it sits.

Elaboration

Setting

St. Mary's Church occupies a corner parcel of land at the southeast corner of 232 and F roads. Adjacent to the church is a new metal building that serves a social hall and an old school. A partially paved driveway runs north-south in front of these three buildings and is accessed from both roads. There is an associated cemetery southeast of the church that is owned separately and it is not included in the boundaries of this nomination.

The one-story, wood-frame school building is a former two-story residence moved to the site in 1943. The building, which has non-historic metal siding, has been heavily altered on the interior and exterior. It is not included in the nomination boundary for three reasons: first, it does not contribute to the architectural significance of the church that is argued in Section 8; second, it does not retain sufficient integrity to warrant nomination under any of the four criteria; and third, the new metal building was recently constructed between the school and church impacting the integrity of the overall sight. As a result, the nomination boundary is restricted to the church and the land upon which it sits.

Church

The church was erected in 1904 and was nearly destroyed from a fire January 1, 1928, leaving only the walls standing. The parishioners of the time appealed to Bishop Augustus John Schwertner for permission to rebuild the church using the remaining walls. After inspection, the architectural firm of Henry W. Brinkman and Stanley Hagan of Emporia confirmed that reusing the remaining walls was feasible. Joseph Sebacher, of Sebacher Construction Company, was hired to reconstruct the church. The parishioners were required to furnish and haul the stone and sand. The rebuilt church was dedicated December 13, 1928.

Exterior

The exterior of the church, which faces west, is made from smooth-cut limestone that was likely quarried from nearby farmsteads and carried by horse and carriage to the site. The building has a gable-front roof with red clay tiles and a central tower projecting from the front side of the building. The tower also includes the building's primary double-door entrance topped by a Gothic-arch transom complete with tracery and stained glass. The paneled wood doors are not original. Above the entrance is a small round

United States	Department of the	Interior
NPS Form 10-	900	

St. Mary's Catholic Church

Name of Property

Hodgeman County, Kansas

County and State

wood window with stained glass outlined in a lighter, tooled limestone. Prior to the 1928 fire, the tower had a square, wood-frame top with a conical roof. After the fire, this was replaced with a square, stone top with a metal steeple topped by a crucifix. The stone walls of the tower each have a single Gothicarch louvered wood vent opening. The corners of the tower are accented by projecting rough-cut stones in the style of quoins.

On either side of the projecting tower bay is a single Gothic-arch wood window with stained glass and a smooth-cut stone sill. These side bays are topped by an angled wall conforming to the slope of the gable roof behind it. The angled wall forms a short parapet topped by smooth-cut stone coping.

The north and south facades of the church each have five Gothic-arch wood windows with stained glass and a tooled stone sill, much like those on the front façade. There is a double-door cellar entrance in the ground near the rear east corner of the building along its south façade. This leads to the partial basement beneath the building.

The east (rear) facade of the building has two non-historic wood doors, one near each corner. The north door has a smooth-cut stone lintel, but the south door does not. Each entrance is accessed by a few steps. One door leads to the sacristy and the other to the servers and flower room. Centered in the wall above the doors is a small round wood window with stained glass outlined in a lighter, tooled limestone – very much like the one on the opposite front façade.

Interior

The primary double-door entrance leads into an entry foyer or vestibule. Just inside the main entrance is a wood staircase (at the southwest corner) leading to the choir loft above, which overlooks the sanctuary. There is a second double-door entrance into the sanctuary, which occupies the majority of the building interior. The sanctuary is rectangular-shaped with eight rows of oak pews on either side of a center aisle. The floors are wood surrounded by wood baseboards. The center aisle and front of the sanctuary have carpeting. The sanctuary has plaster walls with a Gothic-arch shaped ceiling. Adjacent to the entrance, at the rear of the sanctuary space, is an enclosed confessional space. There is a dais at the east (front) end of the sanctuary leading to an inset space defined by an impressive Gothic-arch ceiling. On either side of this dais is an enclosed room – one is the sacristy and the other is a servers and flower room.

There is a choir loft at the west (rear) of the sanctuary, situated above the entry foyer. The loft space spans the width of the building. The loft features a wood base with a communion-type rail and kneelers. This floor of the loft is carpeted. There is an electric organ in the loft that is still used on occasion.

The base of the Maria Altar, with an image of the Last Supper engraved in the base, remains at the front of the church. The top has been removed. It arrived from the factory of Wackner Company of La Crosse, Wisconsin, at a cost of \$900. Two side altars were made by Svoboda Church Furniture Company of Kenaunce, Wisconsin at a cost of \$470. The communion rail was donated by Reverend Anonemus and Stations of the Cross were bought from Herder Company, but in the 1960s, in order to follow the renewal of churches, the main altar was cut down and the communion rail and Stations of the Cross removed. These items were stored in a barn that eventually burned down destroying all of them. Statues of the Sacred Heart, Immaculate Conception and the Little Flower were donated by parishioners and remain today.

The basement area is an unfinished crawl space that is accessed from the exterior cellar door.

St. Mary's Catholic Church

8. Statement of Significance

Name of Property

Hodgeman County, Kansas

· · · · · · · · · · · · · · · · · · ·
County and State

Applicable National Register Criteria (Mark "x" in one or more boxes for the criteria qualifying the pro Register listing.)	Areas of Significance perty for National
A Property is associated with events that significant contribution to the broad patt history.	
B Property is associated with the lives of particular significant in our past.	persons
C Property embodies the distinctive chara of a type, period, or method of constructive represents the work of a master, or pos	tion or
artistic values, or represents a significal and distinguishable entity whose composindividual distinction.	nt1904; 1928
D Property has yielded, or is likely to yield important in prehistory or history.	Significant Dates 1904 (building built)
Criteria Considerations (Mark "x" in all the boxes that apply.) Property is:	1928 (building rebuilt) Significant Person (Complete only if Criterion B is marked above.)
A Owned by a religious institution or used purposes.	N/A
B removed from its original location.	Cultural Affiliation N/A
C a birthplace or grave.	
D a cemetery.	Architect/Builder
E a reconstructed building, object, or struc	Original: Parishioners cture. Rebuild: Brinkman & Hagan, architects
F a commemorative property.	Rebuild: Joe Sebacher, builder
G less than 50 years old or achieving sign	nificance ————

Period of Significance (justification)

within the past 50 years.

There are two periods of significance: 1904 is the year the original church was built and 1928 is when it was rebuilt to reflect its current appearance.

Criteria Considerations (justification)

St. Mary's Church meets the registration requirements for Criteria Consideration A: Religious Properties because it derives its primary significance from its architecture. The property does not derive its primary significance from associations with religious doctrine.

United States Department of the Interior
NPS Form 10-900

St. Mary's Catholic Church

Name of Property

Hodgeman County, Kansas

County and State

Narrative Statement of Significance

(Provide a summary paragraph that includes level of significance, applicable criteria, justification for the period of significance, and any applicable criteria considerations.)

Summary

St. Mary's Church is nominated to the National Register of Historic Places under Criterion C for its local significance in the area of architecture. The building was built in 1904, but suffered a devastating fire on January 1, 1928. The exterior walls were salvaged, and the building was rebuilt and dedicated in December 1928. The building is largely reflective of the late 1920s, is built with local limestone, and featuring a simplified Gothic Revival style. The church served an Irish community of parishioners within a ten-mile radius. The acreage for the church and cemetery were donated by John Gleason, who was the first person to be buried there in 1904, after he was run over by his team of horses. The cemetery remains the property of the Catholic Diocese, but the surrounding church property is owned separately. The cemetery is still maintained and used today.

Elaboration

The Kansas Legislature formed Hodgeman County in 1867 and the first settlements date to 1871. The county officially organized in 1879. The county's population peaked at just over 4,000 in 1930, having steadily climbed at every federal census since 1900. 2

The Irish congregation of St. Mary's Church was established in 1903. Before this, parishioners attended the German St. Joseph Church located five miles south. They traveled to this church, which no longer exists, by horse and buggy. In 1903, a dispute arose between the German and Irish members of old St. Joseph Parish in regard to the new location of a second church building. The Irish members wished to have the old St. Joseph church moved about two miles north, but the Germans objected. A petition was circulated and sent to the Bishop of Wichita, who sided with the Irish parishioners in their effort to relocate. This led to the construction of a new building in 1904; the cornerstone was laid May 29, 1904.

On the evening of January 1, 1928, the church suffered a major fire. One church member could see the flames from their home in Offerle to the southeast. The fire destroyed all but the walls. The parishioners approached the Bishop requesting permission to rebuild. Rejoining St. Joseph's congregation was not a feasible as before since that congregation had just completed a new church building in Offerle. The St. Mary's parishioners suggested an architect be engaged to recommend how to proceed; the Bishop agreed. The parishioners contracted with Henry W. Brinkman and Stanley Hagan of Emporia, who had just completed the new St. Joseph's Church in Offerle. The architects reported that the remaining walls could indeed be salvaged and reused in a new church building. They then hired low bidder Joseph Sebacher, who had also worked on the new St. Joseph Church) to rebuild St. Mary's with the plans and specifications provided by Brinkman and Hagan. His bid to rebuild was \$8,680. To help defray costs, parishioners hauled rock and sand to the site. Furnishings brought the total cost to around \$15,000.

http://kshs.org/geog/geog counties/view/county:HG

¹ Frank Blackmar, *Kansas: A Cyclopedia of State History, volume 1* (Chicago: Standard Pulishing Co., 1912), 859-861.

² "Hodgeman County, Kansas," Kansas Historical Society website:

³ The rural St. Joseph's church building is gone, but a small cemetery remains just southwest of the corner of Antelope / SE "A" and SE 232 roads across the county line in the far northeast corner of Ford County. In 1927, St. Joseph's built a new church at 111 W 1st Street in Offerle, Edwards County. It is not listed in the register, but has been documented in the Kansas Historic Resources inventory: # 047-4110-00001.

⁴ Hand-written church ledger, 1930, 9-10. In possession of the author. Copies on file with the nomination.

⁵ Ibid., 13-14.

⁶ Ibid., 15.

United States Department of the Interior
NPS Form 10-900

St. Mary's Catholic Church

Name of Property

Hodgeman County, Kansas

County and State

The new church building was completed and dedicated late in 1928. A dedication ceremony was held at the church on December 13, 1928, after a sermon by Reverend O'Brien from Larned. Bishop Augustus John Schwertner of Wichita confirmed 19 children that day, too.

The hand-written church ledger for the year 1932 is particularly interesting, as it reports of the "Financial Depression [that] has spread over the whole country," and its "pernicious companion a continuous drought [that] prevailed over southwestern Kansas, so that hardly any crop was expected." With this poignant introduction, the recorder seemed pleased to note that "St. Marys [sic] Congregation met both ends and made no debts." Virtually the same report was provided for the year 1933, with a note that "Twice this year theifs [sic] have attempted to break in St. Marys [sic] Church," and that one thief was successful in stealing items. By 1935, the church report mentions the bad weather and dust storms. The hand-written history ends in 1937, the Jubilee year of the Diocese. At this time, the church included 34 families. ¹⁰

St. Mary's has always been a mission church having weekly masses on Saturday or Sunday, that was conducted by a neighboring priest. It was an active church always having lectors, communion ministers, choirs, servers and very generous in their giving. The church closed in 1997 because of a lack of priests. At the time of the closing around 30 families were still involved in the church.

Architects Brinkman & Hagan

Architects Henry W. Brinkman and Stanley Hagan of Emporia teamed up with builder Joseph Sebacher on at least three Catholic church projects in the early 20th century: St. Mary's (Hodgeman County, 1928), St. Joseph's (Offerle, Edwards County, 1927), and St. Anthony's (Fowler, Meade County, 1925).

Brinkman, a German immigrant, settled with his family near Olpe, Lyon County, Kansas in 1885. Brinkman studied architecture at Kansas State College (now Kansas State University). Following graduation in 1907, he established an architecture firm in Emporia. Brinkman was a devout Catholic, and he became known for his designs of Catholic churches and related facilities. In 1925, Brinkman partnered with fellow Emporia architect Stanley Hagan. The firm's churches often feature a mixture of Romanesque and Italian Renaissance styles, such as the National Register-listed Seven Dolors Catholic Church in Manhattan and the well-known St. Joseph's Catholic Church in Damar. Brinkman and Hagan remained together for 23 years, designing more than 125 churches in the region. Brinkman retired in 1948, but the name of the firm carried on into the 1950s. 11

Gothic Revival Architecture

Seemingly countless 19th century small-town churches in Kansas reflect elements of the Gothic Revival style. The great popularity of the style can largely be traced back to the 1852 publication of architect Richard Upjohn's book of church plans entitled *Upjohn's Rural Architecture*. Some of this country's greatest examples of high-style Gothic Revival buildings were built in the two decades preceding Upjohn's publication, including Alexander Jackson Davis's New York University building (1832-1837), Henry Austin's Yale College Library (1832-1837), and Richard Upjohn's Trinity Church in New York (1839-1846). Davis, Upjohn, and Andrew Jackson Downing, in particular, stressed the "picturesque"

¹ Ibid., 18.

⁸ Ibid., 20.

⁹ Ibid., 21.

¹⁰ Ihid 25

¹¹ Larry K. Hancks, "Henry W. Brinkman, Architect," Unpublished manuscript. 1992. Copy on file in Architect Files, Cultural Resources Division, Kansas Historical Society. Citation covers entire paragraph.

United States Department of the Interior	
NPS Form 10-900	

St. Mary's Catholic Church

Name of Property

Hodgeman County, Kansas

County and State

effect" that characterizes so many Gothic Revival buildings. 12 Although the popularity of the style on residential buildings declined after the Civil War, it remained a favorite for designers of religious buildings into the 20th century.

Upjohn built several large urban churches, but his services were also requested for smaller rural churches. He hoped his book of plans, which included small frame churches, "would help meet the need for good, properly designed rural churches." High-style Gothic Revival religious buildings were typically built of stone, though wood examples are found throughout Kansas. St. Mary's Catholic Church in Hodgeman County is a stone building, though not particularly high-style. It reflects the Gothic Revival style in pointed-arch windows and entrance and central tower. The style is carried through on the interior, particularly in the arched sanctuary ceiling and niches.

Marcus Whiffen, American Architecture Since 1780: A Guide to the Styles, Revised Edition (Cambridge, MA: MIT Press, 1993), 53-60.

13 Leland M. Roth, *American Architecture: A History* (Cambridge, MA: Westview Press, 2001), 175-177.

United States Department on NPS Form 10-900	of the Interior		National Park Service / National Register of Historic Places Registration OMB No. 1024-0018
St. Mary's Catholic	Church		Hodgeman County, Kansas
Name of Property			County and State
•	aphical References		
• • •	the books, articles, and other		
	• •	-	<i>lume 1.</i> Chicago: Standard Publishing Co., 1912.
Hand-written churc	h ledger, 1930. In poss	ession of the auth	or. Copies on file with the nomination.
	Henry W. Brinkman, Arc ources Division, Kansas		ed manuscript. 1992. Copy on file in Architect Files, y.
St. Mary's Church,	Hodgeman County, 190)4-1997. N.p., ca.	1997. (Hardbound book; copy on file with nomination.)
Roth, Leland M. A	merican Architecture: A	History. Cambrid	ge, MA: Westview Press, 2001.
Whiffen, Marcus. <i>A</i> Press, 1993.		ince 1780: A Guid	le to the Styles, Revised Edition. Cambridge, MA: MIT
Previous documentati	ion on file (NPS):		Primary location of additional data:
	ination of individual listing (36	GCFR 67 has been	x State Historic Preservation Office
requested) previously listed in	the National Register		Other State agency Federal agency
previously determi	ned eligible by the National R	egister	Local government
	onal Historic Landmark ic American Buildings Survey	#	University Other
	ic American Engineering Rec		Name of repository: Kansas Historical Society
recorded by Histor	ic American Landscape Surv	ey#	
Historic Resources	Survey Number (if assi	gned):N/A_	
10. Geographical	Data		
<u> </u>			
Acreage of Prope	rty 7.4 acres		
	ongitude coordinates (pordinates on a continua		ates.
(Place additional co Latitude/Longitud Datum if other thar	pordinates on a continuate le Coordinates n WGS84:		ates.
(Place additional co Latitude/Longitud Datum if other thar	pordinates on a continuate le Coordinates		ates.
(Place additional control of the con	pordinates on a continuate le Coordinates n WGS84:		ates.
(Place additional co Latitude/Longitud Datum if other than (enter coordinates	oordinates on a continua le Coordinates n WGS84: to 6 decimal places)	ation page.)	
(Place additional content of the con	de Coordinates Ne WGS84: to 6 decimal places)	ation page.) 3 Latit	
(Place additional collaboration of the collaboratio	de Coordinates Ne WGS84: to 6 decimal places)	ation page.)	ude: Longitude:

The nominated property includes the church building and the land upon which it sits. It is located on a 7.4-acre parcel in the NW 1/4 of NW 1/4 of NW 1/4 of Section 9 Township 24S Range 21W described by the Hodgeman County Appraiser records as follows: NW/4-NW/4-NW/4 LESS BEG SE COR NW/4-NW/4-NW/4, TH W236.8', N345.9', E235.6', S345.2' LESS R/W.

Boundary Justification (explain why the boundaries were selected)

The nominated area includes the extant property that retains integrity and contributes to the significance of St. Mary's Church.

11. Form Prepared By				
name/title	Joan L. Hogan (KSHS edits)			

National Park Service / National Register of Historic Places Registration	Form
OMB No. 1024-0018	

	atholic Church				ounty, Kansas	
Name of Proper	•			y and State		
organization	St. Mary's He	itage Foundation	date	Septemb	per 2014	
street & num	ber <u>14630 SE</u>	231 Road	telep	none		
city or town	Spearville		state	· KS	zip code 67876	
e-mail						
Property Ov	vner: (complete t	his item at the request of the SHF	PO or FPO)			
		-	,			
-	St. Mary's Herita					
street & num	ber <u>N14920 S</u>	E 232 Road	telep	none		
city or town	Kinsley		state	KS_	zip code 67547	
properties for lis benefit in accord Estimated Bure instructions, gat this form to the	sting or determine e dance with the Nation den Statement: Pu thering and maintain	ligibility for listing, to list properties, onal Historic Preservation Act, as a ublic reporting burden for this form i	and to amend existing listing mended (16 U.S.C.460 et significant existing the form. Direct community and the form. Direct community and the form.	ngs. Respo eq.). hours per r ments regar	egister of Historic Places to nominate nse to this request is required to obtain response including time for reviewing ding this burden estimate or any aspect NW, Washington, DC.	
		with the completed form:				
Submit the it	bilowing items w	ith the completed form:				
Photogr	aph Log					
Name of	Property:	St. Mary's Church				
City or V	icinity:	Offerle vicinity				
County:	Hodgeman		State: Kansas			
County.	Tiougeman		Otate. Nansas			
Photogra	apher:	Sarah J. Martin				
Date Pho	otographed:	13 November 2014			-	
1 of 14 2 of 14	Distant shot West (front)	oh(s) and number, include de of church, camera facing SE façade of church, camera fa	E acing SE	ating dire	ction of camera:	
3 of 14 4 of 14		façade of church, camera fa of south (side) and east (rea		amera fac	sing NW	
5 of 14		of east (rear) and north side				
6 of 14	Typical san	ctuary window on north side,	camera facing S	_		
7 of 14 8 of 14		e at northwest corner of build ctuary space, camera facing				
9 of 14		ctuary space, camera facing ctuary space, camera facing				
10 of 14		s in sanctuary space, came				
11 of 14		ctuary space with loft above,				
12 of 14	Interior, san	ctuary space with loft above,	camera facing NW			
13 of 14		r on west wall of sanctuary,				
14 of 14	Interior stai	rcase in loft space, camera f	acing S			


St. Mary's Catholic Church Name of Property

Figures

Include GIS maps, figures, scanned images below.

Figure 1: Contextual Aerial Image, Google Earth, 2014.






St. Mary's Catholic Church

Name of Property

Figure 2: Close-In Aerial Image, Google Earth, 2014.

Hodgeman County, Kansas County and State



St. Mary's Catholic Church

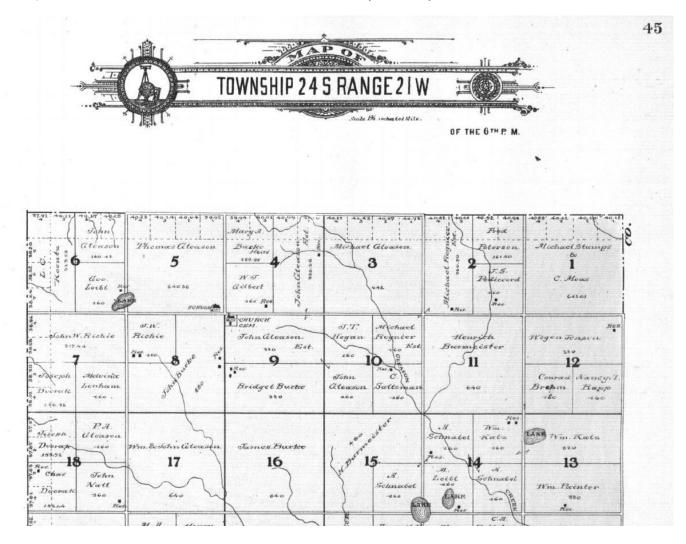
Name of Property

Hodgeman County, Kansas

County and State

Figure 3: Standard Atlas of Hodgeman County Kansas. Chicago: Geo. A. Ogle & Co. Publishers & Engravers, 1907. Source: http://www.kansasmemory.org/item/209438/page/22

This map shows the church in the northwest corner of Section 9, just three years after it was built.





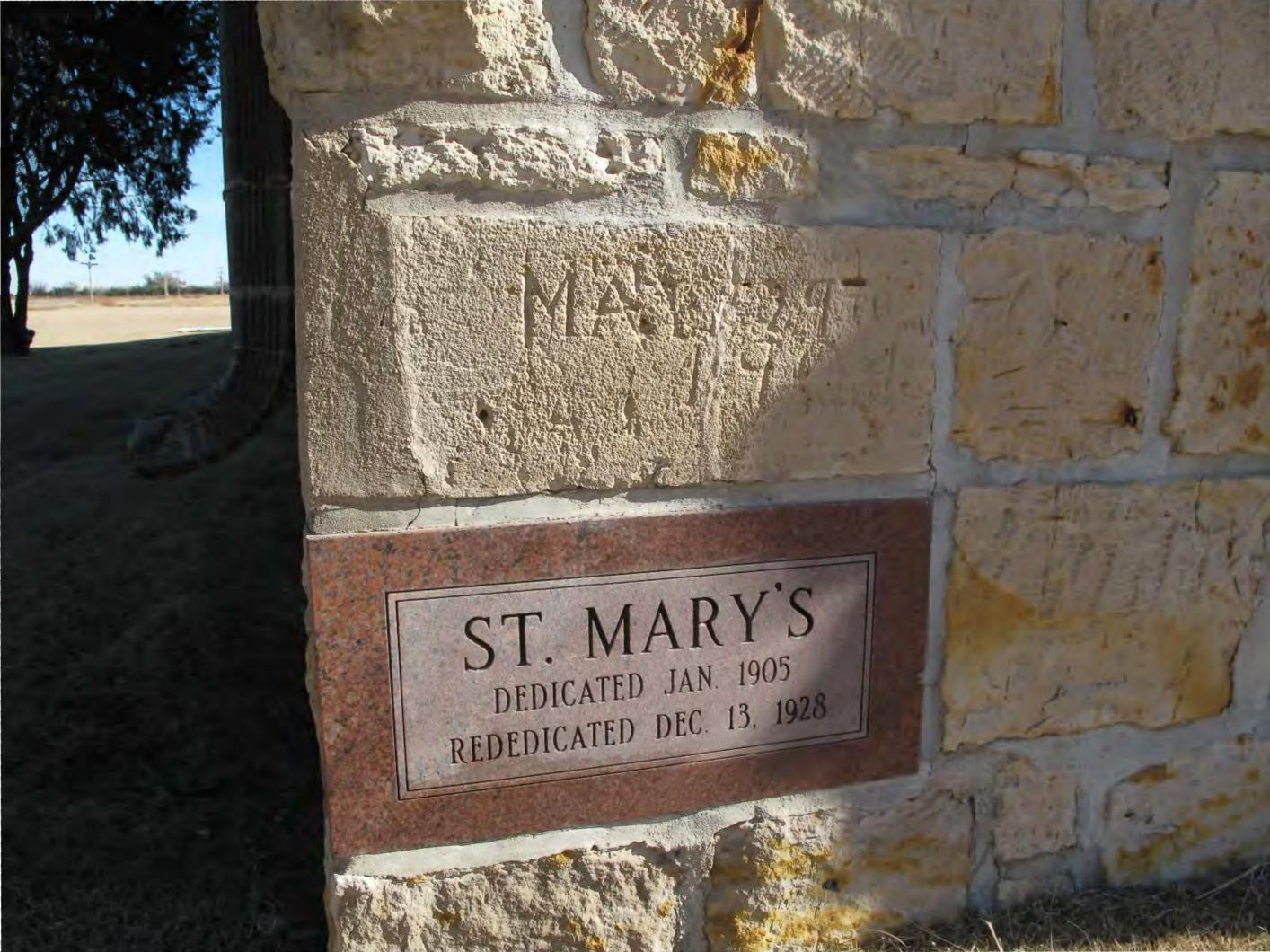


























UNITED STATES DEPARTMENT OF THE INTERIOR NATIONAL PARK SERVICE

NATIONAL REGISTER OF HISTORIC PLACES EVALUATION/RETURN SHEET

REQUESTED ACTION: NOMINATION
PROPERTY St. Mary's Catholic Church NAME:
MULTIPLE NAME:
STATE & COUNTY: KANSAS, Hodgeman
DATE RECEIVED: 2/27/15 DATE OF PENDING LIST: 3/30/15 DATE OF 16TH DAY: 4/14/15 DATE OF WEEKLY LIST: 3/30/15
REFERENCE NUMBER: 15000144
REASONS FOR REVIEW:
APPEAL: N DATA PROBLEM: N LANDSCAPE: N LESS THAN 50 YEARS: N OTHER: N PDIL: N PERIOD: N PROGRAM UNAPPROVED: N REQUEST: N SAMPLE: N SLR DRAFT: N NATIONAL: N
COMMENT WAIVER: N
ACCEPT RETURN REJECT 4:14:15 DATE
ABSTRACT/SUMMARY COMMENTS: Entered The National Reference of Flistoric Places
RECOM./CRITERIA
REVIEWER DISCIPLINE
TELEPHONE DATE
DOCUMENTATION see attached comments Y/N see attached SLR Y/N
If a nomination is returned to the nominating authority, the

nomination is no longer under consideration by the NPS.



phone: 785-272-8681 fax: 785-272-8682 cultural_resources@kshs.org

Kansas Historical Society

February 23, 2015

Paul Loether, National Register Chief National Register of Historic Places National Park Service 1201 Eye Street, N. W. 8th Floor (MS 2280) Washington, DC 20005

Re: National Register documents - New Nomination

Dear Mr. Loether:

Please find enclosed the following National Register documents:

- St. Mary's Catholic Church Hodgeman County, Kansas (new nomination)
 - Enclosed: Signed copy of the document and 2 disks with a PDF of the nomination, mapping file, and photographs
 - o The enclosed disk #1 contains the true and correct copy of the nomination.

Please do not hesitate to contact me if you have any questions. I may be reached at 785-272-8681 ext. 216 or smartin@kshs.org.

Sincerely yours,

Sarah J. Martin

National Register Coordinator

Enclosures

