National Register of Historic Places Registration Form

JAN 1 8 1989

NATIONAL REGISTER

This form is for use in nominating or requesting determinations of eligibility for individual properties or districts. See instructions in *Guidelines for Completing National Register Forms* (National Register Bulletin 16). Complete each item by marking "x" in the appropriate box or by entering the requested information. If an item does not apply to the property being documented, enter "N/A" for "not applicable." For functions, styles, materials, and areas of significance, enter only the categories and subcategories listed in the instructions. For additional space use continuation sheets (Form 10-900a). Type all entries.

(Form 10-900a). Type all entries.		on additional opaco	add dominadiidii diiddia
1. Name of Property			
nistoric name N/A			
other names/site number Independence	ce Historic District		
2. Location A 39-block area roug	inly bounded by Butler	and G Streets: Mair	<u>and Ninth Stree</u> for publication
street & number city, town Independence		NA vici	
	county Polk		
state Uregon code UR	county Polk	code 035	zip code 9735]
3. Classification			
Ownership of Property Cate	egory of Property	Number of Resources w	vithin Property
X private	building(s)	Contributing None	ontributing
 `	district	159 117	
	site	7	sites
— · — — — — — — — — — — — —	structure		structures
	object		objects
□'	Doject	160 117	
Name of related multiple property listing:		Number of contributing	
N/A		listed in the National Re	gister
1. State/Federal Agency Certification			
Oregon State or Federal agency and bureau In my opinion, the property meets	neets the procedural and profess	sional requirements set forth ster criteria. See continua tion Officer Da ion Office ster criteria. See continua	in 36 CFR Part 60. tion sheet. te 1-9-89 tion sheet.
Signature of commenting or other official		Da	te" .
State or Federal agency and bureau			
. National Park Service Certification			
hereby, certify that this property is:			
entered in the National Register.			1
See continuation sheet.	Druce g. Noble,	Ov.	3/1/89
		1	
determined eligible for the National	. ▼		
Register. See continuation sheet.			
determined not eligible for the			
National Register.			
Turns and from the Notice of Desister			
removed from the National Register.			
lother, (explain:)			
) Signature of th	o Kannar	Date of Action
	Jay Signature of th	י ייסססטיי	Date of Action

6. Function or Use	
Historic Functions (enter categories from instructions)	Current Functions (enter categories from instructions)
Domestic	Domestic
Commerce/Trade	Commerce/Trade
Agriculture	Agriculture
Education	Religion
Religion	Education
7. Description	
Architectural Classification (enter categories from instructions)	Materials (enter categories from instructions)
	foundation <u>Concrete</u> , brick
Late Victorian	wallsWood
Late 19th & 20th Century Revivals	brick; stone
Late 19th & Early 20th Century	roof <u>asphalt/shingles</u>
	other <u>wood/shingles</u>
	<u></u>

Describe present and historic physical appearance.

See Continuation Sheet.

National Register of Historic Places Continuation Sheet

Section	number	7	Page	1

The Independence Historic District is a large, irregular-shaped area located in the east section of town of Independence. The district is located in Township 8S, Range 4W, Section 21, 44, 45 in Polk County, Oregon. The district is composed of four plats; Thorp's Addition to Independence (1878), Hill's Town of Independence (1879), Patterson's First Addition (1881), and Hill's Addition to the Town of Independence (1889). The district covers a thirty-nine block area; including both commercial and residential properties. One historic site, Pioneer Park, is also included in the nomination. The commercial section of the district is along South Main Street from 'B' Street to 'D' Street. The residential section of the district extends beyond 'D' Street south along South Main Street to 'I' Street, near the Independence city limits. The majority of the residential section of the district lies west of South Main Street, one tax lot beyond Ninth Street. There are 265 individual tax lots in the district and 267 total properties classified in the district. Some properties take up more than one tax lot. There are 22 vacant properties within the district. The district includes 61 Primary Significant Contributing buildings dating from the earliest period of development through 1904; 86 Secondary Significant Contributing buildings dating from 1905-1940; 52 Historic Non-Contributing buildings; 32 Compatible Non-Historic Non-Contributing buildings; and 14 Non-Compatible Non-Contributing buildings. There are also 12 contributing garages within the district. A detailed explanation of the classification system is on page 4.

Setting

Independence, Oregon has a current population of 4,209. It is situated west of the Willamette River in Polk County, Oregon. The topography of the area is fairly regular; sloping down toward the river on the eastern boundary. The town is located along Highway No. 51, twelve miles southwest of Salem. The district takes up a large portion of

National Register of Historic Places Continuation Sheet

Section no	umber	7	Page	2
<u> </u>	WIII 11 2 2 1		5-	

of the town encompassing 98.7 acres. The area surrounding the district is made up of simple family homes, constructed during and after the historic period. Monmouth Street and South Main Street make up the spine of the historic district, intersecting at a central point in the downtown. There are a number of large street trees which line the residential streets within the district.

Boundaries

The factors in determining the boundaries for the Independence Historic District are based on the interrelationship of historical, visual, and physical factors. The original Settlement patterns and plats near the Willamette River and Ash Creek were taken into consideration. Many of the residential buildings included within the district were the homes of commercial property owners. The direct historic relationship between these commercial and residential buildings adds to the significance of the district. The visual factors which include building types, styles, and uses and were evaluated. Building groupings, setback, height, and material used in construction were also studied. Physical factors considered in boundary determination included waterways, development of major streets and railroad right-of-way, tax lot division lines, and city limits.

The Independence Historic District is irregularly bounded on the north by Butler and 'B' Streets. The eastern boundary is one tax lot deep along Main Street, extending to the north side of 'I' Street, near the southern edge of the city limits. From 'I' Street, the boundary continues north one tax lot west along the alley to 'E' Street. Between Second and Sixth Streets the boundary line extends south irregularly going as far south as 'G' Street before going north and continuing west one tax lot deep until Seventh Street. At this point the block between Monmouth and 'D' Streets is included. The western boundary line is defined by one tax lot west of Ninth Street on the south side of Monmouth Street, and Ash Creek on the north side of Monmouth.

The northern section of the district is associated with the Thorps Addition to Independence. The historic commercial area of the City starts at 'B' Street and South Main Streets. The eastern boundary defines a change in land use and topography. Large street trees on the southern section of South Main unify the streetscape and define the eastern boundary. The southern edge along Monmouth Street is defined by the continuity of size, style, and age of homes. Monmouth Street is a major spine of the district and creates a visual corridor. The western edge of the district is defined by a change in architectural character, land use, the Southern Pacific Railroad right of way, and Ash Creek.

National Register of Historic Places Continuation Sheet

Section no	umber _	7	Page	3
------------	---------	---	------	---

Architectural Character

There are a variety of building styles represented in the Independence Historic District, spanning late Nineteenth and Twentieth century architecture. Contributing building styles include: Italianate, Queen Anne, Stick Style, Commercial, Colonial Revival, American Renaissance, Bungalow, Craftsman, Spanish Colonial, Vernacular.

Both residential and commercial buildings were constructed during the primary building period between 1969 and 1904. These buildings represent the Italianate, Queen Anne, Stick and Commercial styles; many of these buildings reflect a vernacular interpretation of these styles. The residential buildings in this period of development are generally 1-2 stories in height, sided with horizontal shiplap or weatherboard. The windows are multipaned, double hung shash with simple or decorative surrounds. The details on the porches of buildings constructed during the primary period range from elaborate turned spindle work to more simple posts and balustrades.

The commercial buildings constructed during the primary period are generally 1-3 stories in height. The exterior siding material is stone, stucco, or brick. These buildings generally have flat roofs with a parapet wall or false front. Many of these buildings have storefront alterations, the upper stories on these buildings, however, remain intact.

After 1904, the Bungalow Style, Craftsman, Spanish Colonial Revival and later Vernacular buildings became more popular than the earlier styles. Characteristics of the Bungalow and Craftsman Style include low pitched gable roofs with wide, overhanging eaves, enlarged brackets, decorative purlins, large simple porch posts, and the use of stucco, shingles and brick in addition to weatherboard siding. Characteristics of the Historic Period Styles include a combination of adaptations from previous periods, reflected in embellishments of window and door detail, and the use of a combination of building materials.

The commercial buildings within the district that date from the secondary building period of development are characterized by 1-2 stories in height and the use of brick and stucco for exterior surfacing material. There is a lack of detail on the later concrete buildings from this period. Many of the alterations to the buildings include resurfacing and changes to the storefront facades. The original commercial area of the district encompasses a three block area of tightly grouped slot buildings along South Main Street.

National Register of Historic Places Continuation Sheet

Section	number	7	Page	4

There is one contributing site within the district, the Pioneer Park, located at the end of 'C' and Seventh Streets. There are twelve contributing garages associated with residences in the district. A contributing feature within the district is the number of alleys between the blocks aligned in a north and south direction.

 $F_{\mu\nu}$

There have been two historic building surveys completed for the City of Independence prior to this project. The City was first included in an Historic Building Windshield Survey which was completed in August, 1980. A Cultural Resources Inventory for the City was completed November, 1984. At this time the contract was amended to allow for further research and the preparation for an historical narrative. The final inventory document was finished June, 1985. There were, however, fifty contributing buildings not included in this inventory which had to be surveyed as part of the historic district project. The final report for the 1984 Inventory included a recommendation for historic district boundaries. These boundaries were reviewed, studied and modified as necessary for the Independence Historic District National Register document. As a result of the Inventory, the Mayor appointed an Ad Hoc Committee on Historic Preservation in March, 1985. The City of Independence established an Independence Preservation Commission in June, 1986. An ordinance relating to the protection of Primary and Secondary contributing buildings within the City was also adopted in 1986. A non-profit organization, the Independence Historic Preservation Corporation was also formed that year.

The classification of the properties within the Independence Historic District are below. The classification criteria for contributing and non-contributing buildings within the district is based on a number of considerations including: building style, type and number of alterations, building materials, setback and number of stories. There are 159 contributing and 117 non-contributing buildings within the district.

- 1. Primary Significant Contributing: Structures are classified as Primary Significant Contributing if they were built in or before 1904, and reflect the building styles and traditions characteristic of this period of development. These buildings represent the primary period of construction and development in Independence from initial settlement through 1904. The town, in a rich agricultural area, was a primary shipping point for supplies and produce along the Willamette River.
- 2. <u>Secondary Significant Contributing</u>: Structures are classified as Secondary Significant Contributing if they were built in or between

National Register of Historic Places Continuation Sheet

Section number raye	Section	number	7	Page	5
---------------------	---------	--------	---	------	---

1905 and 1940. Also buildings from the primary building period are classified as Secondary if they have been altered so they reflect styles from the secondary building period. These buildings represent the secondary period of construction when the City of Independence grew as a result of the increase in hop production and the advent of the automobile.

- 3. Historic Non-Contributing: Structures are classified as Historic Non-Contributing if they were built during either the primary or secondary periods of construction but have been so altered over time that the contributing elements (siding, windows, massing, entrances, and roof) have been lost or concealed. If their contributing elements were restored, these buildings could be reclassified as Primary or Secondary Significant.
- 4. <u>Compatible Non-Historic Non-Contributing</u>: Structures are classified as Compatible Non-Historic Non-Contributing if they were built after 1940 but are compatible architecturally (i.e. scale, materials, use) with the significant structures and the historical character of the district.
- 5. Non-Compatible Non-Contributing: Structures are classified as Non-Compatible Non-Contributing if they were built after 1940 and are incompatible architecturally (i.e. scale, materials, use) with the significant structures and the historic character of the District.
- 6. <u>Vacant</u>: Properties are classified as Vacant if there are no buildings sited on them (i.e. vacant lots, alleys, parking lots).

The properties within the Independence Historic District are listed on the following pages.

National Register of Historic Places Continuation Sheet

Section number ____7___ Page __

ADDRESS:

211 S. Main Street

CLASSIFICATION:

ASSESSOR MAP:

Primary Bruce Tuma TAX LOT: LOT:

1400 1

OWNER:

222 N. Broad Street #10

Monmouth, OR 97361 84 28AB

BLOCK:

F 3

PLAT:

Hill's Independence

STYLE: USE:

Commercial Commercial

YEAR BUILT: **ALTERATIONS:**

1885 Moderate

<u>DESCRIPTION</u>: This one story commercial building is asymmetrical in plan and has a flat roof which slopes toward the rear, and a parapet wall. The building is constructed of brick with partial brick pilasters. A brick foundation supports the building. The windows are fixed sash with decorative muntins on the north elevation. There are accordion doors to the west and an offset corner entry. There is a dentil belt course along the east and south elevations. The windows have been altered, the chimney at the parapet wall has been removed and track doors have been added to the west elevation. The building faces southeast on the corner of Main Street and "C" Street and is in fair condition.

The bank was built by J.S. Cooper in 1885. This building was Independence's first bank and was said to be" one of the most compact and neatly furnished and equipped office buildings in the state, furnished with the latest improved chronometer lock safe, and a fine large fire proof vault which has the best doors of any deposit vault in the valley". J.S. Cooper also constructed the Cooper Block located at 206 S. Main in 1895. Cooper, a prominent business person, was active in the banking business, hop industry and politics. The building later served as a tavern, the Post Office from 1901 until 1913 and Charbonneau's Meat and Grocery store.

2

ADDRESS:

215 S. Main Street

CLASSIFICATION:

Historic Non-

TAX LOT:

1500

OWNER:

Contributing Warren and Wanda Gibbs

LOT:

2

321. N. Gun Club Rd. Independence, OR. 97351

ASSESSOR MAP:

84 28AB

BLOCK: STYLE:

Commercial

PLAT: YEAR BUILT: Hill's Town Ca.1916

USE:

Commercial

ALTERATIONS:

Major

(Same building as 223, 227 S. Main Street.)

National Register of Historic Places Continuation Sheet

Section number _____7 Page ____7

3,4

ADDRESS:

223, 227 S. Main Street

CLASSIFICATION:

History Non-

TAX LOT:

1600, 1700

OWNER:

Contributing
Steven and Leticia Gal

TOI

3,4

2659 Liberty Rd

Dallas, OR 97338

84 28AB

BLOCK:

2

PLAT:

Hill's Town

STYLE:

Commercial

YEAR BUILT:

ASSESSOR MAP:

Ca. 1916

USE:

Commercial

ALTERATIONS:

Major

<u>DESCRIPTION</u>: This one and one half story commercial building is rectangular in plan and has a flat roof. Roman brick siding clads the bulkhead and wood shakes sheath the exterior. A concrete foundation supports the building. The windows are fixed pane commercial with new aluminum frames. There is a projecting shingle falsefront mansard roof which is a later addition. The storefront was altered ca. 1960 and the brick bulkhead was installed in 1951. The building faces west on Main Street and is in good condition.

The building is divided into three stores and has had a number of tenants. The center store (223 S. Main) has been in continuous use as a barber shop since 1916. It was originally occupied by Red William's Barber Shop and in 1927 it was renamed the Modern Barber Shop by Forman Huntley. Cliff Harden bought the business in December 1950 and still occupies the building. The northernmost store (215 S. Main) was a shoe store for a long time and is now occupied by a mountaineering store. The southernmost store (227 S. Main) was occupied by a number of restaurants including Nedreys and Hazel's Cafe. Clyde Wunder and Charles Wilson remodeled the building for a restaurant in the 1940's.

5

ADDRESS:

235 S. Main Street

CLASSIFICATION:

Primary

TAX LOT:

1800

OWNER:

PLAT:

Mary Lou Bartosz

LOT:

ີ

770 Glen Creek Rd.NW

Salem, OR 97304

BLOCK:

3

ASSESSOR MAP:

84 28AB

STYLE:

Commercial

YEAR BUILT:

Hill's Town Ca. 1900

USE:

Commercial

ALTERATIONS:

Moderate

National Register of Historic Places Continuation Sheet

Ca. 1959

Major

YEAR BUILT:

ALTERATIONS:

Section number	7	Page	8			

DESCRIPTION: This two story commercial building is rectangular in plan and has a flat roof with a falsefront capped with tile. Stucco and a vertical wood panel sheath the exterior. The windows are fixed pane commercial, and there is a recessed entry way. The storefront has been altered and vertical wood panels added. The building faces east on Main Street and is in fair condition.

An historic photo shows the building as being occupied by a meat market around 1910. It retained it's historic function through the years. Holecheck Meat Market occupied the building from 1935 until 1950. At one time Nedrey's restaurant was located in the building.

ADDRESS: CLASSIFICATION:	NA Vacant	TAX LOT:	1902
OWNER:	BPOE #1950 289 S. Main Street Independence, OR 97351	LOT:	NA NA
ASSESSOR MAP:	84 28AB	BLOCK:	3
PLAT:	Hill's Town	STYLE:	NA
YEAR BUILT:	NA	USE:	NA
ALTERATIONS:	NA		•
			•
7			
ADDRESS:	259 S. Main Street		
CLASSIFICATION:	Compatible Non- Contributing	TAX LOT:	1903
OWNER:	John and Pauline Piper	LOT:	3
	182 Connecticut Ave. SE Salem,OR 97301		
ASSESSOR MAP:	84 28ÁB	BLOCK:	3
PLAT:	Hill's Town	STYLE:	Commercial

<u>DESCRIPTION</u>: This one story commercial building is rectangular in plan and has a flat roof with a falsefront. An awning is on the main elevation. The building is constructed of brick. The windows are fixed pane commercial. There is a mural of pioneer scenes on a wall to the north of the building. The building faces west on Main Street and is in good condition.

USE:

Commercial

National Register of Historic Places Continuation Sheet

Section	number	7	Page	9
OGULUII			3-	

The site was previously occupied by Ma Ray Restaurant. The current building is occupied by John Piper's Barbershop.

8

ADDRESS:

265 S. Main Street

CLASSIFICATION:

Historic Non-

TAX LOT:

2000

OWNER:

Contributing. Ruth P. Fulmer

LOT:

3

1140 Parkway Dr. NW

Salem, OR 97304

ASSESSOR MAP:

84 28AB

BLOCK:

F3

PLAT:

Hill's Town

STYLE: USE:

Commercial Commercial

YEAR BUILT: **ALTERATIONS:** Ca. 1915

Major

DESCRIPTION: This one and one half story commercial building is rectangular in plan and has a flat roof and a parapet wall. The building is constructed of brick with an uncoursed stone bulkhead. A concrete foundation supports the building. The windows are fixed pane commercial and the retail base has been altered. A raised brick "W" embellishes the front elevation which has a brick cornice and drip course. There is a full width shake shed awning on the facade, which is an alteration to the building. The building faces west on Main Street and is in fair condition.

The building has retained its historic use as a tavern since it was built around 1915. Various taverns have occupied the building including Frank Smith's Tavern and the Club Tavern.

ADDRESS:

289 S. Main Street

CLASSIFICATION:

Compatible Non-

TAX LOT:

2101

OWNER:

Contributing Elks Lodge #1950

LOT:

289 S. Main Street

ASSESSOR MAP:

Independence, OR 97351 84 28AB

BLOCK:

PLAT:

Hill's Town Ca. 1980

STYLE:

Modern Commercial

YEAR BUILT: **ALTERATIONS:**

None

USE:

Fraternal Lodge

National Register of Historic Places Continuation Sheet

		7	D	1 0
Section	number		Page	

DESCRIPTION: This two story lodge building is square in plan and has a flat roof with an angled cornice. The building is constructed of brick. A concrete foundation supports the building. There is a porthole window and an arched window on the main elevation. The porthole window has a stained glass Elks Lodge insignia. The building has raised brick arches and an arched entry way. The building faces west on Main Street and is in excellent condition.

10

ADDRESS:

301-319 S. Main Street

CLASSIFICATION:

Primary

TAX LOT:

2200

OWNER:

Lyon's Lodge #29

LOT:

c/o L.B. Howard 210 Stadium Dr. S.

Monmouth, OR. 97361

ASSESSOR MAP:

84 28AB

BLOCK:

F 4

PLAT:

STYLE:

Commercial

YEAR BUILT:

Hill's Town Ca. 1892, 1898, 1914

USE:

Commercial

ALTERATIONS:

Moderate

DESCRIPTION: This two story commercial building is L shaped in plan and has a flat roof. The building is constructed of brick and is supported by a brick and concrete foundation. The windows are one over one double hung wood sash with segmental arches and label moldings. The retail base has been altered. There is a soldier pattern brick belt course and brick pilasters on the main elevation. The flat canopy is supported by turned posts and has a turned balustrade on the upper level. The building faces west on Main Street at the intersection of Monmouth-Independence Highway. The building is in good condition.

The original portion of the Masonic Lodge was built in 1892 and the second story was used by the Lyon Lodge No. 29, Ancient Free and Accepted Masons, the second oldest fraternal organization in Polk County. The first meeting of the lodge was held December 2,1859 in which the lodge was named after the first Worshipful Master, Lemuel Lyon, a dry goods dealer who helped form the Masonic Lodges in Oregon and California. In 1902 the first floor was used as an agricultural implements store and in 1913 a moving picture theater is indicated on the site later. A hardware store occupied the first floor. Two additions were made to the building; the central portion was built in 1898 and the northernmost portion was constructed in 1914.

National Register of Historic Places Continuation Sheet

Section number	7	Page	11
----------------	---	------	----

11

ADDRESS:

413 S. Main Street

CLASSIFICATION:

Historic Non-

TAX LOT:

200

OWNER:

Contributing

Harlan Conkey 820 NW Front #614 LOT:

1

ASSESSOR MAP:

Portland, OR 97209 84 28AC

BLOCK:

PLAT:

Hill's Town Ca. 1900

STYLE: USE:

Vernacular Residential

YEAR BUILT: **ALTERATIONS:**

Major

DESCRIPTION: This one and one half story residence is rectangular in plan with additions. It has a truncated gable roof with gable dormers which is covered with composition shingles. Fire retardant shingles sheath the exterior. A concrete foundation supports the building. The windows are paired and tripled one over one double hung wood sash and fixed pane. There is an entry porch with a hip roof and boxed columns. There are exposed rafters. There is a large addition to the south and the porch is also a later addition. The building faces west on the corner of Main Street and "D" Street and is in fair condition.

Early residents of the building were the Cravens, who occupied the building around 1902. Cravens owned the Craven Building located at 226 South Main and operated a confectionary store in the building for years.

12

ADDRESS:

435 S. Main Street

CLASSIFICATION:

Primary

TAX LOT:

300

OWNER:

Joseph Wright Haugstad

LOT:

435 S. Main Street

Independence, OR.97351

F5 BLOCK:

ASSESSOR MAP:

84 28AC

STYLE:

Vernacular

PLAT: YEAR BUILT: Hill's Town Ca.1888

USE:

Residential/

ALTERATIONS:

Minor

Commercial

<u>DESCRIPTION:</u> This one and one half story residence is T shaped in plan and an intersecting gable roof with a catslide rear extension. The roof material is composition shingle. Narrow shiplap siding sheaths the south wing and second floor of the front gable; narrow tongue and groove siding sheath the north wing and first floor of the front gable. There are cornerboards with caps. The windows are one over one double hung wood sash with projecting comice. There is a vertical panel door and a glazed horizontal panel door.

12

United States Department of the InteriorNational Park Service

National Register of Historic Places Continuation Sheet

Section	number	- 7	Page	12
Obcubii	HUNNOL			

The corner entry porch has a hip roof and is supported by turned posts. The corner entry was added c. 1895. The building faces west on Main Street and is in good condition.

The building was constructed by Cooper in 1888. A later occupant was Gid Newton, who resided in the building in the 1920's. Newton owned a hop yard in the area.

ADDRESS: CLASSIFICATION: OWNER:	NA Vacant Richard O. Brust, M.D. 1309 Rhoda Lane	TAX LOT: LOT:	400 NA
ASSESSOR MAP: PLAT: YEAR BUILT: ALTERATIONS:	Independence, OR 97351 84 28AC Hill's Town NA NA	BLOCK: STYLE: USE:	5 NA NA
14 ADDRESS:	485 S. Main Street	TAVIOT	500
CLASSIFICATION: OWNER:	Secondary Martin and Bernice Fratzke Delayne Paulsen 669 "C" Street	TAX LOT: LOT:	500 4
ASSESSOR MAP: PLAT: YEAR BUILT: ALTERATIONS:	Independence, OR 97351 84 28AC Hill's Town Ca. 1930 Minor	BLOCK: STYLE: USE:	5 Commercial Commercial

<u>DESCRIPTION</u>: This one story garage is rectangular in plan and has a flat roof with a stepped side parapet. Shiplap siding sheaths the exterior. A concrete foundation supports the building. The windows are fixed pane. There are two sets of garage doors. The building faces west on Main Street and is in poor condition.

This building has retained the original function as a garage/repair shop since its construction around 1930. Frances Holt owned the building in 1937 and operated a garage. Lyle Storey owned the building in the 1940's to the 1950's when it was sold to Martin Fratzke.

National Register of Historic Places Continuation Sheet

Section number _____7 Page __13____

15			
ADDRESS:	NA		
CLASSIFICATION:	Vacant	TAX LOT:	800
OWNER:	Erling and Helen Haugsted	LOT:	NA
	69850 Hwy. 111 #5		
	Rancho Mirage, CA 92270		
ASSESSOR MAP:	84 28AC	BLOCK:	7
PLAT:	Hill's Town	STYLE:	NA
YEAR BUILT:	NA	USE:	NA
ALTERATIONS:	NA		
		. Na series de la companya del companya del companya de la company	
· .			
16			
ADDRESS:	NA		
CLASSIFICATION:	Vacant	TAX LOT:	900
OWNER:	Erling and Helen Haugsted	LOT:	NA
	69850 Hwy. 111 #5		
	Rancho Mirage, CA 92270		
ASSESSOR MAP:	84 28AC	BLOCK:	8
PLAT:	Hill's Town	STYLE:	NA
YEAR BUILT:	NA	USE:	NA
ALTERATIONS:	NA	•	
17			
ADDRESS:	NA		
CLASSIFICATION:	Vacant	TAX LOT:	1000
OWNER:	Erling and Helen Haugsted	LOT:	NA
	69850 Hwy. 111 #5		
4.000000000000000000000000000000000000	Rancho Mirage, CA 92270		_
ASSESSOR MAP:	84 28AC	BLOCK:	9
PLAT:	Hill's Town	STYLE:	NA
YEAR BUILT:	NA	USE:	NA
ALTERATIONS:	NA	GARAGE:	Contributi

National Register of Historic Places Continuation Sheet

7 Page __14_ Section number ___

18

ADDRESS:

838 S. Main Street

CLASSIFICATION:

Secondary Beatrice A. Wolfe TAX LOT: LOT:

13600

OWNER:

838 S. Main Street

Independence, OR. 97351

84 28BD

ASSESSOR MAP:

ALTERATIONS:

Hill's Town

BLOCK: STYLE:

20 Craftsman

PLAT: YEAR BUILT:

Ca. 1914 Moderate

USE: **GARAGE:**

Residential Contributing

DESCRIPTION: This one and one half story residence is rectangular in plan with an extension to the rear. It has a gable roof with a projecting gable entry and gable dormer. The roofing material is composition shingles. Asbestos shingles cover the original siding. A concrete foundation supports the residence. The windows are one over one double hung wood sash. The front door is panelled and glazed, flanked by fixed sidelights. The porch and projecting gable have elephantine square supports set on battered concrete pedestals with ionic caps. There is a pergola on the east elevation and a polychrome brick end wall chimney. There are large rafters and oversized bargeboards on the main elevation. The building faces east on Main Street and is in excellent condition.

There is a two car contributing detached garage with shiplap siding and a battered concrete raised foundation. The building is covered with a hip roof with intersecting twin gables on the front elevation. Brackets decorate the gable ends. The garage is associated with 814 and 838 S. Main Street.

The building was constructed by Alma and Arch Sloper in 1914. Arch Sloper was born in Independence in 1879. He married Hattie Miller in 1908. Arch and brother Buzz operated a farm six miles south of Independence and also owned a hardware store in Independence with Bill Cockle. The Slopers resided in the building from 1914 to 1919 when they returned to farming. Sloper designed the Sloper Hop Plow which was used extensively by the leading hop growers of Oregon, Washington and British Columbia. Other hop machinery that Sloper developed include an electric hop bailer, hop spraying equipment, a hop hoeing machine, hop drying fans and a hop duster.

19

ADDRESS:

814 S. Main Street

CLASSIFICATION:

Secondary Tom and Charlene Girard TAX LOT: LOT:

13500

1

OWNER:

814 S. Main Street

Independence, OR. 97351

National Register of Historic Places Continuation Sheet

Section number _____7___ Page __15

ASSESSOR MAP:

84 28BD

PLAT:

Hill's Town

YEAR BUILT:

Ca. 1914

BLOCK: STYLE:

Bungalow

ALTERATIONS:

None

USE: Residential

DESCRIPTION: This one and one half story residence is rectangular in plan. It has an intersecting gable roof and a gabled dormer with flared eaves covered with composition shingles. Narrow weatherboard siding sheaths the exterior. A wooden watertable caps the concrete foundation. The windows are one over one double hung wood sash, and casement windows in the dormer. There is a rectangular bay window on the main elevation. There is a recessed full length porch with a segmental arch tie beam, massive square posts and solid balustrade. There are also exposed notch-end rafters and unusual flared bargeboards on this elevation. The building faces east on the corner of Main Street and "H" Street and is in excellent condition.

The residence was built by William H. Cockle around 1914. Cockle established a partnership with Chester Sloper, his brother-in-law, and opened the Sloper Bros. and Cockle hardware store in downtown Independence.

20

ADDRESS:

786 S. Main Street

CLASSIFICATION:

Secondary

TAX LOT: 9300

OWNER:

Richard G. Hirsch

P.O. Box 265

Independence, OR. 97351

ASSESSOR MAP:

84 28BD

BLOCK:

LOT:

Bungalow

PLAT:

Hills' Town

STYLE:

YEAR BUILT:

USE:

Residential

ALTERATIONS:

Ca. 1914

None

DESCRIPTION: This one and one half story residence is rectangular in plan and has a gable roof with composition shingles. Weatherboard siding and shingles above the belt course on the gable ends sheath the exterior. A concrete foundation supports the building. The windows are nine over one double hung wood sash and multi-light casement. There is a polygonal bay window with a shed roof. The main entry has an door reflective of the Arts and Crafts era with narrow vertical lights. The recessed full length porch has large square supports and a solid balustrade. The building faces east on the corner of Main Street and "H" Street and is in good condition.

There is a one car compatible detached garage which is covered with wood shingles. A watertable caps the concrete foundation.

National Register of Historic Places Continuation Sheet

	Section	number	7	Page	16
--	---------	--------	---	------	----

The building was built by Arch Sloper, a contractor in Independence, for the Dr. McIntire family in 1914. McIntire was a well known physician in Independence who eventually became President Franklin Roosevelt's personal physician.

21

ADDRESS:

760 S. Main Street

CLASSIFICATION:

Secondary

TAX LOT: 9200

OWNER:

James and Marlene DeForest

LOT:

3

760 S. Main Street

Independence, OR. 97351

BLOCK:

11

ASSESSOR MAP: PLAT:

84 28BD

Hill's Town

STYLE:

Craftsman

YEAR BUILT:

Ca. 1916

USE:

Residential

ALTERATIONS:

Moderate

DESCRIPTION: This two story residence is rectangular in plan and has a gable roof with wide overhanging eaves, exposed rafters, purlins and brackets. The roofing material is composition shingle. Aluminum siding sheaths the exterior. A concrete foundation supports the building. The windows are paired double hung wood sash with six over one and six over six lights. There are two sets of multi-light French doors on the east and south elevations. The house has a concrete block porch with a balcony above and a porte cochere with massive square posts on concrete bases. The weatherboard siding has been covered with aluminum siding. The building faces east on Main Street and is in good condition.

There is a detached garage in a compatible style built in 1948. The building is a one car garage covered with a gable roof and clad with weatherboard. Brackets decorate the gable ends. A carport is attached to the south side of the residence.

The building was originally built by the Kooch family. Kooch was a barber in town. Lyle Storey occupied the building in the 1940s and owned a garage on 485 S. Main Street.

22

ADDRESS:

115 "G" Street

CLASSIFICATION:

Compatible Non-

TAX LOT:

9000

OWNER:

Contributing Paul and Mildred

LOT:

1

Worthington

National Register of Historic Places Continuation Sheet

Section number ____7___ Page __17___

115 "G" Street

Independence, OR 97351

ASSESSOR MAP:

84 24BD

Hill's Addition

BLOCK: STYLE:

11 Ranch

YEAR BUILT:

PLAT:

1956 None USE:

Residential

ALTERATIONS:

DESCRIPTION: This one story residence is L shaped in plan and has a hip roof covered with wood shakes. Wood shingles and vertical board siding sheath the exterior. A concrete foundation supports the building. The windows are fixed pane. There is an attached garage on the west end of the residence. The building faces north on the corner of "G" Street and Main Street and is in good condition.

23

ADDRESS:

688 S. Main Street

CLASSIFICATION:

Secondary

TAX LOT:

8700

OWNER:

George and Alice Reddell

LOT:

688 S. Main Street

Independence, OR. 97351

BLOCK:

10

ASSESSOR MAP: PLAT:

84 28BD Hill's Town

STYLE:

Bungalow

YEAR BUILT:

Ca. 1913

USE:

Residential

ALTERATIONS:

Minor

<u>DESCRIPTION</u>: This one and one half story residence is rectangular in plan with additions. It has a gable roof with a shed roof dormer on the east elevation. The roofing material is composition shingles. Narrow shiplap siding and shingles on the gable ends sheath the residence. A concrete foundation supports the building. The windows are one over one double hung wood sash and there is a polygonal bay window with a shed roof on the south elevation. The main entry has an oval glazed window in the door. The recessed front porch has a solid balustrade and is supported by wooden Doric columns. There are decorative scroll cut rafters and brackets along the gable ends. The extension on the rear is a later addition. The residences faces east on the corner of Main Street and "G" Street and is in good condition.

The building was originally owned by the Dickenson family who were farmers in the area. Oueen and Bill Wood, a mechanic, were occupants of the building in the 1920's.

National Register of Historic Places Continuation Sheet

Section number ___7___ Page __18_

24

ADDRESS:

644 S. Main

CLASSIFICATION:

Secondary Adela Hemandez TAX LOT:

8600

OWNER:

644 S. Main

LOT:

3

Independence, OR 97351

BLOCK:

10

ASSESSOR MAP: PLAT:

84 28BD

Hill's Addition to Indep

STYLE: USE:

Bungalow Residential

YEAR BUILT: **ALTERATIONS:** Ca. 1910

None

DESCRIPTION: This one and one half story residence is square in plan and has a gable roof with paired gable dormers. The roof is covered with composition shingles. Narrow weatherboard siding and wood shingles sheath the exterior with a belt course between them. The porch has paired porch posts. There are exposed rafters and brackets. The building faces east on Main Street and is in fair condition.

An early occupant of the building was Elmer Addision. He lived in the residence in the 1920s and operated Elmer Addision's furniture store in downtown Independence. Later occupants included the Hulberts, farmers on property south of town, and the Vanderfeens. Mr. Vanderfeen was an employee with Pacific Power.

25

ADDRESS:

614 S. Main Street

CLASSIFICATION:

Primary

TAX LOT:

8500

OWNER:

Ken and Ann Larsen,

LOT:

1,2

Lucille Hill

614 S. Main Street

Independence, OR. 97351

ASSESSOR MAP:

84 28BD

BLOCK:

10

PLAT:

Hill's Addition

STYLE:

Vernacular

YEAR BUILT:

1869

USE:

Commercial

ALTERATIONS:

Moderate

DESCRIPTION: This one and one half story residence is rectangular in plan with additions and has an intersecting gable roof with a hip roof extension. Composition shingle is the roofing material. Shiplap siding with cornerboards sheaths the exterior. A concrete pier foundation has been added to support the residence. The windows are paired one over one double hung sash with a projecting comice. There is a vertical panel and molded glazed door. The porch is covered with a hip roof which is supported by Doric columns and has a solid balustrade. The second story of the house was added c. 1905.

National Register of Historic Places Continuation Sheet

		_		
Section	number		Page	19

The south wing and rear extension are also both additions. The building faces east on the corner of Main Street and "F" Street and is in good condition.

The building is associated with Henry Hill, the founder of the town of Independence located south of Ash Creek. Hill came to Independence in 1847 and filed his Donation Land Claim south of Ash Creek. After a devastating flood of 1861, which destroyed the original town of Independence which was located north of Ash Creek, residents of "Old Town" persuaded Hill to plat a new town on higher ground on his DLC. The new town site was forty acres of land, south of Ash Creek and bordering the Willamette River on the east. The building is probably the oldest structure on South Main Street. Henry Hill was born in Jefferson County, New York and came west in 1847 to claim land. Henry married Martha Ann Virgin in 1854 and began to farm and raise stock. Hill was one of the first to grow hops in the area and had a love for race horses. He built a race track in town which was located at "I" Street and Third, Fourth, and Fifth. Henry died in 1904. The house has remained in the ownership of the Hill's family since that time.

26

ADDRESS: 588 S. Main

CLASSIFICATION: Secondary TAX LOT: 3900 OWNER: Richard and Mary Roscoe LOT: 4

6820 Corvallis Rd

Independence, OR 97351

ASSESSOR MAP: 84 28BD BLOCK: 1

PLAT: Hill's Addition STYLE: Vernacular YEAR BUILT: Ca. 1910 USE: Residential

ALTERATIONS: Moderate

<u>DESCRIPTION</u>: This one story residence is irregular in plan. It has a hip roof with intersecting front and side hip roofs covered with composition shingles. Undulating fire retardant shingles sheath the exterior. A concrete block foundation supports the building. The windows are two over two double hung wood sash and six pane fixed. There is an arched entry way and a bay window on the main elevation. A metal skirt has been placed over the top of the foundation. The building faces east on the corner of Main Street and "F" Street and is in fair condition.

The building was occupied by George Girard in the early 1920's and 1930's. Girard was part owner of the Club Tavern.

National Register of Historic Places Continuation Sheet

7 Section number ___ Page ___

27

ADDRESS:

564 S. Main Street

CLASSIFICATION:

Secondary Deborah Oppel TAX LOT:

3800

OWNER:

564 S. Main Street

LOT:

3

ASSESSOR MAP:

Independence, OR 97351

BLOCK:

PLAT:

8428BD Hill's Addition

STYLE:

Bungalow

YEAR BUILT:

Ca. 1910

USE:

Residential

ALTERATIONS:

None

DESCRIPTION: This one story residence is U shaped in plan and has an intersecting gable roof with parallel gables which is covered with composition shingles. Shiplap siding sheaths the exterior. A concrete foundation supports the building. The windows are double hung wood sash with nine over one and twenty-four over one lights. The building has wide eaves, exposed rafters and purlins. The building faces east on South Main Street and is in excellent condition.

The building was occupied by George Ploub at one time. Ploub owned a repair shop in downtown Independence.

28

ADDRESS:

NA

CLASSIFICATION:

Vacant

TAX LOT:

3700

OWNER:

City of Independence

Independence, OR 97351

LOT:

NA

ASSESSOR MAP:

84 28BD

BLOCK:

NA

PLAT:

Hill's Town

STYLE:

YEAR BUILT: **ALTERATIONS:** NA NA

USE:

NA

29

ADDRESS:

510 S. Main Street

CLASSIFICATION:

Primary

TAX LOT:

3600

OWNER:

Violet Dunckel

510 S. Main Street

Independence, OR 97351

LOT:

1

ASSESSOR MAP:

84 28BD

BLOCK:

PLAT:

Hill's Addition

STYLE:

Vernacular

National Register of Historic Places Continuation Sheet

Section number ____7 Page ____21_

> YEAR BUILT: **ALTERATIONS:**

Ca. 1890 Moderate USE:

Residential

DESCRIPTION: This one story residence is irregular in plan and has an intersecting gable roof with composition shingles. Wide weatherboard siding sheaths the exterior. A concrete foundation supports the building. The windows are fixed pane. There is a shed roof porch with tapered boxed porch posts on the front elevation. The building was resided and the windows altered ca. 1980. There is an attached garage as part of an extension on the west side. The building faces east on the corner of South Main Street and "E" Street and is in good condition.

The building was occupied by Edward Dunckel. Dunckel started the Dunckel Laundry and operated the business for many years in Independence. Ray and Violet Dunckel later took over the laundry and operated it until the early 1980's.

30

ADDRESS:

478 S. Main Street

CLASSIFICATION: OWNER:

Primary Edward Dunckel TAX LOT: LOT:

300 3.4

Fariborz Paksevesht 478 S. Main Street

Independence, OR 97351

ASSESSOR MAP:

84 28BD

BLOCK:

PLAT:

Hill's Town Ca.1885

STYLE: USE:

Vernacular Residential

YEAR BUILT:

ALTERATIONS: Moderate

DESCRIPTION: This two story residence is L shaped in plan and has an intersecting gable roof with a gabled wall dormer. The roof is covered with composition shingles. Wide shiplap siding finished with cornerboards sheaths the exterior. The windows are paired one over one double hung wood sash with a projecting cornice. There is an octagonal vertical panel door with transom light and a multi-light door flanked by sidelights. The hip roofed porch has a solid balustrade and is supported by battered posts. The original front porch was replaced in 1922 and the porch on the west elevation was closed in. A small fruit room was added to the northwest corner of the house as well as a new door and sidelights. The building faces east on the corner of South Main Street and "E" Street and is in fair condition.

There is a detached garage.

The building was occupied by Edward and Stella Dunckel in 1920 Edward and Stella

National Register of Historic Places Continuation Sheet

Section number ____7 Page ___22__

were married in 1915 and owned and operated the Dunckel Apartment which are located on the corner of 2nd and "D" Streets. They also owned the Independence Laundry located on "E" Street which they operated until Edwards' death in 1950. Ray Dunckel, Edward's son, took over the laundry and ran it until the early 1980's.

31

ADDRESS:

434 S. Main Street

CLASSIFICATION: OWNER:

Secondary State of Oregon

TAX LOT: LOT:

200

Peter Willing

151 Edwards Rd Monmouth, OR 97361

ASSESSOR MAP:

84 28BD

BLOCK:

USE:

PLAT:

Hill's Town

STYLE:

Bungalow Residential

YEAR BUILT: ALTERATIONS: 1914

Moderate

DESCRIPTION: This one and one half story residence is square in plan and has an intersecting gable roof and composition shingles. Undulating fire retardant shingles sheath the exterior. The windows are one over one double hung wood sash covered with aluminum storm windows. The bellcast gable roof entry porch has brick battered porch piers topped with paired wooden posts. The gable ends and porch gable end have decorative ornaments. There are brackets and a molded barge board. There is a belt course separating the upper one half story from the lower story. The porch has been partially enclosed and the building resided. The building faces east on South Main Street and is in good condition.

This building was constructed by Buzz Sloper in 1914. Sloper was born in Independence in August 1883 and married and Prushia Newton ca. 1904. The Slopers lived on a farm six miles south of town until 1914 when Buzz, his brother Arch and William Cockle purchased the Hanna Hardware store on South Main Street, and changed the name to Cockle and Sloper Bros. Hardware. Buzz Sloper died June 10, 1950.

32

ADDRESS:

414 S. Main Street

CLASSIFICATION:

Secondary

TAX LOT: 100

OWNER:

Gladys Glasson

LOT:

Gordon and Lila Brouse 414 S. Main Street

National Register of Historic Places Continuation Sheet

Section	number	7	Page	23
OGCHOIL	HUHHOV		5-	

Independence, OR 97351

ASSESSOR MAP:

84 28BD Hill's Town BLOCK: STYLE:

14 Bungalow

YEAR BUILT:

PLAT:

Ca. 1910

USE:

Residential

ALTERATIONS: Moderate

DESCRIPTION: This one and one half story residence is rectangular in plan and has a gable roof with a slightly bellcast gable dormer, a hip dormer and fire retardant shingles. Undulating fire retardant shingles sheath the exterior. A wooden watertable with a molded cap tops the cast stone foundation. The windows are paired one over one double hung wood sash and fixed pane. There is a rectangular bay window. The gable entry porch has brackets and cast stone and wood boxed porch posts. The roof has exposed rafters and brackets. There is a stone chimney. The front porch has been enclosed with fixed pane windows. The building faces east on the corner of South Main Street and "D" Street and is in good condition.

There is a detached garage located to the west in a compatible style with stone on the side elevations.

The building was constructed by the Cooper family around 1914. Other occupants include Dr. O'Donnell and Gladys and Clifford Glassen. The Glassens were occupants from about 1945 until the 1960's. The stone work on the building is probably the work of Clyde Williams.

33

ADDRESS:

386 S. Main Street

CLASSIFICATION:

Secondary

TAX LOT: LOT:

4300

OWNER:

Richard Wildfang

Independence, OR 97351

4

9255 Hoffman Rd

ASSESSOR MAP:

84 28BA

BLOCK:

Vernacular

PLAT:

Hill's Town

STYLE: USE:

YEAR BUILT:

Ca. 1935

Commercial

ALTERATIONS: Moderate

<u>DESCRIPTION</u>: This one story commercial building is L shaped in plan and has a flat roof. Stucco sheaths the exterior. A concrete foundation supports the building. The windows are large fixed pane commercial. There is a rounded corner entrance with a projecting metal awning on the main facade. The storefront has been altered and the attached garage to the west is a later addition. The building faces east on the corner of South Main Street and "D" Street and is in fair condition.

National Register of Historic Places Continuation Sheet

Section numbe	r <u>7</u>	Page	24
---------------	------------	------	----

Jim Hart's Ford Agency was located in the building from 1936 until 1960. Oscar Slaussen bought the building from Hart in 1960 and ran a tire business in the building until the 1970's.

34

ADDRESS:

370 S. Main Street

CLASSIFICATION:

Secondary

TAX LOT:

4200

OWNER:

Carl Twiss, Agt

LOT:

3

Arthur and Beth Mills 262 N. Stadium Street

Monmouth, OR 97361

ASSESSOR MAP:

84 28BA

BLOCK:

Vemacular

PLAT:

Hill's Town Ca. 1930

STYLE: USE:

Commercial

YEAR BUILT: **ALTERATIONS:** Moderate

<u>DESCRIPTION</u>: This one story vacated building is rectangular in plan and has a flat roof with a pointed parapet. Stucco sheaths the exterior. A concrete foundation supports the building. The windows are boarded up. There is a large garage door on the north side of the front elevation. The building faces east on South Main Street and is in fair condition.

The building was occupied by Nig Mills' Auto Repair Shop and A. C. Thomas Hardware Store in the 1930's. Mills garage was in continuous operation until about 1965. Other businesses located in the building include Fisher's John Deere Farm Equipment Shop, a meeting hall for the Elk's Club and was later used as a used furniture store owned by Fred Kosel. The building is currently used for storage.

35

ADDRESS:

302 S. Main Street

CLASSIFICATION: OWNER:

Primary Key Bank of Oregon TAX LOT: 3700 LOT: 1,2,3,

P.O. Box 399

Albany, OR 97321

ASSESSOR MAP:

84 28BA

BLOCK:

PLAT: YEAR BUILT: Hill's Town 1891

STYLE: USE:

Italianate Commercial

ALTERATIONS:

Moderate

National Register of Historic Places Continuation Sheet

Section	number	7	Page	25

<u>DESCRIPTION</u>: This two story commercial building is rectangular in plan. It has a flat roof with a parapet wall and a square tower. The building is sheathed in stucco with a cast stone belt course. A brick foundation supports the building. The windows are round headed one over one double hung wood sash with a keystone motif. The arched windows on the first floor have stained glass transom lights. There is a diagonal full height entry bay with a tent roof and ionic pilasters. A pedimented gable with scroll and globe motif projects from the full comice with block modillions along the second story. The roof of the tower is pyramidal and covered in a diamond pattern metal material. A drive in bank has been added to the rear of the building. Two window bays and the original entrance were enclosed on the north elevation. The walls on the north and east elevation were stuccoed The building faces east on the corner of South Main Street and Monmouth Street and is in excellent condition.

The building was constructed in 1891 by Salem architect Walter D. Pugh and built by the firm of Jackson and Hutchin for a cost of approximately \$12,000. The Independence National Bank was established in 1889 by H. Hirschberg, a prominent Independence businessperson. Hirschberg was born in Germany and came to the United States with his nephew in 1870. He was the president of the bank until his death in 1925 and was one of the wealthiest men in Polk County upon his death. The 1919-20 Polk County Directory indicates that the upper story of the building was rented out to Dr. Otis Butler, the local physician. The bank changed hands after Hirschenberg's death, succeeded by C. A. McLaughlin, a local hops grower. The bank later became the First National Bank. The building was renovated in 1966 and changed its name to the Citizen's Valley Bank. Key Bank currently occupies the building which was entered on the National Register of Historic Places in 1986.

36

ADDRESS: 148 Monmouth

CLASSIFICATION: Historic Non- TAX LOT: 2900

Contributing

OWNER: Paul D. Young LOT: 4

148 Monmouth Street

Independence, OR 97351

ASSESSOR MAP: 84 28BA BLOCK: 3

PLAT: Hill's Town STYLE: Altered YEAR BUILT: Ca.1920 USE: Health Care

ALTERATIONS: Major

<u>DESCRIPTION</u>: This one story doctor's office is rectangular in plan and has a flat roof with a brick stepped parapet. Board and batten siding sheaths the exterior. A concrete foundation supports the building. The windows are fixed pane. A roof overhang projects

National Register of Historic Places Continuation Sheet

04		7	Page	26
Section	number		raye	

approximately four feet from the front elevation. The exterior has been altered and resided, and windows removed. The building faces south on Monmouth Street and is in fair condition. There is an alley to the west.

37

ADDRESS:

296 S. Main Street

CLASSIFICATION: OWNER:

Primary Margorie Taylor TAX LOT: 2800

LOT:

4

451 Second Street

Independence, OR 97351 84 28BA

BLOCK:

PLAT:

Hill's Town

STYLE:

Commercial

YEAR BUILT:

ASSESSOR MAP:

Ca. 1884

USE:

Commercial

ALTERATIONS: Moderate

<u>DESCRIPTION</u>: This one story commercial building is rectangular in plan and has a flat roof with a parapet wall. The building is constructed of brick with a mock flagstone retail base. A concrete and brick pier foundation supports the building. The retail base has a recessed entry. There is a decorative blind arcade on the front elevation. A storefront added to the south elevation was later covered over. The mock flagstone was added in 1962 and the canopy was removed from the building. A neon "Coca-Cola" sign hangs from the southeast corner of the building. The building faces east on the corner of South Main Street and Monmouth Street and is in good condition.

The building was built by financiers H. Hirschberg and Rosedorf around 1884. The Sanborn Map indicates that an agricultural merchandising store was located in the building in that year. Hirschberg was a prominent businessperson and built the Independence National Bank in 1889. By 1888 a hardware store had replaced the agricultural store and a small addition was added to the rear. Max Goldmen owned a grocery store which was located in the building in 1913. The Sylvester Drug store occupied the building in the 1930's and was purchased by Ed and Leila Taylor in 1944. The drug store has been an important gathering place for the citizens of Independence and still retains a soda and lunch counter. The store also has an extensive collection of authentic Coca Cola trays, believed to be one of the larger collections in the country.

38

ADDRESS:

284 S. Main Street

CLASSIFICATION: OWNER:

Secondary John and Marjorie Pfaff TAX LOT: LOT:

2700

National Register of Historic Places Continuation Sheet

Section	number	7	Page	_27
COCHOIL	11011120			

240 S. 4th Street

Independence, OR. 97351

ASSESSOR MAP:

84 28BA

Hill's Addition

BLOCK:

Commercial

PLAT: YEAR BUILT:

Ca. 1913

STYLE: USE:

Commercial

ALTERATIONS: Moderate

<u>DESCRIPTION</u>: This two story commercial building is rectangular in plan and has a low pitched gable roof with a parapet wall. The building is constructed of brick with T-1-11 below the brick cornice and a wide brick bulkhead. A concrete and brick pier foundation supports the building. Corner pilasters project above the roofline. The windows in the retail base have been altered. The building faces east on South Main Street and is in good condition.

The building has had many tenants over the years which include Violet's Dry Goods in the 1920's; the Busy Bee Cafe and Lacey's Bakery in 1940: and Pfaff's Insurance in the 1960's.

39

ADDRESS:

268 S. Main Street

CLASSIFICATION:

Primary Al Opplinger TAX LOT:

2600

OWNER:

Al Opplinger 265 S. 3rd

LOT:

3

ASSESSOR MAP:

Independence, OR. 97351

84 28BA

BLOCK:

3

PLAT:

Hill's Town

STYLE: USE:

Italianate Commercial

YEAR BUILT: ALTERATIONS:

Moderate

1888

<u>DESCRIPTION</u>: This two story commercial building is rectangular in plan and has a flat roof with a prominent bracketed cornice. The building is sheathed in stucco. A brick foundation supports the building. The windows are one over one double hung wood sash with alternating square and round heads. There are brackets between the cornice and string course. The retail base has been altered and a multi-light transom which read "Sloper's Hall" has been removed. The building faces east on South Main Street and is in good condition.

The Opera house was built by L.W. Robertson in 1888 for a cost of \$10,000 and was the focal point of many cultural events. The second floor of the building served as a public hall during the 1890's and was used by the local schools until the city auditorium was built. The building was supplied with 500 wooden seats for viewing the various plays and operas

National Register of Historic Places Continuation Sheet

Section	number	7	Page	28	_
SECTION	HUHIDGE		. ugu		_

Many noted performers came to the hall. There were hand painted scenery curtains in the hall which were painted by a Portland artist. The hall was also used for boxing and wrestling matches and was the site for the annual corn festival. The first floor was used as various businesses including Francis Krieg's hardware store in the 1890's. The building at one time was called Sloper's Hall.

40

ADDRESS:

250 S. Main Street

CLASSIFICATION:

Secondary

TAX LOT:

2500

OWNER:

Kent and Shirley Bauersfield

LOT:

2,3

265 S. 3rd Street

Independence, OR. 97351

ASSESSOR MAP:

84 28BA

BLOCK: STYLE:

American Renaissance

PLAT:

Hill's Addition

YEAR BUILT:

1925

USE:

Commercial

ALTERATIONS:

Moderate

DESCRIPTION: This one and one half story commercial building is rectangular in plan with a flat roof which slopes to the rear and a parapet wall with a Union Jack motif. The flat roof is covered with tar paper. The building has a brick bulkhead and stucco walls. A wood and concrete foundation supports the building. There is an aluminum frame retail base. There is an arcade of multi-light arched windows above the fixed metal canopy. The canopy has been added and the retail base altered. The building faces east on South Main Street and is in good condition.

The Farmer's State Bank was built in 1925 and remained in business until the depression of the 1930's. The Farmer's State Bank was established in 1912 and was originally located in the Sperling Building. The Bank moved to 250 S. Main shortly after the building was finished. Calbreath's grocery occupied the building for a number of years until it was sold to Mr. Bauersfield in 1962 and used as a jewelry store until 1982.

41

ADDRESS:

240 S. Main Street

CLASSIFICATION:

Secondary

TAX LOT:

2400

OWNER:

D.K. Christopher, Etal

LOT:

2

PO Box 232

Monmouth, OR 97361

ASSESSOR MAP:

84 28BA

Hill's Town

BLOCK:

PLAT:

STYLE:

Commercial

National Register of Historic Places Continuation Sheet

Section number7	Page29_	-		

YEAR BUILT:

Ca. 1930

USE:

Commercial

ALTERATIONS:

Moderate

<u>DESCRIPTION:</u> This one story commercial building is rectangular in plan and has a flat roof with a parapet and a corbelled cornice. Stucco sheaths the exterior. A concrete foundation supports the building. The windows are fixed pane commercial with aluminum frames. There is a recessed entry way. Aluminum framed windows have been added to the storefront. An awning has also been added to the front elevation. The building faces east on South Main Street and is in good condition.

An early business located in the building was a restaurant and bakery owned by Jim Oberson in the 1930's. The building was divided into two stores in the 1940's and its occupants included O.J. Kramer's haberdashery and Calbreath's Grocery.

42

ADDRESS:

226 S. Main Street

CLASSIFICATION:

Primary

TAX LOT:

2300

OWNER:

Bruce and Phyllis Stuwe

LOT:

1,2

Ken L. Coffman Co. 883 E. Main Street

Monmouth, OR 97361

ASSESSOR MAP:

84 28BA

BLOCK:

J Commonaio

PLAT:

Hill's Addition

STYLE:

Commercial

YEAR BUILT: ALTERATIONS:

Ca. 1888 Moderate USE:

Commercial

<u>DESCRIPTION</u>: This two story commercial building is rectangular in plan with a rear extension it is covered with a flat roof which slopes to the rear. A parapet wall is seen on the front elevation. The building is constructed of brick and has end pilasters. A concrete block foundation supports the building. The windows are one over one double wood hung sash capped with segmental arches with label moldings. There is a belt cornice and a drip corbel cornice. The retail base has new weatherboard and single pane windows. A central arcade entrance was added in 1985. The building was originally one story and had a wooden false front facade. The second story was added probably ca. 1913. The building faces east on Main Street and is in good condition.

The 1888 Sanborn Fire Insurance Map indicates that the building was occupied by a book and stationary store operated by W.H. and Robert Craven on the first floor. By 1902 the first floor had been divided into a millinery and shoe store. In 1903 William H. Craven became the proprietor of a book and stationary store located in the building. By 1913 Craven had enlarged the building to make room for a soda fountain and candy and cigar

National Register of Historic Places Continuation Sheet

Section number	7	Page	30	
26 00001	HUHHDA		raye	

counter. The upper story called Campbell Hall was used by a fraternal organization as a meeting hall. William Craven served two terms as the mayor of Independence (1908-09) and was elected to the city council. He belonged to the Chamber of Commerce and held all the chairs of the Independent Order of Odd Fellows. Calbreath's Grocery and William's Drug occupied the building in the 1930's. The building functioned as a bowling alley in the 1940's.

43

ADDRESS:

206 S. Main Street

CLASSIFICATION:

Primary

TAX LOT:

2200

OWNER:

Cooper's Roost Ass..

LOT:

John Celli

206 S. Main Street

Independence, OR. 97351

ASSESSOR MAP:

84 28BA

BLOCK:

PLAT:

Hill's Town

STYLE:

Queen Anne

YEAR BUILT:

Ca. 1895

USE:

Commercial

ALTERATIONS:

Moderate

DESCRIPTION: This two story commercial building is rectangular in plan and has a flat roof which slopes to the rear with a decorative parapet wall. The building is constructed of polychromatic brick on the upper stories and has a plain brick retail base. The windows are one over one double hung wood sash with a lunette and decorative arches, and oriel windows on the north elevation. A polygonal bay window flanked by recessed panels is in the octagonal tower which is located in the southeast comer of the building. There are also stained glass windows in the tower and decorative stone caps on the front elevation. The building was extensively remodeled in 1978. The building faces east on the comer of South Main Street and "C" Street and is in excellent condition.

The J. S. Cooper building was built in 1895 and was constructed of local brick from John R. Cooper's (no relation) local brickyard. J. S. Cooper was born in Missouri in 1841 and came to Oregon in 1863 and became a very prominent businessperson in Independence, establishing himself in the banking business. But in 1900 he gave up the banking business in favor of hop growing. Cooper was very politically active and was a delegate to the national Republican convention in 1888. In 1905 he represented Polk and Lincoln Counties in the legislature. J.S. Cooper married Frances Graves of Independence, the daughter of an early Independence pioneer C.B. Graves. The Coopers had three children. J.S. Cooper died in Portland on July 5, 1921.

National Register of Historic Places Continuation Sheet

Section number ____7 Page ___31___

44

ADDRESS:

194 S. Main Street

CLASSIFICATION:

Primary Dean Weaver TAX LOT:

1500

OWNER:

184.S. Main Street

LOT:

4

ASSESSOR MAP:

Independence, OR. 97351 84 28BA

BLOCK:

PLAT:

Hill's Addition

STYLE:

Italianate

YEAR BUILT:

Ca. 1884

USE:

Commercial

ALTERATIONS:

Moderate

DESCRIPTION: This two story commercial building is rectangular in plan and has a flat roof which slopes to the rear and a parapet wall. The building is sheathed in stucco with a wood retail base. A concrete foundation supports the building. The windows are one over one double hung wood sash with decorative segmental arches. There is an ornate masonry label with a keystone. Decorative cast iron pilasters flank the retail base and there are panelled chimney pots. This building faces east on the corner of "C" Street and Main Street and is in excellent condition.

The 1884 Sanborn Maps indicate that the first floor of the building was occupied by a general merchandise store and the second floor was used as a Masonic Hall. By 1902 the IOOF Fraternal order occupied the upper floor and a dry goods store replaced the general merchandise store on the first story. The building retained its usage as a dry goods store under Kenneth Williams ownership until in 1940.

45

ADDRESS:

184 S. Main Street

CLASSIFICATION:

Primary Mabel Smith TAX LOT:

1400

OWNER:

66 S. 4th Street

LOT:

4

Independence, OR.97351

ASSESSOR MAP:

84 28BA

BLOCK:

Commercial

PLAT: YEAR BUILT: Hill's Town Ca. 1884

STYLE: USE:

Commercial

ALTERATIONS:

Moderate

DESCRIPTION: This one story building is rectangular in plan and has a flat roof with a parapet on the front elevation. The corbelled cornice projects slightly and caps a recessed spandrel panel. Cast iron pilaster decorate the corners. The transoms have been enclosed above the store fronts. The strorefront has been slightly modified. The building faces east on S. Main Street and is in good condition.

National Register of Historic Places Continuation Sheet

Section number	7	Page	32
----------------	---	------	----

According to the 1884 Sanborn Fire Insurance Map the building was occupied by a drug store. By 1892 a jewelry store shared the retail space. The building was later occupied by a grocery store.

46

ADDRESS:

174 S. Main Street

CLASSIFICATION:

Historic Non-

TAX LOT:

1300

OWNER:

Contributing Virginia and Robert Banks

LOT:

3,4

Lucian and Paula Baker 290 55th NW Street

Salem, OR. 97304

ASSESSOR MAP:

84 28BA

BLOCK:

PLAT:

Hill's Town

STYLE:

Commercial

YEAR BUILT:

Ca. 1884

USE:

Commercial

ALTERATIONS:

Maior

DESCRIPTION: This one and one half story commercial building is rectangular in plan with a rear extension. There is a low pitched gable roof with a parapet wall and capitals. The building is sheathed in stucco and has an altered retail base. There is a long multi-light transom window and decorative cast iron pilasters flank the recessed entry. The building is facing east on South Main Street and is in excellent condition.

The Sanborn Maps indicate that a hardware store was located in the building from 1884 until 1888. By 1890 a dry goods store replaced the hardware store and was located in the building until 1902. Helen Kirkland was an early owner of the building and owned Tom's Smith's Grocery Store which was located in the adjacent building. The building has been a tavern and pool hall since 1930.

47

ADDRESS:

154 S. Main Street

CLASSIFICATION:

Historic Non-

TAX LOT:

1200

OWNER:

Contributing American Veteran

LOT:

2,3

Bi-Centennial Post 1176

154 S. Main Street

Independence, OR. 97351

ASSESSOR MAP:

84 28BA

BLOCK:

2

National Register of Historic Places Continuation Sheet

Section number ____7__ Page ___33___

> PLAT: YEAR BUILT:

Hill's Town Ca. 1885

STYLE: USE:

Commercial Commercial

ALTERATIONS:

Major

DESCRIPTION: This one story commercial building is rectangular in plan and has a flat roof with a corbelled parapet. The building is constructed of brick and has a wood retail base. There is a double row of multi-light transom windows above a cement block bay. The entry is recessed between full height pilasters and the comice is sheet metal. The retail base and front elevation have been altered. The building faces east on South Main Street and is in fair condition.

The 1884 Sanborn Fire Insurance Map indicates that a grocery store was located in the building. By 1890 Bice and Calbreath owned and operated a furniture store in the building. The 1888 Business Directory indicates that Seth W. Allen operated a furniture store in the building after Bice and Calbreath. In 1913 Clint Moore and Dean Walker operated a furniture store on the southern half of the building and a stoves, crockery and tinware store was located on the northern half. The business was owned by Addision and Moore in the 1920's and then by Addison from 1935 until 1958. Byers Furniture was located in the building in the late 1950's and 1960's.

48

ADDRESS: CLASSIFICATION: 144 S. Main Street Historic NonTAX LOT: 1100

Contributing

LOT: 2

OWNER:

Dan Weaver P.O.Box 36

ASSESSOR MAP:

Independence, OR. 97351 84 28BA

BLOCK:

PLAT:

Hill's Town Ca. 1880

STYLE: Commercial USE: Commercial

YEAR BUILT:

ALTERATIONS: Major

DESCRIPTION: This two story commercial building is rectangular in plan with a rear extension. There is a truncated gable roof with a parapet wall. Composition shingle covers the brick exterior.. The building is constructed of brick and cement block on the second story. The retail base windows have a wood frame and the upper story has aluminum sash windows. There are full height brick pilasters and a recessed corner entry. The retail base and front elevation have been altered. The building faces east on Main Street and is in fair condition.

The original owners of the building in the 1880's were Mr. Belt and Mr. Whitaker. They

National Register of Historic Places Continuation Sheet

Section	number	7	Page	34
Secuon	number		I ayo	

operated a furniture business in the building until about 1900. Remnants of a painted sign on the north elevation reads: "Whitaker Furniture." A Chinese restaurant was located in the building in the early 1900's.

49

ADDRESS:

114 S. Main Street

CLASSIFICATION:

Secondary
Jim Thomassen,

TAX LOT: LOT: 1000

OWNER:

Arthur and Lorett Stewart

1,2

114 S. Main

Independence, OR. 97531

ASSESSOR MAP:

84 28BA

BLOCK:

2

PLAT:

Hill's Town

STYLE:

Commercial

YEAR BUILT:

1913

USE:

Commercial

ALTERATIONS:

Moderate

<u>DESCRIPTION</u>: This three story commercial building is rectangular in plan and has a flat roof which slopes to the rear. There is a decorative parapet inscribed with the "Sperling Building." The building is constructed of brick and has pilasters with decorative caps. A concrete foundation supports the building. The windows are boarded over double hung wood sash on the upper stories and a retail base on the ground floor. There is a narrow course above the retail base and a brick bulkhead with wood window frames and cast stone coping on the northeast corner. A cornice has been removed and the retail base altered. The building faces east on the corner of "B" Street and South Main Street and is in good condition.

The Sperling Hotel was built by Albert Sperling in 1913 after a fire destroyed the Little Palace Hotel which was located on the southeast corner of 2nd and "C" Street. The building was originally named the Lerona Hotel after Sperling's two daughters Leona and Rowena. The Sperlings came from North Dakota in 1910 and settled one and one half miles north of Independence where they operated a meat market and slaughter house. The hotel was a very prominent structure in town and had a bank, dining room, lobby, baker and sample room on the first floor. It was also equipped with steam heat. By 1925 the hotel was under the management of Moss Walker, a prominent citizen in the area, and was renamed the Beaver Hotel. The building has housed numerous businesses over the years and is still a prominent building in town.

National Register of Historic Places Continuation Sheet

Section number ____7 Page __35_

50

ADDRESS:

109 S. 2nd Street

CLASSIFICATION:

Primary

TAX LOT:

2100

OWNER:

Mary Anne Luginbuhl

LOT:

2153 N. Wygant Street Portland, OR. 97217

ASSESSOR MAP:

84 28BA

BLOCK:

PLAT:

Hill's Town Ca. 1888

STYLE: USE:

Vernacular Residential

YEAR BUILT:

Moderate **ALTERATIONS:**

<u>DESCRIPTION</u>: This one and one half story residence is square in plan with additions. It is covered with a gable roof with gabled wall dormers and composition shingles. Asphalt shingles cover narrow shiplap siding. A concrete foundation supports the building. The windows are paired one over one double hung wood sash with a projecting cornice. There is a gabled porch with turned posts and decorative sunburst pattern. The gable ends have woodwork in a sunburst pattern. There are decorative paired carved brackets and a corbelled chimney. The building faces west on the corner of South Second Street and "B" Avenue and is in good condition.

The original owner of the building was Albert Sperling, a well known carpenter and house painter in Independence around the turn of the century. Sperling probably built the residence himself. The Sperling family built the Sperling Hotel which is still standing at 114. S. Main Street in downtown Independence.

51

ADDRESS:

159 S. 2nd Street

CLASSIFICATION:

Historic Non-Contributing

TAX LOT:

OWNER:

Ruth P. Fulmer

LOT:

5, 6

2000

1140 Parkway Drive, NW Salem, OR. 97304

ASSESSOR MAP:

84 28BA

BLOCK:

Commercial

PLAT:

Hill's Town Addition

STYLE:

YEAR BUILT:

Ca. 1930

USE:

Commercial

ALTERATIONS:

Moderate

DESCRIPTION: This one story garage is irregular in plan and has a mansard roof with wood shingles. Corrugated metal siding sheaths the exterior. A concrete block foundation supports the building. The windows are aluminum framed eight over eight double hung wood sash and fixed pane. There is a carport in the front and a garage door on the north

National Register of Historic Places Continuation Sheet

Section	number	7	Page	36
OGULUII	HUHIDO		3 -	

side of the west elevation. The building has been resided and the mansard roof with wood shingles is a later addition. There is a series of wooden carports on the north side of the building. The building faces west on the corner of South Second Street and "C" Street and is in good condition.

The site was previously occupied by a second hand shop, furniture shop and crockery store, and a confectionary and cigar shop. The current building has been an auto repair shop since it's construction in the 1930's.

52

ADDRESS:

150-158 "C" Street

CLASSIFICATION:

Secondary

TAX LOT: 1600

OWNER:

Steven and Leticia Gail

LOT: 5, 6

2659 Liberty Road

Dallas, OR 97338

ASSESSOR MAP:

84 28BA

BLOCK:

2

PLAT:

Hill's Town

STYLE:

Commercial

YEAR BUILT:

Ca. 1913

USE:

Commercial

ALTERATIONS:

Moderate

<u>DESCRIPTION</u>: This one story commercial building is rectangular in plan and has a flat roof with a parapet. The side walls are concrete and the front facade is clad with brick. A corbelled brick cornice is located above a recessed band of buff brick panels. Awnings cover the fixed pane commercial windows on the main elevation. The pink brick bulkhead flanks a recessed entry with aluminum doors. The building faces south on "C" Street, adjacent to an alley to the east. The building is in good condition.

Early tenants include Ed Owen's and Dick Gaines' Pool and Cigar Store. Foster's plumbing occupied the building in the 1940's and 1950's.

53

ADDRESS:

164 "C" Street

CLASSIFICATION:

Secondary

TAX LOT:

1700

OWNER:

Steven and Leticia Gail

LOT:

5,6

2659 Liberty Road Dallas, OR, 97338

Dallas,

BLOCK:

2

ASSESSOR MAP:

84 28BA

STYLE:

Commercial

PLAT: YEAR BUILT: Hill's Town Ca. 1920

USE:

Commercial

National Register of Historic Places Continuation Sheet

Section	number	7	Page	37

ALTERATIONS:

Moderate

<u>DESCRIPTION</u>: This one story commercial building is rectangular in plan and has a flat roof with a parapet. Buff brick with a coffered facade sheaths the exterior. The bulkhead is clad with vertical tongue and groove siding. A fixed pane window and transom windows are on the front elevation. Green carrara glass and a fixed awning decorate the storefront. The carrara glass and retail base are alterations to the original structure. The building faces south on "C" Street and is in good condition.

The Independence Post Office originally occupied the site in the 1880's and 1890's. Other early uses of the site include a barber shop and a printing shop. The present building was occupied by Clifford McBeth, a plumber, in the 1930's and Foster's Plumbing in the 1940's. Ben Johnson and Coquolette were the masons for the building and were responsible for the masonry work on a number of the early buildings and sidewalks in the Independence area.

54

ADDRESS:

170 "C" Street

CLASSIFICATION:

Secondary

TAX LOT:

1800

OWNER:

Steven and Leticia Gail

LOT:

5

2659 Liberty Road

Dallas, OR. 97338

ASSESSOR MAP:

84 28BA

BLOCK:

Commercial

PLAT:

Hill's Town

STYLE:

YEAR BUILT:

Ca. 1920

USE:

Commercial

ALTERATIONS:

Moderate

DESCRIPTION: This one story commercial building is rectangular in plan and has a flat roof with a parapet. The building has a brick facade with a drip cornice. There are narrow vertical lights in the retail base. The retail base is an alteration to the original structure. The building faces south on "C" Street and is in good condition.

La Belle beauty Shop was located in the building from the 1930's to the 1950's. The building was sold to Janet Schlag in 1959 or 1960.

55

ADDRESS:

174 "C" Street

CLASSIFICATION:

Historic Non-Contributing

TAX LOT: 1900

National Register of Historic Places Continuation Sheet

Section numb	oer	_ Page	38
--------------	-----	--------	----

OWNER:

Steven and Leticia Gail

5

2659 Liberty Road

Dallas, OR. 97338

ASSESSOR MAP:

84 28BA Hill's Town BLOCK:

Commercial

PLAT:

Ca. 1920

STYLE: USE:

LOT:

Commercial

YEAR BUILT: **ALTERATIONS:**

Major

<u>DESCRIPTION</u>: This one story commercial building is rectangular in plan and has a flat roof with a parapet. A wood shake pent-roof marquee and panelled cornice decorate the front elevation. The building is sheathed in stucco. A fixed pane window is located in the retail base. The pent-roof marquee and retail base are later additions. The building faces south on "C" Street and is in good condition.

The building was occupied in the 1940's by Dean Walker. Walker had his hop office in the building and was a prominent person in Independence. He served as a State Senator for vears.

56, 59

ADDRESS:

155 "C" Street

CLASSIFICATION:

Secondary

TAX LOT:

3600, 3601

OWNER:

American Legion Post

LOT:

784 River Drive

Independence, OR. 97351

ASSESSOR MAP:

84 28BA

BLOCK:

Vernacular

PLAT:

Hill's Town

STYLE: USE:

Vacant

YEAR BUILT:

Ca. 1920

ALTERATIONS: Moderate

DESCRIPTION: This one story commercial building is rectangular in plan and has a flat parapeted roof. The building is constructed of concrete block with brick pilasters on the front facade. Transom windows are located above the plate glass storefront windows. The bulkhead is constructed of concrete block. A wooden entrance door is on the west elevation. The building faces north on "C" Street, adjacent to an alley to the east. The building is in fair condition

The present site of the building was occupied by the Red Front Saloon which was owned by J. R. Cooper from the 1890's through the turn of the century. The telephone company offices originally occupied the present building from around 1925 to 1950's. The building was later used as a meeting place for the local Boy Scout troop.

National Register of Historic Places Continuation Sheet

Section number ___ Page _

57

ADDRESS:

OWNER:

165-185 "C" Street

CLASSIFICATION:

Secondary Ken and Patricia Larsen TAX LOT: 3500

LOT:

7,8

P.O. Box 305

Independence, OR. 97351

BLOCK:

PLAT:

Hill's Town

STYLE:

Commercial

YEAR BUILT:

ASSESSOR MAP:

Ca. 1920

USE:

Commercial

ALTERATIONS:

Moderate

84 28BA

DESCRIPTION: This one story building is rectangular in plan and has a flat parapeted roof. Window openings, which are boarded over, are located in the two bays. The building is constructed of concrete with a brick front facade. Raised brick in a geometric design embellishes the front of the building. Alterations include the removal of a portion of the rear wall and modification of the bulkhead. The building faces north on "C" Street and is in fair condition.

The Independence Post Office was located in the building in the 1930's. Other occupants in the 1940's included a grocery store, meat market, bakery, a liquor store and a second hand store.

58, 61

ADDRESS:

269-283 S. 2nd Street

CLASSIFICATION:

Secondary

TAX LOT:

3400, 3401

OWNER:

Robert D. Fitts

LOT:

7 and 8

6080 Wigrich Rd.

Independence, OR 97351

ASSESSOR MAP:

84 28BA

BLOCK:

Commercial

PLAT:

Hill's Town

STYLE: USE:

Commercial

YEAR BUILT: **ALTERATIONS:** Ca. 1930

Moderate

DESCRIPTION: This one story commercial building is L-shaped in plan and has a hip roof with a parapet. Stucco sheaths the exterior. A concrete foundation supports the building. The windows are fixed pane commercial. There are Art Deco style parapets and pilasters and a diagonal corner. The commercial storefront windows are a later addition. Another entrance and separate business is located on the south portion of the building. The building faces west on the corner of South Second Street and "C" Street and is in good

National Register of Historic Places Continuation Sheet

Section number ___ Page.

condition.

The building was constructed by Ross Nelson, around 1930. Nelson was a very influential person in Independence and served on the board of trustees for the First National Bank. He was also the owner of the Isis Theater in downtown Independence.

60

ADDRESS:

NA

CLASSIFICATION:

Vacant

TAX LOT:

3602

OWNER:

N/A

LOT:

NA

ASSESSOR MAP:

84 28BA Hill's Town BLOCK:

3

PLAT: YEAR BUILT:

NA

STYLE: USE:

NA NA

ALTERATIONS:

NA

62

ADDRESS:

178 Monmouth Street

CLASSIFICATION:

Non-Compatible

TAX LOT: 3100

OWNER:

Non-Contributing Kenneth and Patricia Larsen

LOT:

5

S.J. and M.M. Phaff

530 "D" Street

Independence, OR 97351

84 28BA

BLOCK:

ASSESSOR MAP: PLAT:

Hill's Town

STYLE:

Highway Commercial

YEAR BUILT:

1964

USE:

Commercial

ALTERATIONS:

None

DESCRIPTION: This one story garage is rectangular in plan and has a gable roof with wood shakes. Vertical board siding sheaths the exterior. A concrete foundation supports the building. There are three garage doors on the east elevation and two entrance doors. The building faces south on Monmouth and is in good condition.

63

ADDRESS:

168 Monmouth Street

CLASSIFICATION:

Non-Compatible Non-Contributing **TAX LOT: 3200**

National Register of Historic Places Continuation Sheet

Page __41

OWNER:

Kenneth and Patricia Larsen

LOT:

5

S.J. and M.M. Phaff

530 "D" Street

Independence, OR 97351

BLOCK:

Highway Commercial

ASSESSOR MAP: PLAT:

84 28BA Hill's Town

STYLE: USE:

Commercial

YEAR BUILT: **ALTERATIONS:** Ca. 1965

None

<u>DESCRIPTION</u>: This one story gas station is rectangular in plan and has a flat roof. Stucco sheaths the exterior. A concrete foundation supports the building. The windows are fixed pane. There are two garage doors on the west side and windows on the east side of the front elevation. The building faces south on Monmouth and is in good condition. There is an alley to the east.

64

ADDRESS:

175 Monmouth Street

CLASSIFICATION:

Non-Compatible

TAX LOT: 4800

Non-Contributing Marc H. and C.A. Nelson

LOT:

8

OWNER:

990 Cupids Knoll Rd.

Monmouth, OR 97361

ASSESSOR MAP:

84 28BA Hill's Town BLOCK:

PLAT:

Ca. 1960

STYLE: USE:

Highway Commercial

YEAR BUILT: **ALTERATIONS:**

None

Commercial

DESCRIPTION: This one story gas station is irregular in plan and has a flat roof. The building is constructed of concrete. A concrete foundation supports the building. The windows are fixed pane. There are two garage doors on the east elevation and a band of windows on the west elevation. The building faces north on Monmouth Street and is in good condition.

65

ADDRESS:

317-329 S. 2nd Street

CLASSIFICATION:

Secondary

TAX LOT:

4700

Chris and Lloyd Muller, John and Joyce Depweg

LOT:

OWNER:

329 S. Second Street

National Register of Historic Places Continuation Sheet

Section nur	nber	Page	42
-------------	------	------	----

Independence, OR 97351

ASSESSOR MAP: 84 28BA BLOCK: 4

PLAT: Hill's Town STYLE: Commercial YEAR BUILT: Ca. 1938 USE: Commercial

ALTERATIONS: Moderate

<u>DESCRIPTION</u>: This one story commercial building is rectangular in plan and has a flat roof. The building is constructed of concrete. A concrete foundation supports the building. The windows are large, fixed pane commercial with aluminum frames. There is a recessed entry with a transom window. A projecting wood shingle canopy on the west elevation was a later addition. The building faces west on South Second Street and is in good condition.

The north portion of the building was used as the Post Office in 1947 and later, in 1957, it was occupied by Pacific Power and Light. Clyde Wunder and Roy Morris reportedly constructed the building. The southern portion of the building was occupied by a tire and gas station in 1945.

66, 68

ADDRESS: 150 "D" Street

CLASSIFICATION: Historic Non- TAX LOT: 4400, 4600

OWNER: Contributing
OWNER: Indep Machine and Mfg LOT: 5

Ron Harter

150 "D" Street

Independence, OR 97351
ASSESSOR MAP: 84 28BA BLOCK: 4

PLAT: Hill's Town. STYLE: Other YEAR BUILT: 1937 USE: Industrial

ALTERATIONS: Major

<u>DESCRIPTION</u>: This one and one half story industrial building is rectangular in plan and has a gable roof of corrugated metal. Corrugated metal siding sheaths the exterior. A concrete foundation supports the building. The windows are aluminum sliders and sixteen light windows on the rear elevation. There are garage doors on all elevations. The building has been resided and some windows and doors enclosed. There is a small storage shed to the west. The building faces south on "D" Street and is in fair condition.

National Register of Historic Places Continuation Sheet

Page . Section number _

67

ADDRESS:

CLASSIFICATION:

NA Vacant

TAX LOT:

4500

OWNER:

Independence Machine and

LOT:

1/2 Lt. 5 and 6

Manufacturing Co. 150 "D" Street

Independence, OR 97351

84 28BA

BLOCK:

PLAT:

Hill's Town

STYLE:

NA

YEAR BUILT: **ALTERATIONS:**

ASSESSOR MAP:

NA NA USE:

NA

69

ADDRESS:

163 "D" Street

CLASSIFICATION:

Compatible Non-

TAX LOT:

700

Contributing Wanda Whelchel

LOT:

7

OWNER:

2709 NE Clackamas Street

Portland, OR 97232

ASSESSOR MAP:

84 28BD

BLOCK:

5

PLAT:

Hill's Town Ca. 1960

STYLE: USE:

Ranch Residential

YEAR BUILT: **ALTERATIONS:**

None

DESCRIPTION: This one story residence has a gable roof. Fire retardant shingles and weatherboard siding sheath the exterior. The windows are fixed pane with three (lites). The recessed front porch has plastic supports. The building faces north on "D" Street and is in good condition.

70

ADDRESS:

NA

CLASSIFICATION:

Vacant

TAX LOT:

800

OWNER:

LOT:

1/2 Lts. 7 and 8

N/A 84 28BD

BLOCK:

5

ASSESSOR MAP: PLAT:

Hill's Town

STYLE:

NA

YEAR BUILT: **ALTERATIONS:**

NA NA

USE:

. NA

National Register of Historic Places Continuation Sheet

Section number _____7 Page ___44

ADDRESS:

451 S. 2nd Street

CLASSIFICATION:

Secondary Marjorie Taylor TAX LOT: LOT:

600 1/2 of 7

OWNER:

451 S. Second Street

Independence, OR 97351 ASSESSOR MAP:

84 28BD

BLOCK:

Vernacular

PLAT: YEAR BUILT: Hill's Town Ca. 1895

STYLE: USE:

Residential

ALTERATIONS:

Moderate

DESCRIPTION: This residence has a steep gable roof with wood shingles. There is a wide frieze at the roofline. Shiplap siding sheaths the exterior. The windows are one over one double hung wood sash with fixed multi-pane on the first story. Fluted pilaster flank the front entrance. Shutters have been added and there is a shed addition to the north elevation. There is a new stepped fireplace on the south elevation. The building faces west on South Second Street and is in good condition.

The building was originally located on the corner of Second and "D" Streets before it was moved to its present location. Dean Girard resided in the building from about 1927 to the 1960s. Girard was part owner of the Club Tavern.

72

ADDRESS:

461 S. 2nd Street

CLASSIFICATION:

Primary

TAX LOT:

500

OWNER:

Charles King and

LOT:

Richard and Barbara Patton

461 S. 2nd Street

Independence, OR. 97351

ASSESSOR MAP:

84 28BD

BLOCK:

PLAT:

STYLE:

Vernacular

YEAR BUILT:

Hill's Addition Ca. 1890

USE:

Residential

ALTERATIONS:

Minor

DESCRIPTION: This one and one half story residence is T shaped in plan with additions and has a steeply pitched intersecting gable roof with composition shingles. Wide shiplap siding sheaths the exterior, ending with cornerboards and caps A concrete block foundation supports the building. The windows are one over one double hung wood sash with a projecting cornice. The gable roof extends to cover a porch with slightly battered

National Register of Historic Places Continuation Sheet

			_	
Section	number	7	Page	<u>45</u>

porch supports. The porch balustrade has been replaced. The building faces west on South Second Street and is in excellent condition.

Don and Maude Barton resided in the building for a number of years. Don had a barber shop on S. Main Street in Independence.

73

ADDRESS:

489 S. 2nd Street

CLASSIFICATION:

Secondary

TAX LOT:

400

OWNER:

Norman and Leo Schaublin

LOT:

5

P.O. Box 5169 Salem. OR 97351

ASSESSOR MAP:

84 28BA

BLOCK:

5

PLAT:

64 28BA Hill's Town DL

Vernacular

YEAR BUILT:

Ca. 1880

STYLE: USE:

Apartments

ALTERATIONS:

Moderate

DESCRIPTION: This two and one half story residence is rectangular in plan with additions. There is a truncated hip roof with exposed rafters covered with composition shingles. There is a central gable dormer on the front elevation. Shiplap siding with cornerboards sheaths the exterior. A wooden watertable caps the concrete foundation. The windows are one over one double hung wood sash. There is a porch covered with a hip roof and supported by square wooden posts on the front elevation. The building faces west on the corner of South Second Street and "E" Street and is in good condition.

The Dunckel Apartments was originally built as a school in 1880. It represents the oldest school building remaining in Independence. Sometime prior to 1902 the building was moved from the original site on the NE corner of 4th and "C" Streets to its present site on the corner "E" and 2nd Streets. The building was purchased by Edward and Stella Dunckel and converted and enlarged into the Dunckel Apartments around 1920. They also owned the Independence Laundry located on "E" Street.

74

ADDRESS:

NA

CLASSIFICATION:

Vacant

TAX LOT:

900

OWNER:

City of Independence

LOT:

4

ASSESSOR MAP:

84 28BD

BLOCK:

6

PLAT:

Hill's Town

Independence, OR 97351

STYLE:

NA

National Register of Historic Places Continuation Sheet

Section nu	mber	7 P	age4	6
------------	------	-----	------	---

YEAR BUILT: **ALTERATIONS:** NA NA USE:

NA

75

ADDRESS:

2nd and D-Hop Warehouse

CLASSIFICATION: OWNER:

Primary Southern Pacific Industrial

901 TAX LOT:

LOT:

1-4

Development

201 Mission Street San Francisco, CA. 94105

ASSESSOR MAP:

84 28BD

BLOCK:

PLAT:

Hill's Town

STYLE: USE:

Industrial Vacant

YEAR BUILT: **ALTERATIONS:** Ca. 1888, Ca. 1910

Moderate

DESCRIPTION: This two story warehouse is rectangular in plan and has a low pitched gable roof with overhanding eaves and exposed rafters. Shiplap siding sheaths the exterior. A wooden watertable caps the concrete foundation. The windows are six light fixed pane and four over four and six over six double hung wood sash. There is a cupola on the roof. The freight doors on the west elevation are of vertical board siding capped with a projecting hood. There is a shed addition to the east covered with metal siding. The warehouse to the south is a later addition. The building faces east on East Second Street. There is an alley and open lots to the west. The building is in poor condition.

This one story warehouse, which is a later addition to the warehouse to the north, is rectangular in plan and has an aluminum bellcast triple gable roof. Vertical wood siding sheaths the exterior. A vertical wood skirt covers the foundation. The windows are boarded up and a sliding door remains. The building has exposed rafters. It faces east between "D" Street and South Second Street and is in poor condition. There is a railroad crossing adjacent to the building to the east.

The hop warehouses located on Second Street between "D" and "E" Streets ar the only remaining utilitarian buildings in Independence directly associated with the hop industry. The northern portion of the building was constructed around 1888 as storage facilities for the baled hops before being sold. A majority of the farmers in the area stored their hops in These warehouses. The warehouses were located adjacent to the railroad line and depot.

National Register of Historic Places Continuation Sheet

Page ___47__ Section number ___

76

ADDRESS:

203 Monmouth Street

CLASSIFICATION:

Historic Non-

Contributing

OWNER:

William L. Puntney

1620 Candlewood NE

Salem, OR 97303

ASSESSOR MAP:

84 28BA

BLOCK:

TAX LOT:

PLAT:

Hill's Town Ca. 1925

STYLE: USE:

LOT:

Commercial Commercial

4900

1

YEAR BUILT: **ALTERATIONS:**

Major

DESCRIPTION: This one story commercial building is irregular in plan and has a flat roof. Vertical board siding sheaths the exterior. The windows are fixed pane commercial. There is a transom light above the entrance and a cut away side entry on South Second Street. The building has been resided and a wood shingle overhang added. There are storage sheds with flat roofs and vertical board siding to the rear. The building faces north on the corner of Monmouth Street and South Second Street and is in fair condition.

The Independence Lumber Yard was originally located in the building for many years. Later uses of the building include a saw shop and a battery shop.

77

ADDRESS:

240 Monmouth Street

CLASSIFICATION:

Compatible Non-

TAX LOT: 5800

Contributing

OWNER:

City of Independence

LOT:

240 Monmouth Street Independence, OR 97351

84 28BA

PLAT:

BLOCK:

Northwest Regional

Hill's Town

STYLE:

YEAR BUILT:

ASSESSOR MAP:

1968

USE:

Government

ALTERATIONS: None

DESCRIPTION: This one story City Hall building is irregular in plan and has a low overlapping gable roof. The building is constructed of concrete. A concrete foundation supports the building. The windows are aluminum sliders and fixed pane. The west end has Fire Department doors, and there are two fire truck doors to the rear. There is an overhang with exposed boards. The windows have been altered. The building faces south on the comer of Monmouth Street and South Second Street and is in good condition.

National Register of Historic Places Continuation Sheet

Page __48 7 Section number __

> 78 **ADDRESS:** NA **CLASSIFICATION:** Vacant TAX LOT: 5700 OWNER: City of Independence LOT: 2 240 Monmouth Street Independence, OR 97351 84 28BA ASSESSOR MAP: BLOCK: 8 PLAT: Hill's Town STYLE: NA YEAR BUILT: NA USE: NA **ALTERATIONS:** NA

79 ADDRESS:

216 S. 2nd Street

CLASSIFICATION:

Compatible Non-

Contributing

OWNER:

PLAT:

Ernest and Lolita Varner

1958 Mistwood Dr. NE

Salem, OR 97303

ASSESSOR MAP:

84 28BA Hill's Town

YEAR BUILT:

1961

ALTERATIONS: None TAX LOT:

LOT:

1

5600

BLOCK:

STYLE: Commercial USE: Government

DESCRIPTION: This one story Post Office is rectangular in plan and has a flat roof with a flush cornice. The building is constructed of brick. A concrete foundation supports the building. The windows are fixed pane in triplets. There is a recessed entry and concrete block decoration on the main facade. The building faces east on the corner of South Second Street and "C" Street and is in good condition.

80

ADDRESS:

NA

CLASSIFICATION: OWNER:

Vacant

TAX LOT: LOT:

6700 4

Dalvina Robinson 158 Second Street

Independence, OR 97351

ASSESSOR MAP:

84 28 BA

BLOCK: STYLE:

NA

PLAT:

Hill's Town

National Register of Historic Places Continuation Sheet

Section number _____7 Page ___

> YEAR BUILT: **ALTERATIONS:**

NA NA

USE:

NA

81

ADDRESS:

158 S. 2nd Street

CLASSIFICATION: OWNER:

Primary Dalvina Robinson TAX LOT: LOT:

6600 2, 3

158 S. 2nd Street

Independence, OR. 97351

ASSESSOR MAP:

84 28BA

BLOCK:

Queen Anne

PLAT:

Hill's Town Addition Ca. 1899

STYLE: USE:

Residential

YEAR BUILT:

* ALTERATIONS: Minor

DESCRIPTION: This two story residence is asymmetrical in plan. It has a flared hip roof which is crested with a small gable peak, and with an intersecting pedimented front gable. The roof is covered with composition shingles. There are hip roof wings. Tongue and groove siding with cornerboards sheaths the exterior. A concrete block foundation supports the building. The windows are one over one double hung wood sash and fixed sash with lattice work. The hip roof porch has exposed rafters. There is a corbelled chimney. A concrete porch stoop replaces the original wooden porch. The building faces east on South Second Street and is in excellent condition.

The building was owned for a number of years by the S.B. Walker family. The Walker's were prominent hop growers in the area. The Walker's son R. M. Walker became the president of the First National Bank of Independence and was Mayor from 1918 to 1925. Walker's other son Dean, served as Senator in the State Legislature for many years The house remained in the Walker family until 1924 when it was sold to the Schwabauer family.

82

ADDRESS:

NA

CLASSIFICATION:

Vacant

TAX LOT:

6500

OWNER:

Dalvina Robinson etal 295 Monmouth Street

LOT:

Independence, OR 97351

Hill's Town

BLOCK:

ASSESSOR MAP: PLAT:

84 28BA

STYLE:

NA

YEAR BUILT:

NA

USE:

NA

National Register of Historic Places Continuation Sheet

Section number7 Page50_	
-------------------------	--

ALTERATIONS:

NA

83

ADDRESS:

116 S. 2nd Street

CLASSIFICATION:

Primary Ken and Delores Brinkerholf TAX LOT:

6400

OWNER:

116 S. 2nd Street

LOT:

1

Independence, OR. 97351

BLOCK:

ASSESSOR MAP: PLAT:

84 28BA Hill's Town Addition

STYLE:

Oueen Anne Residential

YEAR BUILT: **ALTERATIONS:**

Ca. 1900 Moderate

USE: **GARAGE:**

Contributing

DESCRIPTION: This one and one half story residence is L shaped in plan and has an intersecting gable roof with partial return is covered with composition shingles. There is a gable dormer on the west elevation. Weatherboard siding and fishscale shingles on the gable ends sheath the exterior. The panelled friezeboard has a cannonball motif. A concrete and brick foundation supports the building. The windows are paired and tripled one over one double hung wood sash with a projecting comice, and casement. There is a rear porch covered with a hip roof which has chamfered supports, decorative brackets and a turned balustrade. A polygonal bay window has been added to the east elevation. The building faces east on the corner of South Second Street and "B" Street and is in excellent condition.

There is a contributing one story carriage house with tongue and groove siding and a gable roof attached to the residence. The folding garage doors are multi-paned fixed windows on the top portion and panels on the bottom.

The building is associated with the Kirkland family who were an early prominent family in Independence. Justinian W. Kirkland was a businessperson, civic leader and mayor of Independence from 1888 to 1889. Kirkland was born in Missouri on February 15, 1828 and served in the Confederate army during the Civil War. After the war he settled in Montana and worked in the mining and freighting business. In 1869 Kirkland moved to Polk County and engaged in farming near Rickreall. He moved to Independence in 1885 and became involved in real estate. The Kirklands built a residence on the southwest corner of 2nd and "B" Street in 1889 and, in around 1900, they constructed this structure. Kirkland's first wife was Katherine Johnson, who died in 1891 and his second wife was Sarah Douty. Justinian was president of the board of trade of Independence and was involved with the Masons, Odd Fellows and Knights of Pythias.

National Register of Historic Places Continuation Sheet

Section number ____7 Page ___51___

84a.

ADDRESS:

261 "B" Street

CLASSIFICATION:

Compatible Non-

TAX LOT:

7100

OWNER:

Contributing Mary and Clifford Harden

LOT:

8

261 "B" Street Independence, OR 97351

ASSESSOR MAP:

84 28BA

BLOCK:

9

PLAT:

Hill's Town

STYLE: USE:

Ranch Residential

YEAR BUILT: **ALTERATIONS:**

1962 None

DESCRIPTION: This one story residence is rectangular in plan and has an intersecting hip roof with composition shingles. Asbestos siding sheaths the exterior. A concrete foundation supports the building. The windows are aluminum glass sliders. The residence faces north on "B" Street and is in good condition.

846

ADDRESS:

111 S. 3rd Street

CLASSIFICATION:

Secondary

TAX LOT: 7100

Clifford and Mary Harden

8

OWNER:

261 "B" Street

LOT:

Independence, OR. 97351

BLOCK:

ASSESSOR MAP: PLAT:

84 28BA

Vernacular

YEAR BUILT:

Hill's Town Addition Ca. 1888

STYLE: USE:

Residential

ALTERATIONS:

Moderate

DESCRIPTION: This one and one half story residence is L shaped in plan. It has an intersecting gable roof with a shed roof dormer and composition shingles. Weatherboard siding with cornerboards sheaths the exterior. A concrete block foundation supports the building. The windows are one over one double hung wood sash with projecting cornices, on the south elevation. There is a porch covered with a hip roof which is supported by square posts and a solid balustrade. The shed roof dormer and hip roof porch are later additions, c. 1910. The building faces west on the corner of South Third Street and "B" Street and is in excellent condition.

Early residents of the building were the Hinkle family. Emma Hinkle was born in the building in 1896.

National Register of Historic Places Continuation Sheet

Section number ____7___

85

ADDRESS:

135 S. 3rd Street

Contributing

CLASSIFICATION:

Historic Non-

TAX LOT:

7000

OWNER:

Albert and Mary Ann Henry

LOT:

135 S. 3rd Street

7

ASSESSOR MAP:

Independence, OR 97351 84 28BA

BLOCK:

PLAT:

Hill's Town Ca. 1900

STYLE: USE:

Minimal Tract Residential

YEAR BUILT: **ALTERATIONS:**

None

DESCRIPTION: This one and one half story residence is L shaped in plan. It has an intersecting gable roof with boxed eaves and a partial return and covered with composition shingles. Undulating fire retardant shingle sheaths the exterior. A concrete foundation supports the building. The windows are one over one double hung wood sash and fixed pane. The entrance has glass block sidelights. The building was extensively remodeled in ca. 1907 and in 1950. The building faces west on South Third Street and is in good condition.

The building was occupied by Dean Craven from 1904 to around 1911-12. Craven worked at R.M. Wade Hardware in Independence. Elmer and Hazel Addison were long time residents of the building and remodeled the building in the 1950's. The Addisons were owners of the Addison Furniture Store on Main Street in Independence.

86

ADDRESS:

284 "C" Street

CLASSIFICATION:

Historic Non-Contributing

TAX LOT:

6900

OWNER:

Harold and Fran Engblom

LOT:

5,6

284 "C" Street

ASSESSOR MAP:

Independence, OR. 97351

84 28BA

BLOCK:

Vernacular

PLAT:

Hill's Town

STYLE:

YEAR BUILT: **ALTERATIONS:**

1885 Major

USE:

Residential

DESCRIPTION: This one and one half story residence is asymmetrical in plan and has a bellcast multi-hip roof with shed roof corners on the east and west elevations. Asphalt

National Register of Historic Places Continuation Sheet

Section	number	7	Page	53
Section	number		raye	

shingles cover the original siding material. There is a concrete foundation. The windows are double hung wood sash and many have been replaced. There is a decorative frieze board and brackets which encircle the roof line. The gabled entry porch has a solid balustrade. Alterations include the dormers which were added c. 1920 and the asphalt shingles. The building faces north on the corner of South Third Street and "C" Street, and is in good condition.

The building was constructed in 1885 by A. Hodgins Kosterman. Later long time residents of the building included Dr. and Mrs. George Knott. Dr. Knott was a respected physician in the community for many years.

87

ADDRESS:

264 "C" Street

CLASSIFICATION:

Secondary

TAX LOT: 6800 LOT:

OWNER:

Lyon Lodge #29 Masons

5,6

Jose and Luz Gutierrez

264 "C" Street

Independence, OR 97351

ASSESSOR MAP:

84 28BA

BLOCK:

PLAT:

Hill's Town

STYLE:

Bungalow

YEAR BUILT:

1914

USE:

Residential

ALTERATIONS:

None

DESCRIPTION: This one and one half story residence is rectangular in plan with a rear extension. There is a gable roof with wide eaves, exposed rafters, and a shed roof dormer with exposed rafters. Weatherboard sheaths the exterior. A wooden watertable caps the cast stone foundation. Double hung wood sash, multi-pane casement and fixed pane windows decorate the front elevation. There is a rectangular bay window on the east elevation. The wide glazed front door has sidelights. The full width porch has a cast stone balustrade and pedestals with squat, rectangular supports. The building faces south on the corner of "C" Street and South Third Street, and is in excellent condition.

The building was constructed in 1914 by Clyde and Clara Williams. They owned the Williams Drugstore which was located in the J. S. Cooper Building until 1930. The house remained in the Williams family until it was sold ca. 1963.

88

ADDRESS: CLASSIFICATION: 255 "C" Street

Primary

TAX LOT:

6300

National Register of Historic Places Continuation Sheet

Section number __7 Page __54

OWNER:

Elmore G. Agena

7,8

Liane Moser and Heidi Agena 255 "C" Street

Independence, OR. 97351

84 28BA

BLOCK:

LOT:

8

ASSESSOR MAP: PLAT:

84 28BA Hill's Town

STYLE:

Queen Anne

YEAR BUILT:

Ca. 1902

USE:

Residential

ALTERATIONS:

Moderate

<u>DESCRIPTION</u>: This one and one half story residence is irregular in plan. It has a truncated hip roof with a projecting front gable and partial return. The roof material is composition shingles. Narrow shiplap siding and shingles on the gable end sheath the exterior. A wooden watertable caps the concrete pier foundation. The windows are elongated one over one double hung sash with a projecting cornice. A hip roof porch with jigsawn brackets, turned posts and balustrade is recessed into the main volume of the building. The building faces north on "C" Street and is adjacent to an alley to the east. The building is in fair condition.

This building is significant for its association with Francis A. Patterson, a prominent early citizen of Independence who was known for his stock-raising and farming interests in the state and his political affairs. Patterson was born in 1835 in St. Clair, Illinois and came west with his family in 1852, first settling in California. In 1857, the Pattersons moved to Oregon claiming 160 acres near Rickreall where they lived until 1881. At that time Patterson bought 320 acres of land adjacent to the town of Independence to the west and laid out two additions: Patterson's and Patterson's 2nd. He also owned a farm one half acre south of Independence. Patterson was very active politically, serving in the state legislature for two terms (1880 and 1882) and was appointed by the speaker of the house as chairperson of a committee to receive President Hayes. He was also a stockholder, promoter and president of the Independence-Monmouth Railroad for three years. Patterson married Caroline Tatum in 1859 in Kings Valley, OR. in subsequent years had ten children. Caroline and Francis Patterson retired in the residence in 1902 which they remodeled and rebuilt. Other occupants of the building include Thema Talent, who owned and rented the building at one time, E. A. Weddle and the Troxels.

89

ADDRESS:

263-269 "C' Street

CLASSIFICATION:

Historic Non-

TAX LOT:

6200

OWNER:

Contributing
Brenda M. Cutting

LOT:

7,8

9290 Parker Road

Independence, OR. 97351

National Register of Historic Places Continuation Sheet

Section number _____7_ Page __55_

ASSESSOR MAP:

84 28BA

BLOCK:

PLAT:

Hill's Town Ca. 1900

STYLE: USE:

Vernacular Residential

YEAR BUILT: **ALTERATIONS:**

Major

DESCRIPTION: This two story residence is irregular in plan and has a truncated hip roof with a projecting front gable with partial return. The roof material is composition shingles. Shingles with a frieze and frieze brackets sheath the exterior. A concrete foundation supports the building. The windows are four over four double hung sash on the south elevation and a full height rectangular bay projects from the front elevation. Decorative panels flank the rectangular bay windows. A flat roof porch with a decorative frieze and turned posts projects from the entry way. The rear door is composed of vertical panels. Alterations include new shingle siding, a replaced balustrade on the front porch and new fixed pane windows. There are also several additions to the rear elevation. The residence faces north on "C" Street and is in good condition.

M.W. and Flora Mix, and Francis and Caroline Patterson, both prominent citizens of Independence were former owners of the building. Francis Patterson platted two additions in Independence and was very active politically in the state, serving two terms as a legislator. He was also a shareholder and President of the Independence-Monmouth Railroad.

90

ADDRESS:

287 "C" Street Historic NonTAX LOT:

6100

CLASSIFICATION:

Contributing

OWNER:

Lyle and John Sansom,

LOT:

7,8

Wallace Gray

287 "C" Street

Independence, OR. 97351

ASSESSOR MAP:

84 28BA

BLOCK:

Vernacular

PLAT: YEAR BUILT: Hill's Town Ca. 1885

STYLE: USE:

Residential

ALTERATIONS:

Major

DESCRIPTION: This one and one half story residence is L shaped in plan and has an intersecting gable roof with full return and a skirt roof. The roof is covered with composition shingles, and has a decorative chimney. Vinyl siding and tongue and groove on the south elevation sheaths the exterior. A brick foundation supports the residence. The windows are one over one double hung wood sash. A rectangular bay window with a flat roof projects from the north elevation. Alterations include the bay window, the front porch

National Register of Historic Places Continuation Sheet

Section	number	7	Page	56
	110111001		9-	

and the addition of a wrought iron balustrade. The building faces north on "C" Street and has an adjacent alley to the east. It is in excellent condition.

A resident of the building in about 1925 was Mrs. Flora Mix. The building was rented to Vernor and Belle Gowen in the 1950's.

91

ADDRESS:

265 S. 3rd Street

CLASSIFICATION:

Compatible Non-

TAX LOT:

6002

OWNER:

Contributing Kent and Shirley Bauersfield

LOT:

6

265 S. 3rd Street

Independence, OR 97351

ASSESSOR MAP:

84 28BA

BLOCK:

8 Ranch

PLAT:

Hill's Town

STYLE:

YEAR BUILT:

1971

USE:

Residential

ALTERATIONS: None

DESCRIPTION: This one story residence is L shaped in plan and has a hip roof with a projecting hip roof and composition shingles. Wood shingles sheath the exterior. A concrete foundation supports the building. The windows are paired hoppers and fixed pane. There is a recessed entry. The building faces west on South Third Street and is in good condition.

There is a one car garage in a compatible style to the north. The building has a hip roof and is clad with fire retardant shingles.

92

ADDRESS:

NA

CLASSIFICATION:

Vacant

TAX LOT:

6000

OWNER:

LOT:

Portion Lts. 7 and 8

ASSESSOR MAP:

N/A 84 28BA

BLOCK:

8

PLAT:

Hill's Town

STYLE:

NA

YEAR BUILT: **ALTERATIONS:** NA NA

USE:

NA

National Register of Historic Places Continuation Sheet

Section	number	7	Page	57
---------	--------	---	------	----

93

ADDRESS:

260, 290 Monmouth Street

CLASSIFICATION:

Non-Compatible

TAX LOT: 6001

OWNER:

Non-Contributing

LOT:

5

Maxine and Philip Orange 6120 S. 13th St

Independence, OR 97351

BLOCK:

ASSESSOR MAP:

84 28BA

STYLE:

Highway Commercial

PLAT:

Hill's Town 1957

USE:

Commercial

YEAR BUILT: **ALTERATIONS:**

None

DESCRIPTION: This one story office building is rectangular in plan and has a mansard roof with composition shingles. Vertical siding sheaths the exterior. The windows are aluminum sliders and fixed pane. The building has slender columns with brackets. The building faces south on the corner of Monmouth Street and South Third Street and is in good condition.

94

ADDRESS:

256 Monmouth Street

CLASSIFICATION:

Secondary

TAX LOT:

5900

OWNER:

Dalvina Robinson

LOT:

5

295 Monmouth Street

Independence, OR 97351

ASSESSOR MAP:

84 28BA

BLOCK:

PLAT: YEAR BUILT: Hill's Town Ca 1925

STYLE: USE:

Vernacular Residential

ALTERATIONS:

None

DESCRIPTION: This one story residence is rectangular in plan and has a gable roof with composition shingles. Shiplap siding sheaths the exterior. A concrete foundation supports the building. The windows are nine over one double hung wood sash. There is a pent roof entry. The building faces south on Monmouth Street with a alley located to the east. and is in poor condition.

The building replaced an earlier structure and was built by Edna and Wilber Youtzy in 1925.

National Register of Historic Places Continuation Sheet

Section number ___7 Page __58_

95

ADDRESS:

261 Monmouth Street

CLASSIFICATION:

Historic Non-

Contributing

TAX LOT:

5400

OWNER:

Bruce and Phyllis Stuwe

LOT:

7,8

261 Monmouth

Independence, OR 97351

84 28BA

BLOCK:

Vernacular

PLAT:

Hill's Town YEAR BUILT: Ca. 1880

STYLE: USE:

Residential

ALTERATIONS:

ASSESSOR MAP:

Major

DESCRIPTION: This one story residence is rectangular in plan and has a gable roof with exposed rafters, covered with composition shingles. Fire retardant shingles sheath the exterior. The windows are double hung wood sash with twelve over one lights. There is a shed roof front porch with wrought iron posts. The shutters, end wall chimney and front porch are all additions. There are also additions to the rear. The building faces east on Monmouth Street and is in good condition.

This building was originally owned by A. J. Reiss who operated a variety of businesses in Independence including an agricultural and implement store.

96

ADDRESS:

275 Monmouth Street

CLASSIFICATION:

Primary

TAX LOT:

5501

OWNER:

Dalvina Robinson

LOT:

7,8

295 Monmouth Street

Independence, OR 97351

ASSESSOR MAP:

84 28BA

BLOCK:

7

PLAT:

Hill's Town

STYLE:

Eastlake

YEAR BUILT:

Ca. 1885

USE:

Residential

ALTERATIONS:

Minor

<u>DESCRIPTION</u>: This two story residence is asymmetrical in plan and has an intersecting gable roof with composition shingles. Narrow shiplap with cornerboards sheath the exterior. A wooden watertable caps the concrete block foundation. The windows are one over one double hung wood sash with a projecting cornice. There is a polygonal bay window on the east elevation. The front door is panelled and glazed with a transom light. The hip roof entry porch has a spindle frieze, brackets and a turned balustrade. There is a corbelled chimney and the gable ends have decorative spindle work. Additions were made to the structure in 1892 and 1902. There is an attached shed. The building faces north on

National Register of Historic Places Continuation Sheet

Section	number	7	Page	59
SECUUII	HUHHDEL		i ago	

Monmouth Street and is in good condition.

The building has had several owners throughout the years. Some of the occupants include Ivy Thomas, Paul DuChein and Phil Orange. Orange was an optometrist in Independence and lived in the house from 1953 to 1970 when it was purchased by the DuCheins.

97

ADDRESS:

285 Monmouth Street

CLASSIFICATION:

Secondary

TAX LOT:

5500

OWNER:

Dalvina Robinson

LOT:

NA

295 Monmouth Street

Independence, OR 97351

ASSESSOR MAP:

84 28BA

BLOCK:

PLAT:

Hill's Town

STYLE:

Colonial Revival

YEAR BUILT:

Ca. 1939

USE:

Residential

ALTERATIONS:

Moderate

DESCRIPTION: This one and one half story residence is T shaped in plan and has a gable roof with three gable dormers on the front elevation and a shed roof dormer on the rear elevation. The roof material is composition shingles. Wide weatherboard siding with cornerboards sheaths the exterior. A concrete foundation supports the building. The windows are six over six double hung wood sash. The front door has sidelights. There is a pedimented entry porch with four classical columns with capitals on the main elevation. There is a round window in the pedimented gable entry. The building has been resided and the garage is a later addition. The building faces north on the corner of Monmouth Street and South Third Street and is in good condition.

A. L. and Ivy Thomas built the residence in 1939. Albert Thomas owned and operated a hardware store located in the Masonic building for many years and served as Mayor of Independence from 1929 to 1936. Albert died in 1947. Ivy Thomas was born in Burton, Oregon and moved to Independence at the age of six. She taught elementary school and high school for more than thirty years and was very active in the Women's Club, the Eastern Star Lodge and the Daughters of the Nile. Ivy died in 1985 at the age of one hundred and three. The Albert and Ivy Thomas Educational Trust Fund was set up after the Thomas' deaths to help students in Independence.

98

ADDRESS:

360 S. 3rd Street

CLASSIFICATION:

Secondary

TAX LOT:

10800

National Register of Historic Places Continuation Sheet

Section number ____7 Page _60

OWNER:

Margrit Bartley et al and

LOT:

3

Vance and Lucille Vanwoert P.O. Box 5

Independence, OR. 97351

BLOCK:

14

ASSESSOR MAP:

84 28BA

STYLE:

Craftsman

PLAT: YEAR BUILT: Hill's Town Ca. 1927

USE:

Residential

ALTERATIONS:

None

DESCRIPTION: This one story residence is rectangular in plan and has a low pitched intersecting gable roof with wide eaves, exposed rafters and composition shingles. The exterior is covered with weatherboard siding with a slightly flared base. A concrete foundation supports the building. The windows are fixed pane and casement windows in bays. There is a polygonal bay window on the south elevation. The projecting gable roof porch has truncated stuccoed supports. There is a stuccoed chimney. The building faces east on South Third Street and is in excellent condition.

There is a two car garage associated with the structure. The building has a gable roof and is covered with weatherboard.

The building was constructed by Ira Mix, the president of the First National Bank of Independence.

99

ADDRESS:

340 S. 3rd Street

CLASSIFICATION:

Primary

TAX LOT:

10600

OWNER:

Independence Women's

LOT:

1, 2

Club

340 S. 3rd Street

Independence, OR. 97351

ASSESSOR MAP:

84 28BA

BLOCK:

14

PLAT:

Hill's Town Addition

STYLE:

Gothic Revival

YEAR BUILT:

1882

USE:

Residential

ALTERATIONS:

Moderate

DESCRIPTION: This one story club house is rectangular in plan and has a steeply pitched gable roof with brackets covered with composition shingles. The exterior is covered with narrow shiplap siding and square staggered butts in the upper gable end. Concrete piers

support the building. The windows are paired lancet one over one double hung wood sash with a recessed cross on the keystone. The north elevation has a full height polygonal bay window. There is a lancet transom above the panelled and glazed entrance. There is a blind

National Register of Historic Places Continuation Sheet

Section number _____7 Page $\frac{61}{}$

> Gothic arch in the north elevation. The fifty foot steeple has been removed and a chimney added. The building faces east on South Third Street and is in good condition.

The building was originally built as a church by the Presbyterian congregation in 1882, and was located on the corner of 4th and "D" Streets. In February 1914 a group of "progressive" women formed the Independence Women's Club with the goal of fixing up and enhancing the community. In 1924 the Presbyterian Church was given to the Women's Club to be used as a meeting place. The building was also used for parties, receptions and weddings. Some of the original officers included Jessie Cooper, Mrs. Joe Hubbard, and Grace Swope. The building was moved to its present site in 1928 and is still owned by the Women's Club.

100

ADDRESS:

311 Monmouth Street

CLASSIFICATION:

Secondary

City of Independence

LOT:

10601

OWNER:

240 Monmouth Street

Independence, OR 97351

ASSESSOR MAP:

84 28BA

BLOCK:

TAX LOT:

PLAT:

Hill's Town

STYLE:

Colonial Revival

YEAR BUILT:

1929

Residential

USE:

ALTERATIONS:

Minor

DESCRIPTION: This one story public library is rectangular in plan with a rear addition and has a gable roof with composition shingles. Weatherboard siding sheaths the exterior. A concrete foundation supports the building. The windows are six over six double hung wood sash with a projecting comice and panelled shutters. There is a Palladian window on the east elevation. A projecting pedimented entrance with partial returns is on the north elevation. The solid entry door is flanked with multipaned sidelights and pilasters. A lunette shaped fanlight is above the door. The rear extension is an addition. The building faces north on the corner of Monmouth Street and South Third Street and is in excellent condition.

The Independence Public Library was designed by Portland architect Harold D. Marsh and constructed by Charles Smiley, an Independence contractor. The building was completed October 25,1929 at a cost of \$5600, not including the architects fees. The site for the library was donated by the Women's Club and a majority of the building costs were financed by the taxpayers. The library had a fireplace, a reading room measuring 30 x 48 feet and an executive and work room measuring 18 x 20 feet. Many of the furnishings and books were donated to the library by prominent Independence families. The building remains virtually unaltered.

National Register of Historic Places Continuation Sheet

Section number ___7 Page _ 62

101

ADDRESS:

341 Monmouth Street

CLASSIFICATION:

Non-Compatible Non-Contributing

OWNER:

Manuel Velasquez

LOT:

1

10700

PO Box 53

Independence, OR 97351

ASSESSOR MAP:

84 28BA Hill's Town BLOCK:

TAX LOT:

14 Ranch

PLAT: YEAR BUILT:

1974

STYLE: USE:

Residential

ALTERATIONS:

None

DESCRIPTION: This one story residence is rectangular in plan and is covered with a tiled gable roof. Wide weatherboard siding sheaths the exterior. A concrete foundation supports the building. The windows are aluminum sliders and fixed pane. There is a two car garage attached to the west end. The building faces south on Monmouth Street and is in good condition.

102

ADDRESS:

330 Monmouth Street

CLASSIFICATION:

Primary

TAX LOT:

10102

OWNER:

Independence/ Monmouth

LOT:

P.O. Box 75

Independence, OR 97351

ASSESSOR MAP:

84 28BA

BLOCK: STYLE:

Spanish Colonial

PLAT:

Hill's Addition 1874

USE:

Religious

YEAR BUILT: **ALTERATIONS:**

Moderate

DESCRIPTION: This one story church is rectangular in plan with additions. It is covered with a gable roof of composition shingles. There is an octagonal bell tower on the east elevation. Wide shiplap siding with cornerboards sheaths the exterior, the bell tower is covered with shingles. A watertable caps the wood skirted foundation. The windows are multi-light double hung wood sash and stained glass with round heads. There is a cornice above the front door with a panelled frieze. The bell tower has a dentil course and a bracketed cornice. There are arched openings above with label moldings and pilasters. The front doors have been replaced and an extension added to the west elevation. This addition has a shingle gable roof, narrow tongue and groove siding, and a porch with

National Register of Historic Places Continuation Sheet

Section number $_{-}$	7	Page	63
-----------------------	---	------	----

turned posts. The steeple was added in 1910. The building faces east on the corner of Monmouth Street and South Third Street and is in good condition.

The church is perhaps the earliest church building in Independence and was originally used by the Methodist congregation. The lot was donated to the trustees by Henry Hill in 1874 and the church was constructed under the direction of Reverend N. M. Skipworth. Skipworth came to Oregon from Louisiana in 1874 and served as the first pastor in the new church building until 1879. The building remained in the ownership of the Methodists until 1905 when it was put up for sale. The church was sold to the Roman Catholic Church in 1910. At that time an apartment addition was added to the west side of the building and the original steeple was replaced by a bell tower. The building remained in the Catholic Church ownership until 1968 when it was sold to a private party. The building is currently being used by the Nazrene Church and was entered on the National Register of Historic Places in 1986.

103

ADDRESS:

260 S. 3rd Street

CLASSIFICATION:

Secondary

TAX LOT:

10000

OWNER:

PLAT:

Roger and Annie Stene

LOT:

2

260 S. 3rd Street

Independence, OR. 97351

BLOCK:

13

ASSESSOR MAP:

84 28BA

Hill's Town Addition

STYLE:

Vernacular

YEAR BUILT:

Ca. 1900

USE:

Residential

ALTERATIONS:

Moderate

<u>DESCRIPTION:</u> This two story residence is rectangular in plan with an addition to the west elevation. It has a wood shingle gable roof with a bracketed gable, wide bargeboards, exposed rafters and brackets. Shiplap siding and shingles in the upper gable ends sheath the exterior. A concrete block foundation supports the building. The windows are one over one double hung wood sash with a small upper sash on the ground floor and a projecting cornice. The hip roof porch has a central gable and a solid balustrade, with square panelled posts. There is a corbelled chimney. The gable on the west elevation is an addition. The building faces east on South Third Street and is in good condition.

104

ADDRESS:

224 S. 3rd Street

CLASSIFICATION:

Secondary

TAX LOT:

9900

OWNER:

Rose Bryan Englehaupt

LOT:

1. 2

National Register of Historic Places Continuation Sheet

Section	number	7	Page	64

224 S. 3rd Street

Independence, OR. 97351

ASSESSOR MAP: 84 28BA BLOCK: 13

PLAT: Hill's Town STYLE: Craftsman YEAR BUILT: 1909 USE: Duplex

ALTERATIONS: Minor

<u>DESCRIPTION</u>: This two story residence is rectangular in plan and has a gable roof with exposed purlins and bargeboards. It is covered with composition shingles. Twin gabled wall dormers project from the roof line. Narrow shiplap siding sheaths the exterior. A concrete foundation supports the building. The windows are paired one over one double hung wood sash with a projecting cornice. There are multi-light french doors at the port cochere and main entrances. A flat roof porch with battered posts and exposed rafters covers the main entrance. The second floor has an end wall enclosed porch. The exterior stairs on the south elevation were added, c. 1960. The building faces east on the corner of South Third Street and "C" Street and is in excellent condition.

The building was originally owned by J.S. Cooper, a prominent businessperson in Independence. Cooper developed numerous properties throughout the city including the J.S. Cooper Block. Cooper was elected major of Independence from 1904 to 1905. Another prominent resident of the building was Dean Walker. The Walker's were hop growers, owning one of the largest hop yard in the area. The Walker's son R. M. Walker became the president of the First National Bank of Independence and was mayor from 1918 to 1925. Walker's other son Dean, served as Senator in the State Legislature for many years

105

ADDRESS: 190 S. 3rd Street

CLASSIFICATION: Primary TAX LOT: 9400

OWNER: Barbara Martin LOT: 389 S. Main Street

Independence, OR. 97351

ASSESSOR MAP: 84 28 BA BLOCK: 12

PLAT: Hill's Town Addition STYLE: Stick Style

YEAR BUILT: Ca. 1888 USE: Residential

ALTERATIONS: None

<u>DESCRIPTION:</u> This two story residence is asymmetrical in plan with a rear addition, and has an intersecting gable roof covered with composition shingles. Narrow shiplap siding and fishscale shingles covers the exterior. A brick foundation supports the building. The windows are one over one double hung wood sash. The porch is covered with a hip roof

National Register of Historic Places Continuation Sheet

Section number	7	Page	65
----------------	---	------	----

which has a pedimented gable at the entrance, turned posts, a turned balustrade and jigsawn brackets. The building faces east on the corner of South Third Street and "C" Street and is in fair condition.

The building was possibly built by a Mr. Baldwin. Later occupants included the Amsberry in 1941, John and Barbara Martin in the 1950's and Francis and Helen Keig in the 1960's.

106

ADDRESS:

160 S. 3rd Street

CLASSIFICATION:

Compatible Non-Contributing

TAX LOT:

9300

OWNER:

Lloyd and Ulrike Halverson.

LOT:

3

Judith Ann Eagle

160 S. 3rd Street Independence, OR 97351

84 28BA

BLOCK:

PLAT: YEAR BUILT: Hill's Town Ca. 1950

STYLE: USE:

International Residential

ALTERATIONS:

ASSESSOR MAP:

None

DESCRIPTION: This two story residence is irregular in plan and has an intersecting hip roof with composition shingles. Undulating fire retardant shingles sheath the exterior. A concrete foundation supports the building. The windows are one over one double hung wood sash and glass block. There is an attached flat roof garage associated with the residence. The building faces east on South Third Street and is in good condition.

107

ADDRESS:

138 S. 3rd Street

CLASSIFICATION:

Primary

TAX LOT: 9200

OWNER:

Neil Wood and

Alton and Catherine Boe

LOT:

138 S. 3rd Street

Independence, OR.97351

ASSESSOR MAP:

84 28BA

BLOCK:

12

PLAT:

STYLE:

Vernacular

YEAR BUILT:

Hill's Addition Ca. 1890

USE:

Residence

ALTERATIONS:

Moderate

DESCRIPTION: This two story residence is T shaped in plan with a rear addition and has

National Register of Historic Places Continuation Sheet

Section	number	7	Page	66
Jechon	HUHHOU		. ~g~ -	

an intersecting gable roof with composition shingles. Shiplap siding with corner pilasters covers the exterior. Brick piers support the building. The windows are paired one over one double hung wood sash with a projecting cornice and a picture window. The back door has round headed panels. There is an interior corbelled chimney. The corner entrance has been enclosed and a picture window has replaced the original rectangular bay window. The building faces east on South Third Street and is in fair condition.

There is a two car garage associated with the structure. The building is covered with a gable roof and clad with shiplap siding.

The building was occupied by the McDonald family in 1941. McDonald operated a tire store on Main Street in Independence.

108

ADDRESS:

112 S. 3rd Street

CLASSIFICATION:

Primary City of Independence TAX LOT:

9100

OWNER:

Independence, OR, 97351

LOT:

1

ASSESSOR MAP:

24 28BA

BLOCK:

12

PLAT:

Hill's Town Addition

STYLE:

Queen Anne

YEAR BUILT:

1888

USE:

Museum

ALTERATIONS:

Moderate

DESCRIPTION: This one story museum is asymmetrical in plan and has a multi-gable roof with a rectangular tower covered with composition shingles. Brick sheaths the exterior except for the gable ends which are covered with decorative shingles. Wide shiplap siding sheaths the tower. A brick foundation supports the building. The windows are mostly round headed one over one double hung wood sash. There is also a stained glass fanlight and stained glass windows. The double doors are tall and narrow with vertical panels. There is a bracketed shed roof at the tower entrance. The top portion of the tower was removed in 1975 and the basement and north wing were added in 1916. The building faces north on the corner of South Third Street and "B" Street and is in excellent condition.

The building was constructed in 1888 for the First Baptist Church. The church was organized in 1869 in Kings Valley (Benton County) by the Reverend John W. Osbourne. The congregation first meeting place was located in a school house on the McElmurray farm and a building on the Alexander farm. The new building was began in 1888 and completed in 1889 at a cost of \$4,000. The building is the only brick church in the Independence area. The City of Independence purchased the building in 1975 and converted it into the Independence Heritage Museum.

National Register of Historic Places Continuation Sheet

Section number _____7 Page _

109

ADDRESS:

86 S. 3rd Street

CLASSIFICATION:

Secondary Jerry and Sharon Clinton TAX LOT:

8500

OWNER:

86 S. 3rd Street

LOT:

4

Independence, OR. 97351

84 28BA

BLOCK:

ASSESSOR MAP: PLAT:

Hill's Town Addition

STYLE: USE:

Bungalow Residential

YEAR BUILT:

Ca. 1915

ALTERATIONS: None

DESCRIPTION: This one and one half story residence is rectangular in plan and has an intersecting gable roof with exposed rafters, wide eaves, brackets and composition shingles. Narrow shiplap siding sheaths the exterior. A concrete foundation supports the building. The windows are one over one double hung wood sash and fixed sash with a projecting cornice. There is a polygonal bay window on the south elevation. The porch which is covered with a gable roof, has large rectangular supports. The building faces east on the corner of South Third Street and "B" Street and is in excellent condition.

The building was constructed in 1915 by Charles Taylor, a barber. Later occupants were Jim and Edra Coon who owned the Club Tavern in downtown Independence.

110

ADDRESS:

62 S. 3rd Street

CLASSIFICATION:

Primary Frank and Nellie Carrillo TAX LOT:

8400

OWNER:

LOT:

3

62 S. 3rd Street

Independence, OR. 97351

BLOCK:

11

ASSESSOR MAP:

84 28BA

STYLE:

Vernacular

PLAT: YEAR BUILT: Hill's Town Addition

USE:

Residential

ALTERATIONS:

Ca. 1888

Moderate

DESCRIPTION: This one and one half story residence is T shaped in plan and has an intersecting gable roof covered with composition shingles. Narrow shiplap siding with corner pilasters sheaths the exterior. A concrete block foundation supports the building. The windows are one over one double hung wood sash with a projecting comice. There is a shed roof porch with square posts and a solid balustrade which is a later addition. The

National Register of Historic Places Continuation Sheet

	Section	number		Page	68
--	---------	--------	--	------	----

brick foundation has been replace with concrete block. There is shed to the northwest of the residence. The building faces west on South Third Street and is in excellent condition.

The building was owned by the Clodfelters in 1886. Clint Moore moved into the building around 1908 through 1950. Moore was the Mayor of Independence from 1916 to 1918.

111

ADDRESS: 364 1/2 "B" Street

CLASSIFICATION: Compatible Non- TAX LOT: 8300

Contributing

OWNER: Cockroach Construction Co. LOT: 3

P.O. Box 447

Independence, OR 97351

ASSESSOR MAP: 84 28BA BLOCK: 11

PLAT: Hill's Town STYLE: Vernacular YEAR BUILT: Ca. 1940 USE: Residential

ALTERATIONS: Moderate

<u>DESCRIPTION</u>: This one story residence is rectangular in plan and has an intersecting gable roof. The building is constructed of concrete blocks. The windows are fixed pane with four and six lights. There is a garage which has been closed up with boards. The building faces west on the alley between South Third Street and South Fourth Street and is in good condition.

112

ADDRESS: 32 S. 3rd Street

CLASSIFICATION: Secondary TAX LOT: 8200 OWNER: Jennie and William White LOT: 2

32. S. 3rd Street

Independence, OR. 97351

ASSESSOR MAP: 84 28BA BLOCK: 11

PLAT: Hill's Town Addition STYLE: Bungalow YEAR BUILT: Ca. 1918 USE: Residential ALTERATIONS: None GARAGE: Contributing

<u>DESCRIPTION</u>: This one and one half story residence is rectangular in plan and has a gable roof with wide eaves, exposed rafters and decorative brackets on the bargeboard. The roof material is composition shingle, and there is a shed roof dormer. Tongue and groove siding finished with cornerboards sheaths the exterior. A concrete block foundation

National Register of Historic Places Continuation Sheet

Castian	number	7	Page	69
SECUUII	MULLIDER		ı aye	

supports the building. The windows are one over one double hung wood sash with vertical mullions in the upper sash and leaded glass. There is a recessed porch with battered porch piers and a solid balustrade. The building faces east on South Third Street and is in excellent condition.

There is a contributing one car garage associated with the residence. The building is covered with a gable roof and clad with shiplap siding. The panelled garage doors swing outward.

The building was constructed by Charles Smiley for the Willard Craven family in 1918. Craven ran the Craven and Huff Hardware store on Main Street for many years. Willard Craven was the Mayor of Independence from 1908 to 1909.

113

ADDRESS:

24 S. 3rd Street

CLASSIFICATION:

Primary

TAX LOT: LOT:

8100

OWNER:

William Kazakoff

24 S. 3rd Street

Independence, OR.97351

ASSESSOR MAP:

84 28BA

BLOCK:

PLAT:

Hill's Town

STYLE: USE:

Vernacular Residential

YEAR BUILT:

Ca. 1880

ALTERATIONS: Moderate

DESCRIPTION: This one and one half story residence is L shaped in plan and has a gable roof with gabled dormers covered with wood shingles. Wide shiplap siding with cornerboards sheaths the exterior. The windows are one over one double hung sash with a projecting cornice, and have been altered. A porch, covered with a hip roof, extends across the front elevation. The gabled dormers were added c. 1920 and the porch enclosed. The building faces east on the corner of South Third Street and "A" Street and is in fair condition.

The building was occupied by William Kazakoff in the 1950s. Kazakoff was a floor refinisher in town. The building is currently occupied by William's son Pete.

114

ADDRESS:

16 S. 3rd Street

CLASSIFICATION:

Secondary

TAX LOT:

8000

OWNER:

Lela Newton,

LOT:

1/2 Lt. 1

Eloina and Alex Morales

National Register of Historic Places Continuation Sheet

Section number _____7 Page _____70

16 S. Third Street

Independence, OR 97351

ASSESSOR MAP: 84 28BA BLOCK: 11

PLAT: Hill's Town STYLE: Vernacular YEAR BUILT: Ca. 1938 USE: Residential

ALTERATIONS: Moderate

This one and one half story residence is rectangular in plan and has a gable roof with composition shingles. Weatherboard siding covers the exterior. The windows are one over one double hung wood sash with aluminum storm windows. A large fixed pane window has been added to the front elevation. A small porch projects from the front elevation and is embellished with turned porch post. A side entrance is located on north elevation. The building faces east on the corner of South Third and "A" Street and is in good condition.

The building was constructed by Buster Schofield around 1938. Later occupants in the 1940s were Roy and Eloise Morris. Morris was an insurance agent in Independence.

115

ADDRESS: 41 S. 3rd Street
CLASSIFICATION: Secondary TAX LOT:

CLASSIFICATION: Secondary TAX LOT: 7800 OWNER: Comelia Opplinger, LOT: 7, 8

Marilyn Cogswell, Agt.

41 S. 3rd Street Independence, OR, 97351

ASSESSOR MAP: 84 28BA BLOCK: 10

PLAT: Hill's Town STYLE: Vernacular YEAR BUILT: Ca. 1880 USE: Residential

ALTERATIONS: Moderate

<u>DESCRIPTION:</u> This one story residence is asymmetrical in plan and has an intersecting gable roof with composition shingles. Weatherboard siding with cornerboards sheaths the exterior. A concrete foundation supports the building. The windows are fixed sash, some are multi-light. There is a double gable pent roof over the front porch, supported with square posts, a solid balustrade, and scuppers. Finials decorate the gable peaks. The north and south wing and the porch are later additions. The building faces west on South Third Street and is in excellent condition.

The building was occupied by Elsie Bolt in the 1940s. Bolt was an elementary teacher in Independence. Later residents included Mary Donaldson, a teacher and Fred Calet, a lawyer.

National Register of Historic Places Continuation Sheet

Section number $\frac{7}{}$ Page $\frac{71}{}$

116

ADDRESS:

289 "A" Street

CLASSIFICATION:

Secondary Robert and Karin Schumann TAX LOT:

7900

OWNER:

2339-3 Patterson Dr.

LOT:

Eugene, OR 97405

ASSESSOR MAP:

84 28BA

BLOCK:

10

PLAT: YEAR BUILT: Hills Town Ca. 1938

STYLE: USE:

Minimal Tract Residential

ALTERATIONS:

None

DESCRIPTION: This one story residence is rectangular in plan and has an intersecting hip roof with composition shingles. Wide weatherboard siding sheaths the exterior. A concrete foundation supports the building. The windows are fixed pane divided horizontally into four panes. There is a round window on the west side of the main entrance. The building faces north on the corner of "A" Street and South Third Street and is in good condition.

The building was constructed by Marvin Pipers in 1938. Piper was a lumberman in the area and lived in the residence until the 1950s. The subsequent occupant was Joe Craehan, the owner of the Mt. Fir Lumber Yard.

117

ADDRESS:

15 Log Cabin Street

CLASSIFICATION:

Primary

TAX LOT:

3800

OWNER:

Jeanette Currier

LOT:

8

Jeffery Boyd

15 Log Cabin Street

Independence, OR 97351

ASSESSOR MAP:

84 21CD

BLOCK:

PLAT:

STYLE:

Vernacular

YEAR BUILT:

Thorp's Addition Ca. 1885

USE:

Residential

ALTERATIONS:

Moderate

DESCRIPTION: This one and one half story building is T shaped in plan. It has a gable roof with an intersecting front clipped gable and gable dormer. The gable end of the front elevation is brick and the north and east ell are clad with narrow shiplap siding. Windows are elongated two over two double hung wood sash. The windows in the gable end of the front elevation are capped with a brick label hood mold. The porch extends across the front

National Register of Historic Places Continuation Sheet

Section num	ber <u>7</u>	_ Page	_72
-------------	--------------	--------	-----

elevation and is covered by a hip roof, which is supported by tapered boxed posts. The building faces west at the corner of Log Cabin and "A" streets and is in fair condition.

The original owner of the building was a Mr. Ervine. Oscar Moore was the Chief of Police in the 1920's -1930's, was a former resident of the building.

118

ADDRESS:

16 Log Cabin Street

CLASSIFICATION: OWNER:

Secondary

TAX LOT: 5700

Wilber and Edna Youtzy

LOT:

1

P.O. Box 353

ASSESSOR MAP:

Independence, OR 97351

84 21CD Thorp's Addition BLOCK:

12

PLAT: YEAR BUILT:

Ca. 1912

STYLE: USE:

Bungalow Residential

ALTERATIONS:

None

DESCRIPTION: This one and one half story residence is T shaped in plan and has an intersecting gable roof with a gable dormer. The roof has exposed rafters, purlins and diagonal braces. The gable end is covered with fishscale shingles. Narrow weatherboard sheaths, finished with cornerboards, covers the exterior. Windows are one over one double hung wood sash and fixed pane with multi-paned diamond panes on the top portion. Aluminum storms have been added to the windows. The concrete foundation is capped by a watertable. Boxed porch posts support the front porch which is covered by a hip roof. The building faces east on the corner of "A" and Log Cabin Streets and is in good condition.

The building was constructed about 1912 by E. W. Sloper. Sloper's father, Henry, and grandfather, I. M., built the first saw and grist mill in Independence. E.W. Sloper grew hops on a large ranch south of Independence.

119

ADDRESS:

46 Log Cabin Street

CLASSIFICATION:

Primary

TAX LOT:

5800

OWNER:

Howard and Stills Altermalt

LOT:

2

215 E. Clay Street

Monmouth, OR 97361

ASSESSOR MAP:

84 21CD

BLOCK:

12

PLAT:

Thorp's Addition

STYLE:

Vernacular

National Register of Historic Places Continuation Sheet

Section number		Page	7.3
----------------	--	------	-----

YEAR BUILT:

Ca. 1890 Moderate USE:

Residential

ALTERATIONS:

DESCRIPTION: This one and one half story residence is T shaped in plan with an intersecting gable roof. The roof has a wide rakeboard, composition shingles, and jigsaw cut brackets. Narrow shiplap siding with corner pilasters sheaths the exterior. A concrete block foundation supports the building. The windows are paired one over one double hung wood sash with a projecting cornice. The front porch is supported by chamfered posts and covered with a hip roof. Alterations include some window modifications and a new chimney. The building faces North on Log Cabin Street and is in good condition.

This building was originally located on the corner of "A" and Walnut Streets. The building was moved to its present location by Mr. Gooch in 1910. Gooch was a hop farmer in the area.

120

ADDRESS:

70 Log Cabin Street

CLASSIFICATION:

Secondary

TAX LOT:

5900

OWNER:

Karen and Edward

LOT:

Waggoner

70 N. Log Cabin Steet

Independence, OR 97351

ASSESSOR MAP:

84 21CD

BLOCK:

12 Bungalow

PLAT:

Thorp's Addition

STYLE:

YEAR BUILT:

Ca. 1912

USE:

Residential

ALTERATIONS:

Moderate

DESCRIPTION: This one and one half story residence is rectangular in plan and has a gable roof with a gable dormer and composition shingles. Asphalt shingle over narrow shiplap siding sheaths the house. A concrete foundation supports the residence. The windows are one over one double hung wood sash and fixed sash with a polygonal bay window on the south elevation. Battered porch posts support a recessed front porch which extends the length of the front elevation. The residence has a symmetrical facade. The building faces east on Log Cabin Street and is in excellent condition.

The Werline family built and occupied the building from 1917 until the 1960's. George Werline was a hop grower.

National Register of Historic Places Continuation Sheet

Section number ___7_ Page __74__

121

ADDRESS:

92 Log Cabin Street

CLASSIFICATION:

Secondary

TAX LOT:

6000

OWNER:

Tyrus and Virginia Cronk

LOT:

4

92 Log Cabin Street Independence, OR 97351

ASSESSOR MAP:

84 21CD

BLOCK:

12

PLAT:

Thorp's Addition

STYLE:

Bungalow

YEAR BUILT: **ALTERATIONS:** Ca. 1906 Moderate

USE:

Residential

DESCRIPTION: This two and one half story residence is rectangular in plan and has a gable roof with composition shingles. The roof has bracketed eaves and exposed rafters. Fire retardant shingles sheath the exterior. A concrete foundation supports the building. The windows are one over one double hung wood sash. There is a panelled front door with beveled glass. The hip roof front porch has tapered boxed porch posts and a solid balustrade. There is a planter box incorporated into the front porch. The windows have been altered and the building resided. There are two gable roof storage sheds to the west. The building faces east on the corner of Log Cabin Street and Butler Street and is in good condition.

The building was occupied by Ward Butler in 1918. Butler was an insurance agent with the New York Life Insurance. The Harpole family bought the building from the Butler's and resided there until 1943 when Ray Haener bought the building. Millie and Lewis. Kelley moved into the residence in 1951.

122

ADDRESS:

85 Walnut Street

CLASSIFICATION:

Primary

TAX LOT:

LOT:

6100

OWNER:

Thomas J. Walrod

85 Walnut Street

Independence, OR.97351

ASSESSOR MAP:

84 21CD

BLOCK:

12

PLAT:

Thorp's Addition

STYLE:

Vernacular Residential

YEAR BUILT:

Ca. 1900

USE:

ALTERATIONS: Moderate

<u>DESCRIPTION</u>: This one story residence is square in plan and has a truncated hip roof with composition shingles. The residence has been resided with asphalt shingles. A concrete foundation supports the building. The windows are one over one double hung wood sash and have been altered on the south elevation. There is a hip roof porch with

National Register of Historic Places Continuation Sheet

Section number _	<u>7</u> F	² age	<u>75</u>
------------------	------------	------------------	-----------

exposed rafters, plain square posts and an open balustrade. The building faces west on the corner of North Walnut Street and North Butler Street and is in good condition.

The building has had many residents over the years including D. A. Hodge, O.A. Kreamer, B.L. Rockwell, and J.J. Williams. Kreamer owned a jewelry and men's clothing store on Main Street between "C" and Monmouth Streets.

123

ADDRESS: 71 Walnut Street

CLASSIFICATION: Historic Non- TAX LOT: 6200

Contributing

OWNER: Arthur and Ehrman Ward LOT: 6

71 Walnut Street

Independence, OR 97351

ASSESSOR MAP: 84 21CD BLOCK: 12

PLAT: Thorp's Addition STYLE: Vernacular YEAR BUILT: Ca. 1900 USE: Residential

ALTERATIONS: Major

<u>DESCRIPTION:</u> This two story residence is rectangular in plan and has a gable roof. Wide shiplap siding with cornerboards and shingles in the gable ends sheath the exterior. A pumice block foundation supports the building. The windows are one over one double hung wood sash. There is a panelled and glazed door with a double panel transom window on the front elevation. There is a shed roof porch with a projecting gabled entry. The porch on the north elevation has been removed, a foundation added and the chimney replaced. The building faces west on North Walnut Street and is in fair condition.

The original owner of the building was D.A. Hodge who bought it from J.S. Cooper. Letters addressed to Hodge found in the attic date from the the 1880's. J.G. and Lottie McIntosh owned and lived in the residence for a number of years shortly after the turn of the century. McIntosh was the principal of the grade school and his wife Lottie Hedge was a member of the pioneer Hedge family, prominent hop growers in Independence. Art and N.Ehrman Ward bought the building in the 1920's from Casmo Guylo. Art Ward was born in Independence at 210 Williams Street December 3, 1900. The Wards were dairy farmers who sold cream to the Independence Creamery. Art began working as a janitor at the Farmer's State Bank and later worked at the bank as a teller, bookkeeper, and Notary Public. During the depression he secured a job at a hardware store and later worked as a bookkeeper for the Horst Co. Hop Farms. Ward worked at Francis Holt Machine Shop until his retirement in 1974.

National Register of Historic Places Continuation Sheet

Section number ____7 **Page** 76

124

ADDRESS:

37 Walnut Street

CLASSIFICATION:

Secondary Patrick and Kathryn Stillson TAX LOT:

6300

OWNER:

LOT:

7

37 Walnut Street

Independence, OR. 97351

BLOCK:

12

ASSESSOR MAP: PLAT:

84 21CD

STYLE:

Vernacular

Thorp's Addition Ca. 1890

USE:

Residential

YEAR BUILT: **ALTERATIONS:**

Moderate

DESCRIPTION: This one and one half story residence is rectangular in plan with an intersecting gable roof covered with shingles. Narrow shiplap siding with cornerboards sheaths the exterior. A concrete foundation supports the building. The windows are leaded glass fixed pane with a projecting cornice which replaced the original windows. There is a projecting bungalow era front porch with square posts and a solid balustrade on the front elevation. The original posts supporting the building have been replaced with a concrete foundation. There is an addition on the north elevation, a new chimney and the second story and front porch were added sometime after 1913. There is an outbuilding associated with the property. The building faces west on Walnut Street and is in excellent condition.

The original owners of the building were the Hodge family, who bought the newly completed house from D. B. Taylor around 1890. Mr. Hodge moved to Independent from Canada in the 1880's and was manager of the Charles K. Spaulding Logging Co. for a number of years. He also was the city librarian in 1911-12.

125

ADDRESS:

350 "A" Street

CLASSIFICATION:

Primary

TAX LOT:

6400

John and Kim Caulfield

LOT:

8

350 "A" Street

Independence, OR. 97351

12

ASSESSOR MAP:

84 21CD

BLOCK: STYLE:

Gothic Revival

PLAT: YEAR BUILT: Thorp's Addition 1886

USE:

Residential

ALTERATIONS:

Moderate

DESCRIPTION: This one story church is rectangular in plan and has a front facing gable roof. A second gable roof projects from the front elevation which covers the entrance.

National Register of Historic Places Continuation Sheet

		7	D	77
Section	number	, , , , , , , , , , , , , , , , , , ,	Page	//
OCCHUII	HUHHOU		· ugu	

Wide shiplap siding, finished with cornerboards, sheaths the exterior. A wooden watertable caps the concrete block foundation. Four over four double hung wood sash Gothic arched windows are located on the west elevation and six over six double hung sash windows are on the east facade. There is a flat arched entry portico and paired panel entrance doors which are flanked by bulls eye windows on the front facade. Alterations to the building include a shed roof addition on the east elevation, concrete entrance stairs, a recent addition of a balustrade and the removal of the steeple. The building faces south on the corner of North Walnut and "A" streets and is in good condition.

The Christian Church was built in 1886 by members of the congregation for a cost of \$2,000 and was originally located on the corner of 3rd and "D" streets. It was later moved to it's present location and used by the Pythian Sisters. It was eventually converted into a private residence.

126

ADDRESS:

357 "A" Street

CLASSIFICATION:

Secondary

TAX LOT: 8900

OWNER:

Julio and Diana M. Leos

LOT:

Juanita Copeland

357 "A"Street

Independence, OR 97351

ASSESSOR MAP:

84 28BA

BLOCK:

PLAT:

Hill's Town

STYLE:

Bungalow

YEAR BUILT:

Ca. 1910

USE:

Residential

ALTERATIONS:

None

DESCRIPTION: This one and one half story residence is rectangular in plan with additions and has a gable roof with a projecting gable and gable dormer. The roof material is composition shingle. Shiplap siding sheaths the exterior. A concrete block foundation supports the building. The windows are paired one over one double hung wood sash with a projecting comice. There is a hip roof entry porch with exposed rafters and brackets. Aluminum windows have been added. The building faces north on "A" Street and is in poor condition.

This building was occupied by Homer Ruch in the 1920's and 1930's.

National Register of Historic Places Continuation Sheet

7 Page _ Section number ___

127

ADDRESS:

15 S. 4th Street

CLASSIFICATION:

Primary Geraldine Oltmanns and TAX LOT: 9000

OWNER:

Larry Oltmanns

LOT:

415 S. 4th Street

Independence, OR, 97351

ASSESSOR MAP:

84 28BA

BLOCK:

11

PLAT:

Hill's Town

STYLE: USE:

Vernacular Residential

YEAR BUILT:

Ca. 1900 Moderate

ALTERATIONS:

<u>DESCRIPTION</u>: This one and one half story residence is asymmetrical in plan and has an intersecting gable roof covered with composition shingles. The exterior is covered with narrow shiplap siding with corner pilasters. A brick pier foundation supports the building.

The windows are shortened one over one double hung wood sash, and four over four double hung wood sash on the east elevation. The hip roof porch has square posts with simple caps, and a solid rail. The porch has been partially enclosed. There is a shed roof addition. There is a shed with board and batten and narrow shiplap siding associated with the structure. The building faces west on the corner of South Fourth Street and "A" Street and is in fair condition.

128

ADDRESS:

NA

CLASSIFICATION:

Vacant

TAX LOT: 8800

OWNER:

Lloyd and Adelin Oltmanns

LOT:

41 S. Fourth Street Independence, OR 97351

ASSESSOR MAP:

84 28BA

BLOCK: 11

PLAT:

Hill's Town

STYLE:

NA

YEAR BUILT:

USE:

NA

NA

ALTERATIONS:

NA

129a.

ADDRESS:

41 S. 4th Street

CLASSIFICATION:

Historic Non-

TAX LOT:

8700

OWNER:

Contributing Lloyd and Adelin Oltmanns

LOT:

41 S. 4th Street

National Register of Historic Places Continuation Sheet

Section	number	7	Page	_79

Independence, OR 97351

ASSESSOR MAP: 84 28BA BLOCK: 11

PLAT: Hill's Town STYLE: Vernacular YEAR BUILT: Ca. 1910 USE: Residential

ALTERATIONS: Major

<u>DESCRIPTION</u>: This one and one half story residence is T shaped in plan and has an intersecting gable roof with a bellcast gable and exposed rafters. The roof is covered with composition shingles. Fire retardant shingles sheath the exterior. A wood skirt covers the foundation. Aluminum sliding windows have replaced the original windows. The front porch has a hip roof and is presently boarded over. The building is currently undergoing major remodelling. There is a carport to the east which is a later addition. The building faces west on South Fourth Street and is in poor condition.

The building was occupied by Maershall Pengra in 1920 until the early 1930's. Pengra was the manager of the Independence Sand and Gravel Company.

129b.

ADDRESS: 386 "B" Street

CLASSIFICATION: Historic Non- TAX LOT: 8700

Contributing

OWNER: Helen Walker LOT: 5

386 "B" Street

Independence, Or. 97351
ASSESSOR MAP: 84 28BA BLOCK: 11

PLAT: Hill's Town STYLE: Vernacular YEAR BUILT: 1910 USE: Residential

ALTERATIONS: Major

<u>DESCRIPTION</u>: This one story residence is rectangular in plan with additions and has a hip roof with composition shingles. Shiplap and vertical siding sheath the exterior. A concrete foundation supports the building. The windows are paired and tripled one over one double hung wood sash and fixed pane. The building has undergone major alterations to the front elevation including the addition of brickwork and stairs, ca. 1950. There is an attached carport and garage to the north of the residence.

130

ADDRESS: 358 "B" Street

CLASSIFICATION: Secondary TAX LOT: 8600

National Register of Historic Places Continuation Sheet

Section number ____7___ Page _80

OWNER:

George V. and Alice Reddell

LOT:

5, 6

688 S. Main Street

Independence OR 97351

ASSESSOR MAP:

84 28BA

BLOCK:

12

PLAT:

Hill's Town Ca. 1925

STYLE: USE:

Bungalow Residential

YEAR BUILT: **ALTERATIONS:**

Moderate

DESCRIPTION: This one story residence is rectangular in plan with additions and has a gable roof covered with composition shingles. Shiplap siding and shingles on the gable ends sheath the exterior. Wood skirting covers the foundation. The windows are new fixed pane with a projecting cornice. The porch has a projecting gable roof and battered porch posts with recessed panels. There is jigsaw woodwork on the barge boards and brackets at the eaves. The building faces south on "B" Street and is in good condition. There is an alley to the east of the residence.

The building was occupied by the Godfrey family in the 1920s. Godfrey was the postmaster of Independence at the time. Later occupants include Frank Bush, a farmer, and the Carbaray family.

131

ADDRESS:

357 "B" Street

CLASSIFICATION:

Secondary

TAX LOT:

9800

OWNER:

Ben Franklin Savings/Loan

LOT:

Vickie Klein, Agt.

357 "B" Street

Independence, OR 97351

ASSESSOR MAP:

84 28BA

BLOCK:

12

PLAT:

Hill's Town

STYLE: USE:

Craftsman Residential

YEAR BUILT: **ALTERATIONS:** Ca. 1910 None

GARAGE:

Contributing

DESCRIPTION: This one and one half story residence is rectangular in plan. It has a jerkinhead roof with a front gable, exposed rafters and is covered with composition shingles. Narrow weatherboard siding with cornerboards and shingles in the upper story, cover the exterior. A concrete foundation supports the building. The windows are twentyfour over one double hung wood sash with projecting cornices. The front entrance has a panelled door. The gable porch has squat boxed porch columns with capitals and decorative brackets. The building faces north on "B" Street and is in good condition.

There is a contributing two car garage with a gable roof and narrow weatherboard siding

National Register of Historic Places Continuation Sheet

Section number ____7___ Page __81

associated with the residence. The structure has a multi-paned panel garage doors.

The building was occupied by D.P. McCarthy from the 1920's until the 1930's. McCarthy owned a hop yard on the east side of the Willamette River. Jim Hart resided in the building in the 1950s. Hart owned the Ford dealership which was located at 386 S. Main Street.

132

ADDRESS:

385 "B" Street

CLASSIFICATION:

Compatible Non-

TAX LOT: 9700

Contributing

OWNER:

State of Oregon

LOT:

8

Edward and Patricia Stineff

833 N.High St.,

Monmouth, OR 97361

ASSESSOR MAP:

84 28BA

BLOCK:

12

PLAT:

Hill's Town

STYLE:

Ranch

YEAR BUILT:

1971

USE:

Residential

ALTERATIONS:

None

DESCRIPTION: This one story residence is L shaped in plan and has an intersecting gable roof covered with asphalt shingles. Vertical channel siding sheaths the exterior. A concrete foundation supports the building. The windows have aluminum surrounds. The building faces north on the corner of "B" Street and South Fourth Street and is in good condition.

133

ADDRESS:

388 "C" Street

CLASSIFICATION:

Non- Compatible Non-Contributing TAX LOT:

9600

12

OWNER:

John and Laura Moothart

LOT:

1/2 Lts.5 and 6

388 "C" Street

ASSESSOR MAP:

Independence, OR 97351 84 28BA

BLOCK:

Vernacular

PLAT:

Hill's Town

STYLE:

YEAR BUILT:

Ca. 1948

USE:

Residential

ALTERATIONS:

None

DESCRIPTION: This one story residence is L shaped in plan and has a flat roof. Asbestos shingles cover the exterior. A concrete foundation supports the building. The

National Register of Historic Places Continuation Sheet

Section	number	7	Page	82
Section	number		raye	

windows are fixed pane. The front entrance is flanked by sidelights. There is an attached garage on the east elevation. The building faces south on the corner of "C" Street and South Fourth Street. The building is in good condition.

134

ADDRESS: 360 "C" Street

CLASSIFICATION: Compatible Non- TAX LOT: 9500

Contributing

OWNER: Robert and Geraldine Brownell LOT 5

360 "C" Street

Independence, OR 97351

ASSESSOR MAP: 84 28BA BLOCK: 12

PLAT: Hill's Town STYLE: Minimal Tract YEAR BUILT: Ca.1942 USE: Residential

ALTERATIONS: None

<u>DESCRIPTION</u>: This one story residence is square in plan with additions. It is covered with a hip roof of composition shingles and a projecting hip roof entrance. Weatherboard siding sheaths the exterior. A concrete foundation supports the building. The windows are fixed pane, six over six double hung sash, and a porthole window. There is an attached garage to the east. The building faces south on "C" Street and is in good condition. There is an alley to the east.

135

ADDRESS: 363 "C" Street
CLASSIFICATION: Historic Non- TAX LOT: 10500

CLASSIFICATION: Historic Non- TAX LOT: 10500
Contributing

OWNER: Morris and Mona Barker LOT: 7,8

WNER: Morris and Mona Barker LOI: /,8
363 "C" Street

Independence, OR. 97351
ASSESSOR MAP: 84 28BA BLOCK: 13

PLAT: Hill's Addition STYLE: Vernacular YEAR: Ca. 1892 USE: Residential

ALTERATIONS: Major

<u>DESCRIPTION</u>: This one story residence is L shaped in plan. It has a hip roof covered with composition shingles. Shiplap siding covers the exterior. A concrete block foundation supports the building. The windows are one over one double hung sash in pairs and triplets. The chimney has been encased with wood siding and a brick patio

National Register of Historic Places Continuation Sheet

Section	number	7	Page	_83
Section	number		raye	-83-

added. The building faces north on "C" Street and is in excellent condition.

The building was originally occupied by E.F. and Addie Whitaker, the owner of a furniture store in downtown. The Walkers, Guy and Kate, resided in the building from 1924-25 until 1940. Walker was a hop worker. Carrie Quarsdors was an occupant in the 1940's.

136

ADDRESS:

389 "C" Street

CLASSIFICATION:

Historic Non-TAX LOT: 10400

Contributing

OWNER:

Barbara Martin

LOT:

389 S. "C" Street

Independence, OR 97351

ASSESSOR MAP:

84 28BA

BLOCK:

13 Vernacular

PLAT: YEAR BUILT: Hill's Town

STYLE:

Ca. 1890

USE:

Residential

ALTERATIONS:

Major

DESCRIPTION: This one and one half story residence is rectangular in plan and has a steep gable roof with boxed eaves covered with composition shingles. Shiplap siding with cornerboards sheaths the exterior. A wooden watertable caps the concrete block foundation. The windows are one over one double hung wood sash with projecting cornice and fixed pane. There is a projecting gable entry porch with partial return. There is a shed roof addition to the rear. The residence has been altered several times. Aluminum storm windows have been added. There is an attached garage with panelled doors, and a carport on the west elevation. The building faces north on the corner of "C" Street and South Fourth Street and is in excellent condition.

Early occupants of the building were the Whiteaker family. The house has had several occupants including Charles and Lennie Irvine in the 1930's, John Black in the 1940's, Walt and Alta Smith in the 1960's, and the current owner is Barbara Martin, who bought the building in 1970. During John Black's occupancy the building was extensively remodeled.

137

ADDRESS:

386 Monmouth Street

CLASSIFICATION:

Primary

TAX LOT:

10300

OWNER:

Morris and Mona Barker

LOT:

5,6

386 Monmouth Street

National Register of Historic Places Continuation Sheet

Section number ____7 Page ___84___

Independence, OR 97351

ASSESSOR MAP: 84 28BA BLOCK: 13

PLAT: Hill's Town STYLE: Queen Anne YEAR BUILT: Ca. 1880 USE: Residence ALTERATIONS: Moderate GARAGE: Contributing

<u>DESCRIPTION</u>: This one and one half story residence is asymmetrical in plan and has an intersecting gable roof covered with composition shingle. Weatherboard siding with cornerboards and caps sheaths the exterior. A brick foundation supports the building. The windows are two over two double hung wood sash with a projecting cornice. There is a full height polygonal bay window with turned pilasters on the south elevation. Above this is a gable ornament. The entrance to the house is through a panelled door with a transom light and projecting comice. The entry porch has wrought iron cresting and a lightning rod. A tower on the southwest corner of the house blew down in 1962 and board and batten siding was added to the rear extension. Two tall brick chimneys with corbelled caps were removed. The residence faces south on the corner of Monmouth Street and South Fourth Street and is in excellent condition.

A contributing two car garage is located north of the residence and is covered with a gable roof. A gable ornament decorates the gable end. The building is clad with shiplap siding.

The residence was built by J. A. Wheeler around 1880. Lucy Ann and John Wheeler were both from New York and first appear in Oregon in the 1880 census. Wheeler was the general manager of the Prescott and Vaness Sawmill in Independence and operated a blacksmith shop on Main Street for many years. Wheeler was very active politically and served on the City Council. The residence remained in the Wheeler family until 1902. Later occupants include Glen and Carolyn Smith. Smith was an employee of the Farmer State Bank on Main Street and was Postmaster of Independence from 1933 to 1957. The building was entered on the National Register of Historic Places in 1986.

138

ADDRESS: NA CLASSIFICATION: Vacant

CLASSIFICATION: Vacant TAX LOT: 10200
OWNER: Morris and Mona Barber, LOT: 1/2 Lts. 5 and 6

Dean and Linda O'Donnell

386 Monmouth Street Independence, OR 97351

ASSESSOR MAP: 84 28BA BLOCK: 13
PLAT: Hill's Town STYLE: NA
YEAR BUILT: NA USE: NA

ALTERATIONS: NA

National Register of Historic Places Continuation Sheet

Section number 7 Page 85

139

ADDRESS:

363 Monmouth Street

CLASSIFICATION:

Secondary Robert and Bonnie Brainard TAX LOT: LOT: 7.8

11200

OWNER:

363 Monmouth Street

ASSESSOR MAP:

Independence, OR 97351 84 28BA

BLOCK:

14

PLAT: YEAR BUILT: Hill's Town Ca. 1905

STYLE: USE:

Bungalow Residential

ALTERATIONS:

None

DESCRIPTION: This one and one half story residence is rectangular in plan. It is covered with a low pitched intersecting gable roof supported by purlins and diagonal brace. The roof is covered with composition shingles. Narrow weatherboard siding sheaths the exterior except for the second story gable which is clad with fishscale shingles. A concrete foundation supports the building. The windows are one over one double hung wood sash with a projecting cornice. There are bay windows on the east and west elevations. There is a sleeping porch on the second story of the north elevation. It is defined on the exterior by a flat arch with projecting comice and square posts. There is a recessed wraparound porch with square posts on the first story. The gable peak has a decorative bargeboard and purlins. The building faces north on Monmouth Street and is in fair condition.

There is a outbuilding with wide shiplap siding associated with the residence. It is covered by a gable roof. Directly south of the outbuilding is a small one car garage which is covered by a gable roof and clad with shiplap siding. The two buildings are attached.

The building was occupied by William Craven, a prominent businessperson in Independence. Craven was mayor of the town from 1908 to 1909 and owned the Craven Building on Main Street. Craven operated a confectionary store in his building. A later resident of the building was Elmer Barnhart who served as mayor of Independence from 1946 to 1949.

140

ADDRESS:

389 Monmouth Street

CLASSIFICATION:

Historic Non-Contributing

TAX LOT:

11300

OWNER:

Landen Daniels James Helton

LOT:

7,8

National Register of Historic Places Continuation Sheet

Section number _____7 Page _

3590 Eola Dr.

Salem OR 97304

ASSESSOR MAP:

84 28BA

PLAT:

Hill's Addition

Vernacular

YEAR BUILT:

Ca. 1900

STYLE: USE:

BLOCK:

Residential

ALTERATIONS:

Major

DESCRIPTION: This one and one half story residence is asymmetrical in plan. It has an intersecting gable roof with composition shingles and a gable dormer on the north elevation. Narrow shiplap siding with cornerboards sheaths the exterior. A concrete foundation supports the building. The windows are one over one double hung sash with a projecting cornice. There is a slightly projecting entrance with a round headed door opening on the main elevation. The entrance has been altered, a picture window added to the north elevation, and the porch enclosed on the west elevation. The building faces north on the corner of Monmouth and South Fourth Street and is in excellent condition.

The building was constructed in 1900 by Dr. Otis Butler, a well known doctor in Independence, for his son and daughter-in-law, Maurice and Laura Otis. Dr. Otis lived across the street at 411 Monmouth. Maurice was a dentist and had his office on South Main Street in Independence.

141

ADDRESS:

365 S. 4th Street

CLASSIFICATION:

Primary

TAX LOT:

11100

OWNER:

Lydia Kosel

LOT:

6

P.O.Box 425

Independence, OR. 97351

Hill's Town Addition

ASSESSOR MAP:

84 28BA

BLOCK: STYLE:

Vernacular

PLAT: YEAR BUILT:

Ca. 1900

USE:

Residential

ALTERATIONS:

Moderate

DESCRIPTION: This one story residence is asymmetrical in plan and has a truncated hip roof with a frontal gable covered with wood shingles. Narrow shiplap siding with cornerboards sheaths the exterior. Vertical paving stones support the building. The windows are multi-light casement. There is a sunburst ornament in the gable end and a wide barge board with paired brackets at the eaves. The windows have been replaced ca. 1930, and the porch enclosed. The building faces west on South Fourth Street and is in good condition.

National Register of Historic Places Continuation Sheet

Section number	7	Page	87
----------------	---	------	----

There is a one car garage associated with the structure. The garage has a gable roof and is covered with shiplap siding. Alterations to the structure include plywood garage doors. The building was occupied by Bill Ramey in the 1940's.

142			
ADDRESS:	NA		
CLASSIFICATION:	Vacant	TAX LOT:	11000
OWNER:	Mary May and Gordon Gordon	LOT:	5
	21510 Bear Creek Rd.		
	Bend, OR 97701		
ASSESSOR MAP:	84 28BA	BLOCK:	14
PLAT:	Hill's Town	STYLE:	NA
YEAR BUILT:	NA	USE:	NA
ALTERATIONS:	NA		

143	
ADDRESS:	363 "D" Stree
OT LOCKTICAL STOLE	

CLASSIFICATION: Historic Non- TAX LOT: 2300

Contributing

OWNER: Doris and Richard Case LOT: 1/2 Lts.7 and 8 P.O. Box 404

Aguora, CA 91301

ASSESSOR MAP: 84 28BD BLOCK: 15
PLAT: Hill's Town STYLE: Altered
YEAR BUILT: Ca. 1910 USE: Residential

ALTERATIONS: Major

DESCRIPTION: This residence is rectangular in plan and has a gable roof with overhanging eaves. Shiplap siding sheaths the exterior. A concrete block foundation supports the building. The windows are aluminum sliders. There is a recessed porch with square posts on the front elevation. The roof has been altered.

There is a two car garage with a bracketed gable roof, shiplap siding and a folding door.

ADDRESS: 389 "D" Street

CLASSIFICATION: Secondary TAX LOT: 2400

OWNER: Betty and Bernard Lewis LOT: 7,8

National Register of Historic Places Continuation Sheet

	Section	number	7	Page	88
--	---------	--------	---	------	----

389 "D" Street

Independence, OR 97351

ASSESSOR MAP:

84 28BD

BLOCK:

15

PLAT:

Hill's Town Ca. 1900

STYLE:

Vernacular

YEAR BUILT: ALTERATIONS:

Moderate

USF: Residential

DESCRIPTION: This one story building is rectangular in plan and has a truncated hip roof with a small intersecting front gable. A wide frieze board, with decorative brackets, extends around the perimeter. There are paired one over one double hung wood sash windows on the east and west elevations. The exterior is sheathed with variegated shingle siding. A concrete block foundation supports the building. The front porch projects from the main volume of the house and is covered by a gable roof. Exposed rafter ends and purlins embellish the porch roof, which is supported with boxed posts. Alterations include residing (ca. 1920), the replacement of the front bay window, and a new foundation (1983). The building is located on the corner of "D" Street and South Fourth Street and is in good condition.

The building was occupied by A. G. Foster in the 1930s. Foster was the Mayor of Independence from 1940 to 1941 and a depot agent at the Southern Pacific Railroad depot in Independence.

145

ADDRESS:

461 S. 4th Street

CLASSIFICATION:

Historic Non-

TAX LOT:

2200

Contributing

OWNER:

Indep-Mon CH Nazarene

LOT:

1

Independence, OR 97351

84 28BD

BLOCK:

16 Vernacular

ASSESSOR MAP: PLAT:

Hill's Town

PO Box 95

STYLE:

YEAR BUILT:

Ca. 1925

USE:

Residential

ALTERATIONS:

Major

DESCRIPTION: This one and one half story residence is rectangular in plan and has a jerkinhead roof with an intersecting front and side gable. Undulating asbestos shingles

sheath the exterior. The windows are fixed pane. There is a bay window and an arched recessed entry way. There are miniature brackets above the belt course and a corbelled end wall chimney on the north elevation. The building has been resided and the windows altered. There is a one story gable roof storage shed associated with the residence. The

building faces west on South Fourth Street and is in good condition.

National Register of Historic Places Continuation Sheet

Section	number	7	Page	89
COCHOIL			5-	

The building was occupied by Cecil Messenger in the 1930's. Cecil was the Station Master at the Independence Depot and Mrs. Messenger worked in the First National Bank in downtown Independence.

146

ADDRESS:

485 S. 4th Street

CLASSIFICATION:

Primary

TAX LOT: 2100

OWNER:

Manuela and Leoncio Reyna 485 S. Fourth Street

LOT:

1/2 Lt. 5

Independence, OR 97351

84 28BD

BLOCK:

15

ASSESSOR MAP: PLAT:

Hill's Town

STYLE: USE:

Oueen Anne Residential

YEAR BUILT: **ALTERATIONS:** Ca. 1900

Moderate

This one story residence is rectangular in plan and has a hip roof with a front intersecting gable roof covered with composition shingles. The gable ends are covered with fishscale shingles and brackets embellish the eaves. Shiplap siding, finished with corner boards, sheath the exterior. Windows are one over one double hung wood sash and are covered with aluminum storms. The windows are capped with cornices. A watertable caps the concrete foundation. The recessed porch is supported by turned porch post. The building faces west on the corner of South Fourth and "E" Streets and is in good condition.

147

ADDRESS:

368 "E" Street

CLASSIFICATION:

Primary

TAX LOT:

2000

OWNER:

Victor Moore

LOT:

5

P.O.Box 76545

Los Angelos, CA.

ASSESSOR MAP:

84 28BD

BLOCK:

PLAT:

Hill's Town

STYLE:

Vernacular

YEAR BUILT:

Ca. 1875

USE:

Residential

ALTERATIONS:

Minor

DESCRIPTION: This one and one half story residence is rectangular in plan and has an intersecting gable roof covered with composition shingles. The rear extension has a gable roof. Weatherboard siding and cornerboards with caps sheath the exterior. A post and beam foundation supports the building. The windows are narrow one over one double

National Register of Historic Places Continuation Sheet

Osation sumbar	- 7	Dogo	90
Section number $_{-}$		Page	

hung wood sash with a projecting cornice. The doors are panelled and glazed. The porch posts have been temporarily removed on the front porch. The building faces south on "E" Street and is in fair condition.

148

ADDRESS:

482 S. 4th Street

CLASSIFICATION:

Primary

2800

OWNER:

State of Oregon Public Warefare Division LOT:

TAX LOT:

4

482 S. 4th Street

Independence, OR. 97351

ASSESSOR MAP:

84 28BD

BLOCK:

16 Vernacular

PLAT: YEAR BUILT: Hill's Town Ca. 1890

STYLE: USE:

Residential

ALTERATIONS:

Minor

DESCRIPTION: This one story residence is asymmetrical in plan and has a truncated hip roof with flared eaves and brackets. Shiplap siding sheaths the exterior. The windows are elongated one over one double hung wood sash with decorative cornices. There is a polygonal bay window with a hip roof and corner pilasters on the east elevation. The front door has a blind transom light. There is a hip roof porch with plain posts on the front elevation. The corbelled chimney pot has been removed. The building faces east on the corner of South Fourth Street and "E" Street and is in fair condition.

The building was originally owned by a Mr. Weber. A later occupant was Ollie Beck, a relative of Sidney Newton, a local Independence historian.

149

ADDRESS:

440 "E" Street

CLASSIFICATION:

Non-Compatible Non-Contributing TAX LOT:

2900

William Hirschy

LOT:

1/2 Lt. 4

OWNER:

9735 SW Hall Blvd. #36

Tigard, OR 97223

BLOCK:

16

ASSESSOR MAP: PLAT:

84 28BD

STYLE:

Vernacular

YEAR BUILT:

Hill's Town Ca. 1965

USE:

Residential

ALTERATIONS:

None

National Register of Historic Places Continuation Sheet

Section numbe	r.	7	Page	91
---------------	----	---	------	----

This one story building is rectangular in plan and has a side facing gable roof covered with composition shingles. Vinyl weatherboard siding sheathes the exterior. The windows are hoppers. A recessed carport is located on the west side in the building. The building faces south on "E" Street and is in fair-good condition.

150

ADDRESS:

458 S. 4th Street

CLASSIFICATION:

Historic Non-TAX LOT: 2700

Contributing

OWNER:

Clinton and Sandy Boylan

LOT:

3

458 S. 4th Street

ASSESSOR MAP:

Independence, OR. 97351 84 28BD

BLOCK:

16

PLAT:

Hill's Town Addition

STYLE:

Vernacular

YEAR BUILT:

Ca. 1895

USE:

Residential

ALTERATIONS: Major

DESCRIPTION: This one and one half story residence is asymmetrical in plan and has a multi-gable roof with composition shingles. Wide shiplap siding with cornerboards sheaths the exterior. A concrete block foundation supports the building. The windows are single and paired one over one double hung wood sash with decorative muntins. The front elevation has a fixed pane window. There are french doors on the north elevation. There is a sunroom on the southwest corner of the house. The double arched entry was added in 1985 and the fenestration altered. The building faces east on South Fourth Street and is in excellent condition.

The original owner of the building was Eley Fluke. The 1913 Business Directory indicates that Fluke operated a grocery store from 1913 to 1920 with his partner Mr. Johnson.

151

ADDRESS:

436 S. 4th Street

CLASSIFICATION:

Secondary

TAX LOT: 2600

OWNER:

William and Elaine Brever

LOT: 2

104 Windsor Dr.

San Carlos, CA 94070

ASSESSOR MAP:

84 28BD

Ca. 1908

BLOCK:

16

PLAT: YEAR BUILT: Hill's Town Addition

STYLE: USE:

Vernacular Residential

ALTERATIONS:

None

National Register of Historic Places Continuation Sheet

		7	D	92
Section	number		Page	

DESCRIPTION: This two story residence is a modified L shaped plan and is covered with an intersecting gable roof with composition shingles. Narrow shiplap siding with cornerboards sheaths the exterior. A wooden watertable caps the concrete foundation. The windows are one over one double hung wood sash with a projecting cornice. There is a diamond paned window on the north elevation. The wraparound porch has turned posts. The building faces east on South Fourth Street and is in fair condition.

The building was originally owned by W. L. Bice. Bice operated Calbreath and Bice furniture store on Main Street in Independence from approximately 1903 to 1910.

152

ADDRESS:

413 "D" Street

CLASSIFICATION:

Secondary

TAX LOT:

2500

OWNER:

Jav Hollowell

LOT: 1

P.O. Box 403

Independence, OR. 97351

ASSESSOR MAP:

84 28BD

BLOCK:

PLAT:

Hill's Town

STYLE:

Spanish Colonial Religion

YEAR BUILT:

1928

USE:

ALTERATIONS:

Moderate, addition 1960

<u>DESCRIPTION</u>: This two story building is rectangular in plan and has a pedimented gable roof. Stucco sheaths the exterior and composition shingles cover the roof. The building is supported by a concrete foundation. Windows are composed of glass overlaid with paired round-headed window openings and stained glass windows on the side elevations. There is a round blind arch above the vertical plank door. Dentils, belt courses and miniature blind arcades decorate the front elevation. Decorative arches, Ionic columns and a circular stained glass window embellish the entry way. Buttresses support the side elevations. The rear wing is an addition c. 1965. The building faces east on the corner of "D" Street and South Fourth Street and is in excellent condition.

The Calvary Presbyterian Church was founded in 1881 and one year later the first church building was completed in July at the corner of 4th and "D" Street in Independence. In 1925 plans for a new church were under way due to an increase in the congregation. Funds for the new church were left by C.A. McLaughlin in his will in memory of his wife, Lola. McLaughlin was the president of the First National Bank and owned a farm north of Independence. In 1927 the church's building committee authorized the new building. The original church building was offered to the Women's Club for their meeting hall for \$1.00 if they moved it off the site. The building was moved to Third Street directly south of the City Library where it is still in use by the Women's Club. The new church building was

National Register of Historic Places Continuation Sheet

Section	number	7	Page	93
JECHUNI	HUHIDOL		. ~	

dedicated to Lola and C.A. McLaughlin in 1928 and cost approximately \$21,600 to build. The Christian Education Unit was added to the original structure in 1956 at the 75th anniversary celebration. In 1978 the church joined the Wesley Methodist Church to form the Christ's Church Methodist-Presbyterian United.

153

ADDRESS:

446 "D" Street

CLASSIFICATION:

Secondary Julis Tallent

TAX LOT: 11700

4

OWNER:

446 "D" Street

LOT:

ASSESSOR MAP:

Independence, OR. 97351 84 28 BA

BLOCK:

17

PLAT:

Hill's Town

STYLE:

Bungalow

YEAR BUILT: ALTERATIONS:

Ca. 1910 Moderate

USE:

Residential

This one story building is rectangular in plan and has a jerkinshead roof. The exterior is clad with shiplap siding. The foundation is concrete and capped by a watertable. The windows are one over one double hung sash windows. A small hood covers the porch stairs. The building faces south on "D" Street. An alley is to to west. The building is in good condition.

A small one car garage covered with a gable roof is located to the north in the alley.

154

ADDRESS:

386 S. 4th Street

Historic Non-Contributing

TAX LOT:

11600

OWNER:

Lvdia Kosel

LOT:

4

PO Box 425

ASSESSOR MAP:

CLASSIFICATION:

Independence, OR 97351

84 28BA

BLOCK:

17 Craftsman

PLAT:

Hill's Town Ca. 1905

STYLE: USE:

Residential

YEAR BUILT: ALTERATIONS:

Maior

<u>DESCRIPTION</u>: This two story residence is T shaped in plan and has a hip roof. Asbestos shingles and shiplap siding on the rear ell, sheath the exterior. The windows are one over one double hung wood sash and fixed pane. There is a decorative frieze board

National Register of Historic Places Continuation Sheet

			_	
Section	number	7	Page	94

with vertical boards on the rear ell. Alterations to the building include: the addition of aluminum storm doors and windows, the replacement of the front window and new siding. There is a house attached to the building on the west side. The building faces east on South Fourth Street and is in fair condition.

The building was occupied by Bill Byers in the 1920's. The Kosel's moved into the building in 1959. The Kosels owned a used furniture store and shoe repair in downtown Independence.

155

ADDRESS: 364 S. 4th Street CLASSIFICATION: Historic Non-

Historic Non- TAX LOT: 11500

OWNER: Contributing
M. Kay Langes

: M. Kay Langesen LOT: 3

364 S. 4th Street

Independence, OR. 97531 BLOCK: 17

ASSESSOR MAP: 84 28BA

PLAT: Hill's Town STYLE: Bungalow YEAR BUILT: Ca. 1920 USE: Residential

ALTERATIONS: Major

<u>DESCRIPTION</u>: This one story residence is rectangular in plan and has a hip roof with composition shingles. Asbestos siding sheaths the exterior. The windows are casement, and five over one double hung wood sash. There is an enclosed porch with casement windows. An attached garage is to the north. The building has undergone major alterations; the front porch was closed in c. 1940. The building faces east on South Fourth Street and is in fair condition.

The building was occupied by Nick and Velma Veerstag at one time. Velma's family owned a farm one half miles south of Independence on Bush Road.

156

ADDRESS: 411 Monmouth Street

CLASSIFICATION: Primary TAX LOT: 11400 OWNER: Constance Hewitt LOT: 1,2

Elizabeth and Merritt Hewitt

411 Monmouth Street Independence, OR 97351

ASSESSOR MAP: 84 28BA BLOCK: 17

National Register of Historic Places Continuation Sheet

Section	number	7	Page	95
---------	--------	---	------	----

PLAT: YEAR BUILT: ALTERATIONS: Hill's Town 1890-91 Minor STYLE: USE:

East Lake Residential

<u>DESCRIPTION</u>: This one and one half story residence is asymmetrical in plan and has a multi-gable roof with shingles. Shiplap siding with cornerboards and a wide bargeboard sheath the exterior. A brick foundation supports the building. The windows are one over one double hung wood sash with a projecting cornice and with a decorative motif. There are segmental arch windows on the north and east elevations. The front door has decorative panels and one light. A screen door with spindlework is still intact. The wrap around porch has turned posts, spindlework and brackets, and is set diagonally at the corner. There is an attached carriage house. The building faces north on the corner of Monmouth Street and South Fourth Street and is in excellent condition.

The building was constructed by Ardella and Otis D. Butler in 1890-91. Otis Butler was a prominent physician and civic leader and served as mayor from 1902-1903. Dr. Butler was born in Monmouth, Oregon in 1862, the son of Nancy Murphy and Orville Butler. Otis's grandfather came to Oregon in 1849 and was the first postmaster in Portland. Dr. Butler graduated from Willamette Medical College in Portland and started his practice with Dr. T. J. Lee in Independence in 1887. In 1890 Butler studied surgery in London, New York and Paris. His first private practice was located in the First National Bank building on the second floor in downtown Independence. The Butler's residence also served as an office in addition to the downtown office. The first telegraph and car in Independence were said to be owned by the Butlers. The Bulter residence was on a large lot surrounded by fruit trees which were a product of Otis's love of grafting. Bulter was also an avid hunter and fisherman. Ardella Butler out-lived her by husband twenty-eight years. The residence remained in the Butler family until 1954 when it was sold and turned into the Elliot Apartments. It is currently a private residence.

157

ADDRESS:

410 Monmouth Street

CLASSIFICATION:

Non-Compatible
Non-Contributing

TAX LOT:

12500

OWNER:

Carmen and Don Parmenter

LOT:

3, 4

OWNER.

Farnstrom Mortuary, Inc.

LUI.

3, 4

410 Monmouth Street Independence, OR 97351

ASSESSOR MAP:

84 28BA

BLOCK:

18

PLAT:

Hill's Town

STYLE:

Northwest Regional

YEAR BUILT:

1965

USE:

Funerary

ALTERATIONS:

None

National Register of Historic Places Continuation Sheet

Section	number	7	Page	96
Section	number		raye	90

DESCRIPTION: This one story mortuary is L shaped in plan and has a bellcast gable roof covered with composition shingles. Vertical board siding sheaths the exterior. The windows are fixed pane. There is an attached garage on the west end of the building which faces south on the corner of Monmouth Street and South Fourth. It is in good condition.

The first mortuary located on the site was operated by the Keeney Brothers until 1929 when it was sold to the Smiths and Bauns. The present building was built by by the Parmenters in 1965. The business was sold to the Farmstroms in 1978.

158

ADDRESS:

230 S. 4th Street

CLASSIFICATION:

Secondary Maurice and Starla TAX LOT: 12300

OWNER:

LOT:

Farnstrom

460 Monmouth

Independence, OR 97351

ASSESSOR MAP:

84 28BA BLOCK:

PLAT:

Hill's Town

STYLE:

18 Vernacular

YEAR BUILT:

Ca 1930

USE:

Residential

ALTERATIONS: Minor

DESCRIPTION: This one story residence is L shaped in plan and has a gable roof with an intersecting front gable and composition shingles. Shiplap siding sheaths the exterior. The windows are six over six double hung wood sash. The metal front door is a later addition. The building faces east on South Fourth Street and is in good condition.

Bill Raimey occupied the building at one time. Raimey delivered groceries for Calbreath's Grocery Store on S. Main Street.

159

ADDRESS:

413 "C" Street

CLASSIFICATION:

Primary

TAX LOT: 12200

OWNER:

Jay Hollowell

1,2

P.O. Box 403

Independence, OR. 97351

ASSESSOR MAP:

84 28BA

BLOCK: STYLE:

18

PLAT: YEAR BUILT: Hill's Town Ca. 1895

USE:

LOT:

Vernacular Residential

ALTERATIONS:

Moderate

National Register of Historic Places Continuation Sheet

Section	number	7	Page	97
---------	--------	---	------	----

DESCRIPTION: This one and one half story residence has a modified T shaped plan and an intersecting gable roof with composition shingles. Narrow weatherboard siding finished with capped cornerboards sheaths the exterior. Imbricated shingles decorate the gable ends. A concrete block foundation supports the building. The windows are one over one double hung wood sash in pairs capped with a projecting cornice. There are two entryways with panelled doors and projecting hip roof porticos. One entry has a panelled friezeboard and stained glass transom light. There is a decorative corbelled chimney pot. A rectangular bay has been removed from the front elevation and a second floor added to the west wing, c. 1920. The building faces north on the corner of "C" Street and South Fourth Street.

The building was occupied from 1895 to 1910 by Ed Owen and his family. The Owens moved to Independence in 1890 and married Anna Mackey in Toledo, Oregon. Owens was a prominent business person in Independence and had a Card and Billiards Hall on "C" Street. Mary Chappell owned the building after Owen's until 1927 when it was sold to Marie Ruef who occupied the building until the late 1950's.

160

ADDRESS:

NA

CLASSIFICATION:

Vacant

TAX LOT:

12400

OWNER:

Polk County

LOT:

1/2 Lt.1 and 2

850 Main Street

Dallas, OR 97338

ASSESSOR MAP: PLAT:

84 28BA Hill's Town **BLOCK:** STYLE:

18 American Renaissance

YEAR BUILT:

NA

USE:

ALTERATIONS:

NA

NA

161a

ADDRESS:

150 S. 4th Street

CLASSIFICATION:

Secondary

TAX LOT:

13000

OWNER:

School District 13J

LOT:

1600 Monmouth Street

1-5,8;1-8

Independence, OR. 97351

BLOCK:

19

ASSESSOR MAP:

84 28BA

STYLE:

PLAT:

Hill's Town 1926

USE:

Educational

YEAR BUILT:

Moderate

ALTERATIONS:

National Register of Historic Places Continuation Sheet

Section	number	7	Page	98
Decholi	HUHIDO		. ~9~	

<u>DESCRIPTION</u>: This two story school has a modified "H" plan, and is covered with a multi-hipped and gabled roof with exposed rafters. The building is constructed of brick in a stretcher bond pattern. A concrete foundation supports the building. The windows are twelve over twelve double hung wood sash. There are multi-paned arched window openings on the second story. There is a terra cotta ornament between the window bays. The recessed entry door has vertical panels and a transom light. The gymnasium recently constructed on the northwest corner of the block to the west of the school building is associated with the school. The building faces east on one and one half blocks of South Fourth Street, and is in excellent condition.

The present Independence Elementary School is the site for a former school building which was constructed in 1891. In 1925-26 the Oregon Normal School built the existing building for a cost of \$117,361 The building was used as a training school facility until it was converted into a elementary school. A two room addition to the building was made in 1959.

161b

ADDRESS: 150 S. 4th Street

CLASSIFICATION: Non-Compatible TAX LOT: 13100

OWNER: Non-Contributing
School District 13J LOT: 5-8

OWNER: School District 13J LOT: 5-8
1600 Monmouth Street

Independence, OR. 97351

ASSESSOR MAP: 84 28BA BLOCK: 19

PLAT: Hill's Town STYLE: Minimal Tract YEAR BUILT: Ca. 1980; 1988 USE: Educational

ALTERATIONS: None

There are three structures located on this lot which are auxiliary buildings to the Independence Elementary School. The building on the north portion of the lot is a new gymnasium which is a high one story, gabled roof structure. T-1-11 sheathes the exterior. A concrete foundation supports the building. The other two buildings are located on the south end of the parcel and are low roofed gable buildings clad with vinyle siding and plywood. The buildings are supported on concrete block pier foundations. The buildings are in good condition.

National Register of Historic Places Continuation Sheet

Section number ______ Page ____99___

161c				
ADDRESS:	NA			
CLASSIFICATION:	Vacant	TAX LOT:	500	
OWNER:	School District 13J	LOT:	1-4	
	1600 Monmouth Street			
	Independence, OR. 97351			
ASSESSOR MAP:	84 28BA	BLOCK:	22	
PLAT:	Hill's Town	STYLE:	NA	
YEAR BUILT:	NA	USE:	NA	
ALTERATIONS:	NA			
			4	
163				
162	88 S. Ath Street			

ADDRESS: 88 S. 4th Street

CLASSIFICATION: Primary TAX LOT: 13500
OWNER: Milton and Karen Shuman LOT: 4

1208 S. Main Street Dallas, OR 97338

ASSESSOR MAP: 84 28BA BLOCK: 20

PLAT: Hill's Town STYLE: Bungalow YEAR BUILT: Ca. 1902 USE: Residential

ALTERATIONS: Minor

<u>DESCRIPTION</u>: This one and one half story residence is rectangular in plan and has a gable roof with a gable dormer and projecting gable entry. The roofing material is composition shingle. The exterior is covered with thin weatherboard siding and shingles on the gable ends. There is a wide belt course and exposed rafters and brackets along the roofline. The front entry porch has been glassed in. The building faces east on the corner of South Fourth Street and "B" Street and is in good condition.

There is a two car garage to the west of the residence. The building is covered with a gable roof and has wide eaves with exposed rafters and multi-pane fixed windows. Shiplap siding clads the exterior. The garage doors are comprised of multi-paned windows on the top portion of the doors and panels on the lower half.

The building was constructed by the Mott family in 1902. Floyd Robinson occupied the building in the 1920's. The residence was owned by Byron Rudell in the mid-1950's. Rudell was the owner of the Sunset Hops Yards in the Independence area.

National Register of Historic Places Continuation Sheet

Section number ____7 Page 100

163

ADDRESS:

66 S. 4th Street

CLASSIFICATION:

Secondary

TAX LOT:

13400

OWNER:

Mabel Smith and Billie Kay Herrell, Agt. LOT:

3

66 S. 4th Street

Independence, OR 97351

ASSESSOR MAP:

84 28BA

BLOCK:

20

PLAT:

Hill's Town

STYLE: USE:

Bungalow Residential

YEAR BUILT:

Ca. 1923

ALTERATIONS: Moderate

DESCRIPTION: This one story residence is rectangular in plan and has a multi-planed gable roof with brackets and a notched bargeboard, which is covered with composition shingles. Patterned shiplap siding sheaths the exterior. The windows are tripled one over one double hung wood sash and fixed pane with projecting cornices. There is decorative lattice work on the gable ends. The fixed pane window is a later addition. The building faces east on South Fourth Street and is in good condition.

The building was constructed by C.B. Smith in 1923. Smith was in the real estate business and had an office in downtown Independence. Tom and Mabel Smith moved into the residence in 1925. The Smith's owned Smith's Grocery Store on Main Street in Independence.

164

ADDRESS:

40 S. 4th Street

CLASSIFICATION:

Primary

TAX LOT:

13300

OWNER:

Craig K. Wakkure and

LOT:

2

Connie J. Beals

40. S. 4th Street

Independence, OR. 97351

ASSESSOR MAP:

84 28BA

BLOCK:

20

PLAT:

Hill's Town

STYLE:

Vernacular

YEAR BUILT:

Ca. 1904

USE:

Residential

ALTERATIONS:

Moderate

DESCRIPTION: This one and one half story residence is asymmetrical in plan. It has a hip roof with a projecting front gable and partial returns. The exterior is sided with wide shiplap siding with cornerboards and shingles in the gable ends. A post and beam foundation supports the building. The windows are one over one double hung wood sash with a projecting cornice. Leaded glass windows embellish the front elevation. The

National Register of Historic Places Continuation Sheet

Section number ______ Page _

wraparound porch has jigsawn brackets and turned posts. The shed roof dormers on the north and south elevation are later additions. The building faces east on South Fourth Street and is in excellent condition.

The building was occupied by Ray Howard in the 1940's. Howard was the chief of police in Independence for many years.

165

ADDRESS:

432 "A" Street

CLASSIFICATION:

Non-Compatible

TAX LOT:

6500

OWNER:

Non-Contributing Alison and Robert Murray

LOT:

1

432 "A" Street

Independence, OR 97351

BLOCK:

13

PLAT:

84 21CD Thorps Addition

STYLE: USE:

Minimal Tract Residential

YEAR BUILT:

ASSESSOR MAP:

Ca.1970

ALTERATIONS: Minor

DESCRIPTION: This one story residence is rectangular in plan and has a gable roof. Vertical T-11 siding sheaths the exterior. A concrete foundation supports the building. The windows are sliding glass. The building faces south on "A" Street and is in good condition.

166

ADDRESS:

46 Walnut Street

CLASSIFICATION:

Primary

TAX LOT:

6600

OWNER:

Gail Keith and

LOT:

Mildred Pickering

66 Walnut

Independence, OR 97351

84 21CD

BLOCK:

13

ASSESSOR MAP: PLAT:

STYLE:

Vernacular

Thorp's Addition Ca. 1885

USE:

Residential

YEAR BUILT: **ALTERATIONS:**

Moderate

GARAGE:

Contributing

DESCRIPTION: This one and one half story residence is rectangular in plan with additions and has a gable roof with composition shingles. Narrow shiplap siding with cornerboards sheaths the exterior. The windows are one over one double hung wood sash

National Register of Historic Places Continuation Sheet

Section	number	7	Page	102
Section	Halline		raye	

with fixed sash on the first floor, front elevation. There is a shed roof porch with peeled log supports and railing. There have been a variety of materials used to reside the residence over the years. The windows have also been altered. There have been several additions to the rear of the structure. The building faces east on North Walnut Street and is in fair condition.

There is a contributing detached one car garage associated with the structure. The building is covered with a gable roof and clad with shiplap siding. The swinging garage doors have fixed pane windows with four lights.

The original owners of this building was the Cressey family. W.E Cressey was born in New Hampshire, September 23, 1846. Cressey moved to Oregon in 1881 and settled in Independence in 1883. He was a scholar, a linguist, accomplished violinist and school teacher. Cressey's first wife died in 1886 and in 1889 he married Elinhu Turner of Rock Island, Ill. Elinhu was a member of the Presbyterian Church.

167

ADDRESS: 66 Walnut Street

CLASSIFICATION: Historic Non- TAX LOT: 6700 Contributing

OWNER: Mildred E. Pickering LOT: 3

66 Walnut Street

ASSESSOR MAP: Independence, OR. 97351
84 21CD BLOCK:

PLAT: Thorp's Addition STYLE: Vernacular YEAR BUILT: Ca. 1890 USE: Residential

ALTERATIONS: Major

<u>DESCRIPTION</u>: This one and one half story residence is rectangular in plan with additions and has a gable roof with composition shingles. Wide shiplap siding with cornerboards sheaths the exterior. A concrete foundation supports the building. The windows are one over one double hung wood sash with a projecting cornice. The gabled porch on the front elevation has been enclosed and the fenestration has been altered. The building faces east on North Walnut Street and is in excellent condition.

An early occupant of the building was the Sylvester family. Mr. Sylvester was a druggist and owned his own store in downtown Independence in the 1930's.

National Register of Historic Places Continuation Sheet

Section number ____7 Page ___103__

168

ADDRESS:

88 Walnut Street

CLASSIFICATION:

Historic Non-

Contributing

OWNER:

Adolph and Ethel Riha

LOT:

TAX LOT:

4

88 Walnut Street

ASSESSOR MAP:

Independence, OR. 97351

84 21CD

BLOCK:

13

6800

PLAT:

Thorp's Addition Ca. 1886

STYLE:

Vernacular

YEAR BUILT:

Major

USE:

LOT:

Residential

ALTERATIONS:

<u>DESCRIPTION</u>: This one and one half story residence is L shaped in plan with additions. It is covered with a gable roof with gable dormers and composition shingles. Narrow shiplap siding with cornerboards sheaths the exterior. A concrete foundation supports the building. The windows are multi-light fixed pane and six over six double hung wood sash on the south elevation. There is a hip roof porch with plain posts and a solid balustrade. The roof was lowered in 1972 and the fenestration altered. The building faces east on the corner of North Walnut Street and North Butler Street and is in excellent condition.

The building was owned by the Kurre family in the early 1900's. Claude Kurre was born January 14, 1880 in Missouri and came to Oregon in 1884. He lived in Independence until 1925 when he moved to Cottage Grove.

169

ADDRESS:

465 "C" Street

CLASSIFICATION:

Primary Charles Franklin

12900 TAX LOT:

OWNER:

7.8

465 "C' Street

Independence, OR 97351

ASSESSOR MAP:

84 28BA

18

PLAT:

Hill's Town

BLOCK: Vernacular STYLE: USE:

YEAR BUILT: **ALTERATIONS:** Ca. 1895 Moderate Residential

DESCRIPTION: This one story residence is asymmetrical in plan and is covered with a hip roof with intersecting gables and a partial returns. Imbricated shingles decorate the gable ends. Weatherboard siding with cornerboards sheaths the exterior. A concrete block foundation supports the building. The windows are narrow one over one double hung wood sash capped with a projecting cornice. There is a rectangular bay window with a hip roof on the front elevation. The front door is panelled. A shed roof front porch with

National Register of Historic Places Continuation Sheet

Section	number	7	Page	104
Section	Halline		, ago	

battered supports and a solid balustrade projects from the main volume of the residence. The front porch was added about 1915. The building faces north on "C" Street and is in excellent condition.

There is a detached garage associated with the residence.

An early occupant of the building were Mary Chappell Minnie Hilderbrand. Dr. Beal, the town chiropractor, resided in the dwelling in the 1920's. Another long time resident of the building was Dick Stapleton.

170

ADDRESS:

483-485 "C" Street

CLASSIFICATION:

Historic Non-

TAX LOT: 12800

Contributing

LOT:

OWNER:

Esther Walker

Richard S. and Doris Case

7,8

P.O. Box 404

Agoura, CA. 91301

ASSESSOR MAP:

84 28BA

BLOCK:

18

PLAT:

Hill's Town

STYLE:

Craftsman

YEAR BUILT:

Ca. 1890

USE:

Residential

ALTERATIONS:

Major

DESCRIPTION: This two story residence is asymmetrical in plan and has an intersecting hip roof covered with composition shingles. Narrow shiplap siding sheaths the exterior. A concrete and brick foundation supports the residence. The windows are one over one double hung wood sash and Chicago windows. There is a rectangular bay window with a shed roof. The hip roof front porch has a projecting gable, plain posts and a solid balustrade. The front porch is partially enclosed and wraps around the side of the residence. The rear porch has battered porch supports and a tongue and groove balustrade. Alterations include: enclosing the porch; a one story rear addition, a battered end wall chimney and replaced sidelights, c.1920. The building faces north on the corner of "C" Street and South Fifth Street and is in good condition.

The building was constructed by J. D. Irvine in 1890. J.D. was a merchant and had his store in the Craven building located at 226 S. Main Street. Charlie Irvin was a prominent citizen of Independence and was co-owner of the Farmer's State Bank which was located at 250 S. Main Street.

National Register of Historic Places Continuation Sheet

Section number ____7 Page ___105__

171

ADDRESS:

488 Monmouth Street

CLASSIFICATION:

Historic Non-Contributing

TAX LOT:

12700

OWNER:

Michael and Betty Martin

LOT:

5, 6

488 Monmouth Street Independence, OR 97351

ASSESSOR MAP:

84 28BA

BLOCK:

PLAT:

Hill's Town

STYLE:

Vernacular

YEAR BUILT:

Ca. 1910

USE:

Residential

ALTERATIONS: Major

DESCRIPTION: This one and one half story residence is rectangular in plan with additions and has a gable roof with gable dormers. The roof is covered with composition shingles. Wide weatherboard siding and brick sheath the exterior. The windows are paired one over one and three over one double hung wood sash. The gable ends and dormers have boxed cornices with partial returns. The rear elevation porch has a hip roof supported by slender, turned, columns. Brick veneer has been added to the gable end and some windows have been replaced. The building faces south on the corner of Monmouth Street and South Fifth Street and is in fair condition.

This building was originally constructed by Charles Mattison who built two other residences on Monmouth Street. Mattison was born in Oswego, N.Y. in 1848. He married Elnora Wilson in 1874 and relocated to Oregon in 1878. He farmed on 140 acres directly across from Independence on the east side of the Willamette. The Mattison's owned two businesses in downtown Independence. Charles Mattison was on the city council and was active in the Elks club and the Odd Fellows. Elnora belonged to various organizations including the Rebekas, the Degree Circle, the Fraternal Union, the Pythian Sisters and the Yeomans. Charles and Elnora remained in the residence until 1918 when it was sold to Grover and Nola Mattison. Grover was a hop farmer in Marion County. Barbara Mattison Martin was born in the house which is currently owned by Barbara's son and daughter in law.

172

ADDRESS:

460 Monmouth Street

CLASSIFICATION:

Historic Non-Contributing

TAX LOT:

12600

OWNER:

Maurie and Starla Farnstrom

LOT:

5, 6

460 Monmouth Street

Independence, OR 97351

ASSESSOR MAP:

84 28BA

BLOCK:

18

National Register of Historic Places Continuation Sheet

Section number _____7 Page __106___

> PLAT: YEAR BUILT: **ALTERATIONS:**

Hill's Town Ca. 1905 Major

STYLE: USE:

Altered Residential

DESCRIPTION: This one and one half story residence is rectangular in plan and is covered with a gable roof of composition shingles. Wide weatherboard siding sheaths the exterior. A concrete foundation supports the building. The windows are one over one double hung aluminum sash and fixed pane. The building has been resided and the windows have been altered. A false diamond pattern is present in the front windows. Alterations include the installation of aluminium siding, addition of a picture window in the front elevation and modification of the roof line. The building faces south on Monmouth Street and is in good condition.

There is a one story garage with a gable roof, sided with weatherboard and an attached workshop associated with the structure.

This building was originally constructed by Charles Mattison who built two other residences on Monmouth Street. Mattison was born in Oswego, N.Y. in 1848. He married Elnora Wilson in 1874 and relocated to Oregon in 1878. He farmed on 140 acres directly across from Independence side of the Willamette. The Mattison's owned two businesses in downtown Independence. Charles Mattison was on the city council and was active in the Elks club and the Odd Fellows. Elnora belonged to various organizations including the Rebekas, the Degree Circle, the Fraternal Union, the Pythian Sisters and the Yeomans. The residence was occupied by Anne Owen ca. 1940 until her death in 1959.

173

ADDRESS:

461 Monmouth Street

CLASSIFICATION:

Primary

TAX LOT: 12000 LOT:

OWNER:

Lloyd and Doug Birks

7,8

1703 Monmouth Street

Independence, OR. 97351

BLOCK:

17

ASSESSOR MAP: PLAT:

84 28BA Hill's Town

STYLE:

Eastlake

YEAR BUILT:

Ca. 1895

USE:

ALTERATIONS:

Minor

Residential

DESCRIPTION: This two and one half story residence is asymmetrical in plan. It has a multi-gable roof with wide eaves, covered with wood shakes. Shiplap siding and decorative shingles on the gable ends sheath the exterior. A brick pier foundation supports the building. The windows are paired one over one double hung wood sash. There are rectangular bay windows on the east and west elevations. The front porch is covered by a

National Register of Historic Places Continuation Sheet

<u> </u>		7	D	107
Section	number	/	Page	10/
COLICIE			. ~9~	

hip roof and pedimented gable. It is supported by turned posts and spindlework brackets in a wagon wheel motif. The frieze is panelled and there are spindlework eave brackets. The building has been reroofed and the chimney replaced. The residence faces north on Monmouth Street and is in fair condition.

The building was originally owned by Mr. Baldwin in 1895. Claude Skinner occupied the building in the late 1920s. Skinner operated the sternwheeler which ran up and down the Willamette River.

174

ADDRESS:

487 Monmouth Street

CLASSIFICATION:

Historic Non-

TAX LOT:

12100

Contributing Elizabeth Ritchey

LOT:

OWNER:

487 Monmouth Street

ASSESSOR MAP:

Independence, OR 97351 84 28BA

BLOCK:

PLAT:

Hill's Town

STYLE:

Minimal Tract

YEAR BUILT:

Ca. 1915

USE:

Residential

ALTERATIONS:

Moderate

DESCRIPTION: This one story residence is rectangular in plan. It has a hip roof with hip roof dormers which is covered with composition shingles. Fire retardant shingles sheath the exterior. The building has wide overhanging eaves. A concrete foundation supports the building. The windows are fixed pane, some with four horizontal divisions. There is a recessed entry. There is an attached garage to the south. The building was extensively altered in the 1940's from a two stories to one story. The building faces north on the corner of Monmouth and South Fifth Street and is in good condition.

Tom and Betty Rirchey were occupants in the 1940's and altered the residence extensively. Tom was a mail carrier in Independence.

175

ADDRESS:

545 Monmouth Street

CLASSIFICATION:

Secondary

TAX LOT:

2100

OWNER:

Bruce and Kay Johnson

LOT:

545 Monmouth Street

Independence, OR 97351

24

ASSESSOR MAP:

84 28BB

BLOCK:

National Register of Historic Places Continuation Sheet

Page 108 7 Section number ____

> PLAT: YEAR BUILT:

Hill's Town Ca. 1913 Moderate

STYLE: USE:

Bungalow Residential

ALTERATIONS:

DESCRIPTION: This one and one half story residence is T shaped in plan. It has a gable roof with gable dormers covered with composition shingles. Narrow weatherboard siding sheaths the exterior. A concrete foundation supports the building. The windows are twelve over one double hung wood sash with projecting cornices. Aluminum storm windows have been added to the exterior of the building. The gable dormers have nine over one double hung wood sash windows. Sidelights flank the front door. There is a projecting gabled entry way on the main elevation. An attached garage is situated to the south at the back of the residence. A shed addition is attached to the west end of the garage. The building faces north on Monmouth Street and is in excellent condition.

An early resident of the building was Betty Denton. The residence was later used as the parsonage for the Methodist Church which stood on the corner until the early 1960's.

176

ADDRESS:

520, 530 Monmouth Street

CLASSIFICATION:

Non-Compatible

Non-Contributing

OWNER:

Ken Trosper

PO Box 303

LOT:

4

1300

ASSESSOR MAP:

Independence, OR 97351 84 28BB

BLOCK: STYLE:

TAX LOT:

Minimal Tract

PLAT: YEAR BUILT: Hill's Town Ca. 1970

USE: Residential

ALTERATIONS: None

DESCRIPTION: This one story duplex is rectangular in plan. It has a flat roof with a horizontal eave board capped with metal. Vertical shiplap siding sheaths the exterior. The building has hollow concrete block support walls. A concrete foundation supports the building. The windows are fixed pane. The building faces south on the corner of Monmouth Street and South Fifth Street and is in fair condition.

177

ADDRESS:

260 S. 5th Street

CLASSIFICATION:

Secondary

TAX LOT:

1200

3

OWNER:

Robert and Clarabe Connelly

LOT:

National Register of Historic Places Continuation Sheet

Section number ____7

Jeffrey and Debbie Norman

260 S. 5th Street

Independence, OR 97351

ASSESSOR MAP:

84 28BB Hill's Town BLOCK:

23

PLAT: YEAR BUILT: Ca. 1920

STYLE: USE:

Bungalow Residential

ALTERATIONS:

Moderate

DESCRIPTION: This one and one half story residence is rectangular in plan and has an intersecting gable roof with composition shingles. There are boxed eaves with a partial return. Wide weatherboard siding sheaths the exterior. A rock faced concrete block foundation supports the building. The windows are one over one double hung wood sash and fixed pane. The front porch has a rock faced concrete block balustrade and square posts with paired boxed piers. The building has been resided, a window added to the front gable end, and two porch posts have been replaced with wrought iron supports. The building faces east on South Fifth Street and is in good condition.

An early resident of the building was Sidae Walker, a local hop farmer. Melford Nelson, a teacher, occupied the building in the late 1930's and 1940's.

178

ADDRESS:

240 S. 5th Street

CLASSIFICATION:

Secondary

TAX LOT:

1100

OWNER:

Assembly of God Church

LOT:

2

P.O. Box 67

Independence, OR 97351

ASSESSOR MAP:

84 28BB

BLOCK:

23

PLAT:

Hill's Town

STYLE:

Vernacular

YEAR BUILT:

Ca. 1920

USE:

Vacant

ALTERATIONS:

Moderate

DESCRIPTION: This one and one half story residence is rectangular in plan and has a steeply pitched gable roof covered with composition shingles. Shiplap siding sheaths the exterior. A concrete foundation supports the building. The windows are aluminum sliders. There is a small gabled entry way. There is an addition on the north elevation and all the windows have been altered. The building faces east on South Fifth Street and is in poor condition.

National Register of Historic Places Continuation Sheet

Section number _____7

179

ADDRESS:

210 S. 5th Street

Contributing

CLASSIFICATION:

Compatible Non-

TAX LOT:

1101

OWNER:

Assembly of God Church

LOT:

1, 1/2 Lt. 2

P.O. Box 67

Independence, OR 97351

84 28BB

BLOCK:

23

PLAT:

Hill's Town Ca. 1950

STYLE: USE:

Vernacular Religious

YEAR BUILT: ALTERATIONS:

ASSESSOR MAP:

Moderate

180

ADDRESS:

544 "C" Street

CLASSIFICATION:

Secondary

TAX LOT:

600

OWNER:

Alma Vidala Oliveros

LOT:

1/3 Lt.3 and 4

544 "C" Street

Independence, OR 97351

84 28BB

BLOCK:

22

PLAT: YEAR BUILT: Hill's Town Ca. 1919

STYLE: USE:

Bungalow Residential

ALTERATIONS:

ASSESSOR MAP:

Minor

<u>DESCRIPTION</u>: This one and one half story residence is rectangular in plan and has a gable roof with decorative brackets and exposed rafters. The roof material is composition shingle. Weatherboard siding and decorative shingles on the gable ends sheath the exterior. A concrete foundation supports the building. The windows are one over one double hung wood sash with a divided upper sash and projecting cornice, aluminum sliders and fixed pane. There is a glassed-in front porch which extends the length of the front elevation. Several windows have been altered. The building faces south on "C" Street and is in good condition.

The building was occupied by Paul Robinson in the early 1930s. Robinson was a teacher at Independence High School for many years. The Howard family were residents in the 1950s.

181

ADDRESS:

558 "C" Street

CLASSIFICATION:

Primary

TAX LOT:

700

OWNER:

Katie and Kleinman Kilfoil

LOT:

5-8

22

United States Department of the Interior National Park Service

National Register of Historic Places Continuation Sheet

Section number ______7 Page _____111

558 "C" Street

Independence, OR. 97351

ASSESSOR MAP: 84 28BB BLOCK:

PLAT: Hill's Town STYLE: Queen Anne YEAR BUILT: Ca. 1900 USE: Residential

ALTERATIONS: Moderate

<u>DESCRIPTION</u>: This one and one half story residence is asymmetrical in plan. It has a hip roof with intersecting gables with partial returns and is covered with composition shingles. The exterior is sheathed with shiplap siding and the gable peak on the east elevation has decorative shingles. A wooden watertable caps the concrete block foundation. The windows are one over one double hung wood sash in pairs, with a continuous belt course at the heads, cornerblocks, and decorative surrounds. There is a horizontal panel door with a transom light. The porch wraps around the east elevation and is covered with a hip roof and pedimented gable supported by turned porch posts and a turned balustrade. There are quarter round sunbursts at the gable ends, frieze brackets and a decorative chimney pot on top of the roof. A wood shed with shiplap siding is associated with the residence. The building faces south on "C" Street and is in excellent condition.

The building was occupied by Dr. Hewitt around 1900. A later resident of the building was Keith Reicht in 1941.

182

ADDRESS: 576 "C" Street

CLASSIFICATION: Historic Non- TAX LOT: 800
Contributing

OWNER: State of Oregon LOT: 5

Joe and Alice Guffey

450 SE Lacreole Dr.#65 Dallas, OR 97338

ASSESSOR MAP: 84 28BB BLOCK: 22

PLAT: Hill's Town STYLE: Queen Anne YEAR BUILT: Ca. 1915 USE: Residential

ALTERATIONS: Moderate

<u>DESCRIPTION</u>: This one and one half story residence is L shaped in plan and has an intersecting gable roof covered with composition shingles. Weatherboard siding covers the exterior. The windows are one over one double hung wood sash and fixed pane. A porch with a brick foundation covers the length of the front elevation. There is an addition to the north elevation. The building faces south on "C" Street and is in good condition.

The building was once occupied by Percy Dickenson, a rural mail carrier for the area.

National Register of Historic Places Continuation Sheet

Section number ____7___ Page __112__

183

ADDRESS:

115 S. 6th Street

CLASSIFICATION:

Secondary

TAX LOT:

900

OWNER:

Anne Popoff

LOT:

8

115 S. 6th Street

Independence, OR 97351

ASSESSOR MAP:

84 28BB

BLOCK:

22

PLAT: YEAR BUILT: Hill's Town Ca 1910

STYLE: USE:

Vernacular Residential

ALTERATIONS:

Moderate

<u>DESCRIPTION</u>: This one and one half story residence is square in plan and has a gable roof with paired gable dormers cut into the roof line. The roof is covered with composition shingles. The dormers and eaves have brackets. Shiplap siding sheaths the exterior. A concrete foundation supports the building. The windows are one over one double hung wood sash with decorative diamond patterns. There is a rectangular bay window with a shed roof on the south elevation. The partially enclosed front porch runs the length of the front elevation. There is an attached carport and garage to the south. The building faces west on South Sixth Street.

The building was occupied by Dr. Bennett prior to the 1940's. Ann Popoff purchased the residence from Bennett and still occupies the building.

184

ADDRESS:

592 "C" Street

CLASSIFICATION:

Compatible Non-

Independence, OR 97351

TAX LOT:

1000

Contributing Nancy T. Bischel

LOT:

5

OWNER:

592 "C" Street

ASSESSOR MAP:

84 28BB

BLOCK:

22 Minimal Tract

PLAT:

Hill's Town

STYLE:

YEAR BUILT:

Ca. 1950

USE:

Residential

ALTERATIONS:

None

DESCRIPTION: This one story residence is irregular in plan and has an intersecting hip roof covered with composition shingles. Wide weatherboard siding sheaths the exterior. A concrete foundation supports the building. The windows are one over one double hung

National Register of Historic Places Continuation Sheet

Section	number	., 7	Page	113
	11411100.		3-	

aluminum sash. There is a circular window next to the entrance on the main elevation. The building faces south on the corner of "C" Street and South Sixth Street and is in good condition.

185

ADDRESS:

555 "C" Street

CLASSIFICATION:

Compatible Non-Contributing

TAX LOT:

2000

OWNER:

Charles and Bonnie Peter

LOT:

8

1165 High Street SE

Salem, OR 97302

ASSESSOR MAP:

84 28BB Hill's Town BLOCK:

23 Minimal Tract

PLAT:

STYLE: USE:

Residential

YEAR BUILT: **ALTERATIONS:** Ca. 1940

None

DESCRIPTION: This one story residence is L shaped in plan and has a hip roof covered with composition shingles. Weatherboard siding sheaths the exterior. A concrete foundation supports the building. The windows are two over two double hung wood sash with horizontal divisions. The front door has nine lights. There is an attached one car garage with a hip roof. The building faces north on "C" Street and is in good condition. There is an alley to the east.

186

ADDRESS:

565 "C" Street

CLASSIFICATION:

Compatible Non-

TAX LOT:

1900

Contributing Juan and Bertha Carrillo

8

OWNER:

565 "C" Street

LOT:

Independence, OR 97351

BLOCK:

23

ASSESSOR MAP: PLAT:

84 28BB

STYLE:

Minimal Tract

YEAR BUILT:

Hill's Town Ca. 1943

USE:

Residential

ALTERATIONS:

Moderate

DESCRIPTION: This one story residence is rectangular in plan and has an intersecting hip roof with composition shingles. Weatherboard siding sheaths the exterior with vertical

National Register of Historic Places Continuation Sheet

		_		
Contian	number	7	Page	114
Section	HUHHUEL		ı aye	<u> </u>

siding around the entrance. A concrete foundation supports the building. The windows are two over two double hung wood sash with aluminum storm windows. There is an attached one car garage to the west. The building faces north on "C" Street and is in fair condition.

187

ADDRESS:

589 "C" Street

CLASSIFICATON:

Compatible Non-

TAX LOT:

1801

OWNER:

Contributing State of Oregon/

LOT:

1/4 Lts. 7 and 8

Ben Wilson Center, Inc.

P.O. Box 65

Monmouth, OR 97361

ASSESSOR MAP:

84 28BB

BLOCK:

23

PLAT: YEAR BUILT: Hill's Town

STYLE:

Northwest Regional

1981

USE:

Residential

ALTERATIONS:

None

DESCRIPTION: This one story residence is irregular in plan and is covered with both a hip roof and an intersecting front gable and shed roof. Vertical and horizontal siding sheath the exterior with diagonal siding on the gable ends. A concrete foundation supports the building. The windows are fixed pane and aluminum sliders. There is a panelled front door. A two car garage with a gable roof is attached to the west side. The building faces north on "C" Street and is in good condition.

188

ADDRESS:

593 "C" Street

CLASSIFICATION:

Secondary

TAX LOT:

1800

OWNER:

Elmore G. Agena

LOT:

1/4 Lts. 7 and 8

Donald and Judith Watson

593 "C" Street

Independence, OR. 97351

ASSESSOR MAP:

BLOCK:

PLAT:

84 28BB

STYLE:

English Cottage

YEAR BUILT:

Hill's Town Ca. 1927

USE:

Residential

ALTERATIONS:

None

GARAGE:

Contributing

DESCRIPTION: This one and one half story residence is rectangular in plan and has a

National Register of Historic Places Continuation Sheet

Section	number	7	Page	115
3 6 011011	HUHIDE		ı ayu	

jerkinhead roof with paired gable dormers with rolled eaves. There is a projecting gable entry with rolled eaves and shed roof dormers on the south elevation. The roof material is composition shingle. The exterior is stucco and a concrete foundation supports the building. The windows are eight over one double hung wood sash with multi-light casement on either side. There is a blind rectangular bay on the south elevation. The gabled entry has an arched opening and massive piers. The building faces north on the corner of "C" Street and South Sixth Street and is in good condition.

There is a contributing garage connected to the residence by a breezeway. The one car garage is covered by a jerkinshead rolled roof sheathed with red composition shingles. The structure is finished with stucco and has a tri-paneled garage door with multi-paned fixed windows on the upper portion of the doors.

The residence was constructed by Kenneth Williams in 1928. Williams owned a dry goods store in Independence which was located at 184 S. Main Street in the Old Fraternal Hall. Later occupants included Jr. and Maxine Hartman, Barbara Martin and El Agena.

189

ADDRESS: 590 Monmouth Street

CLASSIFICATION: Compatible Non- TAX LOT: 1700

Contributing

OWNER: Alice Layton LOT: 5

Claudia and Layton Bennett

590 Monmouth Street

Independence, OR 97351

ASSESSOR MAP: 84 28BB BLOCK: 23

PLAT: Hill's Town STYLE: Minimal Tract YEAR BUILT: 1943 USE: Residential

ALTERATIONS: None

<u>DESCRIPTION:</u> This one story residence is rectangular in plan and has a hip roof with composition shingles. Wide weatherboard siding sheaths the exterior. A concrete foundation supports the building. The windows are six over one double wood hung sash and fixed pane. The shed roof entry porch is supported by slender fluted columns. There is a carport attached to the north elevation. The building faces south on the corner of Monmouth Street and South Sixth Street and is in good condition.

National Register of Historic Places Continuation Sheet

Section number ___7___ Page __116___

190

ADDRESS:

580 Monmouth Street

CLASSIFICATION:

Compatible Non-

TAX LOT:

1600

OWNER:

Contributing

5

John and Cynthia Benson 580 Monmouth Street

LOT:

Independence, OR 97351

ASSESSOR MAP:

84 28BB

BLOCK:

23

PLAT:

Hill's Town

STYLE: USE:

Minimal Tract Residential

YEAR BUILT: **ALTERATIONS:** 1943 None

DESCRIPTION: This one story residence is rectangular in plan and has a gable roof with composition shingles. Weatherboard siding sheaths the exterior. A concrete foundation supports the building. The windows are fixed pane. The building faces south on Monmouth Street and is in good condition.

191

ADDRESS:

570 Monmouth Street

CLASSIFICATION:

Compatible Non-

TAX LOT:

1500

Contributing

James and Phyllis Kozisek

LOT:

OWNER:

570 Monmouth Street

Independence, OR 97351

ASSESSOR MAP:

84 28BB

BLOCK:

Minimal Tract

PLAT:

Hill's Town

STYLE: USE:

YEAR BUILT:

1943

Residential

ALTERATIONS: Moderate

DESCRIPTION: This one story residence is rectangular in plan and has a hip roof with composition shingles. Vinyl siding sheaths the exterior. A concrete foundation supports the building. The house has aluminum sliding windows and fixed pane windows with aluminum frames. There is an enclosed front entry porch with a hip roof which projects from the main elevation. There is an attached garage to the east and a shed addition to the rear. The building has been resided. The building faces south on Monmouth Street and is in good condition.

National Register of Historic Places Continuation Sheet

Section number _____7__ Page __117_

192

ADDRESS:

560 Monmouth Street

CLASSIFICATION:

Compatible Non-

TAX LOT:

1400

Contributing

5

OWNER:

David and Chery Parmenter 560 Monmouth Street

LOT:

ASSESSOR MAP:

Independence, OR 97351 84 28BB

BLOCK:

23

PLAT:

Hill's Town

STYLE:

Minimal Tract Residential

YEAR BUILT: **ALTERATIONS:** Ca. 1950 None

USE:

DESCRIPTION: This one story residence is rectangular in plan and has a gable roof with composition shingles. Vinyl weatherboard siding sheaths the exterior. A concrete and concrete block foundation supports the building. The windows are paired one over one double hung wood sash with shutters and fixed pane. The porch has wrought iron porch supports. The building faces south on Monmouth Street and is in good condition. There is an alley to the east.

193

ADDRESS:

555 Monmouth Street

CLASSIFICATION:

Primary

TAX LOT:

3200

OWNER:

Vivian L. Hansen and

LOT:

7,8

Paul Duchien

555 Monmouth

ASSESSOR MAP:

Independence, OR. 97351 84 28BB

BLOCK:

24

PLAT:

Hill's Town

STYLE:

Vernacular

YEAR BUILT:

Ca. 1885

USE:

Residential

ALTERATIONS:

Moderate

DESCRIPTION: This one and one half story residence is rectangular in plan with additions and has a catslide roof covered with composition shingles. Shiplap siding ending in cornerboards sheaths the exterior. A concrete foundation supports the building. The windows are one over one and four over four double hung wood sash with a projecting cornice. There is a rectangular bay on the east elevation and a transom light over the entrance. The hip roof porch has square posts and a solid balustrade. The porch was altered in 1892, the windows have been altered and an addition was made to the east elevation c. 1950. There is an attached woodshed with board and batten siding associated with the residence. The building faces north on Monmouth Street and is in fair condition.

National Register of Historic Places Continuation Sheet

Section	number	7	Page	118

The building is reported to be one of the oldest structures on Monmouth Street. The residence was built by William Jones in 1885 and was then sold to Thomas McKinley. In 1943 the building was purchased by Henry Meyers. Another resident included Vivian Trosper Hanson, a seamstress.

194

ADDRESS: 565 Monmouth Street

CLASSIFICATION: Compatible Non- TAX LOT: 3100

Contributing

OWNER: Merrill and Jessie Webb LOT: 8

565 Monmouth Street Independence, OR 97351

ASSESSOR MAP: 84 28BB BLOCK: 24

PLAT: Hill's Town STYLE: Minimal Tract
YEAR BUILT: Ca. 1975 USE: Residential

ALTERATIONS: None

DESCRIPTION: This one story residence is L shaped in plan and has an intersecting gable roof covered with wood shakes. Vertical channel siding sheaths the exterior. A concrete foundation supports the building. The house has aluminum sliding windows and fixed pane windows. There is a recessed porch with square posts. There is an attached garage. The building faces north on Monmouth Street and is in good condition.

195

ADDRESS: 581 Monmouth Street

CLASSIFICATION: Secondary TAX LOT: 3000

OWNER: Norman and Patricia Lohser LOT: 8

581 Monmouth Street Independence, OR 97351

ASSESSOR MAP: 84 28BB BLOCK: 24

PLAT: Hill's Town STYLE: Craftsman YEAR BUILT: Ca. 1920 USE: Residential

ALTERATIONS: Minor

<u>DESCRIPTION</u>: This one and one half story residence is rectangular in plan and has a front facing gable with purlins, exposed rafters. The roof is covered with composition shingles. There are shed roof dormers. Narrow weatherboard siding and shingles on the upper one half story sheath the exterior. A concrete foundation supports the building. The windows are six over one double hung wood sash and casement windows at the attic level.

National Register of Historic Places Continuation Sheet

Section	number	7	Page	119
	110111001		9-	

There is diagonal wood trim above the windows. The porch has brick stairs and a brick floor. There is a one story multi-paned sun room on the rear elevation. The chimney has been recently added. The building faces north on Monmouth Street and is in good condition.

There is a one car garage with a gable roof and weatherboard siding to the east of the residence.

The building was occupied by Judge Harding from the 1940's to the 1960's. Harding was a justice of the peace and worked in the Valsetz Railroad Depot.

196

ADDRESS:

593 Monmouth street

CLASSIFICATION:

Secondary Kathleen Poole

TAX LOT: 2900 LOT:

OWNER:

915 Margaret

ASSESSOR MAP:

Monmouth, OR 97361 84 28BB

BLOCK:

24

PLAT:

Hill's Town Ca. 1913

STYLE: USE:

Bungalow Residential

YEAR BUILT: **ALTERATIONS:**

Minor

GARAGE:

Contributing

<u>DESCRIPTION</u>: This one and one half story residence is square in plan and has an intersecting gable roof with gable dormers and exposed rafters. It is covered with composition shingles. Thin weatherboard siding sheaths the exterior. A concrete foundation supports the building. The windows are paired twelve over one double hung wood sash with projecting cornices and a four over one double hung wood sash triple window. There is a gable roof porch with square posts and a solid balustrade on the main elevation. The building faces north on the corner of Monmouth Street and South Sixth Street and is in good condition.

There is a contributing detached one car garage to the south associated with the residence. The building is covered with a gable roof and clad with weatherboard siding. Brackets embellish the gable end.

Early residents of the building were Clair and Edna Irvine in 1917. Clair worked in the Farmer's State Bank located on Main Street. The building was later occupied by Clair's son and daughter-in-law, Bob and Ruth Irvine.

National Register of Historic Places Continuation Sheet

120 Section number _____7 Page _

197

ADDRESS:

615 Monmouth Street

CLASSIFICATION:

Primary

TAX LOT: 6300

OWNER:

Robin Brandt, David Fish,

LOT:

1

and Thomas R. Wilson 615 Monmouth Street

Independence, OR. 97351

ASSESSOR MAP:

84 28 BB

BLOCK:

PLAT:

Patterson's Addition

STYLE: USE:

Italianate Residential

YEAR BUILT:

Ca. 1895

ALTERATIONS: Moderate

DESCRIPTION: This two story residence is square in plan with a rear addition. It has a low pitched hip roof covered with composition shingles. The addition has a gable roof. Wide shiplap siding with cornerboards sheaths the exterior. A concrete foundation supports the building. The windows are elongated one over one double hung wood sash with a projecting cornice. There are six over six and four over four double hung wood sash windows on the back porch. The front door has a transom light and the side door is glazed and panelled. There is a decorated frieze along the roofline and paired brackets at the eaves. The front porch has been removed and the rear porch rebuilt. The building faces north on the corner of Monmouth Street and South Sixth Street and is in excellent condition.

This building was originally constructed by Charles Mattison who built two other residences at 460 and 488 Monmouth Street. Mattison was born in Oswego, N.Y. in 1848. He married Elnora Wilson in 1874 and relocated to Oregon in 1878. He farmed on 140 acres directly across from Independence on the east side of the Willamette. The Mattison's owned two businesses in downtown Independence. Charles Mattison was on the city council and was active in the Elks club and the Odd Fellows. Elnora belonged to various organizations including the Rebekas, the Degree Circle, the Fraternal Union, the Pythian Sisters and the Yeomans. The Mattisons occupied the building until 1921.

198

ADDRESS:

645 Monmouth Street

CLASSIFICATION:

Non-Compatible Non-Contributing TAX LOT:

6301

OWNER:

Horace and Eunice Weston

LOT:

645 Monmouth Street

Independence, OR 97351 84 28BB

BLOCK:

ASSESSOR MAP: PLAT:

Hill's Town

STYLE:

Vernacular

National Register of Historic Places Continuation Sheet

Section number ____7 Page __121__

YEAR BUILT:

1959

USE:

Residential

ALTERATIONS: None

<u>DESCRIPTION</u>: This one story residence is L shaped in plan and has an intersecting hip roof. Board and batten siding sheaths the exterior. A concrete foundation supports the building. The windows are aluminum sliders and fixed pane. There is a recessed carport attached to the residence. The building faces north on Monmouth Street and is in good condition.

199

ADDRESS:

286 S. 6th Street

CLASSIFICATION:

Secondary

TAX LOT: 3600

OWNER:

Russell and Ida Betts

LOT:

4

286 S. 6th Street

Independence, OR 97351

84 28BB

BLOCK:

28

PLAT:

04 Z0DD

STYLE:

Vernacular

YEAR BUILT:

Hill's Town Ca. 1915

USE:

Residential

ALTERATIONS:

ASSESSOR MAP:

Moderate

<u>DESCRIPTION</u>: This one and one half story residence is L shaped in plan. It has a gable roof with a wide barge board and brackets covered with composition shingles. Narrow weatherboard siding sheaths the exterior. Wood shingles cover the concrete foundation. The windows are one over one double hung wood sash with aluminum storm windows. The front porch has large boxed columns, a tie beam and a solid balustrade. There is an enclosed porch on the south elevation. There is a beltcourse above the first story windows. A stair railing, and a chimney have been added. The building faces east on the corner of South Sixth Street and Monmouth Street and is in good condition.

The building was occupied by George Wood in the 1930's. Wood was a blacksmith by trade and served as fire chief for several years.

200

ADDRESS:

266 S. 6th Street

CLASSIFICATION:

Secondary

TAX LOT:

3500

OWNER:

Zimmerman Hannelore, etal

LOT:

3

Rt 2, Box 30-BB

Philomath, OR 97370

ASSESSOR MAP:

84 28BB

BLOCK:

28

National Register of Historic Places Continuation Sheet

Section number ____7___ Page __122__

> PLAT: YEAR BUILT:

Hill's Town Ca. 1925

STYLE: USE:

Bungalow Residential

ALTERATIONS: Minor

DESCRIPTION: This one story residence is rectangular in plan and has a jerkinhead roof covered with composition shingles. Narrow shiplap siding sheaths the exterior. There are purlins on the gable end and an arched entry hood over the front door. The pipe columns on the front steps are a new addition. The building faces east on South Sixth Street and is in good condition.

The building was occupied by George Woods, fire chief in Independence during the 1920s and 1930s.

201

ADDRESS:

244 S. 6th Street

CLASSIFICATION:

ASSESSOR MAP:

Secondary Lynda Werline TAX LOT:

3400

OWNER:

LOT:

244 S. 6th Street

Independence, OR 97351

84 28BB

BLOCK:

28

PLAT:

Hill's Town 1937

STYLE: USE:

Vernacular Residential

YEAR BUILT: **ALTERATIONS:**

Moderate

<u>DESCRIPTION</u>: This one and one half story residence is rectangular in plan and has a

gable roof with a swept gable entry way. Weatherboard siding sheaths the exterior. A concrete foundation supports the building. The windows are paired three over one double hung wood sash with shutters and fixed pane. There is an arched entry way. The fixed pane window on the front elevation is a later addition. The building faces east on South Sixth Street and is in good condition.

The building was constructed by the Charboneux family. The Charboneux owned a grocery store in downtown Independence. Omabelle Mc Bee, a teacher, lived in the residence in the 1940's and John Werline, a barber, also occupied the building.

202

ADDRESS:

212 S. 6th Street

CLASSIFICATION: OWNER:

Secondary: Bernard and Kay Urell TAX LOT: LOT:

3300

National Register of Historic Places Continuation Sheet

Section number ____7

212 S. 6th Street

Independence, OR 97351

ASSESSOR MAP: PLAT:

YEAR BUILT:

84 28BB Hill's Town Ca. 1920

ALTERATIONS:

Moderate

BLOCK:

Vernacular STYLE:

USE: Residential

28

<u>DESCRIPTION</u>: This one and one half story residence is rectangular in plan. It has a gable roof with one central shed dormer and is covered with composition shingles. Shiplap siding sheaths the exterior. A concrete foundation supports the building. The windows are one over one double hung wood sash with aluminum storm windows. The porch has boxed columns with capitals and a solid balustrade. There is a historic shed addition on the rear elevation which is attached to a small one story gable building. The building faces east on the corner of South Sixth Street and "C" Street and is in good condition.

There is a two car garage with panelled doors, a gable roof and shiplap siding on the west end of the property.

The building was occupied in the late 1920's and 1930's by Virgil M. De Coaster. De Coaster was the owner of a hop yard in Marion County across the Willamette River. Martin Genntemann, a dairyman, moved into the residence sometime after 1941.

203

ADDRESS:

669 "C" Street

CLASSIFICATION:

Compatible Non-

TAX LOT: 3900

Contributing

OWNER:

Delayne & Margret Paulsen

LOT:

669 "C" Street

Independence, OR 97351

ASSESSOR MAP:

84 28BB

BLOCK: 28

PLAT:

Hill's Town Ca. 1955

STYLE: USE:

Ranch Residential

YEAR BUILT: **ALTERATIONS:**

None

<u>DESCRIPTION</u>: This one story residence is rectangular in plan and has a gable roof with an intersecting front gable. Weatherboard siding sheaths the exterior with roman brick surrounding the entrance. A concrete foundation supports the building. The windows are fixed pane. The building faces north on the corner of "C" Street and South Seventh Street. There is a park located diagonally to the west. The building is in good condition.

National Register of Historic Places Continuation Sheet

Section number ____7

204

ADDRESS:

686 Monmouth Street

CLASSIFICATION:

Historic Non-TAX LOT: 3800

Contributing

OWNER:

Clarence King

LOT:

5

660 Monmouth

Independence, OR 97351

ASSESSOR MAP:

84 28BB

BLOCK:

28 Altered

PLAT: YEAR BUILT: Hill's Town Ca. 1920

STYLE: USE:

Residential

ALTERATIONS:

Major

DESCRIPTION: This one story residence is rectangular in plan and is covered with a hip roof of composition shingles and exposed rafters. Vinyl weatherboard siding sheaths the exterior. A concrete block foundation supports the building. The windows are metal sliders and fixed pane. There is a recessed side entry. The building has been resided and the windows altered. The building faces south on the corner of Monmouth Street and South Seventh Street and is in good condition.

The building was occupied in the 1950's and 1960's by Grace Cuthbert.

205

ADDRESS:

660 Monmouth Street

CLASSIFICATION:

Historic Non-

TAX LOT: 3700

Contributing Clarence and Diana King

OWNER:

LOT:

USE:

5

660 Monmouth Street

Independence, OR 97351

BLOCK: 28

ASSESSOR MAP:

84 28BB

STYLE:

PLAT:

Hill's Town Ca.1890

Altered

Residential

YEAR BUILT: **ALTERATIONS:**

Major

DESCRIPTION: This one story residence is irregular in plan. It is covered by a mansard roof with a gable dormer and composition shingles. Weatherboard siding sheaths the exterior. A concrete foundation supports the building. The windows are fixed pane. There is a rectangular bay window on the main elevation. This residence has had major alterations. The windows have been changed and there is an addition to the east elevation, c. 1950. The building faces south on Monmouth Street and is in fair condition. There is an alley to the east.

National Register of Historic Places Continuation Sheet

•		7	Dese	125
Section	number		Page	

There is a two car detached garage to the north associated with the residence. The garage is covered with a gable roof and is clad with vinyl horizontal siding.

206

ADDRESS:

675 Monmouth Street

CLASSIFICATION:

Secondary

TAX LOT: LOT:

6800

OWNER:

Gerald and Betty Morlan, Geanne Fraley, Agt.

7,8

675 Monmouth Street Independence, OR 97351

ASSESSOR MAP:

84 28BB

BLOCK:

PLAT:

Patterson's Addition

STYLE: USE:

Craftman Residential

YEAR BUILT: **ALTERATIONS:**

1914 Minor

GARAGE:

Contributing

DESCRIPTION: This two story residence is asymmetrical in plan and has a multi-gable roof with wide overhanging eaves and composition shingles. The weatherboard siding on the first story and shingles on the second story are separated by a belt course. A concrete foundation supports the building. The windows are six over one double hung wood sash. The entrance has leaded glass and sidelights with a medallion motif. The gabled entry porch is supported by square wooden posts which rest on brick pedestals. The porch has curvilinear brackets and projecting rafters. There is a porte cochere on the west elevation below a sleeping porch with french doors. The carport is a later addition and the sun porches on the southwest comer have been enclosed. The building faces north on the corner of Monmouth Street and South Seventh Street and is in excellent condition.

A contributing small guest house constructed after 1925 is located southeast of the house.

This building was constructed in 1914 by Kersey and Ruth Eldridge. Kersey, a prominent businessperson in Independence, owned the local creamery from 1899 to 1922. The creamery was a very profitable business throughout the northwest. Eldridge came to Oregon in 1897 from Utah and started a creamery in Newberg. In 1899 Eldridge moved to Independence and started another creamery. The creamery was very successful and in connection with the Independence plant he organized a business in the town of Jefferson, Marion County. The plant in Independence had a capacity of 25,000 gallons of milk and made one thousand pounds of butter a day. Eldridge was very civic minded and from 1912 to 1915, he served as mayor. He was a member of the Independent Odd Fellows, the Woodman of the World and the Ancient Order of United Workmen. The Eldridges occupied the residence until they moved to Portland in 1922. J.G. and Lottie McIntosh

National Register of Historic Places Continuation Sheet

Section	number	7	Page	126
Secuon	HUHHDE		, age	

lived in the building during the 1920's. McIntosh was in real estate. The building is on the National Register of Historic Places.

207

ADDRESS:

388 S. 7th Street

CLASSIFICATION:

Secondary:

TAX LOT:

7200

OWNER:

Ruth Yoder

LOT:

388 S. 7th Street

Independence, OR 97351

Pablo and Guadalupe Ramirez

ASSESSOR MAP:

84 28BB

BLOCK:

PLAT:

Patterson's Addition

STYLE: USE:

Bungalow Residential

YEAR BUILT: ALTERATIONS:

Ca. 1920

Moderate

DESCRIPTION: This one and one half story residence is T shaped in plan. It has a gable roof with an intersecting front gable and a gable dormer. The roof is covered with composition shingles. The roof has exposed rafters and brackets on the gable end. Wide weatherboard siding sheaths the exterior. A concrete foundation supports the building.

The windows are one over one double hung wood sash and fixed pane with leaded glass transoms on the front elevation. The front porch posts have been replaced and a wrought iron balustrade added. There is a garage addition and new sliding glass doors on the north elevation. The attached garage has vertical siding, a gable roof and an attached carport. The building faces east on the corner of South Seventh Street and "D" Street and is in fair condition.

The building was occupied in the 1930's by Glen Smith, a Postmaster in Independence.

208

ADDRESS:

362 S. 7th Street

CLASSIFICATION:

Secondary

TAX LOT:

7100

OWNER:

George and Alice Reddell

LOT:

3

688 S. Main Street

Independence, OR 97351

BLOCK:

ASSESSOR MAP:

84 28BB

STYLE:

Bungalow

PLAT:

Patterson's Addition Ca. 1925

USE:

Residential

YEAR BUILT: **ALTERATIONS:**

Minor

National Register of Historic Places Continuation Sheet

Section number ____7 Page ___127

DESCRIPTION: This one story residence is square in plan with additions and has an intersecting hip roof with a front gable which is covered with wood shingles. Narrow weatherboard siding sheaths the exterior. A wooden watertable caps the concrete foundation. The windows are three over one double hung wood sash with a projecting cornice. There is a wide bargeboard with notched ends, exposed rafters and purlins under the front gable. The front door is new. The building faces east on South Seventh Street and is in good condition.

There is a one car garage with weatherboard siding and a gable roof with a flat roof carport in front.

The building was occupied by W.T. House who was the janitor at the Independence Elementary School in the 1940's.

209

ADDRESS:

336 S. 7th Street

CLASSIFICATION:

Primary

TAX LOT:

7000

OWNER:

John and Cheryl Dawson

LOT:

2

APO PSC #1

Box 20332

San Francisco, CA 96230

ASSESSOR MAP:

84 28BB

BLOCK:

Oueen Anne

PLAT: YEAR BUILT: Hill's Town Ca. 1880

STYLE: USE:

Residential

ALTERATIONS:

Moderate

DESCRIPTION: This one story residence is square in plan with additions. It has an intersecting hip and gable roof covered with composition shingles. The eaves are boxed and have a partial return. Board and batten siding sheath the exterior. A concrete block foundation supports the building. The windows are one over one double hung wood sash. There is a rectangular bay window with paired one over one double hung wood sash windows on the front elevation. There is a shed roof addition to the west. The building faces east on South Seventh Street and is in poor condition.

210

ADDRESS:

314 S. 7th Street

CLASSIFICATION:

Secondary

TAX LOT:

6900

OWNER:

Harold Hilderbrand 212 N. Picture Street LOT:

1, 2

National Register of Historic Places Continuation Sheet

Section number _____7

Independence, OR 97351

ASSESSOR MAP:

84 28BB

BLOCK:

PLAT:

Patterson's Addition

STYLE:

Vernacular

YEAR BUILT: **ALTERATIONS:** Ca. 1925

USE:

Residential

Minor

DESCRIPTION: This one and one half story residence is rectangular in plan with additions and has an intersecting gable roof with a projecting gable entry, covered with composition shingles. Narrow weatherboard siding sheaths the exterior. A concrete foundation supports the building. The windows are paired three over one and four over one double hung wood sash and fixed casement. There is a brick chimney with decorative patterns on the front elevation. The building faces east on the corner of South Seventh Street and Monmouth Street and is in good condition.

There is a detached one car garage to the west of the residence. The building is covered with a gable roof and covered with weatherboard siding.

The building was built by Pearl Hedge in 1925. Hedge was a hop farmer who lived at this location until his death around 1940.

211

ADDRESS:

710 Monmouth Street

CLASSIFICATION:

Primary

TAX LOT:

6201

OWNER:

Sheridan Thompson 1930 SE Stone Street LOT:

NA

ASSESSOR MAP:

Corvallis, OR. 97333 84 28 BB

BLOCK:

NA

PLAT:

Henry Hill's DLC #45

STYLE:

Eastlake

YEAR BUILT:

Ca. 1895

USE:

Residential

Moderate

ALTERATIONS:

DESCRIPTION: This one and one half story residence is asymmetrical in plan and has a truncated hip roof with intersecting gables and composition shingles. Wide shiplap siding with cornerboards sheaths the exterior. There is a decorative shingle belt coursing and shingles on the gable ends. A brick foundation supports the building. The windows are one over one double hung wood sash with a projecting cornice. There is a polygonal bay window on the front elevation. The two story porch with turned posts is situated at the corner of intersecting roof forms and is covered with a gable roof. There is a soldier pattern between the sash and watertable. The interior brick chimney has a corbelled chimney pot. Spindlework has been removed from the porch and gable ends and the fenestration altered. The residence faces south on the corner of Monmouth Street and

National Register of Historic Places Continuation Sheet

Section	number	7	Page	129
MELLINIE	HUHBOL			

South Seventh Street and is in good condition.

Early occupants of this building were the Hedges, a well known early Independence family active in the hops industry. Trude Davidson, sister of Pearl Hedge lived in the building for many years.

212

ADDRESS:

234 S. 7th Street

CLASSIFICATION:

Historic Non-

TAX LOT:

6100

OWNER:

Contributing Terry Strand

LOT:

N/A

Robert and Linda Taylor

234 S. 7th Street

Independence, OR 97351

ASSESSOR MAP:

84 28BB

BLOCK:

N/A

PLAT:

Hill's Town

STYLE: USE:

Oueen Anne Residential

YEAR BUILT: **ALTERATIONS:** Ca. 1910

Major

DESCRIPTION: This one and one half story residence is irregular in plan and has an multi-planed roof. Weatherboard siding sheaths the exterior. A concrete block foundation supports the building. The windows are one over one double hung wood sash and fixed pane. There is a shed roof entry porch. Major alterations have been made to the roof and building form; the windows have also been altered. The building faces east on South Seventh Street and is in good condition.

213

ADDRESS:

214 S. 7th Street

CLASSIFICATION:

Primary

TAX LOT:

6000

OWNER:

Timothy and Janet Cardin

LOT:

N/A

214 S. Seventh Street

Independence, OR 97351

BLOCK:

N/A

ASSESSOR MAP: PLAT:

84 28BB

STYLE:

Vernacular

YEAR BUILT:

Henry Hill's DLC #45

Residential

Ca. 1904

USE:

ALTERATIONS:

Moderate

DESCRIPTION: This two story residence has a modified L shaped plan. It has a gable roof with partial return and is covered with composition shingles. Shiplap siding and

National Register of Historic Places Continuation Sheet

Section	number	7	Page	130
3 8 (:) () ()	HUHUGI		, ago	

shingles in the gable end sheath the exterior. A concrete block foundation supports the building. The windows are paired one over one double hung wood sash with a projecting cornice. The rear door is panelled and glazed. The eaves are bracketed and there are stick style details. The shed roof porch has square posts and a solid balustrade. A rectangular bay window appears to have been removed from the north elevation and replaced with windows which have decorative surrounds, c. 1930-1940. The rear addition may have been a separate structure which was moved into place. The building faces east on the corner of South Seventh Street and "C" Street and is in excellent condition.

There is a weatherboard sided two car garage with six over six double hung wood sash windows associated with the structure. The structure is covered with a gable roof.

The building was constructed by the Fergusen family in 1905.

214

ADDRESS:

729 "C" Street

CLASSIFICATION:

Secondary

TAX LOT:

6001

OWNER:

Ronald and Debra Brown

LOT:

NA

729 "C" Street

Independence, OR. 97351

84 28BB

BLOCK:

NA

ASSESSOR MAP: PLAT:

Henry Hill's DLC No. 45

STYLE:

Vernacular

YEAR BUILT:

Ca. 1890

USE:

ALTERATIONS:

Moderate

Residential

DESCRIPTION: This one and one half story residence is rectangular in plan with an extension. There is a gable roof and a catslide roof over the extension. The gable dormers have multi-light pane windows. Narrow shiplap siding sheaths the exterior. A concrete block foundation supports the building. The windows are one over one double hung wood sash capped with a projecting comice. There are six over six double hung wood sash windows on the second floor of the west elevation. The two front doors have unusual glass decoration and projecting comice surrounds. The hip roof porch extends across the front elevation and has square posts supported by a solid balustrade. The dormers and front porch are later additions from the bungalow era. The building faces north on "C" Street and is adjacent to Ash Creek. The building is in excellent condition.

National Register of Historic Places Continuation Sheet

Section number ____7__ Page <u>131</u>

215

ADDRESS:

770 Monmouth Street

CLASSIFICATION:

Historic Non-

TAX LOT:

6200

OWNER:

Contributing Robert Klinskey

LOT:

NA

430 Boyd Lane Monmouth, OR. 97361

NA

ASSESSOR MAP:

84 28BB

BLOCK: STYLE:

Craftsman

PLAT:

Henry Hill's DLC#45 Ca. 1895

USE:

Residential

YEAR BUILT: **ALTERATIONS:**

Major

DESCRIPTION: This two story residence is rectangular in plan with additions. It has a hip roof with wide eaves and composition shingles. Aluminum siding has replaced the original siding. A concrete foundation supports the building. The windows are paired and tripled one over one double hung wood sash. There is a polygonal bay window on the east elevation. Six over six double hung wood sash windows are located in the addition which has wide shiplap siding and a gable roof. The other addition has shiplap siding and a hip roof. The chimney has been altered; french doors and a gabled entrance have been added to the house. The building faces south on Monmouth Street, adjacent to Ash Creek, and is in good condition.

The building was occupied by the Davidson family for many years. The Davidsons were an important local hop farming family. Elmer Barnhart occupied the building in the 1930s. Barnhart was a lawyer in Independence and established his practice in 1926. Prior to is career as a lawyer Barnhart taught school and then did his post graduate work at the University of London. He was elected District Attorney of Polk County in 1930 and 1934 and served as Mayor of Independence from 1946 to 1949.

216

ADDRESS:

765 Monmouth Street

CLASSIFICATION:

Primary

TAX LOT:

7300

OWNER:

Samuel & Hann Zimmerman

Independence, OR 97351

LOT:

7, 8

Jack & Vicki Wrey

P.O. Box 122

ASSESSOR MAP:

84 28BB

BLOCK: STYLE:

Vernacular

PLAT:

Hill's Town Ca. 1904

USE:

Residential

YEAR BUILT: ALTERATIONS:

Moderate

National Register of Historic Places Continuation Sheet

Section	number	7	Page	132

<u>DESCRIPTION</u>: This two story residence is square in plan and has a hip roof with composition shingles. Decorative weatherboard siding sheaths the exterior. A concrete foundation supports the building. The windows are multi-light fixed in a bay. The building has a frieze board with raised panels and brackets at the eaves. The wraparound porch has been enclosed. The building is currently undergoing major renovation. The building faces north on Monmouth Street. There is an alley to the east and Ash Creek to the west.

The building was occupied by the Lewis family around 1913-14. Evon Olson resided in the building in the 1930's.

217

ADDRESS:

770 "D" Street

CLASSIFICATION:

Primary

TAX LOT:

7301

OWNER:

Robert and Laura Archer

LOT:

3-6

770 "D" Street

Independence, OR. 97351

ASSESSOR MAP:

84 28BB

BLOCK:

Stick Style

PLAT:

Patterson's Addition

STYLE:

YEAR BUILT:

Ca. 1890

USE:

Residential

ALTERATIONS:

Minor

DESCRIPTION: This two story building is irregular in plan and has a hip roof with intersecting gables. The gable ends are clad with fishscale shingles and the south gable is embellished with lunette shaped multi-light window. The upper stories are sheathed with wide shiplap siding finished with cornerboards. Concrete blocks support the building. The windows are one over one double hung wood sash and are capped by a projecting window cornices. The front porch extends across the front elevation and is covered by a hip roof with a pedimented gable. Boxed porch posts, on top of a low enclosed porch rail, support the roof. The building was moved to its present location on "D" street ca. 1950. Ash Creek is directly to the west and the building faces south on "D" Street. The residence is in excellent condition.

The building was originally the parsonage for the first Presbyterian Church. The parsonage was moved to its present location in the early 1950's.

218

ADDRESS:

841 Monmouth Street

CLASSIFICATION:

Secondary

TAX LOT:

7400

National Register of Historic Places Continuation Sheet

Section number ____7___ Page __133__

OWNER:

James and Frances Cosgrove

LOT:

1-4

841 Monmouth Street

Independence, OR. 97351

84 28BB

BLOCK:

Bungalow

PLAT:

Patterson's Addition

STYLE: USE:

Residential

YEAR BUILT:

ASSESSOR MAP:

Ca. 1918

ALTERATIONS: Moderate

<u>DESCRIPTION</u>: This one and one half story residence is a modified T shaped in plan. It has an intersecting gable roof with composition shingles. Narrow shiplap siding and shingles in the gable end sheath the exterior. A cast stone foundation supports the building. The windows are wide one over one double hung wood sash and there is a polygonal bay window on the east elevation. There is a recessed porch with a projecting gabled entry supported by plain posts, on the north elevation. An addition has been made to the south elevation. The building faces north on Monmouth Street, about 100 feet from Ash Creek, and is in good condition.

B.F. Swope, an attorney occupied the building from the 1930's to the early 1940's. The building was occupied in the 1940s by Frank Ellis, operator of a Palace Tavern on Main Street.

219

ADDRESS:

867 Monmouth Street

CLASSIFICATION:

Compatible Non-

TAX LOT: 7600

Contributing

OWNER:

Eugene and RoseAnne O'Day

LOT:

8

867 Monmouth Street

Independence, OR 97351

ASSESSOR MAP:

84 28BB

BLOCK:

Vernacular

PLAT:

Hill's Town

STYLE:

YEAR BUILT:

1948

USE:

Residential

ALTERATIONS:

Moderate

GARAGE:

Contributing

DESCRIPTION: This one story residence is rectangular in plan and has a gable roof with composition shingles. Wide weatherboard siding sheaths the exterior. A concrete foundation supports the building. The windows are two over two double hung wood sash and fixed pane. There is brickwork around the projecting gabled front entry. There is a tapered brick chimney. The windows have been altered on the east elevation. The building faces north on Monmouth Street and is in good condition. There is an alley to the east.

There is a contributing shed roof one car garage with vertical board siding located in the alley.

National Register of Historic Places Continuation Sheet

Section number ____7 Page ___134__

220

ADDRESS:

887 Monmouth Street

CLASSIFICATION:

Primary

TAX LOT:

7500

OWNER:

Andrew and Betty Lou

LOT:

6,7,8,

Newberg

887 Monmouth Street Independence, OR. 97351

DI OCV.

•

ASSESSOR MAP:

84 28BB

BLOCK:

Gothic Revival

PLAT: YEAR BUILT:

Patterson's Addition Ca. 1880

STYLE: USE:

Residential

ALTERATIONS:

Moderate

<u>DESCRIPTION</u>: This one and one half story residence is T shaped in plan. It has an intersecting gable roof with a central gable and composition shingles. Narrow shiplap siding with cornerboards and wide bargeboards sheath the exterior. The windows are one over one double hung wood sash with a projecting cornice. There is a wrap around hip roof porch with a decorative frieze, brackets and turned posts. The front porch has been altered and a door replaced with a window in the central gable. The windows on the front facade have been shortened, a polygonal bay window added to the west elevation and shutters added. The building faces north on the corner of Monmouth and South Ninth Street and is in good condition.

There is a carriage house now used as a garage associated with the structure.

The building was constructed by the John E.Davidson family in 1880. Davidson was born in Barron County, Kentucky in 1823 and moved to Oregon from Illinois in 1850. Davidson, along with a partner, have been credited with building the first business house in Independence. After returning from the Cayuse War, Davidson received his medical diploma from Willamette University in 1868. Davidson sold a portion of his Donation Land Claim to Francis and Caroline Patterson in 1881 and Patterson platted Patterson's Addition to Independence in 1881. The building has had many subsequent owners over the years including Alfred Flickinger, 1896-1901; E. M. and Ellis Young, 1901-1908; the Dawes family, 1908-1943; John and Faith Black, 1942-1943; Cecil and Maxine Black, 1943-1953; Elmer Albert Katter, 1953-1960; Ray Strong Jr. 1960-1968; August Pope, 1968-1969; Leslie and Marion Kelly, 1969-1978 and Andrew and Betty Lou Newberg, 1978- present. The building is currently listed on the National Historic Register of Historic Places.

National Register of Historic Places Continuation Sheet

Section number ___7___ Page _135_

221

ADDRESS:

917 Monmouth Street

CLASSIFICATION:

Primary

TAX LOT:

1400

OWNER:

Thomas and Arlett Fischer

LOT:

1,2

917 Monmouth Street

Independence, OR. 97351

ASSESSOR MAP:

84 29AA

BLOCK:

Vernacular

PLAT:

Patterson's Addition Ca. 1900

STYLE: USE:

Commercial/Residential

YEAR BUILT:

ALTERATIONS: Moderate

<u>DESCRIPTION</u>: This one and one half story residence is T shaped in plan with additions and has a multi-gable roof with composition shingles. Composition shingles with cornerboards sheath the exterior. A concrete foundation supports the residence. The windows are paired one over one double hung wood sash and rectangular bay windows on the east and north elevations. The window surrounds have been altered, the siding is new, and a stained glass window has been added. The building faces north on the corner of Monmouth Street and South Ninth Street and is in good condition.

The building was occupied in the 1930s by Bill Berry. Berry was a painter and paper hanger in Independence.

222

ADDRESS:

City Park; 7th and "C" Streets

CLASSIFICATION:

Primary

TAX LOT:

5500: 5501

OWNER:

City of Independence

NA

240 Monmouth Street

LOT:

Independence, OR. 97351

ASSESSOR MAP:

84 28BB

BLOCK: NA

PLAT:

Henry Hill's DLC No. 45

NA

YEAR BUILT:

1896

STYLE: USE: Park

ALTERATIONS:

Minor

DESCRIPTION: The Park encompasses a city block and is located on the Northwest corner of Seventh and "C" Streets. The park is heavily planted with Oak and some fir trees. The northern portion of the park is more open in nature and is the site of the children's play equipment and the location of a earlier gazebo. The park is bordered on the west and north by Ash Creek, the east by Seventh Street and to the south by "C" Street. There is a gravelled parking lot associated with park to the south.

The land for the park was purchased from Mrs. Dorcas Whiting on August 4th, 1896 by

National Register of Historic Places Continuation Sheet

04'		7	Dage	136
Section	number		Page	130

the City. The City originally wanted to purchase the property for \$555.57 on a note dated May 12, 1896, but Mrs. Whiting wanted cash for the property. The city secured a loan for the land in August of the same year and purchased the park site. The park has been a gathering place for the City's residents for many years.

National Register of Historic Places Continuation Sheet

Section number _____7 Page _____137___

223

ADDRESS:

NA

CLASSIFICATION:

Vacant

TAX LOT: LOT:

11900

OWNER:

Elizabeth Richey 487 Monmouth

NA

Independence, Or 97351

BLOCK:

17

ASSESSOR MAP: PLAT:

84 28BA Hill's Town

STYLE:

NA

YEAR BUILT:

NA

USE:

NA

ALTERATIONS:

NA

224

ADDRESS:

383 S. 5th

CLASSIFICATION:

Historic Non-

TAX LOT: 11800

OWNER:

Contributing Edward & Cheryl Carrillo LOT:

5 & 6' on south side

383 Fifth Street

of lot 6

ASSESSOR MAP:

Independence, Or 97351 84 28BA

BLOCK:

PLAT:

Hill's Town

STYLE:

Altered

YEAR BUILT:

Ca. 1890

USE:

Residential

ALTERATIONS:

Major

<u>DESCRIPTION:</u> Located at the NE corner of South 5th & D, this Ca. 1890 T-plan Gothic house was modified by taking off the upper story during the 1940's. The original chimneys and windows have all been removed and replaced. It now has a hip roof with composition shingles and fixed windows containing from 1 to 9 lights. It has very wide eaves and a continuous concrete foundation. There is a shed roofed porch on the west elevation and a bump out to the single car garage on the south elevation. This house is in good condition.

This house has a small mother-in-law house at the NE corner of the lot. was the original garage and has been enlarged and a concrete block chimney added. The windows are double hung sash with 6 lights over six and also stationery 12 light. It has a partial continuous concrete foundation. This house is hidden by large established shrubbery and trees including a very large walnut tree. This house is in good condition.

225

ADDRESS:

467 D Street

CLASSIFICATION:

Primary

TAX LOT:

3300

National Register of Historic Places **Continuation Sheet**

Section number ______ Page ______138__

OWNER:

Pete Kazakoff ET AL

PO Box 5416

Salem, Or 97351

ASSESSOR MAP:

84 28BD

PLAT: YEAR BUILT: Hill's Town Ca. 1887

ALTERATIONS:

Minor

LOT:

E half of 7 & 8

BLOCK: 16

STYLE:

USE:

Vernacular

Residential

DESCRIPTION: This 19th century vernacular T-plan house has intersecting gables with composition roof. The windows are double hung single light. It has a center gable chimney as well as an exterior chimney on the east elevation. It has weatherboard siding. It appears that it has had no alterations and is an excellent example of a building type common to the area. This house was purchased from Henry and Martha Hill who were early pioneers and plotted 2 areas upon which most of downtown Independence is sited. The alterations include the addition of front porch and side porch Enclosed. The house is in good condition.

226

ADDRESS:

489 D. Street

CLASSIFICATION:

Secondary

TAX LOT: 3500

OWNER:

Patricia Miller

489 D Street

Independence, Or 97351

ASSESSOR MAP:

84 28BD

BLOCK:

PLAT:

Hill's Town

STYLE:

Vernacular

W half of 8

YEAR BUILT:

Ca. 1839

USE:

LOT:

Residential

ALTERATIONS:

Minor, window

<u>DESCRIPTION:</u> This is a multi-leveled single gabled house with composition roof and center gable brick chimney. It has double hung sash windows with 3 vertical lights over 1 light in pairs and singles as well as several large fixed windows. It has wide ship-laps siding and a continuous concrete foundation. It appears to have a basement and it has a small gable overhang with arched entry to match the arched screen and front door.

The house is in good condition.

This house has a matching one car garage. There are two very large European Weeping Birch trees in the west right of way.

This house was owned by Chester and Prushia Sloper during the 1940's and he was partner and operated Slope Bros & Cockle Hardware.

National Register of Historic Places Continuation Sheet

Section number _____7 Page ___139__

227

ADDRESS:

435 S 5th

CLASSIFICATION:

Secondary

OWNER:

Garth & Lenore Eliassen

LOT:

TAX LOT:

3400 West half of 7

718 E Jackson Street Monmouth, Or 97361

ASSESSOR MAP:

84 28BD

BLOCK:

16

FLAT: YEAR BUILT: Hill's Town Ca. 1936

STYLE: USE:

Vernacular Residential

ALTERATIONS:

Minor

<u>DESCRIPTION:</u> This is a rectangular house with center gable, has a shingle roof, corbel chimney and featuring round balls at the ends of gables and both entrance porches. It has narrow ship-lap siding with double hung 3 light over one sash windows and one stationary window on the west elevation. There is a continuous concrete foundation. A separate garage is constructed in the same style. The front entrance to the house has a steeply pitched roof with the front door offset to the west side. alteration appears to be a stationary window replacing a south side entrance door. The house is in good condition.

Ross and Leona Oberson who were part owners of a local dairy lived here.

228

ADDRESS:

463 S 5th

CLASSIFICATION:

Secondary

OWNER:

TAX LOT: Ona Weddle LOT:

463 S 5th

Independence, Or 97851

ASSESSOR MAP:

84 28BD

BLOCK:

16

3200

PLAT:

Hill's Town

STYLE:

Craftsman

YEAR BUILT:

Ca. 1930

USE:

Residential

ALTERATIONS:

Minor

<u>DESCRIPTION:</u> This is a single story bungalow with many craftsman details evident on the front porch and eaves. The eaves are very wide. It has a single gable with composition roof and has a replaced chimney. It has double hung single light windows on the west elevation. It has an addition to the east elevation that enclosed the porch. It has a continuous concrete foundation. The house is in good condition.

There is an L-shaped garage with two types of siding, both weather board of different widths.

This is one of the many properties owned by Burris Estes.

National Register of Historic Places Continuation Sheet

Section number _____7 Page __140___

229

ADDRESS:

460 E Street

CLASSIFICATION:

Compatible Non-

Contributing

TAX LOT: LOT:

3000 Part of Lot 5

OWNER:

Mary DeForrest

460 E Street

Independence. Or 97351

ASSESSOR MAP:

84 28BD

BLOCK:

16

PLAT:

Hill's Town

STYLE: USE:

Vernacular Residential

YEAR BUILT: ALTERATIONS:

1947 Windows, aluminum siding

Porch enclosed

<u>DESCRIPTION:</u> This house is rectangular shaped plan with double gables. has composition shingle roof with double brick chimney. It has weatherboard siding covered with aluminum siding in the mid 1970's. original wood shutters and the windows are double hung two over two light with the exception of one replaced with fixed pane. The front porch has been enclosed. It has continuous concrete foundation. There is an attached single car garage. This house was built for Roy Morris. It is in excellent condition.

230

ADDRESS:

. 485 S 5th

CLASSIFICATION:

Non-Compatible

TAX LOT: 3100

Non-Contributing

OWNER:

Simona Landeros

LOT:

485 S 5th

ASSESSOR MAP:

Independence, Or 97351 84 28BD

BLOCK:

PLAT:

Hill's Town

STYLE:

Vernacular

YEAR BUILT:

1970

USE:

Residential

ALTERATIONS:

Minor

<u>DESCRIPTION:</u> This is a one story home with a central gable. The roof is composition shingles and has very wide overhanging eaves on the front and back. There is a shed roof on the south elevation that covers a carport. The windows are large vertical sliding aluminum. The siding is T-111 and the house sits on a continuous concrete foundation. The house is in excellent condition.

231 ADDRESS:

475 & 475 1/2 E Street

National Register of Historic Places Continuation Sheet

Section number ____7 Page __141__

CLASSIFICATION:

Primary

TAX LOT: 6600

OWNER:

John P. Hartline

LOT:

475 South E Street Independence, Or 97351

ASSESSOR MAP:

84 28BD

BLOCK:

PLAT:

Hill's Addition to Hill's Town

STYLE:

Eastlake

YEAR BUILT:

Ca. 1885

USE:

Residential

ALTERATIONS:

Moderate

DESCRIPTION: This house sets on a large quarter of a block corner lot at 5th and E. This asymmetric one and half story house is multi gabled with gable ornaments and composition shingles. The windows are elongated double hung sash with architrave molding. The gables on the north elevation feature round headed windows. There is a bay window on the north elevation with flared walls. There are imbricated shingles, eave brackets, and cannonball panels. The front porch has carved brackets with 2 X 2 frieze and turned posts. The vertical panel front door has unusual flash glass panel. The foundation is brick, which was added in 1984.

The associated brick garage was remodeled recently on the north elevation, and had been used by the Hoffman family to sell flour from their mill as well as fruits and vegetable.

Mr Hoffman was a mining engineer who worked out of state mainly in Alaska. During his frequent absences, Mrs. Hoffman would travel by steamboat to Portland where she remained for the whole opera season. She was a noted record collector and at the time of her death, reportedly had all the opera records available.

She had the first grand piano in Independence. Both Mr and Mrs Hoffman were highly educated.

Mrs. Hoffman was a native plant horticulturist and designed and planted their yard which originally was the entire half block. The perimeter hedge and trees are believed to have been planted by Mrs. Hoffman.

Associated with this property is the Independence-Monmouth Railway Track which ran directly in front of this house on its journey westward from Monmouth, Or. during the early 1900's. The original curbing for this train only exists in this location.

Alterations include brick foundation, shed style dormer of west elevation and enclosed porch on east elevation. The house is currently being restored and is in good condition.

National Register of Historic Places Continuation Sheet

Section number ____7 Page ___142___

232

ADDRESS:

567 S 5th

CLASSIFICATION:

Compatible Non-

Contributing

TAX LOT: LOT:

3400

6

OWNER:

John & Billie Woods

567 S 5th

Independence, Or 97351

ASSESSOR MAP:

84 28BD

BLOCK:

PLAT:

Hill's Addition to Hill's Town

STYLE:

Minimal Tract

YEAR BUILT:

1948

USE:

Residential

ALTERATIONS:

Minor

<u>DESCRIPTION:</u> This residence is in T-plan with an intersecting gable and composition roof. There is an attached single car garage which has been converted into living space and a car port added directly in front of Original garage. The house has a continuous concrete foundation and a variety of aluminum windows both fixed and vertical. The siding is wide weather board. This house is in excellent condition.

This house was built by Charles Stryker as his family residence and is one of four similar houses in this area using recycled cedar lumber from Camp Adair.

233

ADDRESS:

444 F Street

CLASSIFICATION:

Compatible Non-

TAX LOT: 6300

Contributing

LOT: E 66 1/2' of

Esther & Paul Meyer

Lot 5

444 F Street

Independence, Or 97351

BLCCK:

ASSESSOR MAP:

84 28BD

PLAT:

OWNER:

Hill's Addition to Hill's Town

STYLE:

Minimal Tract

YEAR BUILT:

1949

USE:

Residential

ALTERATIONS:

Minor

<u>DESCRIPTION:</u> This one story residence is L-shape in plan. It has a hip roof of composition shingles. The windows are a variety of stationary single hung and one round port hole window. The exterior siding is cedar weatherboard and the foundation is continuous concrete. It has an attached garage on the north elevation. The building faces south on F Street and is in good condition. The two large pine trees are original planting from Mrs. Hoffman. This house was build by Charles Stryker and was sold to Dick

National Register of Historic Places Continuation Sheet

Section r	number	7	Page	143

Taylor who was one of the owners of Taylors Drug Store in downtown Independence. This house is in good condition.

234

PLAT:

ADDRESS:

496 F Street

CLASSIFICATION:

Compatible Non-

TAX LOT: 6400

Contributing

LOT: W 82 Lot 5

OWNER: Ken Larson

496 F Street

Independence, Or 97351

ASSESSOR MAP:

84 28BD

BLOCK:

Hill's Addition to

Hill's Town

Minimal Tract

YEAR BUILT:

1948

STYLE: USE:

Residential

ALTERATIONS:

Moderate, Garage Remodeled

<u>DESCRIPTION:</u> This house sets on the NE corner of 5th & F facing on F Street. It is a one story, L-shaped plan with intersecting gable and roof covered with cedar shakes. It has weatherboard siding with large brick chimney at east elevation. There is a metalbestos chimney also. The attached garage has been enclosed to form a family room. The windows are stationary eight light. It has a continuous concrete foundation. Ken Larson, who owned the Texaco Service Station is the current owner. This is another house built by Charles Stryker and is in excellent condition.

235

ADDRESS:

485 F Street

CLASSIFICATION:

Compatible Non-

TAX LOT: 7400

8

Contributing

LOT:

OWNER:

Dorothy Case

485 F Street

Independence, Or 97351

ASSESSOR MAP:

84 28BD

BLOCK: 7

PLAT:

Hill's Addition to

STYLE: Ranch

Hill's Town

USE:

Residential

YEAR BUILT: ALTERATIONS: .

Minor

Ca. 1950

DESCRIPTION: This ranch style house has a composition shingle roof with single gable with intersecting gable for attached double garage. There are wide eaves, typical of ranch style houses built during the 1950's. standard vertical sliding windows of various sizes and rests on a continuous concrete foundation. It is located at the corner of 5th & F.

National Register of Historic Places Continuation Sheet

			_	144
Castian	number	/	Page	T 4 4
26 CHOH	number		raye	

On the south elevation there are two very large catalpa trees in the right of way which appear to be original landscaping of the previous house, which was destroyed by fire. The house is in good condition.

236

ADDRESS: 635 S 5th

CLASSIFICATION: Historical Non- TAX LOT: 7300

Contributing LOT: 7

OWNER: Russell Chappell

635 S 5th

Independence, Or 97351

ASSESSOR MAP: 84 28BD BLOCK: 7

PLAT: Hill's Addition to

Hill's Town STYLE: Vernacular YEAR BUILT: Ca. 1910 USE: Residential

ALTERATIONS: Moderate

<u>DESCRIPTION:</u> This single gable one story residence has a tile roof without any chimney. The windows are double hung sash one over one light. It has weatherboard siding which has been covered with asbestos shingles. This house has a continuous concrete foundation except under the front porch. This house has a basement. The front porch is hip roofed and has been enclosed and has four 12 light stationary windows. The steps to the porch are concrete. The house is in good condition.

237

ADDRESS: 645 S 5th

CLASSIFICATION: Compatible Non- TAX LOT: 7200

Contributing LOT: 6

OWNER: Stephen Hinsvark

645 S 5th

Independence, Or 97351

ASSESSOR MAP: 84 28BD BLOCK: 7

PLAT: Hill's Addition to

Hill's Town STYLE: Minimal Tract
YEAR BUILT: Ca. 1950 USE: Residential

ALTERATIONS: Added on garage

<u>DESCRIPTION:</u> This house has a central gable with an intersecting gable over the small front porch and an intersecting gable on the north elevation. The roof has wide eaves with simple craftsman style brackets. There is a very large brick chimney on the north elevation. On the south elevation there is an attached single car garage with a flat roof. There are decorative brick planters on the west elevation, and the house is in

National Register of Historic Places Continuation Sheet

Section	number	7	Page	145
SECHULI	HUHHUGI			

good condition.

238

ADDRESS:

687 S 5th

CLASSIFICATION:

Secondary

OWNER:

Rainier Credit Company

TAX LOT: 7100

5

Twila Shirley, Agent

303 S Cascade Avenue

Colorado Springs, Co

ASSESSOR MAP:

84 28BD

BLOCK:

7

PLAT:

Hill's Addition to Hill's Town

STYLE:

LOT:

Bungalow Residential

YEAR BUILT:

1912

USE:

ALTERATIONS:

Minor

<u>DESCRIPTION:</u> This small one story home is believed to be the first bungalow built in Independence. It is rectangular in plan with an intersecting gable roof with composition shingles. It has wide eaves with exposed rafters. The chimney is brick and the windows are fixed pane and casement. The mission style front door features an unusual opening window.

The concrete block foundation has T-111 siding. The back porch has been enclosed to make a utility and storage room. The front brick porch has built-in planters on the sides. This house is in good condition and still has many built-ins and leaded glass doors. It faces west and is located on the NE corner of S 5th & G streets.

Mike & Rosetta Wooley lived in this house for many years. He was a janitor at Henry Hill Grade School, located one block away. Rossetta Wooley was noted for her beautiful flower gardens.

239

ADDRESS:

OWNER:

562 E "G" Street

CLASSIFICATION:

Historical Non-

TAX LOT: 2700

Contributing

Sam & Edith Drexler

562 "G" Street

Independence, Or 97351

ASSESSOR MAP:

84 28BC

BLOCK:

PLAT:

Hill's Addition to Hill's Town

STYLE:

LOT:

Eastlake

5 & 6

YEAR BUILT:

Ca. 1890

USE:

Residential

ALTERATIONS:

Window surrounds, siding covered

by singles. Tympanum at entrance covered

with T-111. Balustrade replaced by 2 X 6 planks

National Register of Historic Places Continuation Sheet

Section	number	7	Page	146

<u>DESCRIPTION:</u> This large story and a half home is in a modified L-plan. It has intersecting gable and a shed roof over the rear extension. The roof is composition singles and there is a central chimney. The original siding has been covered with asbestos siding. The central window surrounds appear to have been altered and all windows are double hung one over one. house has a continuous concrete foundation. This house is in good condition.

This house was moved to its present location after World War II to make room for the current city hall.

John Bohannon, an early owner, was the city's first watchman and City Marshall. He also owned and operated a sash and door factory around the turn of the century.

240

ADDRESS:

568 E "G" Street

CLASSIFICATION:

Historical Non-

Contributing

Dean & Cleo Stevenson

568 "G" Street

Independence, Or 97351

ASSESSOR MAP:

YEAR BUILT:

ALTERATIONS:

84 28BC

PLAT:

OWNER:

Hill's Addition to

Hill's Town

Ca. 1910

Major

STYLE: USE:

TAX LOT:

BLOCK:

Vernacular

2600

7 & 8

Residential

<u>DESCRIPTION:</u> This turn-of-the-century home has a hip roof with composition singles. Although no brackets or other trim details remain other than the very wide eaves, it supports the hallmarks of an Italianate house. The windows are double hung one over one light and has a newer brick chimney. The original weatherboard siding has been covered with aluminum siding and the front porch has been enclosed. It now has windows of four lights in pairs and triples. It has an original garage with weatherboard siding but has a new replacement door. This house is in excellent condition.

Dane Purvine, who was a noted contractor in Independence during the early 1900's and built the Spurling Block on South Main and numerous other historic landmarks, lived in this house.

241

ADDRESS:

684 S 5th

National Register of Historic Places Continuation Sheet

Section number ______ Page __________

CLASSIFICATION:

Historical Non-

TAX LOT: 2500

Contributing

3, 4

OWNER:

Laura Jean Stryker

PO Box 25

Independence, Or 97351

ASSESSOR MAP:

84 28BC

BLOCK:

(Foursquare/Craftsman)

PLAT:

Hill's Addition to Hill's Town

STYLE:

American Basic

YEAR BUILT:

1904

USE:

LOT:

Residential

ALTERATIONS:

Major

<u>DESCRIPTION:</u> This two story house is square in shape with hip roof, composition shingles and small gablet on east and west elevations. second story windows are all original double hung one over one. The ground floor windows have been mostly replaced with stationary windows. It has had cedar shingles added to cover the exterior of the lower floor and the front and side wrap around porches have been enclosed. The cedar shingles on the second floor have been removed to expose the original fish scale shingles. The foundation is concrete block. This residence occupies a prominent position on the northwest corner of 5th and G streets. This house is currently being restored and is in fair condition.

The large maples on the east and south side are believed to be part of the original 5th and side street plantings of maple trees in the early part of the century.

This house was built by Charles Macauley who was a local carpenter. He built the house for his widowed sister Nell Macauley Graves to use as a boarding house. It has remained in the same family since it was built.

242

ADDRESS:

666 S 5th

CLASSIFICATION:

Compatible Non-

2501 TAX LOT:

Contributing

LOT:

OWNER:

Delbert & Shirley Mosier

Independence, Or 97351

666 S 5th

ASSESSOR MAP:

84 28BC

BLOCK:

PLAT:

Hill's Addition to

STYLE:

Ranch

Hill's Town

YEAR BUILT:

Ca. 1975

USE:

Residential

ALTERATIONS: None

DESCRIPTION: This T-plan house has a composition shingle roof with metalbestos chimney in the center. There are a variety of fixed and

National Register of Historic Places Continuation Sheet

Section	number	7	Page	148
Section	HUHHDE		i ago	

vertical sliding aluminum windows. The attached single car garage is on the east elevation. There is a continuous concrete foundation. This house is in excellent condition.

243

ADDRESS:

636 S 5th

CLASSIFICATION:

Historical Non-

TAX LOT:

1400

Contributing Lucy Wallace

LOT:

OWNER:

636 S 5th

Independence, Or 97351

ASSESSOR MAP: PLAT:

84 28BC Hill's Addition to BLOCK:

Hill's Town

STYLE:

Gothic Revival

YEAR BUILT:

Ca. 1905

USE:

Residential

ALTERATIONS:

Major

<u>DESCRIPTION:</u> This house is a T-plan Gothic Revival and is a twin to the house located at 614 S 5th. They were originally owned and built by the same person. It has composition shingle roof with a center gabled corbel brick chimney. The original weatherboard siding has been covered with an asbestos and pressed beet siding. The windows have been replaced with a wide variety of fixed pane aluminum windows. There are three original double sash one over one windows still remaining. There is an over-sized elongated 1 1/2 story single care garage. It has the original weatherboard siding and has six light window in single and pairs. It has concrete block foundation. The condition of this house is fair.

244

ADDRESS:

CLASSIFICATION:

Vacant

TAX LOT:

LOT:

2800

OWNER:

Clarence Irving TR

1555 Kent Street NW

Salem, Or 97304

ASSESSOR MAP:

84 28BC

BLOCK: 16

PLAT:

Hill's Addition to

NA

Hill's Town

STYLE:

NA

YEAR BUILT:

NA

ALTERATIONS:

NA

USE: NA

245

ADDRESS:

555 E "F" Street

National Register of Historic Places Continuation Sheet

Section number ____7_ Page _149___

CLASSIFICATION:

Secondary.

OWNER:

PLAT:

Max & Hazel Taylor

1192 16th Street SE

Salem, Or 97302

ASSESSOR MAP:

84 28BC

Hill's Addition to

Hill's Town

YEAR BUILT: ALTERATIONS:

1915 Minor TAX LOT: 3100

Lot: E part of 7 & 8

BLOCK: 164

STYLE:

USE:

Dutch Colonial

Residential

<u>DESCRIPTION:</u> This is one and a half story home that is symmetrical both front to back and side to side. It has a central gable running front to back with dormers of both the north and south elevations. There is a one story shed roof on the north elevation and matching shed roof forms the porch on the front elevation. The original center brick chimney has been replaced by a metalbetos chimney. It has a concrete block foundation. windows are single hung one over one. Until recently this house was in very poor condition but is currently undergoing renovation.

This is the only Dutch Colonial style house in Independence. It was built by Dane Purvine, a contractor of note in the Independence area (he built the Spurling Building at 114 S Main Street, the Southern addition to the Masonic Lodge at 301 S Main Street and the George Kutch house at 760 S Main; all in the City of Independence National Register District Nomination). When Mr. Purvine built this house it was a cause of consternation in the neighborhood. People felt it was a barn, and therefore fit for animal but not human habitation.

For many years this home was occupied by the Guild family. Mrs. (Lois) Guild was THE LIBRARIAN for the City of Independence for many years. ran a "very tight ship" and took no nonsense from anyone. She loved flowers and had many in their yard, including many specimen plants.

246

ADDRESS:

OWNER:

614 S 5th

CLASSIFICATION:

Secondary

TAX LOT: 2300

Anna L Mallard/Ann Durley LOT:

614 S 5th

Hill's Town

Independence, Or 97351

ASSESSOR MAP: 84 28BC

BLOCK:

FLAT:

ALTERATIONS:

Hill's Addition to

STYLE:

Gothic Revival

YEAR BUILT:

Ca. 1905 Moderate, Shed roof addition

on north elevation

USE:

Residential

National Register of Historic Places Continuation Sheet

Section number ______7 Page _____150___

<u>DESCRIPTION:</u> This one and a half story Gothic Revival features a T-plan with an intersecting gable roof with composition shingle roof. There is a corbelled brick chimney at the west elevation. North and South elevations have single story shed style roofs that make the lower floor rectangular. The windows are double hung one over one with architrave moldings. siding is wide ship-lap with rake and corner boards. There is a water table and the foundation is concrete block. The front porch has a hip roof and small square posts with decorative brackets. There is an associated matching building with gabled roof, ship-lap siding and matching frieze and corner boards located adjacent to the house on the north elevation. house occupies a prominent position at the SW corner of 5th & F and is in excellent condition. There are two large maple trees on the north right of way that appear to be part of an early 20th century planting. This house and the house to the immediate south are identical and once were owned and build by the same person. The house is in excellent condition and a white picket fence has been recently added. It is in keeping with the style and time period of this house and neighborhood. An early resident of this house was the McKinney family and Mr. McKinney was a janitor at Henry Hill Grade School for many years.

247

ADDRESS:

582 E "F" Street

CLASSIFICATION:

Secondary

OWNER:

Austin Cole ET AL

PO Box 737

Dallas, Or 97338

ASSESSOR MAP:

YEAR BUILT:

ALTERATIONS:

PLAT:

84 28BC

Hill's Addition to

Hill'⊆ Town Ca. 1908

LOT:

BLOCK:

TAX LOT: 6400

STYLE: Bungalow Residential

E 1/2 of W 1/2

of 5 & 6

USE: Moderate

<u>DESCRIPTION:</u> This house has an intersecting gable roof has composition shingles and a center gable corbelled brick chimney. The wide eaves are supported by simple brackets. The gables are decorated with fancy butt shingles. The siding is horizontal beadboard. The windows are double hung sash with one over one light. The enclosed porch on the NE elevation has one stationary window and the others are double hung sash. is continuous concrete. This house is in excellent condition.

There is an unattached carport with a matching gable. It is sided with plywood with widely spaced battens.

This house was owned for many years by Elmer and Hazel Addison. The Paul Sterling family also lived here at one time. He was the Southern Pacific

National Register of Historic Places Continuation Sheet

Section	number	7	Page	<u> 151</u>
SECHULL	HUHHUGE		, ago	

agent for the Independence station.

248

ADDRESS:

NA

CLASSIFICATION:

Vacant

OWNER:

TAX LOT:

1800

David Loera

Hill's Town

LOT:

NA

7387 Petty John Road S Salem, Or 97302

BLOCK:

5

ASSESSOR MAP:

84 28BC

Hill's Addition to

STYLE:

NA

YEAR BUILT:

USE:

ALTERATIONS:

NA

NA

249

PLAT:

ADDRESS:

560 E F Street

CLASSIFICATION:

Primary

TAX LOT: 1801

OWNER:

David & Kathleen Stewart

LOT:

560 F Street

East 1/2 of 5 & 6

Independence, Or 97351

ASSESSOR MAP:

84 28BC

BLOCK:

PLAT:

Hill's Addition to

Vernacular

YEAR BUILT:

Hill's Town Ca. 1890

STYLE: USE:

Residential

ALTERATIONS:

Moderate

DESCRIPTION: This one and a half story home has intersecting gables which form an "L" shaped plan. It has a composition shingle roof and a brick chimney in the center of both gables. There are wide overhanging eaves supported by paired decorative brackets. The siding is very wide weatherboard. The windows have architrave molding and are double hung one over one light. On the south elevation there is a bracketed top over paired double sash one over one light windows, with panelling underneath. The hip-roofed front porch has square columns and various wood trim. The house is on a continuous concrete foundation and has a water table. The house is in fair condition. There is an early twentieth century single car garage with no foundation and in poor condition.

250

ADDRESS:

540 E F Street

CLASSIFICATION:

Secondary

TAX LOT:

LOT: Beginning at NW

OWNER: Allan B Posey & AL Stanley & Joan Jones

of Lot 4, E 74',

National Register of Historic Places Continuation Sheet

Section number ___7 Page __152__

520 N Sacre Lane

S 66', W 74', N 74'

Monmouth, Or 97351

to P.O.B.

ASSESSOR MAP:

84 28BC

STYLE:

Vernacular

PLAT:

Hill's Town

BLOCK: USE:

Residential

YEAR BUILT:

Ca. 1925

ALTERATIONS: Minor

DESCRIPTION: This L plan house with composition shingle roof and has intersecting gable on the north elevation and jerkinhead gables at both ends.

The foundation is continuous concrete and there is both a center chimney and an exterior brick chimney. There are eight light stationary window and the siding is shiplap wideboard siding. The house is in good condition.

251

ADDRESS:

586 S 5th

CLASSIFICATION:

Compatible Non-

TAX LOT: 1600

Contributing

LOT:

Part of 4

OWNER:

Vera Johnson

Constance Holm

Robert Meier & R Meier (agent)

14497 Bluegrass Lane N

Sisters, Or 97795

ASSESSOR MAP:

84 28BC

BLOCK:

PLAT:

Hill's Addition to

Hill's Town

STYLE:

Minimal Tract

YEAR BUILT:

1948

USE: Residential

ALTERATIONS: None

DESCRIPTION: This house has a composition shingle roof with central gable and two intersecting gables. There is a single car garage attached on the east elevation. There are a variety of fixed glass and casement windows. The foundation is continuous concrete and a large brick chimney on the west rear elevation. This house was another in a series built by Charles Stryker and is in good condition.

252

ADDRESS:

558 S 5th

CLASSIFICATION:

Secondary

TAX LOT: 1500

OWNER:

Hazel Elda Byers

3

558 S 5th

Independence, Or 97351

ASSESSOR MAP:

84 28BC

BLOCK:

LOT:

National Register of Historic Places Continuation Sheet

Section number $\frac{7}{2}$ Page $\frac{153}{2}$

PLAT:

Hill's Addition to

Hill's Town

STYLE: Modified Craftsman Residential

USE:

TAX LOT:

BLOCK:

1400

YEAR BUILT: ALTERATIONS: Ca. 1908 Moderate on W elevation

including shed addition which adds utility, new

bath, and new rear entrance

<u>DESCRIPTION:</u> This is a two story residence that is rectangular in plan with shed style dormers symmetrical on north and south elevations. It has a composition gabled roof, with two chimneys, the windows are single and paired double hung one over one light with architrave molding. The shed roofed porch has chamfered posts.

This house has been in the same family continuously including the current owner, and it represents four generations of one family.

The house was built by Cyrus Purvine and a Mr. Stansbury. Cyrus was a farmer and this was their townhouse.

There is old shrubbery that appears to be original landscaping. also a matching garage with stationary windows with six lights.

The house faces north and has concrete block foundation.

253

ADDRESS: 536 S 5th

CLASSIFICATION: Secondary

OWNER: Melvin Hoover LOT:

Raymond Carter ET AL, Agent

536 S 5th

Independence, Or 97351

ASSESSOR MAP: 84 28BC

Hill's Addition to PLAT:

Hill's Town STYLE: Vernacular

YEAR BUILT: Ca. 1910 USE: Residential

ALTERATIONS: Minor, Shutters

DESCRIPTION: This is a 1 1/2 story house with a multi-qabled roof with composition shingles. It is rectangular in shape with dormer addition on the north elevation. It has very wide sheltering eaves and jerkinhead gables on the north and east elevations. These gables are also on the east elevation of the single car garage. The windows are double hung, six over one, mostly paired or tripled with architrave moldings. The siding is weatherboard with approximately six inches exposed. It has a long concrete

National Register of Historic Places Continuation Sheet

A strain of Dama 15		
Section number7 Page15	54	

This house is in good condition and is being restored by block foundation. current owners.

The large maple tree appears to be one of a two block series of early plantings on South 5th.

This house was used as the Baptist Church parsonage for approximately 40 years.

254

ADDRESS:

535 E "E" Street

CLASSIFICATION:

Historical Non-

TAX LOT: 1300

Contributing

LOT: W 1/2 Lot 1

OWNER:

Rogelis & Maria Garcia

535 E "E" Street

Independence, Or 97351

ASSESSOR MAP:

84 28BC

BLOCK:

PLAT:

Hill's Addition to

Hill's Town

STYLE: Altered

YEAR BUILT:

Ca. 1920

USE: Residential

ALTERATIONS:

Major

<u>DESCRIPTION:</u> This is a single story T-plan residence that has a shed roof intersecting with the central hip gable. The roof is composition shingles and has a central chimney. The siding is mostly narrow ship-lap but also has used other styles of siding for additions and alterations. The windows are a variety of wood and aluminum and a combination of horizontal, vertical and stationary. It has a continuous concrete and cement block There is a shed attached to the rear of the house that is in foundation. poor condition. Although this house has had numerous additions and alterations it is in good shape.

255

ADDRESS:

512 S 5th

CLASSIFICATION:

Secondary

TAX LOT: 1200

OWNER:

Lois Fischer

LOT: E 1/2 Lot 1

13695 Fishback Road

Monmouth, Or 97361

ASSESSOR MAP:

BLOCK: 15

PLAT:

84 28BC

STYLE:

Vernacular

Hill's Addition to Hill's Town

USE:

YEAR BUILT:

Ca. 1910

Residential

ALTERATIONS:

Minor

<u>DESCRIPTION:</u> This diminutive one story home, sitting on the corner of 5th

National Register of Historic Places Continuation Sheet

Section	number	7	Page	155
Section	HUHHUEL	·	, age	

and E, is a modified T-plan with composition shingles and jerkinhead gables on the north and south elevations and across the front porch. continuous concrete foundation and has had asbestos sheet siding added. The windows are double with three vertical lights over one, either single or paired. The porch features an arch entry and turned columns. It has a matching single car garage with a replaced metal garage door. The house is in fair condition.

W.G. Grant was a well known local contractor who owned this house during the 1930's.

256

ADDRESS:

540 E "E" Street

CLASSIFICATION:

Historical Non-

Contributing

TAX LOT: 400

LOT: Beginning at SW

OWNER:

Maria & Rubin Arismendiz

540 E Street

Independence. Or 97351

corner of Lot 4 running along the alley, N 99', S 99', E 60' to the P.O.B.

ASSESSOR MAP:

84 28BC

BLOCK:

25 Altered

PLAT: YEAR BUILT:

Hill's Town

STYLE: USE:

Residential

ALTERATIONS:

Ca. 1920

Major

<u>DESCRIPTION:</u> This house has been altered significantly over the years. is now a single story house with rectangular gable and composition shingle roof. There is a new brick center chimney. It has been re-sided with undulating asbestos shingle. The windows have been replaced with a variety of aluminum, including double hung one over one light and large aluminum sliding. There is a continuous concrete foundation. On the east elevation there has been a shed addition with T-111 siding. The porch has a gable overhang with ornamental wrought iron railings. The attached one car garage has been enclosed. It is in very good condition.

257

ADDRESS:

490 S 5th

Historical Non-

TAX LOT: 300

CLASSIFICATION:

Contributing

LOT:

4 & S 1/2 of 3

OWNER:

ASA B Robinson ET AL

Steven & Deborah Donaldson, Agent

490 S 5th

Independence, Or 97351

ASSESSOR MAP:

84 28BC

BLOCK:

PLAT:

Hill's Tow

STYLE:

Italianate

National Register of Historic Places Continuation Sheet

Section	number	7	Page	156
OCCHOIL	HUHHOO		. ~9~	

YEAR BUILT: ALTERATIONS: Ca. 1887

Major

USE: Residential

<u>DESCRIPTION:</u> This one story L shaped house has intersecting gables and a composition roof that is truncated in the center. The two center gable chimneys have been replaced by a concrete block chimney on the exterior of the south elevation. A continuous concrete foundation is found on the east elevation. The house faces east and is located on the corner of 5th & F.

Major alterations include a nonconforming garage added to the north elevation, removal of the front porch, removal of bay windows, replacement of all windows with a wide variety of stationary windows, and enclosure of the back porch. There still remains most of the original brackets, the upper fish scale shingles and flash glass in the gable window. This house is in very poor condition.

This house was owned by Thomas Kelley who was a farmer on one of the local hop farms.

258

ADDRESS:

446 S 5th

CLASSIFICATION:

Joseph Raymond Zeyen Jr

TAX LOT: LOT:

OWNER:

200 2, 3

446 S 5th

Primary

Independence, Or 97351

84 28BC

BLOCK:

25

PLAT:

ASSESSOR MAP:

Hill's Town

STYLE: USE:

Queen Anne Vernacular

YEAR BUILT:

1895

Residential

ALTERATIONS: Moderate

<u>DESCRIPTION:</u> This T-plan Queen Anne Vernacular two story residence was built in 1895 for Orville A Kramer. It has intersecting gable roof with composition shingles. The windows include double hung single light sash and stationary. The front center bay window features flash glass and has a shed roof and brackets. There is also flash glass in one of the front In the gables and on the first floor aluminum siding has been added over the original shiplap, but the staggered butt shingles all remain on the second story. There is a partial basement with walls of stones covered on the exterior with tar paper. The front porch has been altered slightly.

The condition of the house is good. Wooden water table caps the foundation. This house is in good condition.

Orville Kramer owned a mens haberdashery and also sold eye glasses and jewelry.

National Register of Historic Places Continuation Sheet

Section number ____7 Page ___157__

259

ADDRESS:

414 S 5th

CLASSIFICATION:

Secondary

OWNER:

PLAT:

Frank & Margaret Ojeda

TAX LOT:

100

414 S 5th

Independence, Or 97351

2000

ASSESSOR MAP:

84 28BC

BLOCK: STYLE:

Craftsman Bungalow

YEAR BUILT:

Ca. 1907

Hill's Town

USE:

Residential

ALTERATIONS: Minor

<u>DESCRIPTION:</u> The composition shingle roof has a center gable with wide eaves and gabled blind dormers and a chimney on the north elevation. It has purlines brackets and barge boards. The siding is alternating ship-lap and beveled. It features a cast stone foundation with the cast stones carried across the east elevation and featured in the porch. The windows are double hung and fixed sash. There is a detached garage built in the same style with a cast stone foundation and siding of alternating shiplap and beveled. There has been a carport added to the front of this garage. Both the house and garage are in good condition. There has been a rear addition.

This house was built by C.A. McLaughin who was a noted hop farmer and president of the First National Bank of Independence, now known as Key Bank. His wife was Lola Fluke and on her death he donated the money to build the Presbyterian Church in her memory.

260

ADDRESS:

530 E "D" Street

CLASSIFICATION:

Historical Non-

TAX LOT:

2500

Contributing

LOT:

Beginning at SW

OWNER:

Tony Zandol

corner of Lot 4

Stephen & Melanie Pfaff, Agent

530 D Street

Independence, Or 97351

ASSESSOR MAP:

84 28BB

BLOCK:

24

PLAT:

Hill's Town

STYLE:

Altered

YEAR BUILT:

Ca. 1920

USE:

Residential

ALTERATIONS:

Major

<u>DESCRIPTION:</u> This is an older one story house that has had major remodeling done. It has a multi-gabled roof with shed addition on its north elevation. It has composition shingles and is decorated with round

National Register of Historic Places Continuation Sheet

Saction	number	7	Page	158_
Secuon	HUHHUEL		I ago	

balls in gable ends. The siding has been covered by narrow boards and batten. There is a wide variety of narrow vertical fixed pane windows in pairs, triplets, and quadruples. It has a concrete block foundation with real brick used to trim to foundation on gabled porch. There is decorative narrow board trim on the porch and a metalbestos chimney on the north replacing an old brick chimney. There is a small gabled addition on the east elevation. This house is in good condition.

This house was at one time owned by A.L. & Ivey B. Thomas who also owned the A.L. Thomas Hardware Store on S Main in downtown Independence.

261

ADDRESS:

OWNER:

516 E "D" Street

CLASSIFICATION:

Non-Compatible

Non-Contributing

Barry Collins ET AL

516 S "D" Street

Independence, Or 97351

ASSESSOR MAP:

84 28BB Hill's Town

PLAT: Ca. 1970

YEAR BUILT:

STYLE:

LOT:

BLOCK:

Ranch

24

Part of Lot 4, SW

corner of Lot 4, E

55', N 66', W 55',

S 66' to P.O.B.

USE: Residential

TAX LOT: 12500

ALTERATIONS: None

DESCRIPTION: This single story house has a composition roof with elevated center section. There is no chimney. It has T-111 siding and has standard aluminum vertical sliding windows, continuous concrete foundation and attached one car garage. The porch has 4 X 4 posts with 2 X 4 used as railings and angular bracing. There is a old large walnut tree in the NE corner of the lot. This home is in good condition.

262

ADDRESS:

362 S 5th

CLASSIFICATION:

Primary

TAX LOT: 2300

Kenneth E Larson OWNER:

Stephen Pfaff, Agent LOT:

530 D Street

Hill's Town

Independence, Or 97351

ASSESSOR MAP:

BLOCK:

PLAT:

84 28BB

STYLE:

Vernacular Farm House

YEAR BUILT:

ALTERATIONS:

Minor

Ca. 1885 USE: Residential

DESCRIPTION: This 1 1/2 story, 19th century vernacular farmhouse is Lshaped in plan with gable with hip roofed wings. It has composition

National Register of Historic Places Continuation Sheet

Section	number	7	Page	159

shingle roof, double hung one over one sash windows with architrave molding and ship-lap siding with rake and corner boards. There are shutters which have been added. The house is in good condition. There is a mother-in-law house attached to a single car garage. The house has a continuous concrete foundation and is in good shape. The garage is in very poor condition. early remodeling enclosed a back entrance to create a pantry.

The landscape includes large deciduous and conifer trees.

This house was owned during the 1890's by F.A. Patterson who earlier had platted Patterson's Addition.

263

ADDRESS:

336 S 5th

CLASSIFICATION:

Historical Non-

TAX LOT: 2200

Contributing

OWNER:

Carmen & Donna Parmenter

LOT:

PO Box 68

Independence, Or 97351

ASSESSOR MAP: PLAT:

84 28BB

BLOCK:

24

YEAR BUILT:

Hill's Town

STYLE:

Altered

Ca. 1925

USE:

Residential

ALTERATIONS:

Major

<u>DESCRIPTION:</u> This is a single story house with a single central qable. The roof is composition shingle and there is a large exterior brick fireplace on the south elevation. The original siding has been replaced with aluminum siding and the windows are all fixed single light in a variety of sizes. The front porch has ornamental wrought iron. There is an elevated continuous concrete foundation. Surrounding the side and back yard is a short wide board picket fence. There is an oversized two car garage with T-111 siding. The house has been so extensively remodeled that it has lost its historic character but is in excellent condition.

8. Statement of Significance	
Certifying official has considered the significance of this property in nationally state	
Applicable National Register Criteria XA BXC D	
Criteria Considerations (Exceptions)	□E □F □G
Areas of Significance (enter categories from instructions) Architecture Agriculture Commerce/Trade	Period of Significance 1869-1904 1905-1940 Significant Dates
	Cultural Affiliation N/A
(Advisory only - Not nominated under B) Significant Person Francis A. Patterson, H. Hirshenberg, William Craven, Henry Hill and J.S. Cooper	Architect/Builder Dane Puryine, Charles Smiley & Arch Sloper, builders Walter D. Pugh & Harold D. Marsh, architects
State significance of property and justify criteria criteria considerati	ione, and areas and periods of significance noted above

e significance of property, and justify criteria, criteria considerations, and areas and periods of significance noted above.

See Continuation Sheet.

National Register of Historic Places Continuation Sheet

Section	number	8	Page	. 1
36 011011	Hullinei		raye	

The town of Independence, located on the west bank of the Willamette River in Polk County, Oregon, was known as the "Hop Capital of the World" from the late 1890's to the 1940's. The Independence Historic District is significant under criterion A for it's association with the hop growing industry which provided the economic base for the development of the community. The district is also significant under criterion C for the numerous extant commercial and residential buildings which date from the primary and secondary historic periods of development. The theme areas which relate to the district are Agriculture and Commerce and Trade. Independence was historically surrounded by thousands of acres of hops, which produced at that time the highest percentage of hops grown in Oregon. The small Willamette Valley community was transformed into a bustling city-like atmosphere during the annual hop harvest. Thousands of people from throughout the state made the journey to the Independence area to work in the hop fields. The hop industry brought more revenue to the town in a shorter period of time than any other crop produced. Much of the growth that occurred in Independence during the primary and secondary periods of development was a direct result of the prosperous hop industry. Independence retains much of it's early character; a majority of buildings date from the 1880's to the 1920's. The high concentration of commercial and residential buildings from the primary and secondary historic periods reflect the vitality of Independence when it was known throughout the United States as the "Hop Capitol of the World."

HISTORIC OVERVIEW

Independence and the surrounding area was originally occupied by the Kalapoonian Indians. The Kalapoonians were semi-nomadic hunters and gatherers who were attracted to the abundant food supply along the fertile shores of the Willamette River. The river also served as a major transportation route for the natives. It was not until the advent of the Euro-Americans that permanent settlement of the area began.

National Register of Historic Places Continuation Sheet

Section	number	8	Page	2
Secuoii	HUHIDE		, ago	

Prior to 1841, the only Euro-Americans to venture into the Independence area were transient trappers and explorers. The 1841 census estimated the total population of the Willamette Valley at approximately 400. The highest concentration of the population was in the Mill Creek and French Prairie area of Marion County.² By 1849 the Territorial Census estimated the population of Polk Co. at 1,174, a substantial growth in an eight year period. Growth in the area occurred due to many factors: the discovery of gold in California, the availability of fertile soil in the Willamette Valley and the promise of a mild climate and the passage of the Donation Land Claim Act of 1850.³ This was the beginning of the great western migration, which brought many settlers into the Willamette Valley.

"NORTH INDEPENDENCE"

Elvin A. Thorp arrived in the Independence area in 1845 and staked a claim north of Ash Creek in June of that year. He platted a small townsite which later became known as "Thorp's Town of Independence" or the "Original Town of Independence". Thorp and his family came to Oregon from Council Bluffs, Iowa by a wagon train lead by his father. The party left the midwest in May 1844 and arrived in the Oregon in 1845. Elvin Thorp staked his claim on land north of the present site of downtown Independence. His land was bordered on the south by Ash Creek and on the east by the Donation Land Claim of C.P. Cook. Thorp staked his claim six months prior to the establishment of Polk County. In June of 1845, Thorp petitioned the United States Government to lay out a small township called Independence. Thorp received the patent for the town in February of 1866. He knew the importance of the town's proximity to the Willamette River as a strategic transportation route for shipping goods up and down the Willamette River. He thus secured a road easement through C.P. Cook's Donation Land Claim so he could access the valuable waterfront and dock space. This helped to promote the town's development.

The town was reportedly named after Independence, Missouri, by an early pioneer, Mrs. Thomas Burbank, who lived several miles to the southwest. Independence, Mo. was not only the starting place for the Oregon Trail but is reported to have been a home to Thorp at one time. He was said to have consented to name the town with the stipulation that the Burbanks move to the town and build a store.⁵ This was a common practice to encourage settlement in a new plat. By the mid-1850's, "Thorp's Town of Independence" or "Old Town" had services such as a sawmill, brick kiln, blacksmith shop, livery stable, a ferry system which ran across the Willamette, a general merchandise store, warehouses and boat docks and a post office (established April 3, 1852).⁶ The small town prospered as a key shipping point of goods and supplies for the California gold rush and was situated in a strategic location for the transportation of goods and produce shipped up and down the Willamette Valley. The town's success ended abruptly after the flood of 1861. A rainy fall and an unusually warm December melted the snow pack in the mountains causing a flood in December of that year, which left the town devastated. The flood destroyed "Thorp's

National Register of Historic Places Continuation Sheet

Section	number	ρ	Page	3
Cochon	HUILIDO		. ~9~	

Town of Independence", inudating the entire area. The residents were apprehensive about rebuilding the town on the original location, thus plans for a new town of Independence started to formulate.

HENRY HILL'S TOWN OF INDEPENDENCE

Henry Hill arrived in the Independence area in 1847. On November 14th of that year, he claimed a one square mile Donation Land Claim south of Ash Creek on the west bank of the Willamette River and opened a log cabin store. Hill subsequently left for the California gold fields only to return within the year to improve on his Donation Land Claim. After the 1861 flood, many residents of the area wanted Hill to plat a new town south of the Thorp's original plat which was on higher, flatter ground. In 1867 Hill platted about 40 acres for a town site which became known as Henry Hill's Town of Independence. Hill promoted the new town by giving away two lots to people who wanted to build homes, two lots each to the Methodist and Presbyterian churches, and a lot to a livery stable.⁷ Hill's town was laid out in a grid; Main Street connected with Thorp's main thoroughfare, Indian Grave Street. From Main Street west, the blocks were laid out from 2nd to 9th streets. From north to south, the streets were lettered from "A" to "I" streets with Monmouth street between "C" and "D" streets. Hill's Town was filed June 3rd, 1878 and was recorded March 17, 1879. By February 26, 1885 Thorp's and Hill's Towns of Independence were incorporated.8 The following decade of the 1880's brought prosperity and growth to the small valley community.

1880's AND 1890'S

A majority of the downtown buildings in Independence were built in the 1880's and 1890's. After Henry Hill officially platted his town of Independence in 1878, the area grew rapidly. Its proximity to the river and its central location in the Willamette Valley established Independence as a central shipping point for goods brought up and down the Willamette River. The population of the town grew from 700 in 1880 to 1,200 in 1890.9 The town became more accessible due to the introduction of the railroad in the early 1880's. The O. and C. Westside Railroad was completed to Corvallis in 1880 and in 1886 the Western Railroad completed a line down Second Street in Independence. A small independent railroad was completed August 26, 1890, connecting the towns of Independence and Monmouth. A ferry system was also completed across the Willamette River August 14, 1885 making the farms on the east side of the Willamette more accessible. 10 There were additional technological advances which occurred during this time that attributed to the town's growth. The city water works was completed in 1890-91, the Telephone and Telegram was introduced in 1892 and electric lights illuminated the town on September 20, 1890. Many of the downtown buildings were constructed during this time period. The Opera House was built in 1888, the Cooper Building in 1889, the Independence Bank in 1889, and the City Hall in 1889. The March 29, 1890 West Shore Magazine featured an article on the prosperous town of Independence stating that "The

National Register of Historic Places Continuation Sheet

Castian	number	8	Dage	4
Section	number		Page	<u> </u>

town, with it's highly cultivated and beautiful surroundings, has long been the center of one of the most productive agricultural districts in Oregon. The farmers from a wide extent of country come to do their trading." The article further states of the small valley community that "Independence, on account of the opportunities for trade, it has long enjoyed, is one of the most opulent of the small towns to be found in the Willamette Valley. It claims a population of about 1,200, and possesses sixteen brick business houses. Its merchants are prosperous, and carry large stocks of goods to meet the demands of the large number of farmers who come to do their trading." In the town grew as a central shipping point of the valley with various shipping companies locating their warehouses and wharves on the waterfront of Independence. The town also had a very active Board of Trade which was organized in the 1880's.

1905 - 1940

The population of Independence remained at 1,200 people from approximately 1890 until 1902. The 1905 Polk's Business Directory lists the population of Independence at 1,800, an increase of 500 people from the 1902 directory. The population remained relatively stable at 1,800 until the Depression of the 1930's drove many people from the area. The increase population ca. 1905 was primarily due to many technological advances and the prosperity of the hop industry. With the introduction of the automobile the emphasis on the railroad and river as means of transportation began to lessen. The first automobile appeared in the Independence in 1907 and it was owned by Dr. Otis Butler. 12 With the introduction of the automobile came the need for a better road system, which was stimulated by Oregon's "Good Road Movement". The process of paving the main streets of Independence began after the turn of the century. By 1912 six streets were paved including Main Street. In 1909 the bridge across Ash Creek, to the north of the downtown area, was widened and a new bridge was built to accommodate the automobile traffic. The Valley and Siletz Railroad was incorporated in 1912. By 1918 the railroad was in operation, further increasing the areas accessibility. The railroad primarily carried timber, hops and passengers. By 1915 the 1909 bridge across Ash Creek was outdated and a new steel bridge was constructed. 13 After WWI, during the 1920's, many new facilities were introduced in the area. During this time the first hospital was opened by George and Martha Knott in 1921; the Independence Elementary School was constructed in 1925; and the Independence City Library was opened in 1929. The new prosperity of Independence was primarily due to the revenue of the hop industry which was the major crop in the area from the turn of the century to the 1940's.

THE HOP INDUSTRY

Independence was known as the "Hop Capital of the World" from the late 1890's to the 1940's. Hops were planted in Polk County in the late 1860's. The climate and soil of the rich river bottom land made the area surrounding Independence ideal for growing hops. Hop production in Polk County, increased in the 1880's and 1890's; by 1893 two

National Register of Historic Places Continuation Sheet

Section	number	8	Page	5
COULT			3-	

thousand acres were planted in hops. Although the rich farmlands of Polk County produced wheat and other grain cereals, by 1889 Polk County was producing more hops than any other county in Oregon.¹⁴ At the turn of the century the farmers in Polk County had organized a Hop Grower's Fire Relief Association to help grower's in the area. The total number of acres planted with hops swelled to 17,500 by the turn of the century. The town of Independence was surrounded by thousands of acres of hops by the early 1900's. Some of the largest hops farms in the world were located in the area. A 1913 article in the Oregonian states that "with in five miles of the city there amounted to 22,000 bales, which at an average weight of 190 pounds to the bale makes a total of 4,275,00 pounds. Taking a total of 22 cents a pound will give a total of \$940,500.00 which will come into the city this year from this one crop. Good hops land can be bought on reasonable terms, so reasonable, in fact, that it is possible to pay for it within a few years. Some yards have paid for themselves in two years, but this is the case only when the market is at its best." 15 The total acres planted with hops in the United States was 43,653 acres in 1915.16 Oregon harvested approximately 20,000 acres of hops that year and The Independence area harvested approximately one fourth of the total Oregon harvest. 17 By 1925 the United States' total hop harvest was on the decline, but Oregon was still harvesting 13,000 acres out of the total 20,350 United States acres. 18 By 1935 Oregon's hop harvested had increased to 26,000 acres out of the total 39,000 acres of hop planted in the United States.¹⁹ The Independence area became the largest hop growing area in Oregon, with hops planted within a five acres radius of the town.

A 1939 promotional brochure on Independence states of the hop industry, "From early spring till the end of September the yards are the scene of intense activity. The hops are trained to grow upon trellises and form a green that is beautiful, romantic and a wonderful testimony to the richness of the soil."20 Thousands of acres of hops were planted surrounding Independence which gave the town a special ambience. The hop plant was a perennial and had a life expectancy of fifteen to twenty-five years. The hops grew on string trellises supported on wooden poles which were historically six to ten feet high. The hop leaves were dark green in color and the buds grew in clusters and were a lighter green. During the winter months the hop yards were groomed and repaired in preparation for the growing season. The hops started to grow in the early spring and were harvested in mid-August to mid-September. The hops historically were picked by hand and put into baskets in the field. They were then transfered into burlap bags and sent to the hop dryers. After the hop was dried, it was baled and sent to market. Later, in the 1940's and 1950's, machines began replacing hand labor, altering earlier harvest practices. During the hop harvest many people from around the state migrated to Independence for seasonal work in. the fields.

National Register of Historic Places Continuation Sheet

Section number _	8	Page	6
------------------	---	------	---

The hop industry transformed the small valley community of Independence in the summer month to an active river town. The population of the town increased 5,000 to 10,000 people in the early part of the twentieth century during the hop picking season. By the 1940's an estimated 25,000 people flocked into the Independence area during the late summer months. 21 The people came from all over Oregon, some returning annually to the area. The town provided the supplies and services for the pickers that came to the area to work in the hop fields which greatly increased the revenue of the town. An article in the 1904 West Side Enterprise Newspaper reported that, "For the past ten days, they (pickers) have been pouring in by team and train loads. All last week along the principle roads centering in Independence were almost continuous procession of teams bearing hoppickers afield and clouds of dust enveloped the much travelled highway. All last week, trains ran behind time because of the unusual number of hoppickers and hoppickers baggage to handle and at many times there was congestion of traffic on Independence streets and at the ferry crossing. As many as sixty-five teams have been counted at one time between Paddock's Store and Wilson's grocery, a space of scarcely a block."22 People came from all over the state in the summer to help with the hops harvest, bringing their families and possessions. The E. Clemens Horst Company was the "largest single hop field in the world" in 1934, planting 500 to 750 acres to hops.²³ The farm was located north of Independence and was later renamed the Green Villa Farms. The Horsts hired as many as 3,000 workers to help at harvest time.²⁴ The larger hop farms such as Horsts had small cabins built for the workers and the farms were transformed into small towns in themselves. Along with the housing facilities the camps often had grocery stores, restuarants, taverns and dance halls. A camp sheriff was also often employed by the farms during the peak seasons to guard against unruly behavior. Recreational activities after long picking days included boxing matches, games, and dances, and the camps were always filled with music. There was also an annual Hop's Festival which was held at the site of the Riverview Park which included the selection of a Hop queen. Many workers brought their families and belongings to the camps. Mothers and their babies were a common sight in the fields and in the camps. The same families often came back year after year to harvest the hops.

The hop pickers increased the annual revenue of Independence substantially and transformed the town into a bustling "city-like" atmosphere. Workers would get paid by tickets; the tickets would be punched according to the quantity of hops they picked each day. These tickets could be used either as exchanged for cash or traded for food or merchandise at the local stores. At the end of the harvest season the merchants would exchange the tickets they collected from the workers for cash from the hop farmers. The hops industry put more money into the economy of Independence than any other crop grown in the area. In the early 1940's a local resident, Dee Taylor(deceased), remembers that the main street was so crowded with people that "you couldn't even walk down the sidewalks, people had to walk in the streets to get somewhere and avoid the throngs that

National Register of Historic Places Continuation Sheet

Section	number	8	Page	7

crowded the sidewalks."²⁵ Taylor's Drug Store, which is still a local gathering place, located on the corner of Monmouth and Main Streets, was open in the peak summer season from 7am to 11pm, seven days a week and had a continual flow of customers throughout the day.

By the late 1940's, after WWII, the hop industry in the Independence area began to dwindle and by the 1950's only a few hop farms were still in operation. The decline of the hop industry in the area was due to a number of reasons. New technology in the production of beer lessened the amount of hops needed in the brewing. Also the competition from foreign markets after the War lead to the decrease in United States hop production. One local resident cited that women were also the cause of the decline of the hop industry. Apparently, the "wartime scene brought a lot of women into the taverns which caused the death of the local industry because the women liked a more mellow taste causing the brewers to use fewer hops and eventually lead to a change in the variety of hops that grew better in the Yakima Valley in Washington." A disease called Downey mildew also caused a problem for the local growers in the 1940's which didn't effect the hop growers in Washington. By 1953 Oregon was only planting 6,800 acres of hops out of 28,000 total U.S. acres compared to the peak season in 1935 in which 26,000 were planted.

ARCHITECTURE

Independence has a blend of commercial and residential buildings which reflect the primary and secondary historic periods. A substantial number of the buildings remain in the city from the primary building phases, especially in the downtown. The commercial buildings are lasting reminders of the wealth and prosperity of the small Willamette Valley farming community. Many of the commercial structures are constructed of masonry from a local brickyard. Some of the downtown buildings that remain intact from the primary historic period are: the first bank building in Independence (211 S. Main Street), the Old Fraternal Hall (194 S. Main Street), the J.S. Cooper Building (206 S. Main Street), the Craven Building (216 S. Main Street), Taylor's Drug Store (296 S. Main Street), the Masonic Lodge (301-319 S. Main Street), the First National Bank of Independence (302 S. Main Street), and the Opera House (268 S. Main Street). Ten out of twenty-three commercial buildings on Main Street date from the primary period and are contributing buildings. Although the first story storefronts of the buildings are usually modified, the buildings retain their historic character through scale, material and detail. The commercial buildings from the secondary historic period are generally more modest concrete or brick building and usually replaced earlier wooden false front buildings. The hop warehouses located at Second and "D" Street are the only extant utilitarian buildings which directly relate to the hop industry in Independence.

National Register of Historic Places Continuation Sheet

Section number8 I	Page	8
-------------------	------	---

The residential buildings in Independence include structures from the primary and secondary historic periods. These buildings reflect the early settlement pattern of the town. The earlier residential buildings in the area were originally on larger tracts of land. As the town grew, property owners began to sell off parcels of their land for people to build on. The result of this growth is a combination of buildings dating from the primary and secondary building period and a variety of architectual styles. Monmouth Street, and S. Main Street, are major arterials of the district and it's residences reflect the prominence of the owners.

Many of the owners of the historic homes throughout the district owned or operated businesses in commercial buildings still extant in downtown Independence. J.S. Cooper, who resided in a prominent Craftsman style home at 224 S. Third Street, owned the J.S. Cooper Building in downtown at 206 S. Main Street. The Bungalow style building at 363 Monmouth Street was occupied by William Craven. Craven owned the Craven Building at 226 S. Main and had a stationary and confectionary store in the building around the turn of the century. E.F. Whiteaker owned a furniture store at 144 S. Main Street and lived in a residence at 363 "C" and at 389 "C" Streets. William Cockle owned Sloper Brothers and Cockle Hardware in downtown and resided at 814 S. Main Street. There are many other noteworthy residences in the district that were associated with the hops industry; Arch Sloper, who resided at 838 S. Main, in a Craftsman style home, was one of the leading hop growers in the area. He designed and patented a variety of hop equipment. S.B. Walker resided at 158 S. Second Street in a Queen Anne style home. He was a hop grower in the area, who held large acreages, and his hop office was located at 174 "C" Street. Walker also owned a furniture store at 154 S. Main Street. The residence at 357 "B" Street was occupied by D.P. Mc Carthy. He operated and owned a hop farm on the east side of the Willamette River. The Hedge family was also very active in the hop industry in Independence and lived at 710 Monmouth Street.

There are many public buildings included in the district that are from the primary and secondary building periods. The churches in the district include the Christian Church, located at 350 "A" Street (1886), the Methodist Church at 330 Monmouth (1874), the First Baptist Church at 112 S. Third Street(1888), and Calvary Presbyterian Church located at 413 "D" Street(1928). The Independence Public School (150 S. 4th Street, 1926) and the Independence Library (311 Monmouth Street, 1929) were built in the secondary historic period and contribute to the overall character of the district.

National Register of Historic Places Continuation Sheet

Section number 8 Page 9

- 2 Ibid., p. 4.
- 3 Ibid., p. 5
- Sidney Newton, <u>Early History of Independence</u>, <u>Oregon</u>, (Independence: Sidney Newton, 1971), p.2.
- 5 <u>History of Polk County</u> (Monmouth, OR: County Historical Society, 1987). p. 17.
- 6 Lewis McArthur, <u>Oregon Geographic Name</u>, (Portland: Oregon Historical Society, OR, 1974), p. 380.
- History of Polk County, p. 17.
- 8 Ibid., p. 18.
- Jane Morrison and Julie Pinger, "City of Independence Historic Resource Inventory," p. 9
- 10 Ibid., p. 9.
- "Independence, Oregon" West Shore Magazine, vol. 16, March 29, 1980, p. 399.
- Sun Enterprise, "History of Independence," Independence City Library, no date.
- 13 · Early History of Independence, p. 112.

Jane Morrison and Julie Pinger, "City of Independence Historic Resource Inventory, 1984-85," (Independence, City of Independence, 1984-85), p.4.)

National Register of Historic Places Continuation Sheet

Section number 8 Page 10

- "Independence, Oregon," West Shore Magazine, p. 399.
- Oregonian, 14 December 1913.
- U.S. Department of Agriculture, Statistical Reporting Services no. 469, Hops by State, 1915-1969 (Washingto D.C., 1971), p. 3.
- 17 Ibid., p. 5.
- 18 Ibid., pp. 3 and 5.
- 19 Ibid, pp. 3 and 5
- 20 "Independence Oregon," Independence Chamber of Commerce brochure, 1939.
- Craig Lockwood, "Hops The Crop that Made Independence Famous," located at Independence Historical Society, no date, p. 17.
- 22 . Ibid., p. 17.
- 23 Ibid., p. 18.
- 24 Ibid., p. 18.
- 25 Ibid., p. 20:
- 26 Ibid., p. 20
- 27 Ibid., p. 20.
- Hops by State, 1915-1969, pp. 3 and 5.

National Register of Historic Places Continuation Sheet

• • • • • • • • • • • • • • • • • • •	1		
Section number9 Page _			
	· · · · · · · · · · · · · · · · · · ·		
		The second secon	

Books, Articles and Manuscripts (cont.)

History of Polk Co.. Polk Co. Historical Society, Monmouth, Or, 1987.

Holmes, Frank. "History, Methods and Costs of Production, and Financing of Pacific Coast Hops." School of Banking, Rutgers University, 1947.

"Independence Oregon." Independence Chamber of Commerce brochure, 1939.

"Independence, Oregon." West Shore Magazine, vol. 16: 399. Portland, Oregon, March 29,1890.

Lockwood, Craig. "Hops- The Crop that Made Independence Famous." Independence Historical Museum, Independence, OR.

McArthur, Lewis. Oregon Geographic Names. Oregon Historical Society: Portland, Oregon, 1974.

McArthur, Scott. "History of Lyons Lodge #29". Unpublished typescript, n.d.

Morrison, Jane and Pinger, Julie. "City of Independence Historic Resource Inventory, 1984-85." City of Independence, 1984-85.

Newton, Sidney. Early History of Independence, Oregon. Independence, Oregon 1971.

Portrait and Biographical Record of Willamette Valley, Oregon. Chapman Publishing Company: Chicago, 1903.

U.S. Department of Agriculture, Statistical Reporting Services no. 469. <u>Hops by State</u>, 1915-1969. Washington, D. C., June 1971.

Newspapers

	Historical Background of Independence Church Read at Anniversarial 10 October 1934.
•	"Independence, Thriving Willamette Valley City Hop Center." 18 December 1934, section 3, p. 16.

National Register of Historic Places Continuation Sheet

Sect	tion number9 Page2
	. "Independence Bank Has 51st Birthday." 2 March 1940, p. 2.
	6 November, 1956 "Old Buildings New Lease on Life." 6 July 1978, p.16.
	Oregon Journal. "Oregon's Annual Hops Harvest." 27 October 1946.
-	Oregon Statesman. "James S. Cooper Passes Beyond." 5 July 1923.
	Oregonian. 14 December 1913.
	Sun Enterprise. "New Library Building and Equipment Ready for Open House This Afternoon." 25 October 1929.
	17 June 1987.
	. Newberg, Betty Lou. "Historic Independence." 3 February 1988, p. 7a.
	27 April 1988, p. 6a.
	Newberg, Betty Lou. "Historic Independence." 1988
	Westside. 2 May 1890.
	National Historic Register Nominations
	Donovan, Sally. "Kirk House." National Register of Historic Places Nomination, March 1986.
	Newberg, Betty Lou and Julie Koler, "Independence National Bank." National Register of Historic Places Nomination, March 15, 1986.
	Newberg, Betty Lou and Julie Koler. "J.A. Wheeler." National Register of Historic Places Nomination, March 14, 1986
	Newberg, Betty Lou and Julie Koler. "Methodist Church." National Register of Historic Places Nomination, March 15,1986.

National Register of Historic Places Continuation Sheet

Section number 9 Page 3

Newberg, Betty Lou. "Kersey C. Eldridge House." National Register of Historic Places Nomination, August 1987.

Newberg, Betty Lou. "The John and Mary Davidson House." National Register of Historic Places Nomination, August 15, 1984.

Photographs

"General View of Independence," West Shore Magazine, no. 13: 616, Portland, OR, August 1887.

Oregon Historical Society Photography Collection, Oregon Historical Society, Portland, OR.

Photography Collection, Independence Historical Museum, Independence, OR.

Photography Collection, Independence Historical Museum, Independence, OR.

Private Collection, Barbara Martin, family photo album, Independence, OR.

Interviews - Independence, OR

January - June 1988

Margret Kelley
Phillis Stuwe
Herb Nelson
Betty Allen
Fay Mort
Jean Ellen Thibeau
Dean Smith
Barbara Smith
Tom Girard
Cliff Hardin
Ken Byers
Leona Gooch
Francis and Georgia Holt
Edria Hagerman

Dean Craven

Gwen Slade

Marvel Lamb Lorene Newton Anna Fisher Art Ward Millie Kelley Barbara Martin Robyn Puccetti Betty Newberg Marg Taylor Bill Nix Llovd Coffman Shirley and Hent Bauersfeld Allen Opplinger Fran and Harold Engbolm John Pfaff Joyce Kirk, St. Paul, Oregon

National Register of Historic Places Continuation Sheet

Section number 9 Page 4

Other

Polk County Assessor's and Surveyor's Office, Polk County Courthouse, Dallas, OR.

Polk County Deeds and Records, Polk County Courthouse, Dallas, OR.

Polk's Oregon and Washington Gazetteer, E.L. Polk and Co., Seattle-Portland, 1886, 1888, 1889-90, 1891-90, 1902, 1903-04, 1905, 1919-20, 1932, 1959.

Sanborn Fire Insurance Maps; 1884, 1888, 1892, 1902, 1913, 1925.

National Register of Historic Places Continuation Sheet

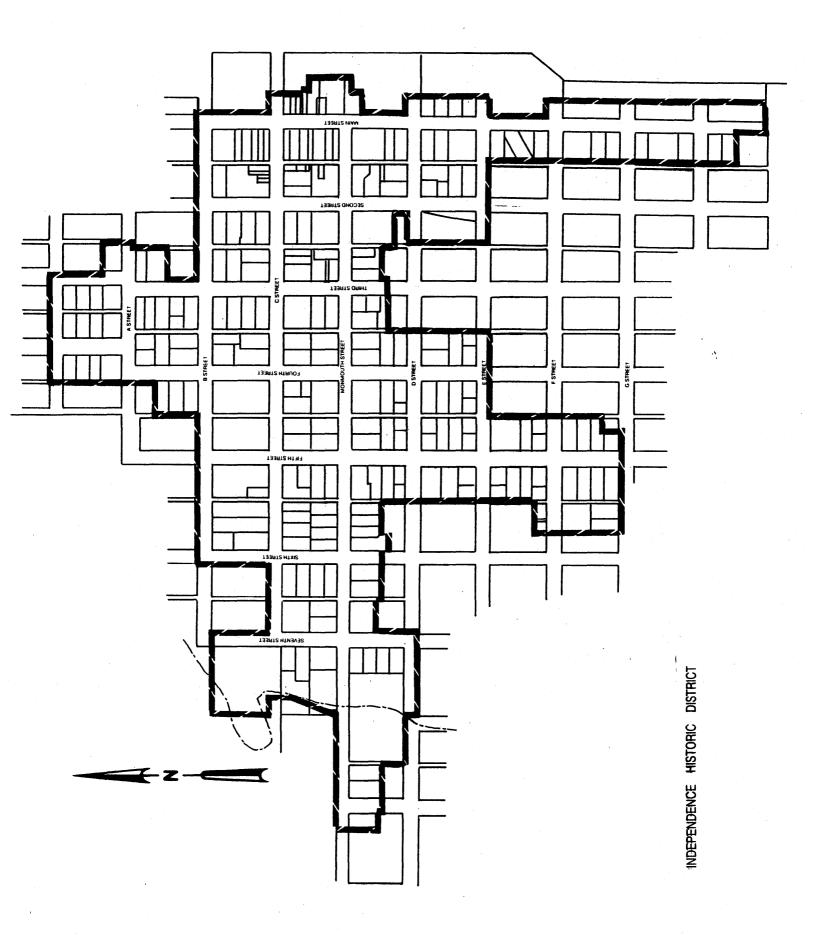
Section	number	10	Page	1
	Hullibel		· ago	

Beginning at the northeast corner of Lot 1, fractional Block 3 of the Henry Hills Original Plat of Independence, Book 12, Page 306, as recorded in the Polk County Deeds and Records, Polk County, Oregon; thence south 76 feet on a line parallel to Main Street; thence east 3 feet on a line parallel to 'C' Street; thence south 13 feet on a line parallel to Main Street; thence east 28 feet on a line parallel to 'C' Street; thence south 18 feet on a line parallel to Main Street; thence east 72 feet on a line parallel to 'C' Street; thence south 233.5 feet on a line parallel to Main Street; thence west 70 feet on a line parallel to Monmouth Street; thence south 48 feet on a line parallel to Main Street; thence west 98 feet on a line parallel to Monmouth Street; thence south 216 feet, thence east 83 feet to the southeast corner of Lot 4, fractional Block 4; thence south to the northeast corner of Lot 1, fractional Block 6; thence west 86 feet to the northwest corner of Lot 1, fractional Block 6; thence south to the southwest corner of Lot 4, fractional Block 6; thence east to the southeast corner of Lot 4, fractional Block 6; thence south 1290 feet on a line parallel to Main Street to a point at the southeast corner of fractional Block 9, Hills Addition to Independence, Book 1, Page 38, 39, Polk County Deeds and Records, Polk County, Oregon; thence west 146 feet on a line parallel to 'I' Street; thence north 114 feet along the west side of Main Street; thence west to the southwest corner of Lot 2, Block 20; thence north to the northwest corner of Lot 1, Block 1; thence west to the northeast corner of Lot 8, Block 2; thence north to the southeast corner of Lot 5, Block 7 of Henry Hills Original Plat of Independence, thence east to the southeast corner of Lot 4, Block 7; thence north 66 feet to the northeast corner of Lot 4, Block 7; thence west to the southeast corner of Lot 6, Block 7; thence north to the northeast corner of Lot 6, Block 7; thence west to the northwest corner of Lot 6, Block 7; thence south 50 feet along the east side of Third Street; thence west to the southwest corner of Lot 3, Block 14; thence south to the northeast corner of Lot 1, Block 3 of Hills Addition to Independence, thence west along the south side of 'E' street to the northeast corner of Lot 8, Block 4; thence south on a line parallel to Fifth Street to the northeast corner of Lot 5, Block 7; thence west on a line parallel to 'G' Street 74 feet; thence south on a line parallel to Fifth Street 66 feet; thence west 463.5 feet on the north side of 'G' Street; thence north on a line parallel to Sixth Street, thence east on a line parallel to 'E' Street 174.5 feet to the northwest corner of Lot 3, Block 5; thence north on a line parallel to Fifth Street to the southwest corner of Lot 2, Block 24;

National Register of Historic Places Continuation Sheet

Section number ____10 Page ___2

thence south 32 feet on a line parallel to Sixth Street; thence west 75 feet on a line parallel to 'D' Street; thence north 32 feet along the east side of Sixth Street; thence west 165 feet on a line parallel to 'D' Street; thence north 20 feet to the northeast corner of Lot 6, Block 1, Pattersons 1st Addition to Independence, Book 13, Page 625, in Polk County Deeds and Records, Polk County, Oregon; thence west to the southwest corner of Lot 7, Block 1; thence south 203 feet along the east side of Seventh Street; thence west to the northwest corner of Lot 8, Block 5; thence north 66 feet to the southwest corner of Lot 5, Block 2; thence west to the southeast corner of Lot 5, Block 3; thence north to the northeast corner of Lot 5, Block 3; thence west 214.5 feet on a line parallel to 'D' Street; thence north 20 feet along the west side of Ninth Street; thence west 74.25 feet on a line parallel to 'D' Street; thence north 198 feet on a line parallel to Ninth Street; thence east 557.75 feet along the north side of Monmouth Street to a point on the west side of Ash Creek; thence north 264 feet along the west side of Ash Creek to a point on the south side of 'C' Street; thence north 66 feet on a line parallel to Seventh Street; thence west 78.2 feet on a line parallel to Monmouth Street; thence north 264 feet on a line parallel to Seventh Street; thence east 378.5 feet on a line parallel to 'B' Street; thence south 264 feet along the east side of Seventh Street; thence east 313.5 feet along the north side of 'C' Street; thence north 330 feet to the southeast corner of Lot 4, Block 30; thence east to the southeast corner of Lot 5, Block 20; thence north to the northeast corner of Lot 7, Block 20; thence east to the northeast corner of Lot 2, Block 20; thence north to the southwest corner of Lot 1, Block 14, Thorps Addition to Independence, Book 12, Page 239, Polk County Deeds and Records, Polk County, Oregon; thence east 492 feet along the north side of Butler Street; thence south to the southwest corner of Lot 7, Block 7; thence east 112 feet to the northeast corner of Lot 8, Block 7; thence south 150.6 feet on a line parallel to Second Street; thence west 32 feet to the northwest corner of Lot 1, Block 10; thence south to the northwest corner of Lot 3, Block 10; thence west 163.5 feet to the northwest corner of Lot 6, Block 10; thence south to the southwest corner of Lot 5, Block 10; thence east along the north side of 'B' Street to the southwest corner of Lot 4, fractional Block 1; thence south along the east side of Main Street to the southwest corner of Lot 4, fractional Block 2; thence east 85 feet along the north side of 'C' Street; thence south 66 feet to the northeast corner of Lot 1, fractional Block 3, and to the point of beginning.



Address and Classification List

				I :
No.	Address	Tax Lot	Map No.	Class.
1	211 S. Main Street	1400	84 28 AB	1
	215 S. Main Street	1500	84 28 AB	3
2	223 S. Main Street	1600	84 28 AB	3
4	227 S. Main Street	1700	84 28 AB	3
5	235 S. Main Street	1800	84 28 AB	1
6	Vacant	1902	84 28 AB	6
7	259 S. Main Street	1903	84 28 AB	4
8	265 S. Main Street	2000	84 28 AB	3
9	289 S. Main Street	2101	84 28 AB	4
10	301-319 S. Main Street	2200	84 28 AB	1
11	413 S. Main Street	200	84 28 AC	3
12	435 S. Main Street	300	84 28 AC	1
13	Vacant	400	84 28 AC	6
14	485 S. Main Street	500	84 28 AC	2
15	Vacant	800	84 28 AC	6
16	Vacant	900	84 28 AC	6
17	Vacant	1000	84 28 AC	6
18	838 S. Main Street	13600	84 28 BD	2
19	814 S. Main Street	13500	84 28 BD	2
20	786 S. Main Street	9300	84 28 BD	2
21	760 S. Main Street	9200	84 28 BD	2
22	115 "G" Street	9000	84 28 BD	4
23	688 S. Main Street	8700	84 28 BD	2
24	644 S. Main Street	8600	84 28 BD	2
25	614 S. Main Street	8500	84 28 BD	1
26	588 S. Main Street	3900	84 28 BD	2
27	564 S. Main Street	3800	84 28 BD	2
28	Vacant	3700	84 28 BD	6
29	510 S. Main Street	3600	84 28 BD	1
30	478 S. Main Street	300	84 28 BD	1
31	434 S. Main Street	200	84 28 BD	2
32	414 S. Main Street	100	84 28 BD	2
33	386 S. Main Street	4300	84 28 BA	2
34	370 S. Main Street	4200	84 28 BA	2
35	302 S. Main Street	3700	84 28 BA	1
36	148 Monmouth Street	2900	84 28 BA	3
37	296 S. Main Street	2800	84 28 BA	1 1
38	284 S. Main Street	2700	84 28 BA	2

				1
No.	Address	Tax Lot	Map No.	Class.
118	16 Log Cabin Street	5700	84 21 CD	2
119	46 Log Cabin Street	5800	84 21 CD	1
120	70 Log Cabin Street	5900	84 21 CD	2
121	92 Log Cabin Street	6000	84 21 CD	2
122	85 Walnut Street	6100	84 21 CD	1
123	71 Walnut Street	6200	84 21 CD	3
124	37 Walnut Street	6300	84 21 CD	3 2 1
125	350 "A" Street	6400	84 21 CD	1
126	357 "A" Street	8900	84 28 BA	2
127	15 S. Fourth Street	9000	84 28 BA	1
128	Vacant	8800	84 28 BA	6
129a	41 S. Fourth Street	8700	84 28 BA	
129b	386 "B" Street	8700	84 28 BA	3 3 2 2
130	358 "B" Street	8600	84 28 BA	2
131	357 "B" Street	9800	84 28 BA	2
132	385 "B" Street	9700	84 28 BA	4
133	388 "C" Street	9600	84 28 BA	5
134	360 "C" Street	9500	84 28 BA	4
135	363 "C" Street	10500	84 28 BA	3
136	389 "C" Street	10400	84 28 BA	3 3
137	386 Monmouth Street	10300	84 28 BA	1
138	Vacant	10200	84 28 BA	6
139	363 Monmouth Street	11200	84 28 BA	2 3
140	389 Monmouth Street	11300	84 28 BA	3
141	365 S. Fourth Street	11100	84 28 BA	1
142	Vacant	11000	84 28 BA	6
143	363 "D" Street	2300	84 28 BD	3
144	389 "D" Street	2400	84 28 BD	2
145	461 S. Fourth Street	2200	84 28 BD	2 3 1 1
146	485 S. Fourth Street	2100	84 28 BD	1
147	368 "E" Street	2000	84 28 BD	1
148	482 S. Fourth Street	2800	84 28 BD	1
149	440 "E" Street	2900	84 28 BD	5
150	458 S. Fourth Street	2700	84 28 BD	3
151	436 S. Fourth Street	2600	84 28 BD	2
152	413 "D" Street	2500	84 28 BD	1 5 3 2 2 2 2 3 3
153	446 "D" Street	11700	84 28 BD	2
154	386 S. Fourth Street	11600	84 28 BD	3
155	364 S. Fourth Street	11500	84 28 BA	
156	411 Monmouth Street	11400	84 28 BA	1

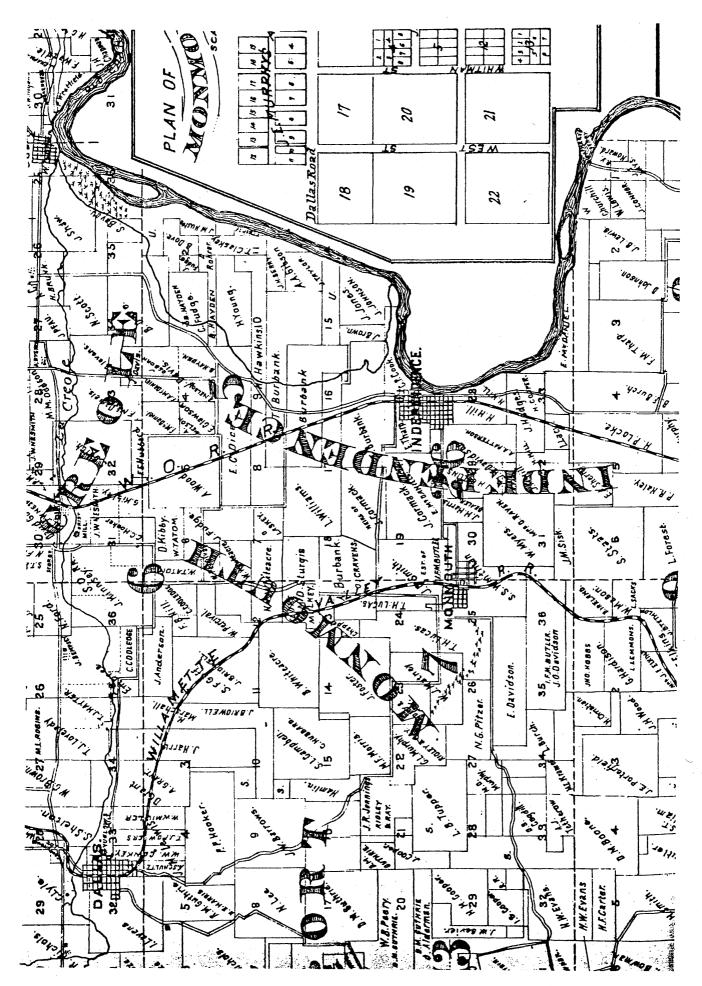
No.	Address	Tax Lot	Map No.	Class.
39	268 S. Main Street	2600	84 28 BA	1
40	250 S. Main Street	2500	84 28 BA	2
41	240 S. Main Street	2400	84 28 BA	2
42	226 S. Main Street	2300	84 28 BA	lī
43	206 S. Main Street	2200	84 28 BA	1
44	194 S. Main Street	1500	84 28 BA	1
45	184 S. Main Street	1400	84 28 BA	1
46	174 S. Main Street	1300	84 28 BA	3
47	154 S. Main Street	1200	84 28 BA	3
48	144 S. Main Street	1100	84 28 BA	3
49	114 S. Main Street	1000	84 28 BA	2
50	109 S. Second Street	2100	84 28 BA	1
51	159 S. Second Street	2000	84 28 BA	3
52	150-158 "C" Street	1600	84 28 BA	2
53	164 "C" Street	1700	84 28 BA	2
54	170 "C" Street	1800	84 28 BA	2
55	174 "C" Street	1900	84 28 BA	
56	155 "C" Street	3601	84 28 BA	3 2
57	165-185 "C" Street	3500	84 28 BA	2
58	269 S. Second Street	3401	84 28 BA	2
59	155 S. "C" Street	3600	84 28 BA	2
60	Vacant	3602	84 28 BA	6
61	283 S. Second Street	3400	84 28 BA	2
62	178 Monmouth Street	3100	84 28 BA	5
63	168 Monmouth Street	3200	84 28 BA	5
64	175 Monmouth Street	4800	84 28 BA	5
65	317-329 S. Second Street	4700	84 28 BA	2
66	150 "D" Street (rear)	4600	84 28 BA	3
67	Vacant	4500	84 28 BA	6
68	150 "D" Street	4400	84 28 BA	3
69	163 "D" Street	700	84 28 BD	4
70	Vacant	800	84 28 BD	6
71	451 S. Second Street	600	84 28 BD	2
72	461 S. Second Street	500	84 28 BD	1
73	489 S. Second Street	400	84 28 BD	2
74	Vacant	900	84 28 BD	6
75	Hop Warehouses	901	84 28 BD	1
76	203 Monmouth Street	4900	84 28 BA	3
77	240 Monmouth Street	5800	84 28 BA	4
78	Vacant	5700	84 28 BA	6

No.	Address	Tax Lot	Map No.	Class
157	410 Monmouth Street	12500	84 28 BA	5
158	230 S. Fourth Street	12300	84 28 BA	2
159	413 "C" Street	12200	84 28 BA	1
160	Vacant	12400	84 28 BA	6
161a	150 S. Fourth Street	13000	84 28 BA	2
161b	150 S. Fourth Street	13100	84 28 BA	5
161c	Vacant	500	84 28 BA	6
162	88 S. Fourth Street	13500	84 28 BA	1
163	66 S. Fourth Street	13400	84 28 BA	2
164	40 S. Fourth Street	13300	84 28 BA	1
165	432 "A" Street	6500	84 21 CD	5
166	46 Walnut Street	6600	84 21 CD	1
167	66 Walnut Street	6700	84 21 CD	3
168	88 Walnut Street	6800	84 21 CD	3
169	465 "C" Street	12900	84 28 BA	1
170	483-485 "C" Street	12800	84 28 BA	3
171	488 Monmouth Street	12700	84 28 BA	3
172	460 Monmouth Street	12600	84 28 BA	3
173	461 Monmouth Street	12000	84 28 BA	1
174	487 Monmouth Street	12100	84 28 BA	3
175	545 Monmouth Street	2100	84 28 BB	2
176	520-530 Monmouth Street	1300	84 28 BB	5
177	260 S. Fifth Street	1200	84 28 BB	2
178	240 S. Fifth Street	1100	84 28 BB	2
179	210 S. Fifth Street	1101	84 28 BB	4
180	544 "C" Street	600	84 28 BB	2
181	558 "C" Street	700	84 28 BB	1
182	576 "C" Street	800	84 28 BB	3
183	115 S. Sixth Street	900	84 28 BB	2
184	592 "C" Street	1000	84 28 BB	4
185	555 "C" Street	2000	84 28 BB	4
186	565 "C" Street	1900	84 28 BB	4
187	589 "C" Street	1801	84 28 BB	4
188	593 "C" Street	1800	84 28 BB	2
189	590 Monmouth Street	1700	84 28 BB	4
190	580 Monmouth Street	1600	84 28 BB	4
191	570 Monmouth Street	1500	84 28 BB	4
192	560 Monmouth Street	1400	84 28 BB	4
193	555 Monmouth Street	3200	84 28 BB	1
194	565 Monmouth Street	3100	84 28 BB	4

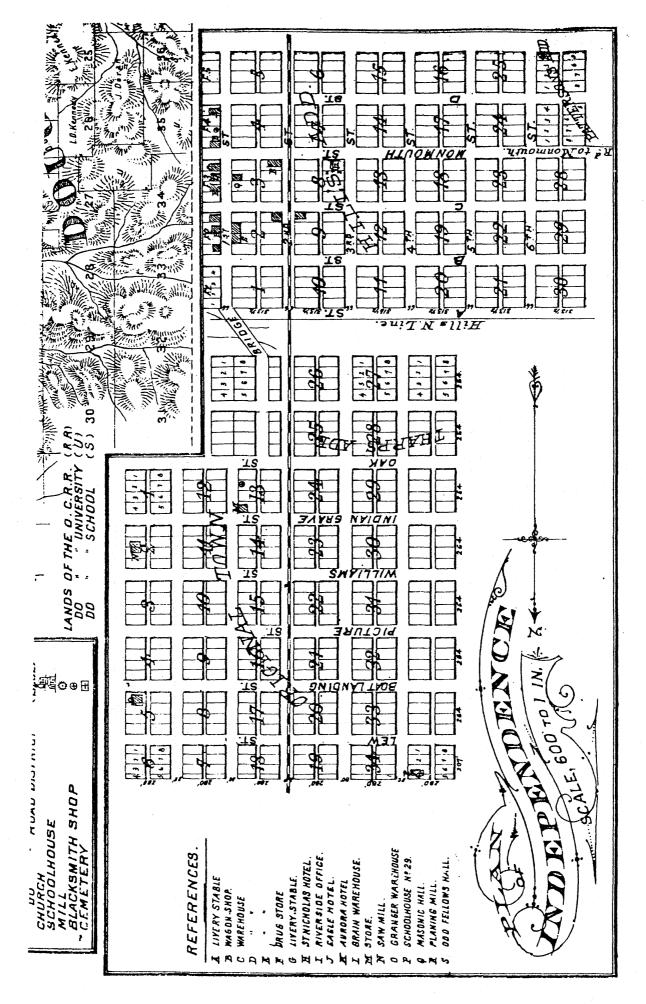
No.	Address	Tax Lot	Map No.	Class.
79	216 S. Second Street	5600	84 28 BA	4
80	Vacant	6700	84 28 BA	6
81	158 S. Second Street	6600	84 28 BA	1
82	Vacant	6500	84 28 BA	6
83	116 S. Second Street	6400	84 28 BA	1
84a	261 "B" Street	7100	84 28 BA	4
84b	111 S. Third Street	7100	84 28 BA	2
85	135 S. Third Street	7000	84 28 BA	3
86	284 "C" Street	6900	84 28 BA	3
87	264 "C" Street	6800	84 28 BA	2
88	255 "C" Street	6300	84 28 BA	1
89	263-269 "C" Street	6200	84 28 BA	3
90	287 "C" Street	6100	84 28 BA	3
91	265 S. Third Street	6002	84 28 BA	4
92	Vacant	6000	84 28 BA	6
93	260-290 Monmouth Street	6001	84 28 BA	5
94	256 Monmouth Street	5900	84 28 BA	2
95	261 Monmouth Street	5400	84 28 BA	3
96	275 Monmouth Street	5501	84 28 BA	1
97	285 Monmouth Street	5500	84 28 BA	2
98	360 S. Third Street	10800	84 28 BA	2
99	340 S. Third Street	10600	84 28 BA	1
100	311 Monmouth Street	10601	84 28 BA	2
101	341 Monmouth Street	10700	84 28 BA	5
102	330 Monmouth Street	10102	84 28 BA	1
103	260 S. Third Street	10000	84 28 BA	2
104	224 S. Third Street	9900	84 28 BA	2
105	190 S. Third Street	9400	84 28 BA	1
106	160 S. Third Street	9300	84 28 BA	4
107	138 S. Third Street	9200	84 28 BA	1
108	112 S. Third Street	9100	84 28 BA	
109	86 S. Third Street	8500	84 28 BA	2
110	62 S. Third Street	8400	84 28 BA	1
111	364 1/2 "B" Street	8300	84 28 BA	4
112	32 S. Third Street	8200	84 28 BA	2
113	24 S. Third Street	8100	84 28 BA	1 2
114	16 S. Third Street	8000	84 28 BA	2
115	41 S. Third Street	7800	84 28 BA	2
116	289 "A" Street	7900	84 28 BA	2
117	15 Log Cabin Street	3800	84 21 CD	1

			l'	1
No.	Address	Tax Lot	Map No.	Class.
195	581 Monmouth Street	3000	84 28 BB	2
196	593 Monmouth Street	2900	84 28 BB	2
197	615 Monmouth Street	6300	84 28 BB	1
198	645 Monmouth Street	6301	84 28 BB	5
199	286 S. Sixth Street	3600	84 28 BB	2
200	266 S. Sixth Street	3500	84 28 BB	2
201	244 S. Sixth Street	3400	84 28 BB	2
202	212 S. Sixth Street	3300	84 28 BB	2
203	669 "C" Street	3900	84 28 BB	4
204	686 Monmouth Street	3800	84 28 BB	3
205	660 Monmouth Street	3700	84 28 BB	3 2
206	675 Monmouth Street	6800	84 28 BB	
207	388 S. Seventh Street	7200	84 28 BB	2
208	362 S. Seventh Street	7100	84 28 BB	2
209	336 S. Seventh Street	7000	84 28 BB	1
210	314 S. Seventh Street	6900	84 28 BB	2
211	710 Monmouth Street	6201	84 28 BB	1
212	234 S. Seventh Street	6100	84 28 BB	3
213	214 S. Seventh Street	6000	84 28 BB	1
214	729 "C" Street	6001	84 28 BB	2
215	770 Monmouth Street	6200	84 28 BB	3
216	765 Monmouth Street	7300	84 28 BB	1
217	770 "D" Street	7301	84 28 BB	1
218	841 Monmouth Street	7400	84 28 BB	2
219	867 Monmouth Street	7600	84 28 BB	4
220	887 Monmouth Street	7500	84 28 BB	1
221	917 Monmouth Street	1400	84 29 AA	. 1
222	Pioneer Park - 7th and "C"	5500, 5501	84 28 BB	1

No.	Address	Tax Lot	Map No.	Class
223	Vacant	11900	84 28 BA	6
224	383 S. Fifth Street	11800	84 28 BA	3
225	467 "D" Street	3300	84 28 BD	1
226	489 "D" Street	3500	84 28 BD	2
227	435 S. Fifth Street	3400	84 28 BD	2
228	463 S. Fifth Street	3200	84 28 BD	. 2
229	460 "E" Street	3000	84 28 BD	4
230	485 S. Fifth Street	3100	84 28 BD	5
231	475 "E" Street	6600	84 28 BD	1
232	567 S. Fifth Street	6500	84 28 BD	4
233	444 "F" Street	6300	84 28 BD	4
234	496 "F" Street	6400	84 28 BD	4
235	485 "F" Street	7400	84 28 BD	4
236	635 S. Fifth Street	7300	84 28 BD	3
237	645 S. Fifth Street	7200	84 28 BD	4
238	687 S. Fifth Street	7100	84 28 BD	2
239	562 "G" Street	2700	84 28 BC	3
240	568 "G" Street	2600	84 28 BC	3
241	684 S. Fifth Street	2500	84 28 BC	3
242	666 S. Fifth Street	2501	84 28 BC	4
243	636 S. Fifth Street	2400	84 28 BC	3
244	Vacant	1.00	84 28 BC	6
245	555 "F" Street	3100	84 28 BC	2
246	614 S. Fifth Street	2300	84 28 BC	2
247	582 "F" Street	1900	84 28 BC	2
248	Vacant	1800	84 28 BC	6
249	560 "F" Street	1801	84 28 BC	1
250	540 "F" Street	1700	84 28 BC	2
251	586 S. Fifth Street	1600	84 28 BC	4
252	558 S. Fifth Street	1500	84 28 BC	2
253	536 S. Fifth Street	1400	84 28 BC	2
254	535 "E" Street	1300	84 28 BC	3
255	512 S. Fifth Street	1200	84 28 BC	Ž
256	540 "E" Street	400	84 28 BC	3
257	490 S. Fifth Street	300	84 28 BC	3
258	446 S. Fifth Street	200	84 28 BC	1
259	414 S. Fifth Street	100	84 28 BC	2
260	530 "D" Street	2500	84 28 BB	3
261	516 "D" Street	2600	84 28 BB	5
262	362 S. Fifth Street	2300	84 28 BB	1
263	336 S. Fifth Street	2200	84 28 BB	3



H. Ogilbe, 1882 ಶ Historic Map of Polk County, published by H.



T. H. Ogilbe, 1882. જ . H. Historic Map of Polk County, published by

Independence Plats - 1850 through 1890.

