Form No. 10-300 (Rev. 10-74)

PH0692379

UNITED STATES DEPARTMENT OF THE INTERIOR NATIONAL PARK SERVICE

NATIONAL REGISTER OF HISTORIC PLACES INVENTORY -- NOMINATION FORM

D	A	ΓA	SI	Ef	1999 1997 1997

FOR NPS USE ONLY

RECEIVED JUN 2 1 1976

DATE ENTERED SEP 3 0 1976

NAME				
HISTORIC				
Tonnachau Mour	ntain			
AND/OR COMMON				<u></u>
LOCATION	J	<u></u>	· ······	
STREET & NUMBER				
			NOT FOR PUBLICATION	
CITY, TOWN			CONGRESSIONAL DISTR	ICT
Tras Moen		VICINITY OF	COUNTY	CODE
TTPI			Pruk District	CODE
CLASSIFIC	ATION			
CATEGORY	OWNERSHIP	STATUS	PRES	ENT USE
DISTRICT	PUBLIC	OCCUPIED	AGRICULTURE	MUSEUM
BUILDING(S)			COMMERCIAL	PARK
STRUCTURE	BOTH	WORK IN PROGRESS	EDUCATIONAL	PRIVATE RESIDE
X_SITE	PUBLIC ACQUISITION	ACCESSIBLE	ENTERTAINMENT	RELIGIOUS
OBJECT	IN PROCESS	YES: RESTRICTED	GOVERNMENT	SCIENTIFIC
	BEING CONSIDERED	XYES: UNRESTRICTED	INDUSTRIAL	TRANSPORTATIO
		NO	MILITARY	X OTHER: Visiting
NAME Present] STREET & NUMBER	Ly under litigation am	ong several narties.	e	
Presentl	y under litigation am	ong several narties.	STATE	
Present] STREET & NUMBER CITY, TOWN		VICINITY OF		
Present] STREET & NUMBER CITY, TOWN	y under litigation and 	VICINITY OF		
Present STREET & NUMBER CITY, TOWN LOCATION COURTHOUSE,	N OF LEGAL DESCR	VICINITY OF		
Present1 STREET & NUMBER CITY, TOWN	N OF LEGAL DESCR	VICINITY OF	STATE	
Present STREET & NUMBER CITY, TOWN LOCATION COURTHOUSE,	N OF LEGAL DESCR	VICINITY OF IPTION tly Not In Existence	STATE	
Present! STREET & NUMBER CITY, TOWN LOCATION COURTHOUSE, REGISTRY OF DEEDS,	N OF LEGAL DESCR	VICINITY OF IPTION tly Not In Existence	STATE	
Present. STREET & NUMBER CITY, TOWN LOCATION COURTHOUSE, REGISTRY OF DEEDS, STREET & NUMBER CITY, TOWN	N OF LEGAL DESCR	VICINITY OF IPTION tly Not In Existence Land Commission, Tru	STATE	
Present1 STREET & NUMBER CITY, TOWN LOCATION COURTHOUSE, REGISTRY OF DEEDS, STREET & NUMBER CITY, TOWN REPRESEN	N OF LEGAL DESCR	VICINITY OF IPTION tly Not In Existence Land Commission, Tru	STATE	
Present. STREET & NUMBER CITY, TOWN LOCATION COURTHOUSE, REGISTRY OF DEEDS, STREET & NUMBER CITY, TOWN	N OF LEGAL DESCR Agency Consulted: 1 NTATION IN EXIST	VICINITY OF IPTION tly Not In Existence Land Commission, Tru	STATE	
Present1 STREET & NUMBER CITY, TOWN LOCATION COURTHOUSE, REGISTRY OF DEEDS, STREET & NUMBER CITY, TOWN REPRESEN TITLE DATE	NOF LEGAL DESCR Agency Consulted: 1 NTATION IN EXIST Preser	VICINITY OF IPTION tly Not In Existence Land Commission, Tru ING SURVEYS ntly Not In Existence	STATE	
Present1 STREET & NUMBER CITY, TOWN LOCATION COURTHOUSE, REGISTRY OF DEEDS, STREET & NUMBER CITY, TOWN REPRESEN TITLE DATE Agencie DEPOSITORY FOR	NOF LEGAL DESCR Agency Consulted: 1 NTATION IN EXIST Presen es Consulted:	VICINITY OF IPTION tly Not In Existence Land Commission, Tru ING SURVEYS atly Not In Existence FEDERALS	STATE	
Present1 STREET & NUMBER CITY, TOWN LOCATION COURTHOUSE, REGISTRY OF DEEDS, STREET & NUMBER CITY, TOWN REPRESEN TITLE DATE Agencie	NOF LEGAL DESCR Agency Consulted: 1 NTATION IN EXIST Preser	VICINITY OF IPTION tly Not In Existence Land Commission, Tru ING SURVEYS atly Not In Existence FEDERALS	STATE	

7 DESCRIPTION

CONDITION	С	0	Ν	D	IT	1	0	Ν	
-----------	---	---	---	---	----	---	---	---	--

___DETERIORATED

XUNEXPOSED

RUINS

ZUNALTERED

___ALTERED

CHECK ONE

---EXCELLENT ---GOOD ---FAIR

DESCRIBE THE PRESENT AND ORIGINAL (IF KNOWN) PHYSICAL APPEARANCE

Tonnachau raisingto 1,100' above sea level on the North end of Moen Island is a familiar landmark as it bids welcome to the new arrivals and farewell to the departing. It is crowned by an impressive rock which seems partly cantilevered.

The mountain top is the legendary home of Souwooniiras and his father. Souwooniiras was the youngest of six brothers who became the first chiefs of Truk. Name of the village derives from Souwooni-iras.

8 SIGNIFICANCE

PERIOD	AR	EAS OF SIGNIFICANCE CH	ECK AND JUSTIFY BELOW	
PREHISTORIC	ARCHEOLOGY-PREHISTORIC	COMMUNITY PLANNING	LANDSCAPE ARCHITECTURE	RELIGION
1400-1499	XARCHEOLOGY-HISTORIC	CONSERVATION	LAW	SCIENCE
1500-1599	AGRICULTURE	ECONOMICS	LITERATURE	SCULPTURE
1600-1699	ARCHITECTURE	EDUCATION	MILITARY	SOCIAL/HUMANITARIAN
1700-1799	ART	ENGINEERING	MUSIC	THEATER
1800-1899	COMMERCE	EXPLORATION/SETTLEMENT	PHILOSOPHY	TRANSPORTATION
1900-	COMMUNICATIONS	INDUSTRY	POLITICS/GOVERNMENT	OTHER (SPECIFY)
Unknown				
	COMMERCE	EXPLORATION/SETTLEMENT	PHILOSOPHY	TRANSPORTATION

SPECIFIC DATES

BUILDER/ARCHITECT

STATEMENT OF SIGNIFICANCE

Legendary sites often prove to yield historic remains when properly explored and excavated.

9 MAJOR BIBLIOGRAPHICAL REFERENCES


Not Known

ACREAGE OF NOMINATED PROPER UTM REFERENCES	TY Undetermined			
OTM REFERENCES				
A 5 6 37 3 5 2 0 ZONE EASTING C 1	8124418101 NORTHING	B L L L ZONE EAS	TING NORTHI	NG
VERBAL BOUNDARY DESCR	PTION			
Not Applicable			an an tait.	
		•		•
LIST ALL STATES AND	COUNTIES FOR PROPER	TIES OVERLAPPING S	TATE OR COUNTY BOUN	DARIES
STATE	CODE	COUNTY		CODE
STATE	CODE	COUNTY		CODE
11 FORM PREPARED NAME / TITLE Tibor J. Haring, Dist. ORGANIZATION GOV. of T.T.P.T.	Technical	. Advisor, Truk I Commit	DATE	Preservatio
NAME/TITLE Tibor J. Haring, Dist. ORGANIZATION GOV. of T.T.P.T.	Technical		DATE 6/11/75 / A	
NAME/TITLE Tibor J. Haring, Dist. ORGANIZATION Gov. of T.T.P.T. STREET & NUMBER P.O. Box 189	Technical		DATE 6/11/75 / A TELEPHONE	
NAME/TITLE Tibor J. Haring, Dist: ORGANIZATION Gov. of T.T.P.T. STREET & NUMBER P.O. Box 189 CITY OR TOWN	Technical		DATE 6/11/75 / A	
NAME/TITLE Tibor J. Haring, Dist. ORGANIZATION Gov. of T.T.P.T. STREET & NUMBER P.O. Box 189	rict Planner	Commit	DATE <u>6/11/75 / A</u> TELEPHONE STATE T.T.P.I.	pril 13, 197
NAME/TITLE Tibor J. Haring, Dist: ORGANIZATION Gov. of T.T.P.T. STREET & NUMBER P.O. Box 189 CITY OR TOWN Moen, Truk 12 STATE HISTORIC	rict Planner	Commit	DATE <u>6/11/75</u> / A TELEPHONE STATE T.T.P.I. ERTIFICATION HIN THE STATE IS:	pril 13, 197
NAME/TITLE Tibor J. Haring, Dist: ORGANIZATION Gov. of T.T.P.T. STREET & NUMBER P.O. Box 189 CITY OR TOWN Moen, Truk 12 STATE HISTORIC	PRESERVATIC	Commit	DATE 6/11/75 / A TELEPHONE STATE T.T.P.T. ERTIFICATION	pril 13, 197
NAME / TITLE Tibor J. Haring, Dist: ORGANIZATION Gov. of T.T.P.T. STREET & NUMBER P.O. Box 189 CITY OR TOWN Moen, Truk 12 STATE HISTORIC I THE EVALL NATIONAL As the designated State Historic Pr	PRESERVATIC JATED SIGNIFICANCE O STA eservation Officer for the	Commit	DATE 6/11/75 / A TELEPHONE STATE T.T.P.T. ERTIFICATION HIN THE STATE IS: LOCAL X Trul vation Act of 1966 (Publi	pril 13, 197 N c District c Law 89-665), 1
NAME/TITLE Tibor J. Haring, Dist: ORGANIZATION Gov. of T.T.P.T. STREET & NUMBER P.O. Box 189 CITY OR TOWN Moen, Truk 12 STATE HISTORIC I THE EVALL NATIONAL	rict Planner PRESERVATIC JATED SIGNIFICANCE O STA eservation Officer for the inclusion in the National	Commit DN OFFICER C F THIS PROPERTY WIT TE National Historic Preser Register and certify tha	DATE 6/11/75 / A TELEPHONE STATE T.T.P.T. ERTIFICATION HIN THE STATE IS: LOCAL X Trul vation Act of 1966 (Publi	pril 13, 197 N c District c Law 89-665), 1
NAME / TITLE Tibor J. Haring, Dist; ORGANIZATION Gov. of T.T.P.T. STREET & NUMBER P.O. Box 189 CITY OR TOWN Moen, Truk 12 STATE HISTORIC I THE EVALL NATIONAL As the designated State Historic Pr hereby nominate this property for criteria and procedures set forth by	PRESERVATIC JATED SIGNIFICANCE O STA eservation Officer for the inclusion in the National the National Park Service	Commit DN OFFICER C F THIS PROPERTY WIT TE National Historic Preser Register and certify that e.	DATE 6/11/75 / A TELEPHONE STATE T.T.P.T. ERTIFICATION HIN THE STATE IS: LOCAL X Trul vation Act of 1966 (Publi	pril 13, 197 N c District c Law 89-665), 1
NAME / TITLE Tibor J. Haring, Dist: ORGANIZATION Gov. of T.T.P.T. STREET & NUMBER P.O. Box 189 CITY OR TOWN Moen, Truk 2 STATE HISTORIC I THE EVALL NATIONAL As the designated State Historic Pr hereby nominate this property for criteria and procedures set forth by STATE HISTORIC PRESERVATION OFF	PRESERVATIC PRESERVATIC JATED SIGNIFICANCE O STA eservation Officer for the inclusion in the National the National Park Service FICER SIGNATURE Neil K	Commit DN OFFICER C F THIS PROPERTY WIT ATE National Historic Preser Register and certify that e. Chase	DATE 6/11/75 / A TELEPHONE STATE T.T.P.I. ERTIFICATION HIN THE STATE IS: LOCAL X Trul vation Act of 1966 (Publi it it has been evaluated W	pril 13, 197 N c District c Law 89-665), 1 according to the
NAME / TITLE Tibor J. Haring, Dist; ORGANIZATION Gov. of T.T.P.T. STREET & NUMBER P.O. Box 189 CITY OR TOWN Moen, Truk 2 STATE HISTORIC I THE EVALU NATIONAL As the designated State Historic Pr hereby nominate this property for criteria and procedures set forth by STATE HISTORIC PRESERVATION OFF TITLE Chief, Branch of FOR NPS USE ONLY	PRESERVATIC PRESERVATIC JATED SIGNIFICANCE O STA eservation Officer for the inclusion in the National the National Park Service ICER SIGNATURE Neil K Resources & Land	Commit DN OFFICER C F THIS PROPERTY WIT ATE National Historic Preser Register and certify that e. Chase Use, Div. Lands	DATE 6/11/75 / A TELEPHONE STATE T.T.P.I. ERTIFICATION HIN THE STATE IS: LOCAL X Trul vation Act of 1966 (Public it it has been evaluated Wation Act of 1966 (Public ti thas been evaluated MAN MAN Surveys, TTPI	pril 13, 197 N c District c Law 89-665), 1 according to the
NAME / TITLE Tibor J. Haring, Dist; ORGANIZATION Gov. of T.T.P.T. STREET & NUMBER P.O. Box 189 CITY OR TOWN Moen, Truk 12 STATE HISTORIC I THE EVALU NATIONAL As the designated State Historic Pr hereby nominate this property for criteria and procedures set forth by STATE HISTORIC PRESERVATION OFF TITLE Chief, Branch of	PRESERVATIC PRESERVATIC JATED SIGNIFICANCE O STA eservation Officer for the inclusion in the National the National Park Service ICER SIGNATURE Neil K Resources & Land	Commit DN OFFICER C F THIS PROPERTY WIT ATE National Historic Preser Register and certify that e. Chase Use, Div. Lands	DATE 6/11/75 / A TELEPHONE STATE T.T.P.I. ERTIFICATION HIN THE STATE IS: LOCAL X Trul vation Act of 1966 (Publi it it has been evaluated When the state of 1966 (Publi to the state	pril 13, 197 N c District c Law 89-665), 1 according to the
NAME / TITLE Tibor J. Haring, Dist; ORGANIZATION Gov. of T.T.P.T. STREET & NUMBER P.O. Box 189 CITY OR TOWN Moen, Truk 2 STATE HISTORIC I THE EVALU NATIONAL As the designated State Historic Pr hereby nominate this property for criteria and procedures set forth by STATE HISTORIC PRESERVATION OFF TITLE Chief, Branch of FOR NPS USE ONLY	PRESERVATIC JATED SIGNIFICANCE O STA eservation Officer for the inclusion in the National the National Park Service FICER SIGNATURE Neil K Resources & Land PROPERTY IS IN UDI	Commit ON OFFICER C F THIS PROPERTY WIT ATE National Historic Preser Register and certify that e. Chase // Use, Div. Lands D IN THE NATIONAL RE	DATE 6/11/75 / A TELEPHONE STATE T.T.P.I. ERTIFICATION HIN THE STATE IS: LOCAL X Trul vation Act of 1966 (Public it it has been evaluated Wation Act of 1966 (Public ti thas been evaluated MAN MAN Surveys, TTPI	pril 13, 197 N c District c Law 89-665), 1

GPO 888-445

5

National Register of Historic Places Inventory—Nomination Form



See instructions in *How to Complete National Register Forms* Type all entries—complete applicable sections

MOUNT TONNAACHAU

1. Name

historic

and/or common

MOUNT TONNAACHAU HISTORICAL DISTRICT/IRAS AND MECHITIW VILLAGES

2. Location

street & num		IRAS AND MECHITIW		not for publication
city, town	MOEN ISLAND	vicinity of	congressional district	NONE
TRUK state	STATE, FEDERATED	STATES OF MLCRONESIA, code 96942 count		ANDS code
3. Cla	assification	Ŋ		
Category X district building structure site object	v v	<u>X</u> yes: restricted	entertainment _X_ government	museum park private residence religious scientific transportation other:

4. Owner of Property

Name Various individual and corporate (family, clan) owners. Villages of Iras and Mechitiw, as corporate entities, exercise limited control.

street & number

city, town		vicinity of	s	tate	
5. Location o	f Legal	Descriptio	on		
courthouse, registry of deeds, e	t c . State	Courthouse, Moen, Land Commissio		Truk Distri	lct
street & number Moen, Tru city, town	k, Eastern	Caroline Islands		tate	
6. Representa	ation in	Existing	Surveys		
title See continuation sh	eet	has this pro	perty been determin	ed elegible?	yes no
date			federal	statec	ounty local
depository for survey records	Trust Terr	itory Historic Pı	ceservation Off	ice, Saipar	n, CM 96950

city, town

state

7. Description

excellent X deterioratedunaltered X original site	iginal site	-		ruins	<u>X</u> - good
---	-------------	---	--	-------	-----------------

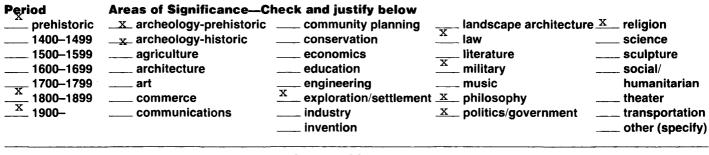
Describe the present and original (if known) physical appearance

PRESENT: The upper slopes of the mountain are not occupied. They are largely covered with high, tough grasses with patches of jungle, including several large, dense stands of breadfruit. Three prehistoric midden sites have been located along the crest of the mountain; these include TONNAACHAU SUMMIT, at the very peak, NEMON, about midway along the ridge north of the summit, and UNNUPURR, at the northeast end of the ridge dropping off into Mechitiw. The upper slopes are peppered with well preserved foxholes, caves, rifle trenches, gun emplacements, and other facilities prepared by the Japanese at the end of World War II, and a battery of heavy naval guns looks out over lower Mechitiw from caves under Unnupurr. Wisaawa, a breadfruit forest under the southern cliffs of Tonnaachau Summit, is littered with parts of machinery and other artifacts of the Japanese period. Lower down on the slopes the land is densely wooded, with coconut and breadfruit predominating. A raised terrace, about 10 to 40 meters high, surrounds the north side of the mountain and contains at least 6 prehistoric/historic midden sites: PUNNUKAM, NETINIMEY, NEKÉÉTIS, WINIFEWU, an untested midden site, and a portion of the large site complex (discussed below) at the mouth of Puo Bay. Japanese period roads and trails cross this area, which contains dug caves, bombed trucks, remains of residential areas from the Japanese period, antiaircraft batteries, bunkers, and other war remains. A few modern residences are found in this area. The bulk of modern residences are on the shore near the foot of the mountain. The prehistoric/historic village of Iras is largely covered by Truk International Airport, and is represented by a very extensive midden deposit with numerous burials, hearths, house remains, etc. The prehistoric/early historic representation of Mechitiw Village seems to be an extensive midden deposit at the mouth of Puo Bay at the east edge of the District, including the tested archeological area NAMENEN. Beyond the shore is an extensive reef flat extending out to a fringing reef, with water depths ranging from about 50 to 150 cm. The reef flat has been intruded upon by Truk International Airport and its associated dredge areas.

WORLD WAR II PERIOD: The mountain was less vegetated, Truk International Airport was a bomber field, there were extensive gun emplacements and other military installations on the slopes and crest, and a lookout post on Tonnaachau Summit. Wisaawa was a fuel and equipment depot. Toward the end of the War the mountain was prepared by the Japanese for defense in depth, but when the U.S. forces bypassed Truk and took the Marianas, supplies were cut off and the garrison surrendered after months of starvation; during this period the upper slopes were used for intensive agriculture. The American occupation forces landed in Mechitiw and established the initial U.S. base there; the government center was later shifted to Nantaku, at the southeast edge of the District.

----SEE CONTINUATION SHEET----

8. Significance



Specific dates

Builder/Architect

Statement of Significance (in one paragraph)

The association of Mt. Tonnaachau with the culture heros SOUKACHAU and SOUWOOIIRAS give the District its deepest significance. The stories of these men are bound up in the discovery and settlement of Truk Lagoon (exploration/ settlement) and in the establishment of its traditional law, philosophy, government, and religion. Remains of their occupation may be the midden sites at TONNAACHAU SUMMIT (Radiocarbon age: 590+75 B.P.), NEMON, and UNNUPURR. There is ambiguous archeological evidence of earlier occupation in Iras, in the form of a deeply buried component with a radiocarbon age of 2330^{±65} B.P.. The remains of Iras Village are of considerable archeological The people of Iras were forcibly removed by the Japanese in 1941 and value. the village was levelled and covered with 30 to 100 cm. of clay, on which an airfield was constructed. Although much of the old village was exposed, salvaged, and damaged or destroyed during reconstruction of Truk International Airport, much remains buried under the safety zone, a sealed-off record of Trukese life from the time of Souwooiiras or before until World War II. Preliminary study of data from salvage excavations indicate that the site, together with other excavated sites on the mountain (TONNAACHAU SUMMIT, NEMON, PUNNUKAM, NEKEETIS, NETINIMEY, and NAMENEN) will yield valuable data on basic Trukese culture-history, changing settlement organization through time, changes in social and economic organization resulting from the arrival of Japanese and western goods and personnel, the effects of war, and possible changes in the local environment. The District is replete with replete with remains of World War II, providing a good record of Japanese military technology and its adaptations in the face of severe privation after the fall of the Marianas. Finally, the District is associated with the arrival of and initial occupation by American forces.

9. Major Bibliographical References

SEE CONTINUATION SHEET	
10. Geographical Dat	a
Acreage of nominated property Quadrangle name UMT References	Quadrangle scale
$ \begin{array}{c ccccccccccccccccccccccccccccccccccc$	Zone Easting Northing
Verbal boundary description and justificati	
SEE CONTINUATION SHEET	
List all states and counties for properties o	overlapping state or county boundaries
state code	county code
state code	county code
name/title Thomas F. King, Director, Trust Territory Historic organization Preservation Office street & number Capital Hill, TTPI Head	Mt. Tonnaachau Archeological Project date 2/1/80 lquarters telephone
city or town Saipan (See Continuat	
	eservation Officer Certification
The evaluated significance of this property within national state	
665), I hereby nominate this property for inclusion according to the criteria and procedures set forth	icer for the National Historic Preservation Act of 1966 (Public Law 89– n in the National Register and certify that it has been evaluated by the Heritage Conservation and Recreation Service.
State Historic Preservation Officer signature	date 6-4-60
For HCRS use only I hereby certify that this property is includer Keeper of the National Register	d in the National Register date
Attest: Chief of Registration	date


•

,

Continuation sheet

United States Department of the Interior Heritage Conservation and Recreation Service

National Register of Historic Places Inventory—Nomination Form



6. REPRESENTATION IN EXISTING SURVEYS

- A. Mt. Tonnaachau was nominated to, and accepted for listing in, the National Register in 1976. Boundaries were undefined at the time, and statements of significance and description were sketchy.
- B. In 1978-79, new studies defined the District in better detail; these included:
 - 1. Initial reconnaissance of the upper slopes of the Mountain and the airport area; T.F. King and R. Kapileo, 1978.

Item number

6


- 2. Ethnographic/ethnohistoric study of Iras Village; P.L. Parker, 1979-79.
- 3. Ethnographic/archeological survey of fringing reefs; P.L. Parker and T.F. King, 1978.
- 4. Initial salvage excavations at Truk International Airport; T.F. King, 1978.
- 5. Second phase salvage excavations at Truk International Airport; T.F. King, F. Buekea, K. Noket, and J. Carucci, 1979
- 6. Identification of World War II properties; D. Denfeld and J. Carucci, 1979, and
- 7. Survey and test excavations on upper slopes of the Mountain and on the Mechitiw shoreline; T.F. King et. al 1979.
- C. Manuscripts reporting these studies are listed under item 9.
- D. This nomination is an amendment of the original nomination.
- E. Status of field survey in the District is as follows:
 - 1. The upper slopes of the mountain have been repeatedly criss-crossed by survey teams. Three prehistoric/early historic sites have been recorded, along with a considerable diversity of World War II remains. Given the dense vegetation cover and rapid soil formation that characterize much of the area, additional sites may well have escaped detection.

-- continued --

Continuation sheet

United States Department of the Interior Heritage Conservation and Recreation Service

National Register of Historic Places Inventory—Nomination Form



2. The heavily jungled middle slopes have been intensively inspected in areas where development is expected or desired (the quarry expansion area and the various possible interpretive trail routes). Other locations where topography and/or historic or oral accounts indicated that prehistoric or historic occupation might occur have been intensively inspected, and other areas have been inspected in a more cursory way. "Intensive inspection", in this context, means searching the ground with closely spaced survey teams (precise intervals cannot be maintained in the jungle and steep topography), clearing jungle periodically and doing periodic shovel tests and auger borings. "Cursory inspection" means passing through the area on more or less established trails and inspecting adjacent flat areas or other "likely" locations. 5 prehistoric/early historic sites have been identified, together with gun batteries, bunkers, barracks ruins, and other remains of the World War II period.

Item number

6

- 3. The lower supertidal slopes have been inspected in considerable detail within Iras, and to a lesser extent within Mechitiw. All land surfaces adjacent to the main road have been inspected in both villages, with periodic subsurface inspection using a soil auger. All occupied land areas in Iras have been similarly inspected. Test excavations have been conducted at Namenen in Mechitiw, and extensive excavations have revealed subsurface remains under and around Truk International Airport in Iras. Two large prehistoric/early historic midden sites have been identified, together with building ruins, a power plant, caves, bunkers, industrial artifacts, and airplane parts representing the World War II period.
- 4. All locations indicated as Japanese military deployment areas in U.S. intelligence material and post-surrender military surveys, as well as Japanese sources, have been field-checked.
- 5. The reef flats have been systematically inspected to the edge of the fringing reef, on foot and with snorkle and SCUBA. Dredge spoil has been monitored for artifacts. A Kate dive bomber and a landing craft wreck have been recorded in detail. Traditional landmarks on the fringing reef have been mapped with the assistance of knowledgeable informants.
- 6. Ethnographic/ethnohistoric research has provided detailed maps of Iras in seven time increments going back to ca. 1880, and has identified traditional landmarks on both the supertidal and subtidal portions of the mountain.

National Register of Historic Places Inventory—Nomination Form




Continuation sheet

Item number

7

- EARLY JAPANESE PERIOD: Occupation was concentrated near the shore. The people of Iras lived on a long sandy beach where Truk International Airport now is; the Mechitiw population was probably concentrated toward the east end of the village. Houses included traditional IMW of poles and thatch, with dirt floors, and plywood houses. Each clan segment had a meetinghouse, or WUUT.
- PRECONTACT/GERMAN PERIOD: Occupation was concentrated near the shore, but there may have been considerable occupation of the middle and upper slopes, at least in times of war, for defensive purposes. During the German period (ca. 1898-1914), a trading post was established in Iras and occupation of the shore probably became more attractive, especially after the German forces disarmed the Trukese early in the 20th century.
- TRADITIONAL: The culture hero SOUKACHAU, who brought law and civilization to Truk, came in from ACHAW (almost certainly Kosrae) through the channel TAWANAP at the mouth of Puo Bay, and established his village at NAMENEN in Mechitiw. He established his Wuut on the upper slopes of the mountain, probably on TONNAACHAU SUMMIT. From here he ruled the lagoon. SOUWOOIIRAS, who is variously regarded as Soukachau's son, advisor, and associate, ruled after him, with his village at Iras and his Wuut on the upper slopes; his children populated the islands of Truk.

National Register of Historic Places Inventory—Nomination Form



Continuation sheet

Item number 9

Page

MAJOR BIBLIOGRAPHICAL REFERENCES

For Soukachau/Souwooiiras traditions see:

RESULTS OF THE SOUTH SEA EXPEDITION, 1908-1910, ETHNOGRAPHY, MICRONESIAN, VOLUME 5, TRUK, by Augustin Kramer, edited by G. Thilenius; Friedrichsen, DeGruyter & Co. Ltd., Hamburg (German, partially translated), 1932.

Ethnohistory/Ethnography

PhD. dissertation in progress, Patricia L. Parker, Department of Anthropology, University of Pennsylvania.

Archeology

Preliminary reports on:

Archeological reconnaissance, Truk International Airport, 1977.

Reconnaissance of optional dredge areas, 1978

Salvage excavations at Truk International Airport, 1978

Archeology at the Moen Quarry, 1979

Archeology on the Iras Sewer, 1979

--- Thomas F. King

"Plans for Development, Mt. Tonnaachau Historical District", T.F. King,

Survey of World War II Sites, Truk, D. Denfeld, 1979


Salvage of Kate Dive Bomber, J. Carucci, 1979 Test Excavations at Nemoini, F. Buekea, 1979

All are on file at the Trust Territory Historic Preservation Office, Saipan.

National Register of Historic Places Inventory—Nomination Form

Continuation sheet

Item number 10



- A. No U.S. Geological Survey quadrangles exist for Truk, with the exception of certain uncomplete draft maps. The base maps used for field survey purposes are 1:2000 cadastral index sheets prepared in 1976 by the Trust Territory Division of Lands and Surveys. The Micronesian Archeological Survey uses airphoto index sheets for site index purposes. The attached map is a photocopy of the index sheet for wes ern Moen, with boundaries of the District indicated.
- B. The boundaries are designed to include both supertidal and subtidal areas where significant historical events are known or reported to have occurred, where traditional landmarks (eg. named rocks on the fringing reef associated with named places on the slopes of the mountain) are found, and where historic and prehistoric sites have been recorded.
- C. On the west, north, and east, the boundaries follow the edge of the fringing reef. Traditionally, Tonnaachau is conceived as an octopus with arms extending out across the lagoon to other islands, but it is not practical to so extend the District for management purposes. The eastern boundary is established to include Tawanap, through which Soukachau came to Moen, and Wissilo, the coral finger on which important battles were fought between Mechitiw and Tunnuk. The southern boundary is rather arbitrary; it is designed to include the present Government center because the late Chief Petrus Mailo and others have indicated a strong association of this area with Soukachau and Souwooiiras, and because what may be the only surviving, well-maintained remnant of the early American period is preserved here, in the form of a quanset hut that has been maintained for historical purposes on the campus of Truk High School. The boundary crosses the pass on which the Government center lies and then follows the approximate boundary between Iras and Nepukos, including Nemoini (the transmitter field south of the Airport) where in a major battle toward the end of the 19th century the people of Iras and Mechitiw had their first encounter with firearms (in the hands of enemies from Mwan and other villages) and were forced to flee their villages. Test excavations at Nemoini have revealed that the Iras Village archeological deposits extend through this area.
- C. The other attached map ("Map 1") is extracted from the Mt. Tonnaachau Development Plan (King 1980), and provides names of principal landmarks.

National Register of Historic Places Inventory—Nomination Form



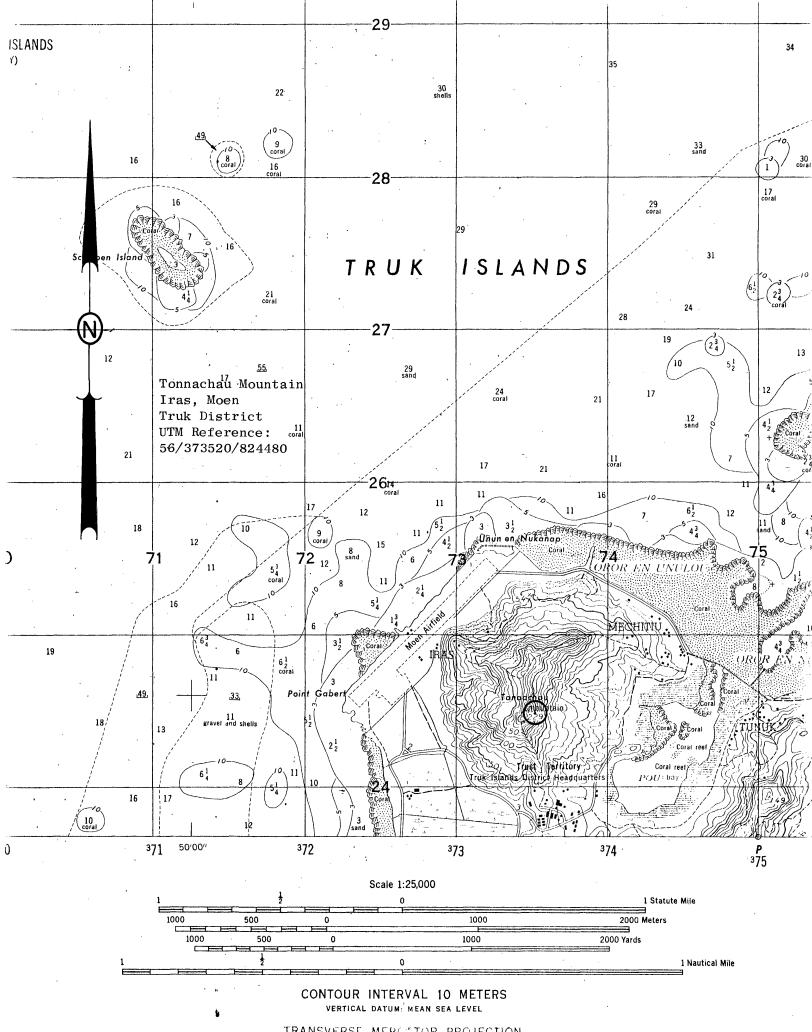
Continuation sheet

Item number


Page

PHOTOGRAPHS: MT. TONNAACHAU HISTORICAL DISTRICT

- PLATE 1: Tonnaachau Summit from SW, Wisaawa to right. Traditionally, Soukachau brought Tonnaachau Summit ("The Achaw") from Achaw or Kosrae. There is a complementary tradition in Utwe Village, Kosrae, about a huge rock that was taken to Truk.
- PLATE 2: On Tonnaachau Summit, looking west. In far background is the island of Tol; the Fauba Site, a National Register Property, is the low flat mountain on Tol, under the cloud. End of Truk International Airport to right.
- PLATE 3: Composite view to west-northwest from Tonnaachau Summit. Nemoini is to left, Maseto, a probably Japanese period structure site, on the ridge to right. Truk International Airport in the background. The Speaker's House is right-center; this house was built for the Speaker of the Truk Legislature, but has been occupied only by American employees of the Legislature since the first Speaker inexplicably died after taking residence. Tonnaachau is reputed to be the home of powerful ghosts.
- PLATE 4: Composite view to north from Tonnaachau Summit. Maseto to left, Unnupurr to right, Nemon is the wooded patch in the center of the ridge.
- PLATE 5: View to west from Tonnaachau Summit. Puo Bay to right. Dredge is anchored in Tawanap; Wissilo is the coral finger to the right of the dredge. Namenen is at the left end of the causeway.
- PLATE 6: Japanese rifle trench on the ridge at Nemon. Tonnaachau Summit in background. View is to south.
- PLATE 7: Excavation in the sewer trench at Iras. Note extended burial at excavator's feet. Overlying soil is clay from the mountain slope, brought in by labor gangs under Japanese supervision for airport construction. Midden extends down over 1 meter from the depth of the burial; in this photo, taken during the rainy season, the excavation units are flooded and are being pumped dry.



TRANSVERSE MERCATOR PROJECTION



١

PROPERTY OF THE NATIONAL REGISTER