


	UNITED STATES DEPARTMENT OF THE INTERIOR NATIONAL PARK SERVICE	Rhode-Island	
	NATIONAL REGISTER OF HISTORIC PLACES	Newport	
	PROPERTY PHOTOGRAPH FORM	FOR NPS USE ONLY	
S	(Type all entries - attach to or enclose with photograph)	ENTRY NUMBER 10, 1138, 0012	DATE 1/28
Z [i	NAME		
0	COMMON: Fort Adams State Park		14
-	AND'OR HISTORIC: Fort Adams		200
+ 2	2. LOCATION		
ບ	STREET AND NUMBER: Harrison Avenue		
R U	CITY OR TOWN: Newport		
S +	STATE: Rhode Island COPE COUNTY	Newpo <b>rt</b>	CODE
	. PHOTO REFERENCE		
	PHOTO CREDIT: Richard A. DOM		
	DATE OF PHOTO: 1971		
ш	NEGATIVE FILED AT: Rhode Island Historical Preserva	tion Commission,	
ш _	State House, 90 Smith Street, Pr	ovidence, R. I., 02903	
5	4. IDENTIFICATION		
• •	DESCRIBE VIEW, DIRECTION, ETC.		
	Northwest Bastion		

## PROPERTY OF THE MATIGNAL REGISTER



		STATE	
	UNITED STATES DEPARTMENT OF THE INTERIOR	Rhode Island	
		COUNTY	
	NATIONAL REGISTER OF HISTORIC PLACES	Newport FOR NPS USE ONLY	
	NATIONAL REGISTER OF MOTOR		
	PROBERTY PHOTOGRAPH FORM	ENTRY NUMBER DATE	
	r kor Entropy to or enclose with photograph)	10.1.38.00/2 1/84	
s	(Type all entries - attach to or enclose with photograph)		
	NAME State Park		
	Fort Adams State 10-		
0	AND/OR HISTORIC: FORT Adams		
- 10	LOCATION		
-	A STATE AND NUMBER:		
U	Harrison Avenue		
2	CITY OR TOWN:	cor	
æ	Newport	00	
+		Newport	
S. 50 State 19	Rhode Island		
~ F	PHOTO REFERENCE		
ZE		+	
-	ELER OF PHOTO: 1970 Bolow 25 Bridge Street		
ш	NEGATIVE FILED AT: Robert P. Foley, 2 Newport, Rhode Island, 02840		
ш.	New your cy		
5	C DENTIFICATION DESCRIBE VIEW, DIRECTION, ETC. View along casemate corridor of major so	oaward fortifications.	
	Describe view plong casemate corridor of major st	Ganara -	
	View along care		
		and a second	
	- U + M		
		6-	
	2/22 20	Tedank SAN	




	UNITED STATES DEPARTMENT OF THE INTERIOR NATIONAL PARK SERVICE	STATE Dhoda T.T.	
	NATIONAL REGISTER OF HISTORIC PLACES	Rhode Island	
Statery .	PROPERTY PHOTOGRAPH FORM	Newport	
S	(Type all entries - attach to or enclose with photograph)	FOR NPS USE ONLY	
N II	NAME	70,7,38,0012	1/28/
-	common: Fort Adams State Park		my
H 2.	AND/OR HISTORIC: Fort Adams		
U _	STREET AND NUMBER		
5	Harrison Avenue		
œ	CITY OR TOWN: Newport		
F	STATE: Di la companya de la companya		
5	Rhode Island	port	CODE
Z <u>B.</u>	HOTO REFERENCE	port	005
-	PHOTO CREDIT: Richard A. Dow DATE OF PHOTO: 1971	2	
ш	NEGATIVE FILED AT: Bhode Toland III	Par A.A. DOLL	
LU I	NEGATIVE FILED AT: Rhode Island Historical Preservation State House, 90 Smith Street Preservation	n Commission.	
v 4.	State House, 90 Smith Street, Provid DESCRIBE VIEW, DIRECTION, ETC.	lence, R. I., 02903	
	THE TIER, DIRECTION, ETC.		
1.6	North gate		

PRUPERII U. ..



## ROBERT P. FOLEY PHOTOGRAPHER 25 BRIDGE STREET NEWPORT, RHODE ISLAND

	UNITED STATES DEPARTMENT OF THE II NATIONAL PARK SERVICE	NTERIO	R	Rhode Island	
	NATIONAL REGISTER OF HISTORIC PLACES PROPERTY PHOTOGRAPH FORM (Type all entries - attach to or enclose with photograph)		Newport		
			FOR NPS USE ONLY		
			ENTRY NUMBER DAT 10, 1, 38, 00/2 100	TE/	
1.7	AME	10.1 N			10
	COMMON: Fort Adams State Park				
	AND/OR HISTORIC: Fort Adams				
2. 1	OCATION	1 B.			342
	STREET AND NUMBER: Harrison Avenue	1			
	CITY OR TOWN: Newport				
		code 44	COUNTY:		05
3. 1	HOTO REFERENCE				1.2.99 1.1.1.1 1.1.1
	DATE OF PHOTO: 1970	1.20			
	NEGATIVE FILED AT: Robert P. Foley, 25 Br Newport, Rhode Island.			,	
4.	IDENTIFICATION	1.00 × 1.			
	DESCRIBE VIEW, DIRECTION, ETC.				
	View across parade-ground, tow fications as seen from interio			east, showing forti-	



		ROBERT PHOTOG	P. FOL <b>EY</b> RAPHER E. <u>STREET</u>		
	UNITED STATES DEPARTMENT ON NATIONAL PARK SER	F THE INTERIOR	Rhode Island		
	NATIONAL REGISTER OF HI	Newport			
	PROPERTY PHOTOGRAP	H FORM	FOR NPS USE ONL	Y	
(1	ype all entries - attach to or enc	lose with photograph)	ENTRY NUMBER	7/28/	
1. NAME				de la com	
	Fort Adams State Park				
AND/OR HI	storic: Fort Adams				
2. LOCATION				<u> </u>	
	Harrison Avenue				
CITY OR TO	Newport		<u>1 1 1 1 5 2 </u>		
STATE:	Rhode Island		ewport	005	
S. PHOTO RE	FERENCE			and distant	
PHOTO CR	EDIT: Robert P. Foley				
DATE OF F	ното: 1970				
NEGATIVE	FILED AT: Robert P. Foley, Newport, Rhode I	sland, 02010			
4. IDENTIFIC				1919 - 1919 -	
DESCRIB	E VIEW, DIRECTION, ETC.				
	Granite stonework at ground.	und-floor level :	facing on the parade-		
				1000	

( )




TTPORT, RHODE ISLAND STATE UNITED STATES DEPARTMENT OF THE INTERIOR Rhode Island NATIONAL PARK SERVICE COUNTY NATIONAL REGISTER OF HISTORIC PLACES Newport FOR NPS USE ONLY PROPERTY PHOTOGRAPH FORM ENTRY NUMBER DATE (Type all entries - attach to or enclose with photograph) S z 1. NAME - .: 3 0 COMMON: Fort Adams State Park AND/OR HISTORIC: Fort Adams 30 2. LOCATION -STREET AND NUMBER: U Harrison Avenue D CITY OR TOWN: R Newport COUNTY: CODE CODE -STATE: 005 Rhode Island -44 Newport S 3 3. PHOTO REFERENCE Z PHOTO CREDIT: Robert P. Foley DATE OF PHOTO: 1970 NEGATIVE FILED AT: Robert P. Foley, 25 Bridge Street, ш Newport, Rhode Island, 02840 ш 4. IDENTIFICATION 5 DESCRIBE VIEW, DIRECTION, ETC. Detail of room in barracks-administrative range, looking onto parade-ground.

ROBERT P. FOLKY PHOTOGRAPHER 25 BRIDGE STREET



APS Number 70 - 7 - 38 - 0012 1110: Just Adams State Park (8) .oc. Deupart Co, R.J. South hange of barracko PROPERTY OF THE MALLE REGISTER 



	UNITED STATES DEPARTMENT OF THE INTERIOR NATIONAL PARK SERVICE	Rhode Island			
NATIONAL REGISTER OF HISTORIC PLACES		ES Newbort			
	PROPERTY PHOTOGRAPH FORM	FOR NPS USE ONLY			
	(Type all entries - attach to or enclose with photog	raph) ENTRY NUMBER DATE			
1.)	NAME	- How and Man			
	COMMON: Fort Adams State Park				
	AND/OR HISTORIC: Fort Adams				
2.					
	STREET AND NUMBER: Harrison Avenue				
	CITY OR TOWN: Newport				
	STATE: Rhode Island	Newport 005			
3.	PHOTO REFERENCE				
	PHOTO CREDIT: Richard B. Harrington				
	DATE OF PHOTO: 1970				
	NEGATIVE FILED AT: Rhode Island Historical Prese	ervation Commission			
	State House, 90 Smith Street	Providence, R. I., 02903			
4.	IDENTIFICATION				
	DESCRIBE VIEW, DIRECTION, ETC.				
	Exterior of old guard-house.				