

UNITED STATES DEPARTMENT OF THE INTERIOR NATIONAL PARK SERVICE

NATIONAL REGISTER OF HISTORIC PLACES PROPERTY PHOTOGRAPH FORM

FOR NPS USE ONLY
RECEIVED

DATE ENTERED

SEE INSTRUCTIONS IN HOW TO COMPLETE NATIONAL REGISTER FORMS

TYPE ALL ENTRIES -- ENCLOSE WITH PHOTOGRAPH

1 NAME

HISTORIC

United States Military Academy

AND/OR COMMON

West Point

West Point

2 LOCATION

CITY, TOWN

__VICINITY OF

COUNTY

STATE New York

3 PHOTO REFERENCE

PHOTO CREDIT

R. E. Greenwood

DATE OF PHOTO November 1975

NEGATIVE FILED AT

Historic Sites Survey, National Park Service, 1100 L Street NW., Washington, D.C. 20240

4 IDENTIFICATION

DESCRIBE VIEW, DIRECTION, ETC. IF DISTRICT, GIVE BUILDING NAME & STREET

PHOTO NO.

North (front) facade of Quarters 105/106, Professors' Row.



UNITED STATES DEPARTMENT OF THE INTERIOR NATIONAL PARK SERVICE

NATIONAL REGISTER OF HISTORIC PLACES PROPERTY PHOTOGRAPH FORM

FOR NPS USE ONLY
RECEIVED

DATE ENTERED

SEE INSTRUCTIONS IN HOW TO COMPLETE NATIONAL REGISTER FORMS

TYPE ALL ENTRIES -- ENCLOSE WITH PHOTOGRAPH

1 NAME

HISTORIC

United States Military Academy

AND/OR COMMON

West Point

West Point

2 LOCATION

CITY, TOWN

VICINITY OF

COUNTY

STATE New York

3 PHOTO REFERENCE

PHOTO CREDIT

R. E. Greenwood

DATE OF PHOTO November 1975

NEGATIVE FILED AT

Historic Sites Survey, National Park Service, 1100 L Street NW., Washington, D.C. 20240

iw., washington, D.

4 IDENTIFICATION

DESCRIBE VIEW, DIRECTION, ETC. IF DISTRICT, GIVE BUILDING NAME & STREET

PHOTO NO.

West (front) facades of Eisenhower Hall (left) and Quarters #146 (right).

INT: 2983-75



UNITED STATES DEPARTMENT OF THE INTERIOR NATIONAL PARK SERVICE

NATIONAL REGISTER OF HISTORIC PLACES PROPERTY PHOTOGRAPH FORM

FOR NPS USE ONLY RECEIVED DATE ENTERED

SEE INSTRUCTIONS IN HOW TO COMPLETE NATIONAL REGISTER FORMS TYPE ALL ENTRIES -- ENCLOSE WITH PHOTOGRAPH

NAME

HISTORIC

United States Military Academy

AND/OR COMMON

West Point

LOCATION

CITY, TOWN

West Point

VICINITY OF

COUNTY Orange

STATE New York

PHOTO REFERENCE

R. E. Greenwood PHOTO CREDIT

Historic Sites Survey, National Park Service, 1100 L Street

DATE OF PHOTO

NW., Washington, D.C. 20240

IDENTIFICATION

NEGATIVE FILED AT


DESCRIBE VIEW, DIRECTION, ETC. IF DISTRICT, GIVE BUILDING NAME & STREET

PHOTO NO.

East (front) and north (side) facades, the Dean's Quarters. #102.

INT: 2983-75

November 1975



> UNITED STATES DEPARTMENT OF THE INTERIOR NATIONAL PARK SERVICE

NATIONAL REGISTER OF HISTORIC PLACES PROPERTY PHOTOGRAPH FORM

FOR NPS USE ONLY RECEIVED DATE ENTERED

SEE INSTRUCTIONS IN HOW TO COMPLETE NATIONAL REGISTER FORMS TYPE ALL ENTRIES -- ENCLOSE WITH PHOTOGRAPH

NAME

HISTORIC

United States Military Academy

AND/OR COMMON

West Point

West Point

LOCATION

CITY, TOWN

VICINITY OF

COUNTY Orange

STATE New York

PHOTO REFERENCE

PHOTO CREDIT

R. E. Greenwood

November 1975 DATE OF PHOTO

NEGATIVE FILED AT

Historic Sites Survey, National Park Service, 1100 L Street


NW., Washington, D.C. 20240

IDENTIFICATION

DESCRIBE VIEW, DIRECTION, ETC. IF DISTRICT, GIVE BUILDING NAME & STREET

PHOTO NO.

North facade of the Ordnance Laboratory.



UNITED STATES DEPARTMENT OF THE INTERIOR NATIONAL PARK SERVICE

NATIONAL REGISTER OF HISTORIC PLACES PROPERTY PHOTOGRAPH FORM

FOR NPS USE ONLY RECEIVED DATE ENTERED

SEE INSTRUCTIONS IN HOW TO COMPLETE NATIONAL REGISTER FORMS TYPE ALL ENTRIES -- ENCLOSE WITH PHOTOGRAPH

NAME

HISTORIC

United States Military Academy

AND/OR COMMON

West Point

LOCATION

CITY, TOWN

VICINITY OF

COUNTY Orange

STATE New York

West Point

R. E. Greenwood

DATE OF PHOTO November 1975

NEGATIVE FILED AT

PHOTO CREDIT

Historic Sites Survey, National Park Service, 1100 L Street

NW., Washington, D.C. 20240


IDENTIFICATION

PHOTO REFERENCE

DESCRIBE VIEW, DIRECTION, ETC. IF DISTRICT, GIVE BUILDING NAME & STREET

PHOTO NO.

West (front) facade, #147, the "Boodler's Shop".



UNITED STATES DEPARTMENT OF THE INTERIOR
NATIONAL PARK SERVICE

NATIONAL REGISTER OF HISTORIC PLACES PROPERTY PHOTOGRAPH FORM

FOR NPS USE ONLY
RECEIVED

DATE ENTERED

SEE INSTRUCTIONS IN HOW TO COMPLETE NATIONAL REGISTER FORMS

TYPE ALL ENTRIES -- ENCLOSE WITH PHOTOGRAPH

1 NAME

HISTORIC

United States Military Academy

AND/OR COMMON

West Point

2 LOCATION

CITY, TOWN

_VICINITY OF

COUNTY

STATE

West Point

Orange ·

New York

3 PHOTO REFERENCE

PHOTO CREDIT

R. E. Greenwood

DATE OF PHOTO November 1975

NEGATIVE FILED AT

Historic Sites Survey, National Park Service, 1100 L Street

NW., Washington, D.C. 20240

4 IDENTIFICATION

DESCRIBE VIEW, DIRECTION, ETC. IF DISTRICT, GIVE BUILDING NAME & STREET

PHOTO NO.

Constitution Island, West shore, with Redoubt #7 in center ground. Eisenhower Hall to the left.

INT: 2983-75



The Superintendent's Quarters, United States Military Academy, West Point, in 1870. Colonel Thomas Pitcher, the seventeenth Superintendent, and Mrs. Pitcher are on the porch.

Courtesy U. S. Military Academy



UNITED STATES DEPARTMENT OF THE INTERIOR
NATIONAL PARK SERVICE

NATIONAL REGISTER OF HISTORIC PLACES PROPERTY PHOTOGRAPH FORM

FOR NPS USE ONLY
RECEIVED
DATE ENTERED

SEE INSTRUCTIONS IN HOW TO COMPLETE NATIONAL REGISTER FORMS

TYPE ALL ENTRIES -- ENCLOSE WITH PHOTOGRAPH

1 NAME

HISTORIC

United States Military Academy

AND/OR COMMON

West Point

2 LOCATION

CITY, TOWN

____VICINITY OF

COUNTY

STATE

West Point

Orange

New York

3 PHOTO REFERENCE

PHOTO CREDIT

Charles Snell

DATE OF PHOTO 1971, verified 1975 by R. E. Greenwood

NEGATIVE FILED AT

Historic Sites Survey, National Park Service, 1100 L Street

NW., Washington, D.C. 20240

4 IDENTIFICATION

DESCRIBE VIEW, DIRECTION, ETC. IF DISTRICT, GIVE BUILDING NAME & STREET

PHOTO NO.

View from Fort Putnam, facing east. West Point plain in center background.

INT: 2983-75



Fort Putnam (Reconstructed), looking south. West Point, New York.

NPS Photo 1971

The worder N.S. Military academy