National Register of Historic Places Registration Form

This form is for use in nominating or requesting determinations for individual properties and districts. See instructions in National Register Bulletin, How to Complete the National Register of Historic Places Registration Form. If any item does not apply to the property being documented, enter "N/A" for "not applicable." For functions, architectural classification, materials, and areas of significance, enter only categories and subcategories from the instructions.

		UCIVED 22
1. Name of Property	! }	
Historic name: George Washington Rader House		UL - 9 201
Other names/site number: VDHR No. 011-(Name of related multiple property listing:		
N/A	M PEGI:	PARK SERVI
(Enter "N/A" if property is not part of a multiple pr	roperty listing	
2. Location		
Street & number: 8910 Lee Highway	2 3 1 22 1 2 2 2	
	County: Botetourt	
Not For Publication: N/A Vicinity: X		
3. State/Federal Agency Certification		
As the designated authority under the National His	toric Preservation Act, as amended	l ,
I hereby certify that this X nomination required the documentation standards for registering property. Places and meets the procedural and professional results.	ties in the National Register of His	toric
In my opinion, the property X meets does I recommend that this property be considered signilevel(s) of significance:		riteria.
nationalstatewidex l	local	
Applicable National Register Criteria:		
ABX_CD		
Julie V. Kangon	7/1/14	
Signature of certifying official/Title:	Date	
Virginia Department of Historic Resources	<u> </u>	
State or Federal agency/bureau or Tribal Go	overnment	
In my opinion, the property X meets does	s not meet the National Register cri	iteria.
Signature of commenting official:	Date	
Title:	State or Federal agency/bur	eau

National Park Service / National Register of Historic Places Registration Form NPS Form 10-900 OMB No. 1024-0018

Name of Property	County and State
4. National Park Service Certification	
I hereby certify that this property is:	
ventered in the National Register	
determined eligible for the National Register	
determined not eligible for the National Regi	
removed from the National Register	
other (explain:)	
Signature of the Keeper	Date of Action
5. Classification	
Ownership of Property	
(Check as many boxes as apply.) Private: X Public – Local	
Public – State	
Public – Federal	
Category of Property (Check only one box.)	
Building(s)	
District	
Site	
Structure	
Object	

George Washington Rader House Name of Property

Botetourt County, VA County and State

Number of Resources within Property

(Do not include previously listed resources in the count)

Contributing	Noncontributing	
_7	8	buildings
_0	_ 0	sites
_2	_2	structures
_0	_0	objects
9	10	Total

Number of contributing resources previously listed in the National Register 0

6. Function or Use

Historic Functions

(Enter categories from instructions.)

DOMESTIC/single dwelling = House

DOMESTIC/secondary structure = smokehouse

DOMESTIC/secondary structure = springhouse

DOMESTIC/secondary structure = root cellar

DOMESTIC/secondary structure = harness repair shop

DOMESTIC/secondary structure = wood shed

AGRICULTURE/animal facility = barn

AGRICULTURE/storage = granary

AGRICULTURE/storage = corn crib

Current Functions

(Enter categories from instructions.)

DOMESTIC/single dwelling = House

DOMESTIC/secondary structure = shed

DOMESTIC/secondary structure = wood shed

DOMESTIC/secondary structure = garage

AGRICULTURE/animal facility = barn

AGRICULTURE/animal facility = feeding shed

AGRICULTURE/storage = equipment shed

AGRICULTURE/storage = bale storage shed

AGRICULTURE/storage = silo

AGRICULTURE/storage = pole barn

George Washington Rader House	Botetourt County, VA		
ame of Property	County and State		
7. Description	•		
Architectural Classification			
(Enter categories from instructions.)			
OTHER: I-house			
			
Materials: (enter categories from instructions.)			

Narrative Description

(Describe the historic and current physical appearance and condition of the property. Describe contributing and noncontributing resources if applicable. Begin with a summary paragraph that briefly describes the general characteristics of the property, such as its location, type, style, method of construction, setting, size, and significant features. Indicate whether the property has historic integrity.)

Principal exterior materials of the property: WOOD/weatherboard, log; BRICK; METAL

Summary Paragraph

The George Washington Rader House is located at 8910 Lee Highway near Fincastle in rural Botetourt County, Virginia. The resource comprises approximately 120 acres of land and a total of fourteen buildings and five structures. The original core of the house was built ca. 1820 and the last addition was constructed during the early twentieth century; it underwent a major restoration in 2008. The six additional contributing buildings and two contributing structures were built between ca. 1830 and ca. 1900 and include a smokehouse, springhouse, root cellar, barn, harness repair shop, granary, corn crib, and woodshed. The seven non-contributing buildings and three non-contributing structures were built between 1946 and the 1990s and include a garage, several equipment and storage sheds, a feeding shed and silo, and a pole barn. As evidenced by the array of functions and ages, the George Washington Rader House and its outbuildings reflect the adaptation and evolution of an early nineteenth-century farm in rural western Virginia.

Narrative Description

Setting

The George Washington Rader House is located along the south side of the historic Lee Highway (US Route 11) in southwestern Virginia. The property features 120 acres of rolling farmland that has been under cultivation for almost two centuries. Accessed via a long gravel road that passes through open fields, the domestic and agricultural complexes have a generally linear orientation with the dwelling at the north end of the domestic complex and newer (ca. 1980) outbuildings at the south end of the agricultural complex. The dwelling is surrounded by

George Washington Rader House

Name of Property

Botetourt County, VA

County and State

small-scale domestic outbuildings, including a ca. 1830 root cellar, ca. 1830 smokehouse, ca. 1900 wood shed, ca. 1830 springhouse, and ca. 1875 harness repair shop. A non-contributing garage, built in 1946, is located a short distance northeast of the house. The gravel drive continues a short distance south/southeast past the domestic complex to the agricultural outbuildings. The older outbuildings include a ca. 1860 barn, ca. 1890 corn crib, and ca. 1890 granary that are clustered together. To the west and south of these older buildings are newer outbuildings: three ca. 1950 sheds and a ca. 1950 equipment shed; a feeding shed, silo, equipment shed and shop, and arched bale storage shed, all constructed ca. 1980; and a 1997 pole barn. Open fields and woodlots extend west, south, and east of the domestic and agricultural complexes.

House

Contributing building

Facing north, the George Washington Rader House is a two-story, three-part building consisting of a ca. 1820 log east section, a ca. 1830 timber frame central hyphen, and a ca. 1830 brick west section. Overall, the building reflects the I-house plan. It is two stories tall, six bays wide, and one room deep. It features a right-of-center, screened-in, ca. 1830 shed-roof porch on the main (north) elevation and a rear, one-story, early twentieth-century, shed-roof addition that extends slightly beyond the planes of the side elevations. It has two brick, exterior end chimneys and a third brick chimney on the rear addition. The side gable roof has a boxed cornice and is sheathed in standing seam metal.

George Washington Rader purchased the log house in 1824 from Rader's father-in-law, John Kessler, who had been living in the log house prior to its sale. An original date of construction is unknown, though it is believed to have been constructed sometime prior to 1820 (Pulice 2007; Botetourt County Deed Book 16:214). The log section began as a two-story, V-notched, hewn oak log house, approximately 17 feet wide and 13 feet deep. It is two bays wide and one room deep. Based on visible interior framing, it appears as though the first floor consisted of a single living room, with a fireplace originally on the western elevation and a stairwell or ladder on the eastern elevation, leading to what likely would have been a lofted sleeping room. During the 2008 rehabilitation, the first floor interior walls and the underside of the second-story floor joists, which were clad in sheetrock, were uncovered to reveal the original wood and mortar. The brick fireplace, which was moved to the eastern elevation during the ca. 1830 expansion, has a brick segmental arch opening and a simple wood beam mantel. The exterior door on the north elevation is an original, wood paneled door with a six-pane glazing pattern. The adjacent window is a replacement, six-over-six, sash window. Upstairs, the bedroom features two original six-over-six wood sash windows and a replacement fireplace.

During the ca. 1830s expansion, the Raders adopted a center-passage, or I-house, plan. The log section was one room, a new brick section made the other room, and the two were connected by a narrower frame hyphen.

An approximately 4.5-foot, two-story frame addition was constructed to the rear side of the log section, within which a stairwell from the hyphen to the upstairs log section was constructed.

George Washington Rader House

Name of Property

Botetourt County, VA

County and State

The staircase features hand-planed, beaded, horizontal boards and machine-cut nails. The western half of this addition contained a small room on the first floor, as evidenced by a chair rail and base molding; today the room is accessible from the rear addition and functions as a pantry. An arched walkway joins the log section with the narrow addition, which is then connected to the early twentieth-century addition via a standard framed walkway. Within the bedroom of the log section is an enclosed spiral wooden stairwell to the attic. Though not fully accessible, the attic has exposed round, mortised and pegged rafters, several with intact bark and hand-wrought nails.

The one-bay frame hyphen is located between the log and brick sections. On the exterior, the log section and hyphen are clad in wooden weatherboard. It was constructed ca. 1830 along with the brick section and the narrow frame addition on the rear of the log section. The hyphen is approximately 13 feet wide and 17 feet deep. The first floor currently functions as a formal dining room. A wide arched walkway connects the hyphen to the log section and an original door separates the hyphen from the formal sitting room in the brick section. On the north, main elevation is a wood paneled door with a single light and an original six-over-nine wood sash window with original hand-made glass panes. The room features vertical wood wainscoting separated from patterned wallpaper by a wood chair rail. A custom-made china cabinet is built into the northeast corner of the room. Upstairs, the hyphen contains a bathroom and small dressing area, which was remodeled during the 2008 renovation. The dressing room is separated from the upstairs log section by an original wood paneled door and from the upstairs brick bedroom by a replacement wood paneled door. The fixtures and molding details of the bathroom are all new, though appropriate to the original detailing of the rooms. One original six-over-six wood sash window is located near the centers of the north and south elevations.

The western brick section contains the most formal rooms in the house. It is three bays wide and features an exterior brick end chimney on the western end gable. The north (main) and west elevations, including the western end chimney, exhibit the Flemish bond brick pattern while the south (rear) elevation and the eastern end chimney were laid in the common bond pattern. The brick section and both end chimneys are entirely covered with a nearly-opaque redwash. The windows in the brick section are original wood sash windows, with a six-over-nine pattern on the first floor and six-over-six on the second floor. The first floor functions as the formal sitting room. It features a prominent Greek Revival fireplace, constructed of wood but painted to resemble black marble. The baseboards are painted to match the faux-marble fireplace. In the northwest corner is a boxed-in winder stair with faux-grain and paneled apron, door, and understair closet door, faux-grain treads; and faux-marble risers. The paneled doors, original to the dwelling, have the same faux-grain pattern as the door separating the brick and hyphen sections and the exterior door on the north elevation. The doors, chair rail, door surrounds, and window surrounds are painted to emulate light and dark mahogany.

Upstairs, the brick section contains a single bedroom. It has a nearly identical Greek Revival, faux-marble fireplace and faux-marble baseboards. The wood chair rail and window surrounds have been painted. In the center bay of the north elevation is a door, which would have opened onto a second story porch; however, it is no longer used as the porch roof was modified from flat

George Washington Rader House

Botetourt County, VA

Name of Property

County and State to pitched. The door is visible from both within the room and outside the house, though the

pitched roof covers the lower two feet of the exterior.

Along the south (rear) elevation of the house is a one-story, shed-roof addition. It was constructed in the early twentieth century and recently rebuilt during the 2008 renovation. It houses the kitchen, a living room and fireplace, and a full bathroom. The kitchen and living room occupy a single open space, approximately 38 feet long. The north interior wall retains the original doorframes and built-in cabinetry, and the wood paneling once covering the walls of the log section have been repurposed as wainscoting and paneling within the remodeled kitchen. The south wall was rebuilt. The kitchen contains a replacement nine-light casement window and the living area contains a new three-part bay window, replacement rear door, original fireplace, and replacement six-over-six double-hung window. At the western end of the addition are a full bathroom and small laundry room, accessible via a small vestibule that also connects to the brick section. The bathroom and laundry room were remodeled in 2008. A small enclosed room on the eastern end of the addition serves as the main entrance into the dwelling. A shed-roof overhang supported by two spindled posts covers the entryway. The room has an original wood, eight-light, porch door and two replacement six-over-six double hung windows.

The construction date of the front porch is unknown, though its Victorian-era detailing is typical of the late nineteenth century. The six-bay porch, now screened in, is supported by chamfered posts with detailed brackets and the handrail features a balustrade of jig-sawn cutouts. The porch ceiling is covered with beaded boards.

The following outbuildings are organized in chronological order by contributing and non-contributing status.

Contributing Outbuildings

Smokehouse (contributing building)

Directly east of the house is a frame smokehouse, constructed ca. 1830. The one-room building is clad in hand hewn wood weatherboards and the front-gable roof is sheathed in wood shake shingles.

Springhouse (contributing building)

A springhouse, constructed ca. 1830, is located northeast of the house, alongside a stream that runs through the northern section of the property. The building has a fieldstone foundation, frame walls, and metal gabled roof.

Root Cellar (contributing building)

Behind the house stands a small root cellar, which appears to have been built ca. 1830 and was expanded in the late nineteenth century. The original, rear section has a stone foundation and is clad in hand-hewn weatherboard, similar to the boards found on the smokehouse. The front section has a concrete foundation and is clad in narrower weatherboard. The front gable roof is sheathed in metal. Two doors are located on the later north elevation, facing the house. A wood paneled cellar door is located down a small flight of steps and is covered by a shed-roof awning

George Washington Rader House

Botetourt County, VA

County and State

supported by log posts. A vertical-wood door is located in the upper level of the building, next to the awning.

Barn (contributing building)

Name of Property

The largest building on the George Washington Rader Farm is the barn, which appears to have been constructed in the mid- to late nineteenth century. The post and beam barn is clad in vertical wood siding, painted red. The eastern half of the barn is built into the hillside and has a large side gable roof and cut stone foundation. Large sliding barn doors on the eastern elevation open onto the hillside. The western half of the barn is on flatter ground, shows no foundation, and has a large shed roof. There are sliding barn doors on the lower level of both the north and south elevations, connecting the interior feeding troughs and animal stalls to the fenced cattle yard. A second-story opening is located in the center of the western elevation, likely leading to a hay loft. There are no windows on any of the barn elevations.

Harness Repair Shop (contributing building)

East of the house and south of the springhouse is a small frame building that, based on the equipment found inside, once functioned as a harness repair shop. According to the property owner, it was constructed ca. 1875. It has vertical wood board siding and a gable roof sheathed in metal. A single paneled wood door is located on the southern gable end and a single window opening is found in the western elevation.

Granary (contributing structure)

Near the middle of the agricultural outbuildings, south of the house, is a drive-through granary. The ca. 1890 structure has a wood frame, which is clad in vertical wood boards painted red. The front gable roof is sheathed in slate shingles. The eastern half of the building contains the bins once used for storing grain while the western half of the structure was the passage through the building.

Corn Crib (contributing structure)

South of the granary is the corn crib, which appears to have been constructed around the same time, ca. 1890. It has a similar frame structure with a front gable roof and a drive-through passage. The southeast corner of the structure is clad in narrow horizontal wood slats, typical of wooden corncribs, and the remaining elevations are clad in the same horizontal wood boards found on the granary.

Woodshed (contributing building)

The woodshed, constructed ca. 1900, is located adjacent to the east of the smokehouse. The building has a shallow shed roof with metal sheathing and a frame structure clad in vertical wood boards. It is two bays wide and has two long narrow openings on the tallest, eastern elevation. Two hinged wood doors are located on the north elevation.

Non-contributing outbuildings

Garage (non-contributing building)

The two-story, front-gable, concrete block garage was constructed in 1946. The main (west) elevation contains a wood garage door and wood paneled pedestrian door on the first floor, and a

George Washington Rader House

Name of Property

Botetourt County, VA

County and State

single one-over-one wood window in the center of the second floor. There are two one-over-one wood windows in the second floor of both the north and south elevations. On the rear of the building is a two-story frame porch with a shed roof, which provides access to the upstairs living quarters.

Sheds (non-contributing buildings – 3)

There are three mid-twentieth-century frame sheds located among the larger agricultural outbuildings. Shed One, located near the feeding shed, has a front gable, corrugated and standing seam metal roof. The walls are clad in horizontal weatherboard and wide vertical boards. The door, located on the north gable end, consists of two vertical wood doors. Shed Two is located near the corn crib and has a shed roof with corrugated metal roofing. It is two bays wide and is clad in wide vertical boards on three sides. Shed Three, located up the hill between the barn and pole barn, is a frame gable roof building with wide vertical boards and a standing seam metal roof. Two hinged doors are located on the east elevation and one is located on the north, gable end.

Equipment Shed (non-contributing building)

Located just south of the barn is a large, mid-twentieth-century equipment shed. It was constructed using log and frame and is clad in vertical wood boards. The shed roof is clad in standing seam metal. There are shed roof additions on the north, east and south elevations of the building.

Equipment Shed and Shop (non-contributing building)

Located on the west side of the driveway, closest to the house is an equipment shed and shop, constructed ca. 1980. The five-bay, wood frame building is clad in vertical wood boards and has a metal shed roof with a narrow pent roof on the northern four bays. The southernmost bay is enclosed and has a large metal garage door on the eastern, main elevation that leads to an enclosed shop.

Arched Bale Storage Shed (non-contributing structure)

The corrugated metal shed was constructed ca. 1980. The structure has an arched opening approximately 40 feet wide and is approximately 100 feet in length.

Feeding Shed (non-contributing building)

The feeding shed, constructed ca. 1980, is a wood pole frame building with a gabled metal roof.

Silo (non-contributing structure)

The concrete silo was constructed ca. 1980 adjacent to the feeding shed.

Pole Barn (non-contributing building)

Adjacent to the arched bale storage shed is a pole barn with a gabled metal roof. It was constructed in 1997.

George Washington Rader House	Botetourt County, VA
Name of Property	County and State
8. Statement of Significance	
Applicable National Register Criteria (Mark "x" in one or more boxes for the criteria qualifying the propert listing.)	ty for National Register
A. Property is associated with events that have made a signi broad patterns of our history.	ficant contribution to the
B. Property is associated with the lives of persons significant	nt in our past.
C. Property embodies the distinctive characteristics of a type construction or represents the work of a master, or posses or represents a significant and distinguishable entity who individual distinction.	sses high artistic values,
D. Property has yielded, or is likely to yield, information im history.	portant in prehistory or
Criteria Considerations (Mark "x" in all the boxes that apply.)	
A. Owned by a religious institution or used for religious pur	poses
B. Removed from its original location	
C. A birthplace or grave	
D. A cemetery	
E. A reconstructed building, object, or structure	
F. A commemorative property	
G. Less than 50 years old or achieving significance within the	he past 50 years

Botetourt County, VA County and State

orge Wa	shington Rad	er House			
(Enter o	of Significand categories from HITECTURE	m instructi	ions.)		
	of Significan 0–ca. 1930	ce			
	cant Dates	_			
ca. 182 ca. 182 ca. 192					
(Compl	cant Person ete only if Cr		s marked a	above.)	
Cultura	al Affiliation				
N/A		_			
September 1	ect/Builder Samuel				

George Washington Rader House

Botetourt County, VA
County and State

Name of Property

Statement of Significance Summary Paragraph (Provide a summary paragraph that includes level of significance, applicable criteria, justification for the period of significance, and any applicable criteria considerations.)

The George Washington Rader House is locally significant under Criterion C for architecture. Evaluated within the context of Botetourt County, each addition to the George Washington Rader House reflects the changing construction methods and architectural preferences of rural Western Virginia. The earliest section of the house was initially a two-story log house, built before 1820. The area was gradually being settled and log construction was a readily available method of construction in this sparsely settled region. As the area became more permanently inhabited, frame and brick construction methods became more widely used. In ca. 1830, a brick section, connected to the log section with a frame hyphen, nearly tripled the size of the house. The house geometry generally remained the same until the early twentieth century, when a large one-story rear addition provided the owners with modern conveniences including plumbing for an attached kitchen and bathroom. In a single dwelling, three methods of construction—log, frame and brick—exhibit the evolution of architectural preferences of a prominent family, and the changing economy and building resources of the region. Furthermore, the collection of agricultural outbuildings is representative of the farm's evolution through more than a century of family farming. The period of significance, ca. 1820—ca. 1930, encompasses the major renovations and improvements made by the Rader inhabitants.

Narrative Statement of Significance (Provide at least one paragraph for each area of significance.)

The George Washington Rader House is named after the property's most prominent owner. George W. was a son of Adam Rader, patriarch to the Rader family in Botetourt County. Orphaned while emigrating from Germany in 1769 when he was eight years old, family history recounts that Adam eventually ran away from indentured servitude to the Shenandoah Valley, where he established himself as a saddle and harness maker. He served in the Revolutionary War and in 1789 married Mary Hotzenpiller. In 1801, Adam and Mary moved their family, then consisting of six children including George W., from the Shenandoah Valley to Botetourt County, Virginia (Botetourt County Heritage Book Committee 2001:194).

Botetourt County had just been established only thirty years prior to the Raders' arrival by primarily Scotch-Irish and German settlers. Troutville, where the Rader property is located, was a rich farming area settled by the German Dunkards. Fertile land led to a prosperous agricultural economic base for the region. Hemp, tobacco, wheat, corn, fruits and vegetables as well as dairy and cattle farms were found throughout the county. Additionally, the region contained several transportation routes, including the James River and turnpike roads, making Botetourt County a key thoroughfare in the broader region (Hill Studio 2008:10). During the Colony to Nation period, 1751-1789, log was the primary building material among the Scots-Irish and German settlers. Log was the most readily available building material during this period of transience; sawmills and brickyards had not yet been established locally (Hill Studio 2008:16).

George Washington Rader House

Botetourt County, VA

Name of Property

By the time the Raders moved to Botetourt, the County had begun to substantially increase in population and prosperity. This period of time is classified as the Early National Period (1790-1829). The population of Botetourt County during this time period increased by 55 percent, as more northerners migrated south and wealthy eastern Virginian families moved west. The earliest Botetourt speculators were selling land for profit as they continued west into the frontier and the wealthiest landowners bought and settled the larger and better lands (Hill Studio 2008:18).

Adam and Mary Rader raised nine children in total. Their fourth child, George W., was born in June 1797 and was four years old when his family moved to Botetourt County. In December 1819, at the age of 22, George W. married Susanna "Susan" Kessler (Botetourt County Heritage Book Committee 2001:194). The exact year in which George W. and Susan moved into what was initially a two-story log cabin, is unclear. According to files of the Virginia Department of Historic Resources, George W. and Susan moved into the house, which initially belonged to Susanna's parents, soon after they married (Pulice 2007). However, the first deed, recorded in 1824, noted that the property "is part of the tract of land whereon the said Keslar [sic] now lived." According to this transaction, John and Mary Kessler sold to their son-in-law an 81-acre property for \$1,215 (Botetourt County Deed Book 16:214). The log house, likely built prior to 1820, had a simple one-room layout with a second-story loft and an exterior end chimney, typical of the log houses built during the Early National Period (Hill Studio 2008:23).

The Antebellum Period, from 1830 to 1860, showed continued prosperity and growth in Botetourt County, as well as in Virginia as a whole. As the County became more populated with permanent settlers, a wider variety of building materials became more readily available. Brick, frame and masonry construction grew in popularity (Hill Studio 2008:34). With four children by 1829, George W. and Susan Rader soon began to expand their small log house. In ca. 1830, they added the small two-story addition on the rear of the log section and built the two-story brick section and frame hyphen. They also added a front porch, which originally had a flat roof as evidenced by the second story door in the brick section.

Gaining popularity in the Upland South and Midwest regions during this time was the center-passage, or I-house plan (Hill Studio 2008:35). Based on the spacing and usage of the rooms in this house, it appears as though the Raders were aware of this emerging trend, as the log and brick sections served as the main rooms, while the narrower hyphen connected the two. The brick section and chimneys are believed to have been laid by George W.'s younger brother, Samuel Rader, who was a prominent brick maker, mason and builder. The construction of over a dozen residences and at least one church is credited to Samuel (Pulice 2007). The use of brick during this period reflected prosperity, as it was more expensive than frame and log. Historical records show that the Raders were a prominent and prosperous family. George W. was active in the community and amassed a significant landholding during his lifetime. The large brick addition laid in the Flemish Bond pattern likely boosted their prominence in the community.

Agriculture in Botetourt remained the County's primary economic base. Farming practices throughout the country were advancing as information was becoming more easily disseminated

George Washington Rader House

Name of Property

Botetourt County, VA

County and State

(Hill Studio 2008:29). The small support buildings around the house, including the smokehouse, springhouse, and root cellar, were all constructed ca. 1830 (Pulice 2007; pers. comm. Jack Rader, 9 Dec 2013). According to the 1850 agricultural census, George W. had 180 improved and 88 unimproved acres, 22 cows, and 20 pigs. Compared to their neighbors, the size of the farm and the livestock counts were average. George W. appeared to focus on growing wheat, Indian corn, and oats, as they produced more bushels of each crop than their eight closest neighbors and more than the majority of the farms in the area. The cash value of the farm was larger than the majority of their neighbors (U.S. Census Bureau 1850). By 1860, production appeared to have slowed down. George W. had acquired 300 acres, but he had almost half the number of cows and only a fourth the pigs. He was still growing the same crops, but the amount produced, along with the size of the farm and number of livestock, was average when compared to the surrounding farms (U.S. Census Bureau 1860).

Between 1866 and 1916, the average size of farms decreased while the number of farms increased; corn, wheat and hay production increased while oat production decreased; and orchard production was introduced to Botetourt County (Hill Studio 2008:42). George W.'s farm generally followed these trends observed across the county. According to the agricultural census, George W.'s farm decreased from 300 acres in 1860 to 215 acres in 1880. He doubled his corn production, tripled his hay production and quadrupled his wheat production. Unlike the region as a whole, he also slightly increased his oats production. George W. had an apple orchard by 1860, which was slightly more profitable than most neighboring farms (U.S. Census Bureau 1860, 1880). According to the Hill Studio report, most agricultural buildings in the County were constructed during this time period (Hill Studio 2008:42). The bank barn, harness repair shop, wood shed, granary, and corncrib on George W.'s farm were all constructed between ca. 1860 and 1900 (Pulice 2007; pers. comm. Jack Rader, 9 Dec 2013).

Although farming was his main occupation, George W. Rader was a very active member of society. The Lutheran Church played a large role in George W.'s life. After joining the congregation at Brick Union Church, George W. was elected as one of the officers of the congregation, a position he served his entire life (Leslie 1910). The original Brick Union Church building was constructed ca. 1830, with George W. Rader and two others named as trustees in the deed (Stoner 1962:379). A 1910 history of the Evangelical Lutheran Church, notes that

His home was 'given to hospitality,' and under his roof the weary pastor, tired by the arduous duties of his large parish, found at all times a cordial welcome. Mr. Rader was a man of good judgment and fine natural endowments, though his education was only that of the crude public school of his day. He was frequently called upon to write articles of agreement for his neighbors. He also wrote his grandfather's will (Leslie 1910).

George W. was among the original members of the Board of Trustees for the Virginia Institute, which would later become Roanoke College. His son, John K. Rader, attended the institute in the 1840s; he went on to become a reverend. Founded by two Lutheran pastors in 1842, the Virginia Institute was a school for boys to prepare them for Gettysburg College and its seminary. The school was incorporated as the Virginia Collegiate Institute in 1845 and, two years later, it was

George Washington Rader House

Name of Property

Botetourt County, VA

County and State

relocated to Salem, Virginia (Roanoke College 2013:n.p.). The move was precipitated by a decline in enrollment, which the Trustees believed was due to the institution's remote location. Rader was appointed to the Building Committee, which facilitated the move from the remote Shenandoah Valley to Salem. The building committee purchased land at \$100 per acre and contracted the construction of what is now the Administration Building. In 1853, it became Roanoke College. George W. served on the Roanoke College Board of Trustees until 1870 (Woodie 1984:5).

George W. acquired and conveyed many parcels of land during the nineteenth century. By the end of the century, the farm comprised 260 acres. His wife, Susan, died in January 1887, at the age of 85. George W. lived for another seven years, passing away in 1894 at the age of 97, completely blind. Their daughter, Eliza Jane Rader Linkenhoker, cared for her father until his death (Botetourt County Heritage Book Committee 2000:194). Subsequent to his death, the property was the subject of a chancery court decision between William R. Rader, George W.'s son, and Eliza Linkenhoker, George W.'s daughter. The deed, recorded three years later, did not explain the purpose of the 1894 court case, but documented that Eliza Linkenhoker ultimately purchased the property for \$5,450 (Botetourt County Deed Book 55:592). Widowed, Eliza moved into the farm with her family, which at that time consisted of her son, William P., and two daughters, Clauda and Bell (U.S. Census Bureau 1900).

Both daughters eventually married. William P., unmarried, continued to farm the property and to care for his mother. In June 1922, two years before her death, Eliza conveyed the property to her son William,

for and in consideration of love and affection which the said party of the first part has for the said party of the second part, and for the further consideration of the party of the second part, providing a home, maintenance and comfortable support to the said party of the first part for and during her life time, consistent to her station in life, including doctor bills, nursing in sickness, all medicines necessary during the lifetime of the said party of the first part, and at her death all funeral and burial expenses and a suitable monument to be erected at her grave by the said party of the second part (Botetourt County Deed Book P:454).

During the period of time spanning World War I and World War II, farming in Botetourt County declined. The Hill Studio report explains that the acres farmed and number of farms decreased, though the average size farm increased likely due to the gradual consolidation of landholdings by wealthier farmers. The report also notes that "dairy farming became more widespread during this time as agricultural practices shifted from a diversified economy to a single crop or product" (Hill Studio 2008: 52). The cattle business that exists on the Rader farm today was likely established during this period of time. It was during the Linkenhoker tenure on the farm that the one-story rear addition was constructed (pers. comm. Jack Rader, 9 Dec 2014). Though remodeled today, it was constructed to provide modern amenities, including an attached year-round kitchen and bathroom.

George Washington Rader House

Botetourt County, VA
County and State

Name of Property

By 1930 William Linkenhoker's sister, Margaret Linkenhoker, had moved to the Rader farm (United States Census 1930). William lived on the property until his death ca. 1945. Through his will, he bequeathed the property to his sister, Margaret Linkenhoker. In the same year, Margaret sold the 260-acre property to Frank Reid for \$30,000. The sale included "all farm machinery, equipment and tools, and the 1927 Model Chevrolet touring car, and two horses and fifty two head of cows, cattle and calves, and all hay, feed and straw and grain on said farm...together with the undivided interests in a certain binder and threshing machine; and also any other tangible personal property outside of the dwelling house," which was valued at \$4000 (Botetourt County Deed Book 94:463).

According to the current property owner, Frank was an attorney from New York City, making this sale the first outside the Rader family. Frank constructed the concrete block and frame garage in 1946, the only structure built during his ownership of the farm. The following year Frank sold the property to William Reid, president of the Bank of Troutville, for \$24,760. The property was surveyed and the sale included a 230.6-acre tract "and all machinery and equipment now on said farm and used as part of the farm operations thereon" (Botetourt County Deed Book 98:258).

Within six months, the property was sold to Karl E. and Lucille L. Rader, thereby returning the farm to the Rader Family. Purchased for \$35,000, the property included 230.6 acres and all farm equipment (Botetourt County Deed Book 99:189). Karl was a great grandson of George W. Rader through his mother's side. Karl's mother was Ada Roberta "Bert" Rader, daughter of William Rowland Rader, who was a son of George W. Rader. Karl's father was John Gideon Rader, son of Simon Peter Rader, who was a son of Samuel Rader, mason and younger brother of George Washington. John Gideon Rader and Bert Rader were second cousins since their grandfathers were brothers (Botetourt County Heritage Book Committee 2001:194).

In 1978, Jack Rader purchased the 230.6-acre property from his parents, Karl and Lucille (Botetourt County Deed Book 224:469). Karl continued to farm the property into the 1980s; in 1989 he passed away at the age of 89. Lucille lived until 2006, passing away only two weeks prior to her 104th birthday. Jack farmed the property with his father, but lived down the road with his wife, Gale, and their five children. Several outbuildings were constructed during his ownership of the farm, including storage and equipment sheds, a silo and feeding shed, and a pole barn. Jack, who still owns and operates the farm today, extensively renovated the house in 2008. It is used today as a guest house and for Rader family functions.

The house's architectural integrity and physical characteristics now encapsulates a century of construction methods and technology as practiced by rural farming families in Botetourt County. The original, V-notched, hewn log section with a single living area on the first floor and sleeping loft above it is reflective of the vernacular construction practices of the early nineteenth century as well as the relative economic and social standing of the Rader family at the time. That their fortunes improved within just a decade is demonstrated by the ca. 1830 frame hyphen and brick two-story section. The brick was a more substantial and expensive material, and the façade portion used Flemish bond, which required considerable skill; both were meant to convey a sense

George	Washington	Rader	House
--------	------------	-------	-------

Botetourt County, VA
County and State

Name of Property

of social and economic status. The family's choice of the popular I-house form in the design of their dwelling's expansion further conveys this status.

The Rader family continued farming through the nineteenth century, and even kept the family farmstead intact through the disruptive years of the Civil War and the decades of economic hardship that followed. It is not known why the farm decreased from 300 acres in 1860 to 210 in 1880, but by the end of the century, the farm encompassed 260 acres. Improvements such as the harness repair shop, granary, and corn crib represented not only an ability to continue investing in the family's farming operation, but adaptation to changing agricultural practices. This trend continued through the end of the property's period of significance. By 1930, the family appears to have transitioned to raising cattle in concert with a larger trend across Botetourt County toward dairy farming. Their continued success at farming was evidenced by their ability to invest in another expansion to the dwelling that included modern plumbing and kitchen conveniences.

The property today retains integrity of location, setting, design, workmanship, materials, feeling, and association that together convey its architectural significance as an evolved farmstead that has endured for almost two centuries of continual operation.

George	Washington Rader House	
Name of P	roperty	

Botetourt County, VA
County and State

9. Major Bibliographical References

Bibliography (Cite the books, articles, and other sources used in preparing this form.)

- "A Brief History of the College." Roanoke College. 2013. http://roanoke.edu/About_Roanoke/Brief_History.htm.
- Botetourt County Deeds. Available through the Botetourt County Circuit Court, Fincastle, Virginia. Visited 10 Dec. 2013.
- Botetourt County Heritage Book Committee. <u>Botetourt County, Virginia Heritage Book</u> 1770-2000. Summersville, WV: Walsworth Publishing Company, 2001.
- Hill Studio, P.C. <u>Architectural Survey of Botetourt County, Virginia</u>. Prepared for the Virginia Department of Historic Resources. Roanoke, VA: Hill Studio, 2008.
- Leslie, E.W., Reverend, A.M. "Rader, George W," in <u>History of the Evangelical Lutheran Church in Botetourt County Virginia.</u> 1910, pp. 144-146. Copy of excerpt found in "Brugh Collection, #12 Rader Family" files of the Fincastle Library Genealogy Room. Visited 10 Dec. 2013.
- Pulice, Michael. "George Washington Rader House" (DHR ID: 011-0058). Architectural Survey Form. Richmond, VA: Virginia Department of Historic Resources, 2007.
- Stoner, Robert Douthat. A Seed-Bed of the Republic: A Study of the Pioneers in the Upper (Southern) Valley of Virginia. Roanoke: Roanoke Historical Society. 1962.
- Woodie, Rebekah. "Bringing the College to Salem." Roanoke College Alumni Newsletter. March 1984: 5.
- U.S. Census Bureau. 1850. "Agriculture Schedule." District 8, Botetourt, Virginia. <u>Selected U.S. Federal Census Non-Population Schedules</u>, 1850-1880. Accessed via Ancestry.com at <www.ancestry.com> on 25 Dec. 2013.
- ---. 1860. "Agriculture Schedule." District 8, Botetourt, Virginia. <u>Selected U.S. Federal Census Non-Population Schedules</u>, 1850-1880. Accessed via Ancestry.com at www.ancestry.com on 25 Dec. 2013.
- ---. 1880. "Agriculture Schedule." Amsterdam, Botetourt, Virginia. <u>Selected U.S. Federal Census Non-Population Schedules</u>, 1850-1880. Accessed via Ancestry.com at www.ancestry.com on 25 Dec. 2013.

George Washington Rader House Name of Property	_	Botetourt County, VA
1900. "Population Schedule." Amste	erdam Magisterial District, Bot	
Virginia. Twelfth Census of the Uni	하셨다고 하면 1 없는 사람들 들어가면 하고 아이 아무래 하는데 하나 아이들이 하고 보고 있다면 하다 하는데	generalise was in the contracting plant and the second
<www.ancestry.com> on 25 Dec. 20</www.ancestry.com>	013.	
1930. "Population Schedule." Amste	erdam Magisterial District, Bot	etourt County.
Virginia. Fifteenth Census of the Ur		2
<www.ancestry.com> on 25 Dec. 20</www.ancestry.com>	013.	des autorités des la restant de l'unifolité de l'est de l
Previous documentation on file (NPS)):	
preliminary determination of indiv		een requested
previously listed in the National R	Legister	
previously determined eligible by	the National Register	
designated a National Historic Lar	ndmark	
recorded by Historic American Bu recorded by Historic American En	nidings Survey #	_
recorded by Historic American La		
recorded by Thistorie Timerican Ed	mascape survey "	-
Primary location of additional data:		
X State Historic Preservation Office	•	
Other State agency		
Federal agency Local government		
University		
Other		
Name of repository: Virginia Department	artment of Historic Resources,	Richmond, Virginia
• • •		
Historic Resources Survey Number (i	f assigned): <u>DHR No. 011-005</u>	58
10. Geographical Data		
Acreage of Property 120		
Use either the UTM system or latitude/l	ongitude coordinates	
Latitude/Longitude Coordinates Datum if other than WGS84:		
(enter coordinates to 6 decimal places)		
1. Latitude: 37.454568	Longitude: -79.829459	
2 Latitude: 37 449745	Longitude: -79.826094	

George Washington Rader I	House		Botetourt County, VA
Name of Property			County and State
3. Latitude: 37.446442	L	ongitude: -79.831934	
4. Latitude: 37.446484	L	ongitude: -79.832463	
5. Latitude: 37.447627	Longitude: -	79.834506	
6. Latitude: 37.449272	L	ongitude: -79.836245	
7. Latitude: 37.449853	L	ongitude: -79.835475	
8. Latitude: 37.450269	L	ongitude: -79.836831	
Or UTM References Datum (indicated on US	GS map):		
NAD 1927 or	NAD 1983	3	
1. Zone:	Easting:	Northing:	
2. Zone:	Easting:	Northing:	
3. Zone:	Easting:	Northing:	
4. Zone:	Easting:	Northing:	

Verbal Boundary Description (Describe the boundaries of the property.)

The National Register boundary for the George Washington Rader House encompasses approximately 120 acres and follows parcel boundaries and tree lines as shown on the attached maps. Starting at the northeastern corner of the parcel boundary on Lee Highway, the National Register boundary follows the parcel boundary approximately 1,860 feet southeast to a small creek bed near the southeastern corner of the property. The boundary then turns southwestward and travels approximately 2,700 feet along the creek bed and tree line to the southwest corner of the parcel, where a fence along the parcel boundary extends north. The boundary follows the fence line approximately 1,130 feet before pivoting westward and extending approximately 580 feet to the edge of a small wooded patch along Nace Road. The boundary pivots northward and travels 820 feet along the tree line. The National Register boundary then follows the parcel boundary as it pivots east-northeastward and extends 315 feet, then turns north-northwestward and extends 385 feet to meet with Lee

George	Washington	Rader	House
Name of F	roperty		

Botetourt County, VA

County and State

Highway. Lastly, the boundary follows the southern shoulder of Lee Highway for approximately 2,400 feet to meet with the beginning point.

Boundary Justification (Explain why the boundaries were selected.)

The National Register boundary for the George Washington Rader House includes all the known historic resources and a majority of the remaining agricultural land surrounding the farmstead, which was associated with George Washington Rader during the period of significance. The setting provides a valuable context for understanding the scale of the farm and the significance of the house and contributing agricultural buildings.

name/title: Lindsey Allen organization: Johnson, Mirmiran & Thompson street & number: 1600 Market Street city or town: Philadelphia state: PA zip code: 19103 e-mail: lallen@jmt.com telephone: 267-256-0300 date: January 2014

Additional Documentation

Submit the following items with the completed form:

- Maps: A USGS map or equivalent (7.5 or 15 minute series) indicating the property's location.
- **Sketch map** for historic districts and properties having large acreage or numerous resources. Key all photographs to this map.
- Additional items: (Check with the SHPO, TPO, or FPO for any additional items.)

Photographs

Submit clear and descriptive photographs. The size of each image must be 1600x1200 pixels (minimum), 3000x2000 preferred, at 300 ppi (pixels per inch) or larger. Key all photographs to the sketch map. Each photograph must be numbered and that number must correspond to the photograph number on the photo log. For simplicity, the name of the photographer, photo date, etc. may be listed once on the photograph log and doesn't need to be labeled on every photograph.

George Washington Rader House

Name of Property

Photo Log

Name of Property: George Washington Rader House

City or Vicinity: Fincastle

County: Botetourt

State: VA

Photographer: Lindsey Allen

Date Photographed: December 9, 2013

Description of Photograph(s) and number, include description of view indicating direction of camera:

1 of 33. Facing south, main, elevation of the George Washington Rader House

2 of 33. Facing west, elevation of the George Washington Rader House.

3 of 33. Facing north, rear, elevation of the George Washington Rader House.

4 of 33. Facing east, west elevation of the George Washington Rader House.

5 of 33. Interior of log section, first floor, facing east.

6 of 33. Interior of log section, second floor, facing northwest.

7 of 33. Interior of log section, second floor, facing west.

8 of 33. Interior of log section, attic, facing east.

9 of 33. Interior of frame hyphen, first floor, facing southwest.

10 of 33. Interior of frame hyphen, second floor, facing east.

11 of 33. Interior of brick section, first floor, facing west.

12 of 33. Interior of brick section, first floor, facing southeast.

13 of 33. Interior of brick section, second floor, facing west.

14 of 33. Interior of brick section, second floor, facing northwest.

15 of 33. Interior of rear addition, facing west.

Botetourt County, VA
County and State

George Washington Rader House

Name of Property

16 of 33. Interior of eastern addition, facing south.

- 17 of 33. Root cellar, facing southeast.
- 18 of 33. Springhouse, facing northeast.
- 19 of 33. Wood shop and smokehouse, facing southwest.
- 20 of 33. Barn, facing south-southeast.
- 21 of 33. Barn, facing northeast.
- 22 of 33. Harness repair shop, facing east-northeast.
- 23 of 33. Granary, facing north.
- 24 of 33. Corn crib, facing south.
- 25 of 33. Garage, facing east.
- 26 of 33. Shed two, facing west.
- 27 of 33. Shed three, facing east.
- 28 of 33. Equipment shed, facing east.
- 29 of 33. Feeding shed and silo, facing south.
- 30 of 33. Equipment shed and shop, facing southwest.
- 31 of 33. Arched bale storage shed and pole barn, facing south-southeast.
- 32 of 33. Overview of the George Washington Rader House from Lee Highway, facing south-southeast.
- 33 of 33. Overview of the agricultural outbuildings from near the George Washington Rader House, facing south-southeast.

Paperwork Reduction Act Statement: This information is being collected for applications to the National Register of Historic Places to nominate properties for listing or determine eligibility for listing, to list properties, and to amend existing listings. Response to this request is required to obtain a benefit in accordance with the National Historic Preservation Act, as amended (16 U.S.C.460 et seg.).

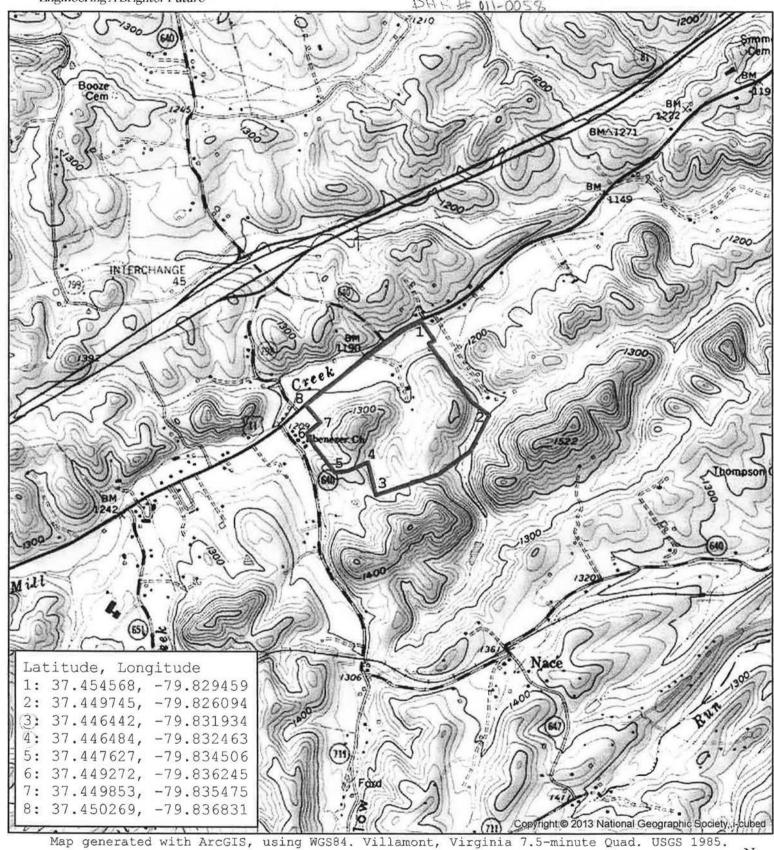
Estimated Burden Statement: Public reporting burden for this form is estimated to average 100 hours per response including time for reviewing instructions, gathering and maintaining data, and completing and reviewing the form. Direct comments regarding this burden estimate or any aspect of this form to the Office of Planning and Performance Management. U.S. Dept. of the Interior, 1849 C. Street, NW, Washington, DC.

Botetourt County, VA
County and State



RESOURCE LOCATION MAP

George Washington Rader House Fincastle, Botetourt County, Virginia



Legend

National Register Boundary

Scale

0.375


Miles

0.75



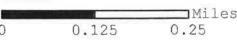
RESOURCE LOCATION MAP

George Washington Rader House Fincastle, Botetourt County, Virginia



Map generated with ArcGIS, using WGS84

Legend



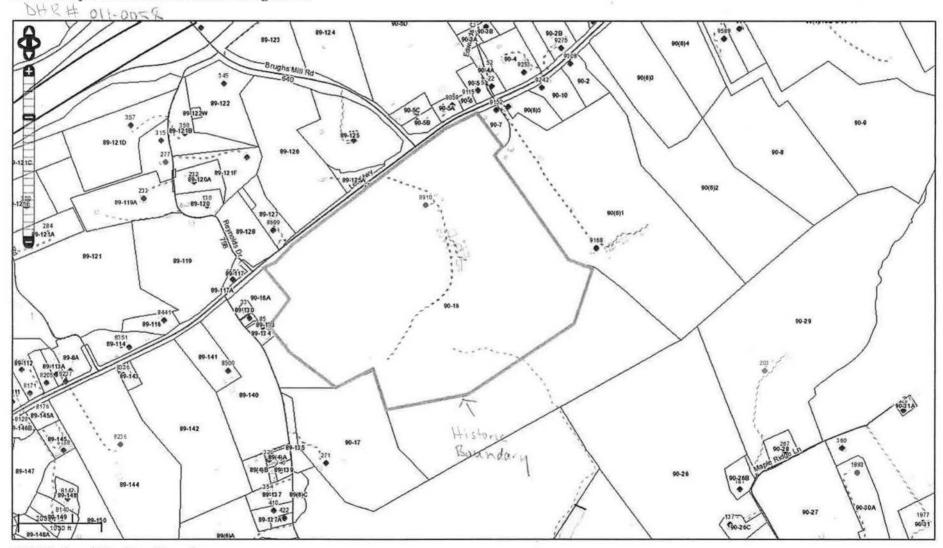


GEORGE WASHINGTON RADER HOUSE

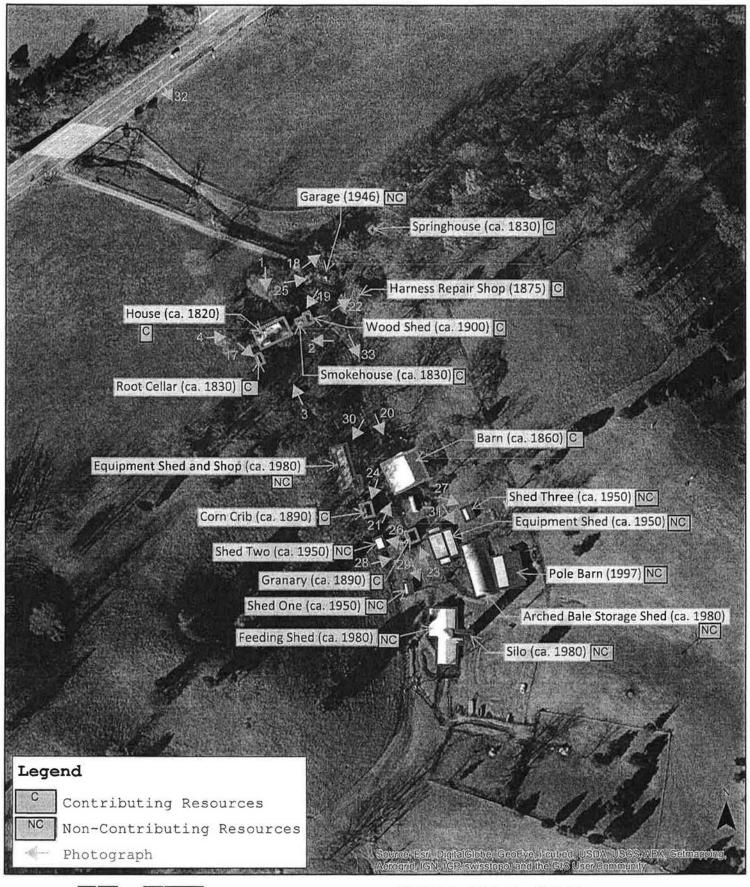
Esteraure (annual /A LEGAL NOTIFICATION FORM

Tax Parcel Map ₩90-16

Source: http://www.botetourt.interactivegis.com/



National Register Boundary

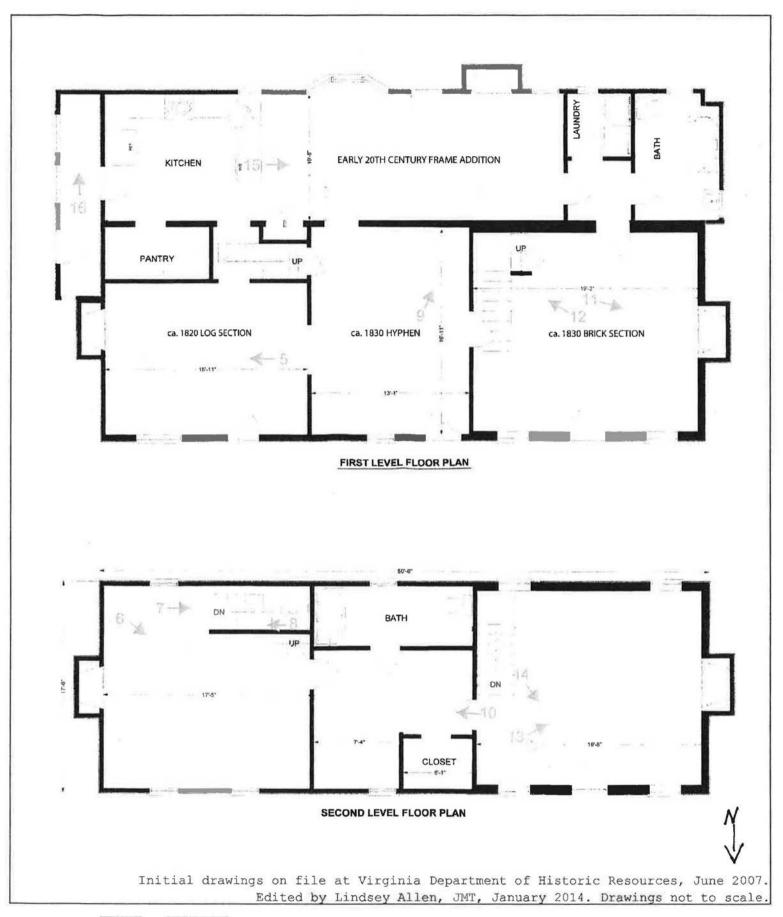




SITE MAP AND PHOTOGRAPH LOCATION KEY

George Washington Rader House

DHR HOH. 0058





SKETCH PLAN AND PHOTOGRAPH LOCATION KEY

George Washington Rader House



































































UNITED STATES DEPARTMENT OF THE INTERIOR NATIONAL PARK SERVICE

NATIONAL REGISTER OF HISTORIC PLACES EVALUATION/RETURN SHEET

REQUESTED ACTION: NOMINATION	
PROPERTY Rader, George Washing NAME:	ton, House
MULTIPLE NAME:	
STATE & COUNTY: VIRGINIA, Boteto	ourt
DATE RECEIVED: 7/09/14 DATE OF 16TH DAY: 8/19/14 DATE OF WEEKLY LIST:	DATE OF PENDING LIST: 8/04/14 DATE OF 45TH DAY: 8/25/14
REFERENCE NUMBER: 14000525	
REASONS FOR REVIEW:	
APPEAL: N DATA PROBLEM: N LANDOTHER: N PDIL: N PERSEQUEST: N SAMPLE: N SLR	
COMMENT WAIVER: N VACCEPT RETURN REJECT 8.25.14 DATE	
ABSTRACT/SUMMARY COMMENTS:	
Entered in The National Register of Historic Places	
RECOM./CRITERIA	
	DISCIPLINE
	DISCIPLINE
DOCUMENTATION see attached commen	· ·
DOCUMENTATION SEE attached COMME	ILS I/N SEE ALLACHED BLK I/N

If a nomination is returned to the nominating authority, the nomination is no longer under consideration by the NPS.



COMMONWEALTH of VIRGIN

Department of Historic Resources

Molly Joseph Ward Secretary of Natural Resources 2801 Kensington Avenue, Richmond, Virginia 23221

Julie V. Langan Director

NATIONAL PARK

Tel: (804) 367-2323 Fax: (804) 367-2391 www.dhr.virginia.gov

July 2, 2014

Mr. Paul Loether
Chief, National Register of Historic Places and National Historic Landmarks Programs
National Park Service 2280
National Register of Historic Places
1201 "I" (Eye) Street, N.W.
Washington D.C. 20005

RE: George Washington Rader House, Botetourt County; Norfolk Auto Row Historic District, City of Norfolk; Pierce Street Historic District, City of Lynchburg; Prices Fork Historic District 2014 Boundary Increase, Montgomery County; Williamston-Woodland Historic District, City of Norfolk, Virginia

Dear Mr. Loether:

The enclosed nominations, referenced above, are being submitted for inclusion in the National Register of Historic Places. The nominations have been considered, and approved, by the State Review Board and the SHPO has recommended them for listing. Any letters of comment or objection have been copied at the end of the nomination material, along with any FPO notification letters.

Should you have any questions, please do not hesitate to contact me. My direct phone line is 804-482-6439.

Sincerely,

Lena Sweeten McDonald National/State Register Historian

Enclosures

Fax: (757) 886-2808