S Form 10-900 t. 1990)	OMB No. 10024-00
ited States Department of the Interior	NULLIVEN
a form is for use in nominating or requesting determinations for individual prop onal Register of Historic Places Registration Form (National Register Bulletin 16 entering the information requested. If an item does not apply to the property bu itectural classification, materials, and areas of significance, enter only categor	SA). Complete each item by marking "x" in the appropriate box of eing documented, enter "N/A" for "not applicable." For functions ies and subcategories from the instructions. Place additional
ies and narrative items on continuation sheets (NPS Form 10-900a). Use a typ	ewriter, word processor, or computer, to complete all items.
er names/site number <u>Crandell Barn</u> , 167-353-	6000S
Location	
eet & number 6400 East Organ Church Road	N/A not for publication
or town_Blackhawk	🖄 vicinity
e Indiana code IN county Vigo	
	code <u>167</u> zip code <u>47802</u>
State/Federal Agency Certification As the designated authority under the National Historic Preservation Act, as request for determination of eligibility meets the documentation standard Historic Places and meets the procedural and professional requirements set	amended, I hereby certify that this X nomination Is for registering properties in the National Register of torth in 36 CFR Part 60. In my opinion, the property
State/Federal Agency Certification As the designated authority under the National Historic Preservation Act, as request for determination of eligibility meets the documentation standard	amended, I hereby certify that this X nomination Is for registering properties in the National Register of torth in 36 CFR Part 60. In my opinion, the property at this property be considered significant onal comments.)
State/Federal Agency Certification As the designated authority under the National Historic Preservation Act, as request for determination of eligibility meets the documentation standard Historic Places and meets the procedural and professional requirements set Meets does not meet the National Register criteria. I recommend that nationally statewide locally. (I See continuation sheet for additional states) Signature of certifying official/Title Date Indiana Department of Natural Resource	amended, I hereby certify that this X nomination Is for registering properties in the National Register of torth in 36 CFR Part 60. In my opinion, the property at this property be considered significant onal comments.)
State/Federal Agency Certification As the designated authority under the National Historic Preservation Act, as request for determination of eligibility meets the documentation standard Historic Places and meets the procedural and professional requirements set Meets does not meet the National Register criteria. I recommend that nationally statewide locally. (I See continuation sheet for additional state of certifying official/Title Signature of certifying official/Title Date Indiana Department of State of Federal agency and bureau In my opinion, the property meets does not meet the National Register	amended, I hereby certify that this X nomination Is for registering properties in the National Register of torth in 36 CFR Part 60. In my opinion, the property at this property be considered significant onal comments.)
State/Federal Agency Certification As the designated authority under the National Historic Preservation Act, as request for determination of eligibility meets the documentation standard Historic Places and meets the procedural and professional requirements set Meets does not meet the National Register criteria. I recommend that nationally statewide locally. (See continuation sheet for additional state of certifying official/Title Signature of certifying official/Title Date Indiana Department of State of Federal agency and bureau In my opinion, the property meets does not meet the National Registic comments.)	amended, I hereby certify that this X nomination Is for registering properties in the National Register of torth in 36 CFR Part 60. In my opinion, the property at this property be considered significant onal comments.)
State/Federal Agency Certification As the designated authority under the National Historic Preservation Act, as request for determination of eligibility meets the documentation standard Historic Places and meets the procedural and professional requirements set Image: Additional Meets the procedural and professional requirements set Image: Additional Meets the procedural and professional requirements set Image: Additional Meets the National Register criteria. I recommend that Image: Additional Meets the National Register criteria. I recommend that Image: Additional Meets the National Register criteria. I recommend that Image: Additional Meets the National Register criteria. I recommend that Image: Additional Meets the National Register Criteria. I recommend that Image: Additional Meets the National Register Criteria. I recommend that Image: Additional Meets the National Meets the National Register Criteria. I recomments the National Register Criteria. Indiana Department of Natural Resourd State of Federal agency and bureau In my opinion, the property Image: Additional Meets the National Register Comments.) Signature of certifying official/Title Date State or Federal agency and bureau Date	amended, I hereby certify that this X nomination Is for registering properties in the National Register of torth in 36 CFR Part 60. In my opinion, the property at this property be considered significant onal comments.)
State/Federal Agency Certification As the designated authority under the National Historic Preservation Act, as request for determination of eligibility meets the documentation standard Historic Places and meets the procedural and professional requirements set Image: Control of the entrol of the	amended, I hereby certify that this I nomination Is for registering properties in the National Register of a forth in 36 CFR Part 60. In my opinion, the property at this property be considered significant onal comments.)
State/Federal Agency Certification As the designated authority under the National Historic Preservation Act, as request for determination of eligibility meets the documentation standard Historic Places and meets the procedural and professional requirements set Immeets does not meet the National Register criteria. I recommend that nationally statewide locally. (I) See continuation sheet for additional network of the statewide Signature of certifying official/Title Date Indiana Department of Natural Resourd State of Federal agency and bureau In my opinion, the property meets does not meet the National Register comments.) Signature of certifying official/Title Date In my opinion, the property meets does not meet the National Register comments.) Signature of certifying official/Title Date State or Federal agency and bureau Signature of certifying official/Title Date State or Federal agency and bureau Signature of Signature of Mational Park Service Certification Agency Signature of In the National Register. Signature of Signature of In the National Register Signature of Signature of In the N	amended, I hereby certify that this I nomination Is for registering properties in the National Register of a forth in 36 CFR Part 60. In my opinion, the property at this property be considered significant onal comments.)
State/Federal Agency Certification As the designated authority under the National Historic Preservation Act, as request for determination of eligibility meets the documentation standard Historic Places and meets the procedural and professional requirements set meets does not meet the National Register criteria. I recommend that nationally statewide locally. () See continuation sheet for additional requirements of the statewide Signature of certifying official/Title Date In my opinion, the property meets does not meet the National Register comments.) Signature of certifying official/Title Date In my opinion, the property meets does not meet the National Register comments.) Signature of certifying official/Title Date State or Federal agency and bureau State or Federal agency and bureau National Park Service Certification Agenture of reby certify that the property is: Signature of See continuation sheet. Signature of determined eligible for the National Register See continuation sheet. See continuation sheet. determined not eligible for the See continuation sheet.	amended, I hereby certify that this I nomination Is for registering properties in the National Register of a forth in 36 CFR Part 60. In my opinion, the property at this property be considered significant onal comments.)

Senour Round Barn Name of Property

Vigo Co., IN County and State

Ownership of Property (Check as many boxes as apply)	Category of Property (Check only one box)	Number of (Do not includ	Resources within Proper le previously listed resources in t	'ty he count.)
🗴 private	I building(s)	Contributing	g Noncontributing	
 public-local public-State public-Federal 	 district site structure object 	1	0	buildings
		0	0	sites
		0	0	structures
		0	0	objects
		1	0	Total
Name of related multiple p (Enter "N/A" if property is not part	roperty listing of a multiple property listing.)		^c contributing resources p onal Register	previously listed
Round and Polygor	nal Barns of Indiana	0		
6. Function or Use				
Historic Functions (Enter categories from instructions)		Current Func (Enter categories	tions from instructions)	
AGRICULTURE: anim	nal facility	AGRICULT	URE: animal faci	lity
	- <u>, </u>			
<u></u>				
7. Description				
Architectural Classification (Enter categories from instructions)		Materials (Enter categories	from instructions)	
OTHER: true-circular barn		CONCRETE		
	walls	WOOD: weatherboar	rd	
		ASPHALT		
	other	WOOD: shingle		

Narrative Description (Describe the historic and current condition of the property on one or more continuation sheets.)

8. Statement of Significance

Applicable National Register Criteria

(Mark "x" in one or more boxes for the criteria qualifying the property for National Register listing.)

- A Property is associated with events that have made a significant contribution to the broad patterns of our history.
- □ **B** Property is associated with the lives of persons significant in our past.
- C Property embodies the distinctive characteristics of a type, period, or method of construction or represents the work of a master, or possesses high artistic values, or represents a significant and distinguishable entity whose components lack individual distinction.

□ D Property has yielded, or is likely to yield, information important in prehistory or history.

Criteria Considerations

(Mark "x" in all the boxes that apply.)

Property is:

- □ A owned by a religious institution or used for religious purposes.
- □ **B** removed from its original location.
- \Box **C** a birthplace or grave.
- D a cemetery.
- **E** a reconstructed building, object, or structure.
- □ **F** a commemorative property.
- □ G less than 50 years of age or achieved significance within the past 50 years.

Narrative Statement of Significance

(Explain the significance of the property on one or more continuation sheets.)

9. Major Bibliographical References

Bibilography

(Cite the books, articles, and other sources used in preparing this form on one or more continuation sheets.)

Previous documentation on file (NPS):

- □ preliminary determination of individual listing (36 CFR 67) has been requested
- previously listed in the National Register
- previously determined eligible by the National Register
- designated a National Historic Landmark
- recorded by Historic American Buildings Survey
- recorded by Historic American Engineering Record # _____

Vigo Co., IN County and State

Areas of Significance (Enter categories from instructions)	
AGRICULTURE	
ARCHITECTURE	
Period of Significance	
1905 - 1936	
× · ·	
Significant Dates	
1905	
	· · · · · · · · · · · · · · · · · · ·
Significant Person	
(Complete if Criterion B is marked above)	
NA	
Cultural Affiliation	
NA	
	<u>.</u>
Architect/Builder	
Senour, Frank	

Primary location of additional data:

- □ State Historic Preservation Office
- □ Other State agency
- □ Federal agency
- Local government
- □ University
- X Other

Name of repository:

Historic Landmarks Foundation of Indiana

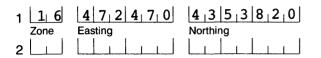
Senour	Round	Barn
Name of Pro	perty	

10. Geographical Data

Acreage of Property Less than one acre

UTM References

(Place additional UTM references on a continuation sheet.)



Verbal Boundary Description

(Describe the boundaries of the property on a continuation sheet.)

Boundary Justification

(Explain why the boundaries were selected on a continuation sheet.)

11. Form Prepared By	
name/title Jerry McMahan	
	Indiana
organization Historic Landmarks Foundation of	of date November 11, 1991
street & number 340 W. Michigan Street	telephone317/639-4534
city or town Indianapolis	stateIN zip code46202
Additional Documentation	
Outwit the following items with the completed forms	

Submit the following items with the completed form:

Continuation Sheets

Maps

A USGS map (7.5 or 15 minute series) indicating the property's location.

A Sketch map for historic districts and properties having large acreage or numerous resources.

Photographs

Representative black and white photographs of the property.

Additional items

(Check with the SHPO or FPO for any additional items)

Property Owner				
(Complete this item at the request of SHPO or FPO.)				
name Courtney and Rose Crandell				
street & number <u>Rt. 24, Box 162</u>	telephone			
city or town Terre Haute	stateIN zip code47802			

Paperwork Reduction Act Statement: This information is being collected for applications to the National Register of Historic Places to nominate properties for listing or determine eligibility for listing, to list properties, and to amend existing listings. Response to this request is required to obtain a benefit in accordance with the National Historic Preservation Act, as amended (16 U.S.C. 470 et seq.).

Estimated Burden Statement: Public reporting burden for this form is estimated to average 18.1 hours per response including time for reviewing instructions, gathering and maintaining data, and completing and reviewing the form. Direct comments regarding this burden estimate or any aspect of this form to the Chief, Administrative Services Division, National Park Service, P.O. Box 37127, Washington, DC 20013-7127; and the Office of Management and Budget, Paperwork Reductions Projects (1024-0018), Washington, DC 20503.

Vigo Co., IN

Easting

See continuation sheet

Northing

County and State

3

Λ

Zone

National Register of Historic Places Continuation Sheet

Section number 7 Page 1 Senour Barn Vigo Co., IN

Rural Vigo County just south of Terre Haute, Indiana, is the home of the Senour Round Barn, a true circle built in 1905 by owner Frank Senour. Located west of Indiana 159, the site is reached off of the county road by a long drive that runs to the north past the house and then turns west, passing the garage and ending with a shed on the west. The drive makes another turn to the south just past the garage with this fork revealing the true circular structure. To the southeast of the round barn is a rectangular chicken coop and to the west is a modern pole barn. The entire site is surrounded by mature trees and cultivated fields to the south, west and north. This simple true circular barn retains its integrity in regard to location, design, setting, materials, workmanship, feeling and association, meeting all of the standards set forth in the registration requirements for multiple property nominations.

The true circular, roughly 50 foot diameter, two-storied structure is capped by a conical roof with four dormers on the north, south, east and west. These dormers contain louvered vents to allow ventilation to the upper level. Dormer walls are composed of wood shingles. On the east and west, the main doors are housed in projections that are shielded by shed-type roofs that are curved to mimic the shape of the barn. Finally, the balloon frame wall construction is anchored firmly to the poured concrete foundation.

The roof surfaces are now covered in asphalt replacement shingles, a modern alteration that minimally affects the historic integrity of the structure. The rafters and roof decking are exposed in the soffit which is created by the slight overhang to the eaves. The wall surfaces are sheathed in the original vertical wood siding that is still well-maintained.

The main facade on the east (Photo 1) reveals the large entrance projection that fills the space between the eave of the main roof and the ground (Photo 2). The doors are large sliding doors mounted on overhead tracks, one and one-half story in height and composed of vertical planks. There is an identical door on the west and a smaller sliding door on the north to allow passage of humans and animals. Continuing around the barn from the east to the north, there are two evenly spaced four light windows,

National Register of Historic Places Continuation Sheet

Section number _____ Page ____ Senour Barn Vigo Co, IN

followed by the small north door and then two more evenly spaced windows (Photo 3). The south half of the barn between the west and east doors is comprised of a series of four, four light windows. The rhythm established by their placement would indicate five windows evenly spaced around the south half but there is no opening on the southwest (also visible in Photo 1). The upper level has the entrance projection roof occupy the east and west faces of the barn. The north and south halves of the structure have five evenly spaced louvered vents.

The interior of the structure (see floor plan) is very spacious and well designed with a central drive running from east to west and pens located on the north and south sides. On the north side of the central drive is a large pen that is broken only by a centrally located, rectangular corn crib. Sliding gates on both sides of the corn crib allow access to the pen. Further, on the east end is a permanent ladder that ascends to the upper level. South of the drive is a narrow walkway/manger that runs parallel to the drive. Off the walkway is a centrally located Completing the lower level around the barns storage bin. perimeter, moving from west to east, are three milk stanchions followed by four pens, all of which have feed troughs toward the barn's center. The floor joists of the upper level can be seen from the lower level with the area north and south of the drive containing inwardly radiating joists braced by a laminatd beam and support posts buried in the walls of the corn crib and storage The joists over the central drive run north to south and are bin. supported by beams and posts along the line of the central drive. Finally, the foundation and flooring are composed of concrete. The simple yet efficient lay out is used today for the housing of horses on the south and pigs on the north.

The upper level, reached via the ladder, is an open area for the storage of hay and straw. There is a central area that corresponds to the drive that is raised on the west and open to below on the east. This open area accommodates the delivery and handling of hay and straw and the raised portion takes advantage what could be wasted space if the entire length of the drive were left open. Finally, there is a centralized grain bin that has a drop chute to the central drive below.

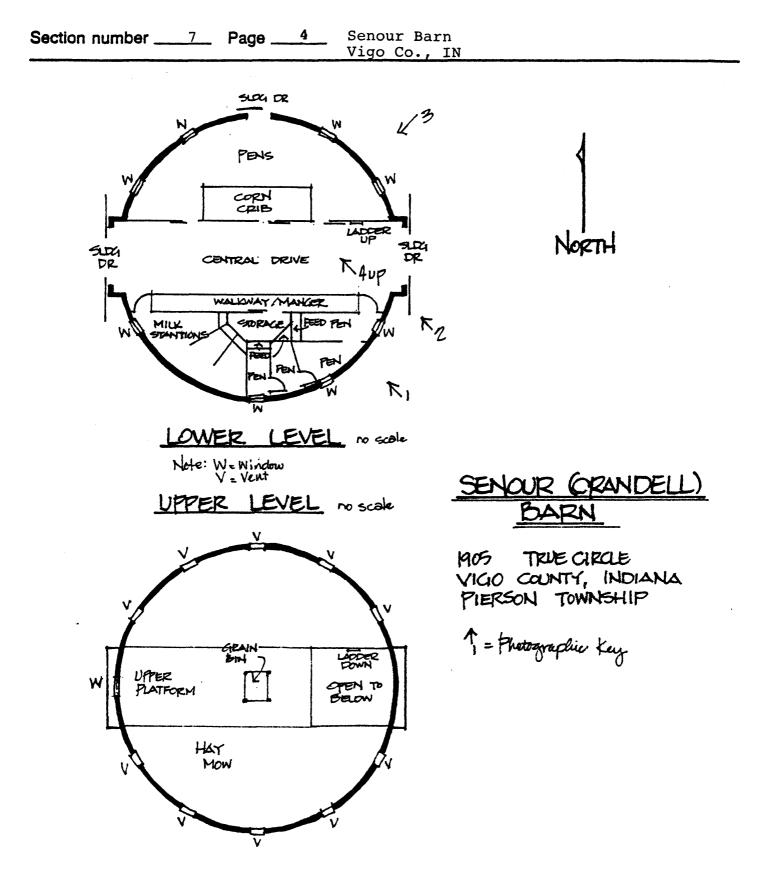
National Register of Historic Places Continuation Sheet

Section number ____7 Page ___3 Senour Barn Vigo Co., IN

The roof system is a study in engineering and planning with the stick trusses being supported by an intricate system of braces, cross-braces and laminated beams (Photo 4). Located about one-third of the way down the roof from the apex and at the base of the dormer windows is a large laminated beam that supports the top portion of the roof. This beam is braced and cross-braced against itself by a network of timbers that divide the resulting circle into eight pieces (Photo 4). Located at intervals around the upper circle are additional braces that attach to the roof trusses and the inward web of timbers. Furthermore, near each dormer is another brace that links the laminated beam to the upper roof section, thus offering much needed intermediate support close to the extra weight of the dormer units. The remainder of the roof transfers its load to the outer walls where the weight is then transferred to the poured concrete foundation.

The Senour Round Barn, standing now for almost ninety years, has been extremely well-maintained and cared for by its current owners. United States Department of the Interior National Park Service

National Register of Historic Places Continuation Sheet



National Register of Historic Places Continuation Sheet

Section number ____8 Page ___5 Senour Barn Vigo Co., IN

The Senour Round Barn, located in Pierson Township of Vigo County, Indiana, is significant for its association with the development of round and polygonal barns in Indiana (see historic context, "Round and Polygonal Barns of Indiana."). The Senour Round Barn illustrates how agricultural literature helped to foster the round barn idea, since Mr. Senour used such a journal as the source for his barn design. The barn is an important and direct link to the agricultural development that occurred in the state from 1850 to 1936 (and beyond) and has changed very little since its completion in 1905, with the exception of the cupola, which was lost to a tornado in 1922. The period of greatest significance of the barn was from 1905 to 1936 when round and polygonal barns lost their popularity. By 1936, round and polygonal barns were considered obsolete and the last round structure was built in the state to replace a 1915 round barn that had burned (Grant County, Richland Township, extant).

The original owner of the barn was Frank Senour, a local farmer who got the idea for the barn from the <u>Indiana Farmer</u>. Quite industrious and wishing to build the state-of-the-art barn that would put his farm at the forefront of agricultural technology, Senour built the barn in 1905 with wood shingles, siding and frame atop a poured concrete foundation. Other improvements to the property included a chicken coop, frame farmhouse, garage and shed. When finished, Mr. Senour had a large true circular structure with projecting entries on the north and south with animals housed on the lower level on either side of the central drive. The upper level hay mow was obviously designed to store hay and straw.1

The Senour family owned the farm for a number of years until they sold the property to the Baker family. The Baker family owned it for a few years before selling to Jim and Catherine Hughes in 1954. The Hughes sold to Courtney and Rose Crandell in 1972, the current owners. The Crandells maintain the barn and financed the new asphalt roof in the early 1980s, an improvement that was needed to save the roof system from the deterioration of leaks. Today, the Crandells use the barn to house their Belgian horses on the south and hogs are penned on the north. Additionally, the barn stores tack, buggies, tractors along with the upper level's hay and straw.2

National Register of Historic Places Continuation Sheet

Section number ____8 Page ___6 Senour Barn Vigo Co., IN

One of the unique design elements of the barn is the use of four dormers to add light and ventilation to the upper level. A cupola was a part of the original design but a 1922 tornado destroyed the cupola and it has not been replaced. Only six extant Indiana barns have dormers such as these, which differ from hay dormers that allowed access to the hay mow with large doors or windows. These barns were built in Boone County (Jefferson Township), Clinton County (Michigan Township), Jay County (Wayne Township), Madison County (Boone Township), Montgomery County (Union Township) and the Senour (Crandell) barn. The barn that most closely resembles the Senour barn's dormer configuration is the one in Jay County, located on the grounds of the Jay County Fairgrounds. This barn, although octagonal, has the four upper level dormers like the Senour Barn, in addition to eight dormers located closer to the eave line. All in all, the dormer arrangement and occurrence on the Senour Round Barn is quite unusual and aesthetically pleasing.

The Senour Barn is an unusual and interesting example of a true circular barn, being one of the six extant examples with this dormer arrangement. There were 219 round and polygonal barns built in Indiana between 1850 and 1936 and of these, 151 were true circles, with only 77 remaining today. The Senour Barn has all of the essential physical characteristics that it possessed at the time of its period of significance from 1905 to the mid 1930s and has not been significantly altered through time. The only real changes have been the loss of the cupola to natural disaster (1922) and the new asphalt shingles, both changes that do not affect the historic integrity of the barn. Finally, although the building has aged, it is still in very good condition and wellpreserved so that it serves as a direct link to the agricultural development and refinement in Indiana.

National Register of Historic Places Continuation Sheet

Section number 8 Page 7 Senour Barn Vigo Co., IN

ENDNOTES

1. Rose Crandell, owner of the Senour (Crandell) barn, Terra Haute, Indiana. Information based on letter from one of Mr. Senour's daughters, sent to the Crandells in the early 1980s. Interviewed by Jerry McMahan, 27 October 1991.

2. Ibid.

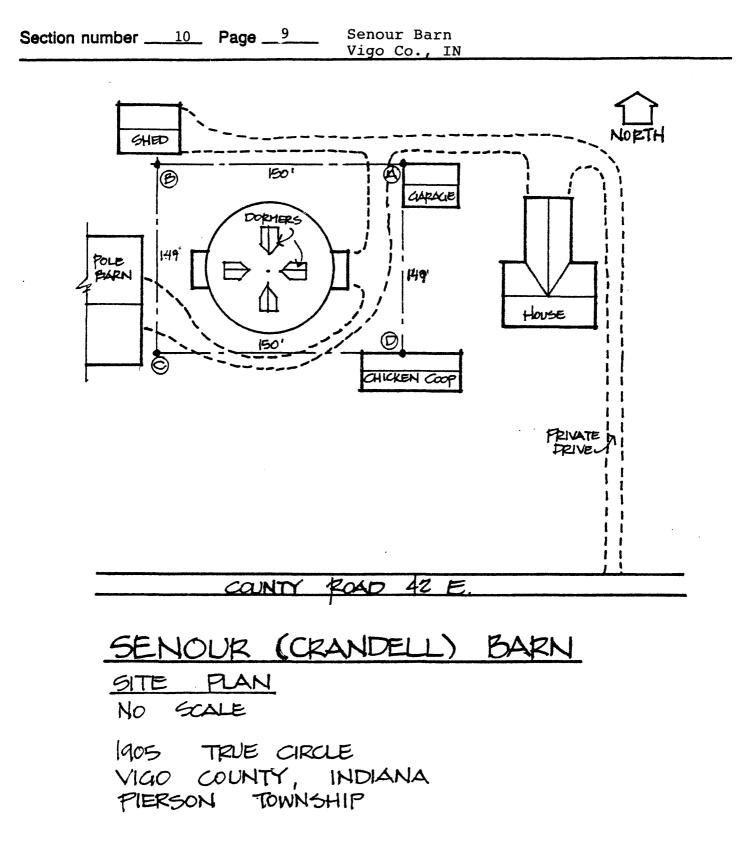
National Register of Historic Places Continuation Sheet

Section number 9 Page 8 Senour Barn Vigo Co., IN

BIBLIOGRAPHY

- Crandell, Rose. Owner of the Senour (Crandell) barn, Terra Haute, Indiana. Information based on a letter from one of Mr. Senour's daughters, sent to the Crandells in the early 1980s. Interviewed by Jerry McMahan, 27 October 1991.
- Hanou, John. Research compiled or Indiana's round and polygonal barns from 1986 to present. Archived at Historic Landmarks Foundation of Indiana, 340 West Michigan Street, Indianapolis, IN 46202.
- Intensive architectural survey of Indiana's round and polygonal barns. Conducted June to August 1991, conducted by Jerry McMahan, areawide survey of round and polygonal architectural and historical resources.
- Soike, Lowell J. Without Right Angles, The Round Barns of Iowa. Des Moines, IA: Icwa State Historical Department, Office of Historic Preservation, 1983.

National Register of Historic Places Continuation Sheet



National Register of Historic Places Continuation Sheet

Section number <u>10</u> Page <u>10</u> Senour Round Barn Vigo Co., IN

Verbal Boundary Description

The Senour Round Barn is located in the NWSW of Section 4, T10N-R8W of Pierson Township, Vigo County, Indiana. Referring to the site plan, beginning at a point one foot west of the northwest corner of the garage (Point A), proceed 150 feet west to Point B, then proceed 149 feet south to Point C, then proceed 150 feet east to Point D, Point D being one foot north of the north wall of the chicken coop, then proceed 149 feet north to Point A.

Boundary Justification

The boundary includes only the nominated resource, using other existing buildings as reference points.