

UNITED STATES DEPARTMENT OF THE INTERIOR NATIONAL PARK SERVICE

NATIONAL REGISTER OF HISTORIC PLACES PROPERTY PHOTOGRAPH FORM

FORM	IPS US	EONLY	,		
RECE	VEAP	217	1975		
		• - •			
			<i>11 1</i> 81		
DATE	ENTER	ED ¹	sun 1	1 1975	

SEE INSTRUCTIONS IN HOW TO COMPLETE NATIONAL REGISTER FORMS TYPE ALL ENTRIES -- ENCLOSE WITH PHOTOGRAPH

1 NAME

HISTORIC

Northwest Marietta Historic District

AND/OR COMMON

2 LOCATION

CITY, TOWN	VICINITY OF	COUNTY	STATE	
Marietta		Сорр	Georgia	

PHOTO REFERENCE

PHOTO CREDIT Dàvid Kaminsky

DATE OF PHOTO March, 1975

NEGATIVE FILED AT Department of Natural Resources

IDENTIFICATION

DESCRIBE VIEW, DIRECTION, ETC. IF DISTRICT, GIVE BUILDING NAME & STREET

1a/18 PHOTO NO.

View looking north on the west side of Kennesaw Avenue; beginning with the Brumby-Sibley-Corley House, 285 Kennesaw Avenue

Rennessand Ane beginning with Branding -Sibley Corley House, 285-Kennessan Ane.



UNITED STATES DEPARTMENT OF THE INTERIOR NATIONAL PARK SERVICE

NATIONAL REGISTER OF HISTORIC PLACES PROPERTY PHOTOGRAPH FORM

FOR NPS L	JSE ONL	4		
RECEIVED	ann 11	7 1075		0.000.000
	APA A	1 13/3		
			-	
DATE ENT	ERED I	IN 11	1910	

SEE INSTRUCTIONS IN HOW TO COMPLETE NATIONAL REGISTER FORMS TYPE ALL ENTRIES -- ENCLOSE WITH PHOTOGRAPH

1 NAME

HISTORIC

Northwest Marietta Historic District

AND/OR COMMON

2	LOCATION				
	CITY.TOWN Marietta	VICINITY OF	county Cobb		state Georgia
3	PHOTO REFERENCE				
	PHOTO CREDIT David Kaminsky		DATE OF PHOTO	March,	1975
	NEGATIVE FILED AT Department of Nat	ural Resources			

IDENTIFICATION

DESCRIBE VIEW, DIRECTION, ETC. IF DISTRICT, GIVE BUILDING NAME & STREET PHOTO NO. View looking south on Church Street at the corner of Kennesaw and Church


Λ





UNITED STATES DEPARTMENT OF THE INTERIOR NATIONAL PARK SERVICE

NATIONAL REGISTER OF HISTORIC PLACES PROPERTY PHOTOGRAPH FORM



SEE INSTRUCTIONS IN HOW TO COMPLETE NATIONAL REGISTER FORMS TYPE ALL ENTRIES -- ENCLOSE WITH PHOTOGRAPH

1	NAME		·
	HISTORIC Northwest Marietta Historic District		
	AND/OR COMMON	· · · · · · · · · · · · · · · · · · ·	
2	LOCATION		
	CITY. TOWNVICINITY OF Marietta	соинту СоЪЪ	STATE Georgia
3	PHOTO REFERENCE		
	PHOTO CREDIT David Kaminsky	ДАТЕ ОГ РНОТО Ма	irch, 1975
	NEGATIVE FILED AT Department of Natural Resources		
4	IDENTIFICATION		· · · · · · · · · · · · · · · · · · ·
	DESCRIBE VIEW, DIRECTION, ETC. IF DISTRICT, GIVE BUILDING NAME & STREET		PHOTO NO. 3 of 18
	View looking west on Polk Street beginning at the G	roves-Mims Hous	e .
		· .	INT: 2983-75
÷	Loc. This forking west on Told		



NATIONAL PARK SERVICE

NATIONAL REGISTER OF HISTORIC PLACES PROPERTY PHOTOGRAPH FORM

RECEI	VEDAP	R 17	1975	
				1.
an a				

SEE INSTRUCTIONS IN HOW TO COMPLETE NATIONAL REGISTER FORMS TYPE ALL ENTRIES -- ENCLOSE WITH PHOTOGRAPH

1 NAME

HISTORIC

Northwest Marietta H	Historic	District
----------------------	----------	----------

AND/OR COMMON

2	LOCATION				
	CITY, TOWN Marietta	VICINITY OF	. соинту Совъ	STATE Georgia	- <u>A</u>
3	PHOTO REFERENCE PHOTO CREDIT David Kaminsky		DATE OF PHOTO	March, 1975	

NEGATIVE FILED AT Department of Natural Resources

IDENTIFICATION

DESCRIBE VIEW, DIRECTION, ETC. IF DISTRICT, GIVE BUILDING NAME & STREET

PHOTO NO. 4 414

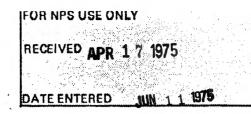
View looking east on on the south side of Whitlock Avenue beginning at the Glover-Blair-Anderson House

Title: gening & Slover - Blace -Loc.



NATIONAL PARK SERVICE

NATIONAL REGISTER OF HISTORIC PLACES PROPERTY PHOTOGRAPH FORM



SEE INSTRUCTIONS IN HOW TO COMPLETE NATIONAL REGISTER FORMS TYPE ALL ENTRIES --IENCLOSE WITH PHOTOGRAPH

1 NAME

HISTORIC

Northwest Marietta Historic District

AND/OR COMMON

2	LOCAT	ION				
	CITY, TOWN	Marietta	VICINITY OF	соинту СобЪ	STATE Georgia	
3	PHOTO	REFERENCE David Kaminsky		DATE OF PHOTO	Fall, 1974	
	PHOTO CREDIT	buviu Ruminoky		DATE OF FHOTO		

NEGATIVE FILED AT Department of Natural Resources

IDENTIFICATION

bescribe view, Direction, ETC. IF DISTRICT, GIVE BUILDING NAME & STREET Hansell-Camp Keeler House "Tranquilla" (1849), 435 Kennesaw Avenue; view from the Southeast

Labor Co., Turg ce Campit Loc. The JE 5-18



NATIONAL PARK SERVICE

NATIONAL REGISTER OF HISTORIC PLACES PROPERTY PHOTOGRAPH FORM

FOR	NPS US	E ONLY	- 		
REC	EIVED	PR 17	197		
ana a Maria	 A second s				
DAT	EENTER	ED	UN 1	1. 197	5

SEE INSTRUCTIONS IN HOW TO COMPLETE NATIONAL REGISTER FORMS TYPE ALL ENTRIES -- IENCLOSE WITH PHOTOGRAPH

1 NAME

HISTORIC

Northwest Marietta Historic District

AND/OR COMMON

2	LOCATION				
	CITY, TOWN	VICINITY OF	COUNTY	STATE	
	Marietta		Сорр	Georgia	
3	PHOTO REFERENCE				
	PHOTO CREDIT David Kaminsky		DATE OF PHOTO	Fall, 1974	
	NEGATIVE FUED AT Department of	Natural Résources			

IDENTIFICATION


bescribe view, direction, etc. if district. give Building NAME & STREET Howell-Sessions-Hallman House (c. 1848), 303 Kennesaw Avenue; view from the Northeast

Title: Loc n NE 6-218



UNITED	STATES DEPARTMENT OF THE INTERIOR
	NATIONAL PARK SERVICE

NATIONAL REGISTER OF HISTORIC PLACES PROPERTY PHOTOGRAPH FORM



SEE INSTRUCTIONS IN HOW TO COMPLETE NATIONAL REGISTER FORMS TYPE ALL ENTRIES --IENCLOSE WITH PHOTOGRAPH

NAME				
HISTORIC	Northwest Marie	etta Historic Distric	2t	
AND/OR COMM				
2 LOCAT	ION			
CITY, TOWN	Marietta	VICINITY OF	COUNTY CODD	STATE Georgia
РНОТО	REFERENCE			
PHOTO CREDIT			DATE OF PHOTO	Fall, 1974
NEGATIVE FILE	DAT Department of	Natural Resources		
IDENTI	FICATION			
DESCRIBE VIEW	, DIRECTION, ETC. IF DISTRIC	t give building name & stree House, (c. 1840), 24	r 3 Kennesaw Avenue	PHOTO NO. 7 A15; view from the Northe
		1		

C. 18401, 243 Jenn mNG 70/18




NA	UNITED STATES DEPARTMENT OF THE INTERIOR NATIONAL PARK SERVICE TIONAL REGISTER OF HISTORIC PLACES PROPERTY PHOTOGRAPH FORM	FOR NPS USE RECEIVEDAPI DATE ENTERE	R 1 7~1975 JUN 1 1 1975
	SEE INSTRUCTIONS IN HOW TO COMPLETE NA TYPE ALL ENTRIES ENCLOSE V		
1	NAME HISTORIC Northwest Marietta Historic District AND/OR COMMON		
2	LOCATION CITY, TOWNVICINITY OF Marietta	соинтү СобЪ	STATE Georgia
X	PHOTO REFERENCE PHOTO CREDIT David Kaminsky NEGATIVE FILED AT Department of Natural Resources	DATE OF PHOTO	Fall, 1974
143	IDENTIFICATION DESCRIBE VIEW, DIRECTION, ETC. IF DISTRICT. GIVE BUILDING NAME & STREET "Fair Oaks" - House-Garden Center Home (c. 1852), Southeast	505 Kennesaw	PHOTO NO. 8 of 18 Avenue; view from the

Home (C. 1852), 505 Kennesen Are; minfor SE. 80/18



UNITED STATES DEPARTMENT OF THE INTERIOR NATIONAL PARK SERVICE

NATIONAL REGISTER OF HISTORIC PLACES PROPERTY PHOTOGRAPH FORM



SEE INSTRUCTIONS IN HOW TO COMPLETE NATIONAL REGISTER FORMS TYPE ALL ENTRIES --IENCLOSE WITH PHOTOGRAPH

NAME

HISTORIC

Northwest Marietta Historic District

AND/OR COMMON



	CITY, TOWN	Marietta	VICINITY OF	соилту Собр	. STATE Georgia	
3	рното	REFERENCE	· · · · · · · · · · · · · · · · · · ·			,
	PHOTO CREDIT	David Kaminsky		DATE OF PHOTO	Fall, 1974	

NEGATIVE FILED AT Department of Natural Resources

IDENTIFICATION

DESCRIBE VIEW, DIRECTION, ETC. IF DISTRICT, GIVE BUILDING NAME & STREET Brumby-Wallace-Dennington House (c. 1883), 267 Kennesaw Avenue; view from the Southeast

Loc. Prumby - Wallace - Hennen mSE



Form No. 10-301a

10-74)	
UNITED STATES DEPARTMENT OF THE INTERIOR NATIONAL PARK SERVICE	FOR NPS USE ONLY
NATIONAL REGISTER OF HISTORIC PLACES PROPERTY PHOTOGRAPH FORM	RECEIVED APR 1 7 1975
· · ·	DATE ENTERED JUN 1 1 1975
SEE INSTRUCTIONS IN HOW TO COMPLETE NAT TYPE ALL ENTRIES ENCLOSE W	TIONAL REGISTER FORMS
NAME	VITH PHOTOGRAPH
HISTORIC	
Northwest Marietta Historic District	
	COUNTY STATE Cobb Georgia
PHOTO REFERENCE	
PHOTO CREDIT David Kaminsky	DATE OF PHOTO Fall, 1974
NEGATIVE FILED AT Department of Natural Resources	
IDENTIFICATION	
DESCRIBE VIEW. DIRECTION. ETC. IF DISTRICT. GIVE BUILDING NAME & STREET Larke Library Building; Church Street view from the We	PHOTO NO. 10 al 18
	INT. 2003 T
much 1st. ween to	m
alest	
	16 of 18
	7.0



)- 74)	
UNITED STATES DEPARTMENT OF THE INTERIOR NATIONAL PARK SERVICE	FOR NPS USE ONLY
ATIONAL REGISTER OF HISTORIC PLACES PROPERTY PHOTOGRAPH FORM	RECEIVED APR 1 7 1975
SEE INSTRUCTIONS IN HOW TO COMPLETE NAT TYPE ALL ENTRIES ENCLOSE W	
NAME	
HISTORIC Northwest Marietta Historic District	
AND/OR COMMON	
LOCATION	
CITY, TOWNVICINITY OFVICINITY OF COb	COUNTY STATE b Georgia
PHOTO REFERENCE	
PHOTO CREDIT David Kaminsky	DATE OF PHOTO Fall, 1974
NEGATIVE FILED AT Department of Natural Resources	
IDENTIFICATION	
bescribe view, direction, etc. if district, give building NAME & STREET Lellan Birney House, (c. 1870); Church Street view fr	com the East
	INT: 2983-75
Loc. 711- Tellon Durney	r
Home, (c. 1870); Church /2	1 t



For (Re

m No. 10-301a v. 10-74)		
UNITED STATES DEPARTMENT OF THE INTERIOR NATIONAL PARK SERVICE	FOR NPS	USE ONLY
NATIONAL REGISTER OF HISTORIC PLACES PROPERTY PHOTOGRAPH FORM	RECEIVED	APR 1 7 1975 ERED JUN 1 1 1975
SEE INSTRUCTIONS IN HOW TO COMPLETE NA TYPE ALL ENTRIESIENCLOSE	ATIONAL REG	ISTER FORMS
NAME HISTORIC Northwest Marietta Historic District AND/OR COMMON		
2 LOCATION		
CITY.TOWNVICINITY OF	county Cobb	STATE Georgia
3 PHOTO REFERENCE		
PHOTO CREDIT David Kaminsky	DATE OF PHOT	0
NEGATIVE FILED AT Department of Natural Resources		
4 IDENTIFICATION		
bescribe view. Direction. ETC. IF DISTRICT. GIVE BUILDING NAME & STREET McNeel-Hawkins-Hamrick House, 331 Church Street, N.W.;	view from t	PHOTO NO. 12 and 10
		INT: 2983-75
331 (huch pl, M.C., men -		


Stark.

331 Church M.E. 0 120/18



UNITED STATES DEPARTMENT OF THE INTERIOR NATIONAL PARK SERVICE

NATIONAL REGISTER OF HISTORIC PLACES PROPERTY PHOTOGRAPH FORM



SEE INSTRUCTIONS IN HOW TO COMPLETE NATIONAL REGISTER FORMS TYPE ALL ENTRIES -- ENCLOSE WITH PHOTOGRAPH

HISTORIC	Northwest Marietta Historic Dist MON	rict	
LOCAT	TON VICINITY OF Marietta	county Cobb	STATE Georgia
PHOTO CREDI	D REFERENCE T David Kaminsky ED AJ Department of Natural Resour	·	o Fall, 1974
	EDAT Department of Natural Resour		· .
Arconing Mil	IFICATION EW, DIRECTION, ETC. IF DISTRICT, GIVE BUILDING NAME & ng-Law House, (c. 1866), 60 Polk S	STREET treet, view from the	рното NO 13 Ц 18 Southeast
		STREET treet, view from the	
nin ar conserve		STREET treet, view from the	Southeast




	NATIONAL PARI	•	FOR NF	'S USE ONLY
ATIONAL PROPE	REGISTER C ERTY PHOT(DF HISTORIC PLA DGRAPH FORM		^{EAPR 1 7 1975}
S	EE INSTRUCTION	NS IN HOW TO COMPL PE ALL ENTRIES IENC	ETE NATIONAL R	EGISTER FORMS
NAME		E ALL LATITLES MEN	LUSE WITH PHO	IOGRAPH
HISTORIC				
	Northwest Ma	rietta Historic Dis	trict	
AND/OR COMMON				
LOCATIO	N			
CITY, TOWN	Marietta	VICINITY OF	county Cobb	STATE Georgia
PHOTO R	EFERENCE	······································		
PHOTO CREDIT	David Kaminsky		DATE OF P	ното Fall, 1974
NEGATIVE FILED AT	Department of	f Natural Resources		_
IDENTIFI	CATION			
bescribe view, du & STD Passen	RECTION, ETC. IF DISTRIC ger Depot (1898	CT.GIVE BUILDING NAME & STRE 8) Depot Street view	et v from Southwes	рното NO. t 14 of 18
				INT: 2983-75
	Loc. NCYST	D faranger Xugar	1898	
	No. A.	+ 14 - /		



UNITED STATES DEPARTMENT OF THE INTERIOR NATIONAL PARK SERVICE

NATIONAL REGISTER OF HISTORIC PLACES PROPERTY PHOTOGRAPH FORM



SEE INSTRUCTIONS IN HOW TO COMPLETE NATIONAL REGISTER FORMS TYPE ALL ENTRIES -- IENCLOSE WITH PHOTOGRAPH

1	NAME		· .	
	HISTORIC	Northwest Ma	rietta Historic Dist	rict
	AND/OR COMMON			
2	LOCATIO	N .		
	CITY, TOWN	Marietta	VICINITY OF	соинтү СоЪЪ
3	PHOTO RI	EFERENCE		
	PHOTO CREDIT	avid Kaminsky		DATE OF
	NEGATIVE FILED AT	Department of	Natural Resources	

IDENTIFICATION

DESCRIBE VIEW. DIRECTION. ETC. IF DISTRICT. GIVE BUILDING NAME & STREET Brumby Chair Factory, now Blair Manufacturing Company, 67 Church Street, N.W. 15 of 18 View from the Southwest

INT: 2983-75


Fall, 1974

state Georgia



UNITED STATES DEPARTMENT OF THE INTERIOR NATIONAL PARK SERVICE

NATIONAL REGISTER OF HISTORIC PLACES PROPERTY PHOTOGRAPH FORM



SEE INSTRUCTIONS IN HOW TO COMPLETE NATIONAL REGISTER FORMS TYPE ALL ENTRIES -- ENCLOSE WITH PHOTOGRAPH

1 NAME

HISTORIC

Northwest Marietta Historic District

AND/OR COMMON

2 LOCATION

CITY, TOWN	Marietta		соинту СоЪЪ	state Georgia	
PHOTO CREDIT DA			DATE OF PHOTO	Fall, 1974	
NEGATIVE FILED AT	Department of 1	Natural Resources			

IDENTIFICATION

DESCRIBE VIEW DIRECTION ETC. IF DISTRICT. GIVE BUILDING NAME & STREET Kennesaw House, (c. 1845), 21 Depot Street, view from the Northwest

PHOTO NO 16

INT: 2983-75

160/18

NW



UNITED STATES DEPARTMENT OF THE INTERIOR NATIONAL PARK SERVICE

NATIONAL REGISTER OF HISTORIC PLACES PROPERTY PHOTOGRAPH FORM

FOR NPS USE ONLY	
and the second state of the se	
RECEIVEDAPR 1 7 1975	
	1975
DATE ENTERED	7.7

SEE INSTRUCTIONS IN HOW TO COMPLETE NATIONAL REGISTER FORMS TYPE ALL ENTRIES -- IENCLOSE WITH PHOTOGRAPH

NAME

HISTORIC

Northwest Marietta Historic District

AND/OR COMMON

	LOCATIO		VICINITY OF	соилту СоЪЪ	state Georgia	`
3		EFERENCE David Kaminsky		DATE OF PHOTO	Fall, 1974	3 ()
	NEGATIVE FILED AT	Department of Natur	al Resources	-		

DESCRIBE VIEW, DIRECTION, ETC. IF DISTRICT, GIVE BUILDING NAME & STREET Nichols-Benson House (c. 1850), Whitlock Avenue, view from the North

LUUT

PHOTO NO. 17 of 18


INT: 2983-75

170/18



UNITED STATES DEPARTMENT OF THE INTERIOR NATIONAL PARK SERVICE

NATIONAL REGISTER OF HISTORIC PLACES PROPERTY PHOTOGRAPH FORM



INT: 2983-75

18-418

SEE INSTRUCTIONS IN HOW TO COMPLETE NATIONAL REGISTER FORMS TYPE ALL ENTRIES -- IENCLOSE WITH PHOTOGRAPH

1 NAME

HISTORIC

Northwest Marietta Historic District

AND/OR COMMON

CITY, TOWN	Marietta	VICINITY OF	соитту СобЪ	STATE Georgia
ΡΗΟΤΟ	REFERENCE	· ·		
PHOTO CREDIT	David Kaminsky	•	DATE OF PHOTO F	all, 1974
	FICATION			

Loc. Clover-Place Anderen House C. 81 Whitloch Are, view from N. C. 1851),