

Harpers Ferry national Historical Park

1. Park Building No. 80 (Harpers Ferry Road, Lock # 33,0. & O Canal, Historical Name: Salty Dog Tavern Maryland.)

Harpers Ferry National Historical Park

2. Harpers Ferry, West Virginia

JUL 2 8 1980

3. Photographer: Neal Randell

4. Date of Photo: January 1975

5. Harpers Ferry Negative No.NHF -, 3526. located in Photo Collections of Harpers Ferry NHP.

6. Description: North end(left) and west(front) elevation of Bldg. No. 80 ruins.

7. Photograph No. 49 .



1/21



1. Park Building No. H arpers Ferry From Maryland Heights. Historical Name: Harpers Ferry National Historical Park 2. Harpers Ferry, West Virginia Harper Jerry National Hustalical Park 3. Photographer: Edwin Fitzpatrick	
5. Harpers Ferry Negative No. NHP-, 3476. Sociated in Proto Collections of Harpers Ferry NHP. 6. Description: Lower Town of Harpers Ferry looking west from the summit of Maryland Heights, Md. Old Arsenal Square (Block A, Shenandoah St.) at left, has been cleared of Post Civil War bldgs., and Bldg. No. 63-the at left, has been cleared of Post Civil War bldgs., and Bldg. No. 63-the John Brown fort or Armory Engine and Guard House moved from Camp Hill down to Arsenal Square, near its original site. The Potomac River is visible in the foreground. The U.S. Musket Factory site is the tree-covered area Lying in the center between the two railroad bridges.	



NUMBER:
SUBJECT OR TITLE: FIRE ENGINE HOUSE
NEGATIVE ON FILE: X YES NO
LOCATION OF PIX:
COMMENTS: 6LDG. #63 "JOHN BROWN
FORT." Beconstructed CUPOIA.

TAKEN by Newl Rander PK, TECH. MARIAPP.

1. Park Building No. 63

Historical Name: Armory Engine House and Guard House (John Brown's Harpers Ferry National Historical Park

1.

2.Harpers Ferry, West Virginia

3. Photographer: Neal Randell

he Date of Photo: April 1978

5. Harpers Ferry Negative No. NHF.

located in Proto Collections of

Harpers Ferry NHP.

711 8 8 1980

6. Description: View of Black A, Old Arsenal Square, Shenandoah Street, with restored Bldg. No. 63 in center, showing east (front) elevation. Femcing inclosing square non-historic, also fake battery fortification at right of Bldg. 63. No such gun position or fortific on square. In foreground the low stone wall is a portion of the original stone wall that enclosed the 1859-65 arsenal yard on the east side. In foreground, where auto is parked stood Wager Lots 4 and 5 which were occupied by large brick and stone commercial buildings prior to 1862. These were burned by Union troops in February 1862.



Harpers Jerry National Historical Park

1. Park Building No. Aerial Photograph of Lower Town of Harpers Ferry
Historical Name:
Harpers Ferry National Historical Park

2. Harpers Ferry, West Virginia

3. Photographer: Edwin Fitzpatrick

4. Date of Photo: November 1974

5. Harpers Ferry Negative No. NHF-, 3455. .
located in Photo Collections of
Harpers Ferry NHP.

JUL 28 1980

6. Description: Looking northeast on the lower town of Harpers Ferry:
Shenandoah River in lower right corner; Potomac River runing from left to right. Maryland Heights in Maryland on far(north) side of Potomac. Park Service
7. Photograph No. 54 • Visitor Park lot is visible in lower center of photo and lies over portions of U.S. Blocks A,
B, C, and D, Shenandoah Street.



Harpers Ferry National Historical Park

1. Park Building No. 36 (U.S. Block B, Lot 2, Shenandoah Street).

Historical Name: John E.P. Daingerfield House (New Master Armorer's Harpers Ferry National Historical Park (uarters)

2. Harpers Ferry, West Virginia

3. Photographer: Neal Randell

4. Date of Photo: January 1975


5. Harpers Ferry Negative No. NHF = 3501.

10cated in Photo Collections of Harpers Ferry NHP.

6. Description: East side and north(front or Shenandoah Street) elevation of Bldg. No. 36; at right northeast corner of Bldg. 35. Vacant lot in foreground is Vager Lot No. 51.



Harpers Ferry National Historical Park
1. Park Building No. 3h and 35 Historical Name: Joseph Annim House (Old Master Armorer's House). Harpers Ferry National Historical Park (ARMOR & DWelling NO. 2)
2. Harpers Ferry, West Virginia Jefferson Co,
3. Photographer: Neal Randell
Lu. Date of Photo: January 1975
5. Harpers Ferry Negative No. NHF -, 3503. located in Photo Collections of Harpers Ferry NHP.
6. Description: North(front or Shenandoah Street) elevation of Bldg. 35(left four bays) and Bldg. 34(right 2 bays) of center 32 story structure. Part of Bldg 33 at right. Part of Bldg. 36 at left. 7. Photograph No. 29.
121



Harpers Ferry National Hustorical Foliate

1. Park Building No. 11. (Wager Lot No. 146)

Historical Name: Pilip Coons Bldg. (Masonic Hall Bldg.)

Harpers Ferry National Historical Park

2. Harpers Ferry, West Virginia

JUL 28 1980

3. Photographer: Neal Randell

14. Date of Photo: January 1975

5. Harpers Ferry Negative No. NHF-, 3497.

Located in Photo Collections of

Harpers Ferry NHP.

6. Description: South (front or Shenandoah Street O elevation of Bldg. No. 14. At left, exterior stairs leading to Masonic

Hall on the 3rd floor of Bldg. Life.

7. Photograph No. 35 .



1. Fark Building No. 15 (U.S. No. 1, north side of Shenandoah Street)

Historical Name: John G. Wilson Bldg. (Stagecoach Inn) (Also Armory
Harpers Ferry National Historical Park

2. Harpers Ferry, West Virginia

3. Photographer: Neal Ramdell

4. Date of Photo: January 1975

5. Harpers Ferry Negative No. NHF-, 3494. 10cated in Photo Collections of What was the second of the

6. Description: South(front or Shenandoah Street) elevation of Bldg. 45 with British flag flying. At right Bldg. 44, with exterior stairs leading to 3rd floor Masonic Hall of 44. Area in foreground U.S. Bhock C, Lot 1-7. Photograph No. 36 mow vacant, once site of Globe Inn(House No. 4).

Note: Non-historic sidewalk and fence, landscaping in foreground. Also British flag never flown on Bldg. 45 until 1970's.



Harpers Ferry National Historical Plant

1. Park Building No. 113 (Wager Lot No. 147)

Historical Name: McCable-Marmion Bldg.

Harpers Ferry National Historical Park

2. Harpers Ferry, West Virginia

3. Photographer: Martin R. Conway

14. Date of Photo: July 1976

5. Harpers Ferry Negative No. NHF-, 3659.

10cated in Photo Collections of

Harpers Ferry NHP.

6. Description: Center: Bldg. 113 with three-story reconstructed porch on south (front or Shenandoah Street) elevation. To left (west) front of Bldg. 114 and at extreme left, part of Bldg. 115.

JUL 2 8 1980

7. Photograph No. 34.



Harpers Ferry, West Virginia

Historical Force National Historical Park

Historical Name: Frederick A. Roader Building
Harpers Ferry, West Virginia

Harpers Ferry, West Virginia

3. Photographer: Edwin Fitzpatrick

Lu. Date of Photo: June 1974

5. Harpers Ferry Negative No. NHF-, 3446 located in Photo Collections of Harpers Ferry NHP.

6. Description: West(front or High Street) elevations, from left to right, of Bldgs. 16,15, , 12A, and Bldg. 12 at corner.

7. Photograph No. 26.

YAY = 7-1981.

191



1. Park Building No. 16 (Wager Lot No. 16)

Historical Name: Frederick A. Roeder's House Harpers Ferry National Historical Park

2. Harpers Ferry, West Virginia

Jefferson Co.

3. Photographer: Neal Randell

In Date of Photo: January 1975

5. Harpers Ferry Negative No. NHF-, located in Photo Collections of Harpers Ferry NHP.

6. Description: West(front or High Street) elevation of Bldg. No. 16. Part of Bldg. 15 at right. Jones or Hog Alley at left. 7. Photograph No. 25 .



Harper Serry National Historical Park

1. Park Building No. 5 (Wager Lot 16)

Historical Name: Frederick A Roeder's Store
Harpers Ferry National Historical Park

2. Harpers Ferry, West Virginia Jeffersen Co.

3. Photographer: Edwin Fitzpatrick

4. Date of Photo: June 1974

5. Harpers Ferry Negative No. NHF-, 3449

6. Description: South side and East (front or Potomac Street) elevation of Bldg. 56 rear elevation of Bldg. 15 to left.

7. Photograph No. 11



Harper Ferry National Historical Park
1. Park Building No. 1A . Wager Lot 45 Historical Name: Harper House Harpers Ferry National Historical Park Jufferson Cd.
2. Harpers Ferry, West Virginia
3. Photographer: Edwin Fitzpatrick
Lie Date of Photo: 1974 5. Harpers Ferry Negative No. HF-3457 located in Photo Collections of Harpers Ferry NHP.
6. Description: View of west elevation and south side(with two-story frame porch)of restored Harper House.
7. Photograph No. 4. 13/1



NUMBER:
SUBJECT OR TITLE: MACMION HALL I-E
NECATIVE ON THE
NEGATIVE ON FILE: K YES NO
LOCATION OF PIX:
COMMENTS: ALSO Known ds 11/10
The Black 1-10 that all do
THE THE ST.
aken by Neal Randell, P.K. Tech . Mar/Apr. '78
1

Harper Ferry Negative No. MHF.

1. Park Building No. 14, 18, and 16

Historical Name: Harper House, Wager House, and the 2nd Marnion
Harpers Ferry National Historical Park

Tenant House

2. Harpers Ferry, West Virginia

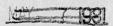
3. Photographer: Neal Randell

4. Date of Photo: April 1978

5. Harpers Ferry Negative No. MHF.
located in Photo Collections of
Harpers Ferry NHP.

6. Description: The east elevations of (left to right), part of Harper House, all of the Wager House, and part of the 2nd Tenant House. The exteriors of all these structure have been restored to their 1859-65.

7. Photograph No. 67 • appearance.



In the foreground, balow the stone wall and cliff, are Wager Lots 54 and 55, which were covered with three story stone and brick buildings prior to 1865.



NUMBER:
SUBJECT OR TITLE: Harper House 1-A
NEGATIVE ON FILE: X YES NO
LOCATION OF PIX:
COMMENTS: East SIDE FACTIONS
HIGH ST. PORTIONS OF BIDGS: 3 x 1-B
In view
Taken by Neal Bardell, PK. Tech. mar Apr. 178

Harper Jerry Mational Historical Dark

1. Park Building No. IA, IB, and 3
Historical Name: Harper House, Wager House, and No. 3
Harpers Ferry National Historical Park

2. Harpers Ferry, West Virginia

3. Photographer: Neal Randell

4. Date of Photo: April 1978

5. Harpers Ferry Negative No. NHF-,
located in Proto Collections of
Harpers Ferry NHP.

6. Description: At left, north(side) elevation of Bldg. No. 3, which is unrestored. Center, Bl east elevations of Bldg. IA, Harper House in center, and Bldg. 1 B, Wager House or Marmion Hall at right. The exteriors of 7. Photograph No. 66. both IA and IB have been restored to their 1859-1865 appearance.

1 100

The area in the foreground, below the stone wall and cliff, Wager Lots 53 and 54, were the sites of three story brick and stone houses prior to 1865.



Harper Jarry Matternal Historical Dank

1. Park Building No. 56 (Camp Hill, Storer College), Filmore Street.

Historical Name: Tockwood House (Paymaster's Quarters)
Harpers Ferry National Historical Park (Armory Dwelling No. 32).

2. Harpers Ferry, West Virginia

3. Photographer: Lee Allen

4. Date of Photo: Fall 1972

5. Harpers Ferry Negative No. NHF -, 3393
located in Photo Collections of
Harpers Ferry NHP.

6. Description: West (front) elevation and morth side of
Bldg. No. 56, showing reconstructed two-story porch.

7. Photograph No. 39.



Harper Ferry national Historical Back 1. Fark Building No. 59 (Storer College, Camp Hill) Filmore Street. Historical Name: Anthony Hall (Commanding Officer's Quarters) Harpers Ferry National Historical Park (Armory Dwelling No. 25). 2. Harpers Ferry, West Virginia 3. Photographer: Neal Randell 4. Date of Photo: January 1975 5. Harpers Ferry Negative No. NHF-, 3487. located in Photo Collections of Harpers Ferry NHP. 6. Description: The east or front elevation of Anthony Hall of Storer College. Left (south) wing, erected in 1848, was the quarters of the Superintendent of the Harpers Ferry Armory. Center section and north (right) wing were 7. Photograph No. 14 erected by Storer College in 1881. Bldg. 59 now called Conrad L. Wirth Hall, after a director of the National Park Service.



NUMBER: NHF-3466 SUBJECT OR TITLE: Cook	HALL
NEGATIVE ON FILE: X	YES, NO
LOCATION OF PIX: COMMENTS: (BIL. 61 - Do	rm Front
+ West end of Bldg.	
Taken 10/74	

Property of Harpers Ferry NHP

In Any Reproduction Credit HARPERS FERRY NATIONAL HISTORICAL PARK

PHOTOGRAPH BY: EDWIN A. FITZPATRICK 627 JEFFERSON AVENUE CHARLES TOWN, W. VA.

Harper Ferry National Historical Bark 1. Park Building No. 61 (Storer College, Camp Hill) · Historical Name: Permella Eastman Cook Hall Harpers Ferry National Historical Park 2. Harpers Ferry, West Virginia 3. Photographer: Edwin Fitzpatrick 4. Date of Photo: October 1974 5. Harpers Ferry Negative No. NHF - 3466. located in Proto Collections of Harpers Ferry NHP. 6. Description: North or front elevation and west end of Bldg. 61. Loudoun Heights visible in background. 7. Photograph No. 45.



Harper Jerry National Historice Park 1. Park Building No. 58 (Storer College, Camp Hill) Filmore Street. /2/ Historical Name: Morrell House (Paymaster's Clerk's Quarters) Harpers Ferry National Historical Park (Armory Dwelling No. 30). Jefferson ca. 2. Harpers Ferry, West Virginia 3. Photographer: Neal Randell 4. Date of Photo: January 1975 5. Harpers Ferry Negative No. NHF-, located in Photo Collections of Harpers Ferry NHP. 8 6. Description: East or front elevation of Bldg. 58; O rear service wing to left; Filmore Street to right. 7. Photograph No. 143.



NUMBER: NNG. 34P2
SUBJECT OR TITLE:
NEGATIVE ON FILE: X YES, NO
LOCATION OF PIX:
COMMENTS: Current & Void Section
Section Charact & Void Section
Section Charact & Void Section

Corperty of Ferry NHP

In Any Reproduction Gredit

HARPERS FERRY NATIONAL HISTORICAL PARK

PHOTO BY: NEAL RANDELLI HARPERS FERRY, W. YA.

Harper Ferry Negative No. NHF-, 3482-A

1. Park Building No. 75 (Storer College, Camp Hill), Jackson Street.

Historical Name: Curtis Freewill Beptist Church
Harpers Ferry National Historical Park

2. Harpers Ferry, West Virginia

3. Photographer: Neal Randell


4. Date of Photo: January 1975

5. Harpers Ferry Negative No. NHF-, 3482-A

located in Photo Collections of
Harpers Ferry NHP.

6. Description: South(front) elevation of
Bldg. No. 75, facing Filmore Street.

7. Photograph No. 48 .



NUMBER: HF-66 SUBJECT OR TITLE: NEGATIVE ON FILE: LOCATION OF PIX: COMMENTS: "Harpers	

Harper Ferry national Historical Park "Harpers Ferry from Camp Hill," 1859


pefferson co.

Harpers Ferry Negative No. 66 (National Geographic File No. 140325-A).

The Potomac River is flowing from the left and the Shenandoah River from the right; the view is looking southeast at the junction of the two streams. Buildings, left to right, beginning with the Armory Building with a cupola at foot of hill - The Bell or Finishing Shop, then moving up to the river edge, the roof of the Armory Warehouse; then the Armory flagpole, the square and tall B. & O water tower; next the one-story stone warehouse on east end of Wager Lot 10, with 3-story Walsh & Brother Dry Goods Store on the west end of Lot 10; next, on Lot 9, Dr. Claggetts (2½-story) Drug store, with rear of the three-story Potomac Restaurant visible on the east end of Lot 9. To the right of this, also fronting on the railroad and located on the east end of Lots 8 and 7, is the three-story brick wing that was added to the Wager House or U. S. Hotel in 1842; at the west end of Lot 8 is the two-story frame Strauss Clothing Store; then on Lots 6 and 7, comes the 3½-story Wager House Hotel; on Lot 1 to the right is the roof of the 1-story B & O Railroad Depot. At the entrance to the Potomac bridge, and resting on the Shenandoah River wall is the bridge toll house and B & O old depot, both 1-story buildings, then the two-story frame Gault House Saloon, and finally the Winchester & Potomac Railroad Depot to the right.

Returning to the Gault House Saloon and moving left: First the three-story brick house on Lot 2, then entrance to Arsenal, with the Large Arsenal (the large 2-story brick building with round arch windows and dating from 1801,) to the right. Continuing left is a portion of the 2-story stone house on Lot 4, then the 3½-story hipped roofed house of William J. Stephens on Lot 5 at the corner of South Potomac and Shenandoah Streets. Then proceeding right again along Shenandoah Street, are the rear (north) roofs of Buildings No. 9 and 8; Buildings 10 (with skylight) and 10A, 11, and 12; then on the hillside, the roof of Building 1A, the Harper House and (to the left) the large residence being reroofed (following a fire) is Building 1B, Marmion Hall; to the left again is the roof of Building 1C and 1D. The buildings located in the left foreground are located on Wager Lots 41 and 39.

Photo No. 56.




Harpers Ferry, W. Va.
B+O Railroad: Remaining Piers of Bollman
Truss Bridge

IF REPRODUCE CREDIT SHOULD BE GIVEN

Historic American Engineering Record
National Park Service
Department of the Interior

William Edmund Barrett, photographer 1970 JB to cheek quality



71-3868 Ftseinh - U.S. Marines Attacking Local Firhouse in arpers Ferry, West Virginia! (Then Virginia) Where they trapped, Abolitionist John Brown.

71–3868
Drawing - US Marines attacking local firehouse in Harpers Ferry, West Virginia (then Virginia) where they trapped abolitionist John Brown.
Source: Library of Congress

The storming of the engine house by the U. S. Marines. Wood engr. in <u>Harper's</u>, Nov. 5, 1859, after Porte Crayon (David H. Strother). When Same USZ62-2893

Sand to the street



School House Ridge Skirmish Site of Multiple Programme NHP 2000 Multiple Property Documentation Jefferson Co., WVA Edith B. Wallace December 1998 OPOLIHENHP ASSOC MAON

> West and South elevations, main house 1/8



School House Ridge Skirmish Site Multiple Property Documentation Jefferson Co., WVA Edrin B. Wallace December 1998 ROUHFNHPY Assoc, Inc

N elevation, main house, view SW 2/8



School House Ridge Skirmish Site Harpers Ferry N.H.P. at Parke Multiple Property Documentation Jefferson Co., WVA Edith B. Wallace December 1998 POHENHP ASSESSION ellestistown, M.D.

detail, NW corner main house



School House Ridge Skirmish Site Harpers Ferry NHP al Park Jefferson Co., WVA.

Edith B. Walland Multiple Property Documentation December 1998 POLHENHER+ ASSOC, Inc. Hagerstown, MD main house interior, 1st story SW room 4/8



School House Ridge Skirmish Site Harpers Ferry NHPal Parks Multiple Property Documentation Jefferson Co., WWA Edith B. Wallace December 1998 18 POW HENHP& ASSOC INC. Hayerstown M. Bayers

main house interior, 1st story, NW room
5/8



School House Ridge Starnish Site Harpers Ferry NHParal Park Multiple Property Documentation Jefferson Co., WVA Edith B. Wallace December 1998 POSHENHRIE ASSOC INC HODER STARSH MID

main house interior, stairs 2nd to 1st story
View N




School House Ridge Skirmish Site Holpers Ferry NHP 0 1886 Multiple Property Documentation Jefferson Co. WVA December 1998
HENHP Associations
Main Les Maria Les Mains Les Main

main house garage, and equipment barn VIEW NW KOOD



School House Ridge Skirnish Site Harpers Ferry NHPmal Park Multiple Property Documentation Jefferson Co, WVA Edith B. Wallace December 1998 155330PAHENHP RASS WELLOWS

wavehouse E and Nelevations, view SW



Bollman Bridge Piers Bollman Bridge Piers Bulliple D. WHP Multiple Prop. Documentation Washington Co., MD Edith B. Wallace November 1998 HENHPASS.

Y pier, view NE 1/2



Bollman Bridge Piers Horpers Ferry NHP Multiple Prop. Documentation Washington Co, MD Edith B. Wallace November 1998 HENTIR ASSOC INC.

iron truss debris in Potomac River, view SE

2/2



Niswarner Tract Happins Ferry NHP multiple property documentation Suggerson Co. WV Edin B. Wallace reg. WC, HFNHP Sherwood house and grounds, E veir 1/8



Mrswamer Tract Harpers Ferry NHP Multiple Property Documentation Affirson Co, wv Parla S. Reed reg. wc. AFNHP. Sherwood House, N. View

2/8



Niswamer Tract Harpers Ferry NHP multiple property documentation Jepperson Co. WU Panla S. Reed 11/99 reg. We. HENHP Sherwood house, NE View



Nisewarner Tract Harpers Ferry NHP. multiple property documentation Seperson Co. un Yanla S. Reed 12/99 neg. Cor. HENHP Therwood House, NE Oriew



Nisewarnes Tract Harpers Ferry NHP multiple proporty documentation Sufferson Co. WU Paula S. Keel 11/99 neg. We. HFNHP Sherwood House SE View



Nicewarner Tract Harpers Ferry NHP much ple property documentation Syleson Co. CUV Paula S, Leer 11/99 neg. Wc. HFNHP Sherwood horse 63



Alcewarner Met Harpers Ferry NHP multiple property documentation Sefferson Co. WV Paula S. Reed 11/99 rig, Loc. HENHP Sherwood house, SE view 7/8



Nuewaner Tract Harpers Ferry NHP much ple property documentation Sefferson Co. WV Paula S. Leed 11/99 rig, we. HFNHP Sherwood house, detail, original siding 8/8



Lockwood House Storer College Historic District Harpers Ferry NHP Jefferson Co., WV Edith Wallace Aug 1999 Paula Reed + Assoc. E and N elevations, view Sw



Storer College Historic District Harpers Ferry NHP Harpers Ferry NHP Jefferson Co., WV Edith Wallace Aug. 1999 Paula Reed + Assoc. Hagerstown MO INNOISSESONA Nand welevations, view SE 13440 155 2/19 134 85 NININ



Bracket House Storer College Historic District Harpers Ferry NHP Jefferson Co. WV Edith Wallace E and N elevations, view SW 3/19

KONER HOLE



Storer College Historic District Harpers Ferry Mun Storer Call House Jefferson Co., WV Edith Wallace Aug 1999 Paula Reed + Assoc Hagurstown, Mp . E and N elevations, view SW



Permelia Eastman Cook Hall Storer College Historic District Paula Reed + Assoc-Hagerstown Mc Harpers Ferry NAP Jefferson Co., WV Edith Wallace Aug. 1900 N and W elevations, view SE

49 ,



Anthony Memorial Hall Storer College Historic District Harpers Ferry NHP Jefferson Co., WV Edith Wallace E elevations, view SW MANOIS SHOW Aug. 1999



Lewis W. Anthony Building Storer College Historic District Harpers Ferry NHP 13449 02211089 Jefferson Co., WV Edith Wallace 14 Aug. 1999 Paula Reed & Assoc. Hagerstown, MD E and N elevations, view SW



Bird-Braden House Storer College Historic District Harpers Ferry NAP Edith Wallace Aug. 1900 Aug. 1999 ula Reed & A. S. Paula Reed + Assoc Hagerstown, MD . Nand W elevations, view SE



Bird Bradey House Storer College Historic District Harpers Ferry NHP Jefferson Co., WV Edith Wallace Aug- 1999 Poula Reed + Assoc Hogerstown, MD garage, Nand Welevations, view SE



Curtis Freewill Baptist Church Storer College Hotsler Storer College Historic District Harpers Ferry NAP Jefferson Co., WY Edith Wallace Hancel + Assoc Sand E elevations view NW



Soldiers Grate and Alumni Fence Storer College Historic District Couth Wallace
Aug. 1999
Paula Reed + Assoc
Hagerstown, MD Jetterson Co., WV Edith Wallace Aug. 1999 Soldiers Gate, View S from Fillmore St.



Soldiers Gate and Alumni Fence Storer College Historic District Harpers Ferry NHP

Jefferson Co., WV

Edith Wallace


Aug. 1999 Paula Reed + Assoc Hagerstown, MD Alumni Fence, view SE from Fillmore St.



Storer College Historic District Harpers Ferry NHP Jefferson Co., WV Edith Wallace Aug 1999 Paula Reed + Assoc. Hagerstown, MD tennis court, view SE from McDowell St. 13/19



Storer College Historic District Harpers Ferry NHP Jefferson Co., WY Edith Wallace Aug. 1999 Paula Reed + Assoc Hagerstown, MO Lancaster St., view SW from corner of Fillmore St.



NPS Park Mainetance Facility Storer College Historic District Harpers Ferry NHP Jefferson Co., WV Edith Wallace Aug. 1999 Paula Reed + Assoc.
Hagerstown, MD
E elevation, View NW

15/19

--- "IZ | HWMW 986



NPS Eastern Division Design Center Storer College Historic District Harpers Ferry NHP Jefferson Co., WV Edith Wallace Aug. 1999 Paula Reed + Assoc. Hogerstown, MD N devation, view SE



Storer College Historic District Harpers Ferry NHP Jefferson Co., WV ANOIS2310A Edith Wallace Aug. 1999 Paula Reed + Assoc brick ranchers along access road view SW 17/19 "3 MANN SAM



Storer College Historic District Harpers Ferry NHP Jefferson Co, WY Edith Wallace Aug 1999 Paula Reed - Assoc. Hagerstown, MD neighborhood setting, Fillmore St., view SE

18/19



Storer College Historic District 1000 Jefferson Co., WV Edith Wallace Aug. 1999 Paula Reed + Assoc Hagerstown MD neighborhood setting, Fillmore St., view SW



41 +7 007 HNN2 (\$0,9---Tathersall Property Harpers Ferry NHP Multiple Prop. Documentation Jefferson Co., WV Edith B. Wallace May 1999 83 PHENIAP PASCE INC house, S and w elevation, view NE



.00 FF 007 NNN2 041.---Taltersall Property Harpers Ferry NHB Multiple Prop. Documentation Jefferson Co. WVe Edith B. Wallace May 1999 HENHPA · house, S elevation, view NE



. BR - FF 007 NNH2 - 37. ---Takersall Property Horpers Ferry NFP Multiple Prop. Documentation Edith B. Wallace May 1999 HENHP ASSOLING house, Nand Wedenations, view SE



1007 FF-007 HMMZ 36. ---Tattersall Property Multiple Prop Documentation
Jefferson Co, WV
Edith B. Wallace
May 1990 PHENHP ASSOCIAC garage/shed complex, view NE



Tattersal Property Harpers Ferry NHB Multiple Prop Documentation Jefferson Co., WV Edith Wallace May 1999 85 OHENHO! ASOC garage (shed complex, View N




Brailley Nash Fam. Harpers Ferry NHP multiple Property Documentation Syperson Co. WV Dec. 1998 EUM 13. Wallace My, We, HFNHP main avise, Nand E. elevations 119



Brilley Nash Farm Harpers Ferry NHP multiple property documentation Sefferson Co. WV. Elin B. Wallace Dec, 1998 Neg. We, HPNHP main house interor, basement stairs W view 2/9



Brailly Nash Farm Harpers Ferry NHP multiple property documentation Syperson Co. WV Edin B. Wallace Dec 1998 Meg. WE. HFNHP man house, interior, 1st stary, S. Room 31a. E. View. 3/9



Brulley Nash Farm Harpers Ferry NHP multiple property documentation Typerson Co. un EWA B. Wallace Dec. 1998 Mg. Coc. HFNHP Main horise, 1st from, Interor, 1st Stary 4/9. Noom, N. view.




Bradley Nash Farm Harpers Perry NHP mult ple property documentation Supperson Co. WU Elich B. Wallace Dec. 1998 reg we HPNHP nille house apartment, w. levation. E. Vew. 5/9



Bradley Nash Farm Harpers Permy NHP multiple property dirumentation Supperson Co. WV Elin B. Wallace Dec, 1998 neg we. HFNHP Dairy born, Et N. Elevahins, tenant 6/9



Bradley Nash Farm Herpers Ferry NHP much ple property documentation Seggerson Co. WU Edin Whllace Dec. 1998 My. WZ. HFNHP Dany barn interior SE view



Brailley Nash Form Hampers Ferry NHP multiple property documentation Lyperson Co. WV Elin Willace Dec. 1998 neg. boc. HFNHP Springhouse | chapel N. Elev. S. orew



Gralley Nash Farm Harpers Ferry NHP miltiple proporty documentation Suffeson Co, WV Ellin B. Wallace Dec, 1998 reg. Wr. HFNHP view of Mis Heights from Nash Farm 9/9



Grand View School Harpers Ferry NHP 1 200 Multiple Property Documentation Jefferson Co., WVA Edith B. Wallace December 1998 Paul HENHP Assoc, Inc . Selevation, view NW



Grand View School Harpers Ferry NHP Documentation Jefferson Co, WVA Edith B. Wallace December 1998 PAHENHP Associace interior Sticlossoon, view south 2/2



Shipley School Harpers Ferry NHP Multiple Prop Documentation Jefferson Co., WV Edith Wallace Dec: 1998 HENHP view Sw, Nelevation



Shipley School
HENTP Multiple Prop. Documentation Jefferson Co., WV Edith Wallace, or 18 HENHP WAREN school, 1st floor interior, view &



Shipley School Harpers Ferry NHP Multiple Prop Documentation Jefferson Co. WV Edith Wallace Dec. 1998 HENHP basement interior, stairs view South



Shipley School Harpers Ferry NHP Multiple Prop. Documentation Jefferson Co., WV Edith Wallace Dec. 1998 4FN4P school, 1st floor interior, view SW



Hudroelectric Power Plant Harpersterry NHP Multiple Prop- Documentation Jefferson Co. WV Edith Wallace Sept. 1998 SW elevation, view NE



Hydroelectric Power Plant Harpers Ferry NHP Multiple Prop Documentation Jefferson Co. WV Edith Wallace Sept. 1998 HENHP SE elevation, view NW



Hydroelectric Power Plant Harpers Ferry NAP Multiple Prop. Bocumentation Jefferson Co., WV Edith Wallace Sept. 1998 HENHP SE elevation corrice detail



Hudroelectric Power Plant Horpers Ferry NHP Multiple Prop. Bocumentation Jefferson Co. WV Edith Wallace Sept. 1998 HENHP Sw elevation, water flumes, view NE 4/12



Hydroelectric Power Plant Horpers Ferry NHP Multiple Prop Documentation Jefferson Co, WV Edith Wallace Sept- 1998 , 38 HENHPAN power canal water control gate, view NW




Hydroelectric Power Plant Harpers Ferry NHP Multiple Prop. Documentation Jefferson Co, WV Paula Reed Nov. 1999 HENHP NE elevation, view w




Hydralectric Power Plant Horpers Ferry NHP Multiple Prop. Bocumentastron Jefferson Co, WV Paula Reed Nov. 1999 KOdak PROFIER HENHP NE elevation, view W 7/12



Hydroelectric Power Plant Harpers Ferry NHP Multiple Prop. Documentation Jefferson Co, WV Poula Reed Nov. 1999 HENTER interior station generator panels view SE 8/12



Hydroelectric Power Plant Harpers Ferry NHP Multiple Prop. Documentation Jefferson Co, WV Paula Reed Nov 1999 HENH BOTTE interior, 600 KW GE Generator and Woodword Water Wheel Governor (Poreground) VIEW SE 9/17



Hydroelectric Power Plant Harpers Ferry NHP Multiple Prope Documentation Jefferson Co, WV Paula Reed Nov. 1999 HENHP interior, roof truss



Hydroelectric Power Plant Multiple Prop. Documentation · Jefferson Co, WV Paula Reed Nov. 1999 HENHP interior, 600 KW GE Generator, view SW



Hydroelectric Power Plant Harpers Ferry NHP Multiple Prop. Documentation Jefferson Co. WV Paula Reed Nov. 1999 HENHP interior, 600 KW GE Generator, Vicus NW



Maryland Height, Spur Battery Harpers Ferry NHP Washington Co. M.B. Paula Reed Sec 1998 NEgloc, HFNHP Charcoal Hearth, # ZZ, View SE



Maryland Heights, Spur Battery Harpers Ferry NHP Washington Co., MB Paula Reed Sec 1998

Negloc. HENHP

Charcoal Hearth # ZZ, View E



Maryland Heights, Spur Battery Harpers Ferry KHP Washington Co., mb Paula Reed Dec 1998 Negloc. HENAP

Charcoal Hearth # Z4 View NW



Maryland Heights, Spur Battery Harpers Ferry NHP Washington Co., MB Paula REEd Dec 1998 Neglac. HENHP

Stonewall perimeter, Spur Battery View N



Maryland Heights, Sour Battery Harpers Ferry NHP Washington Co, mg Paula Reed Dec 1998 Neglac, HENHP Stonewall perimeter, Spur Battery View K 5/22



Maryland Heights, Spur Battery Harpers Ferry MHP Washington Co., MB Paula Reed Dec 1998 Nej. Loc. HFNHP

Powder magazine Spur Battery View w



Maryland Hts, Spur Battery Harpers Ferry NHP Washington Co, MD Paula Reed neg loc. HANHP powder magazine, Spur Battery



Maryland HIS, Spur Batterry Horpers Ferry, NHP Washington Co, MS Paula Reed Dec 1998

Negloc. HENHP Stone platforms spur Battery View N



Maryland Hts, Spur Battery Harpers Ferry, NHP Washington Co, MB Paula Reed Sec, 1998 Negloc. HENHP Stoneplatforms, Spur Battery ViewN 9/22



Maryland Hts Spur Battery Harpers Ferry NHP Washington Co., MB Paula Reed Dec. 1998 Negloc HENHP Stone platforms, Spur Battery View W 55/01



Maryland Hts, Spur Battery Harpers. Ferry NHP Washington Co, mb Paula Reed Sec 1998 Neg LOC. HENHP Hut Site, Campground Area #10 View N 11/22



Maryland Hts, Spur Battery Harpers Ferry NHP Washington Co, MB PAULA Reed Dec, 1998 Negloc, HFNHP Hut Site Campground AREa # 10 View S



Maryland Hts, Spur Battery Harpersterry NHP Washington Co, mb Paula Reed Dec 1998 Negloc. HFNHP earthwarks, Campground Area #10 View W 13/22



Maryland H+s, Spur Battery Harpers Ferry NHP Washington Co., mb Paula Reed Dec, 1998 Negloc. HENHP earthworks, Campground Area # 10 View E 14/22



Haryland Hts, Spur Battery Hurpers Ferry NHP Washington Co. MD Paula Reel 12/98 Neg. WC. HFNHP Charcoal Road "Road J," view N 15/22



Mary land Hts. Spur Buttery Harpers Ferry NHP Was hungton Co., My Parla Reed Dec. 1998 Meg. Wc. HFNHP Cherical Road, "Road I's view S) 16/22



Maryland Hts Spir Battery Harpers Ferry NHP Parla Reed Dec. 1993 reg. GC. HFNHP naval Battery, View S.

17/22



Partitions and test arove 1/8 Protonia from the first factor on Maryen's House, Lower had in May 1882, the navel gave were ranked here from the Machington, 11-C. Navy Vary Along with a detachment of 300 autors and murines. The battery was compared to prote of Harpere Vary from Confederate attack during Stamewall Machinery from Confederate attack during Stamewall Machinery from Confederate attack during Stamewall Machinery forms Valley Company to 100 autorities and 100 autorities and

The deted that spring, Jackson returned to the pers Ferry or and September 1862, during the Contract of the North

dackson's three-day siege included an infantry battle on the creat of Maryland Heights on September 13, in which the Confederates and anced south slong the ridgeton The Naval Battery guns were turned uplill to pound the crist, but orders it retreat forced the Federals to abandon the mountain and this battery.

On September 22, one work after the Union sortender at Harpers Ferry, U.S. forces sortender at Harpers Ferry, U.S. forces sortened to Maryland Heights to build ordifications at better locations on the Crest and slope of the Heights. The Naval Hattery and its defensive importance and eventually set its defensive importance and eventually.

Rottery Improvements

Federal troops periodically improved this fortification—the oldest on Maryland Heigh



At Bree, the Naval Pattern's Dans greet sat on a close monomic brooks time. The August One play have

the elements 1986, the biliners estimated of severy separate platforms protected by anothing collaborations are recognite.



Heavy Artiller

or Name Chicago and property in property to got the control of the property of

provided the game in extension of another Confederate advance. Remains of this earthwork are stable today.

City Steen

Manyland Height - Spur Battery Harpers Ferry NHP Panla Reed Dec. 1998 neg loc. HPNHP Navne Battery Interpretise Irgn, View S



May land Hrs., Spur Battery Harpers Ferry, NHP Washington Co. M) Yanla S. Keel Dec, 1998 neg. loc. HFNHP

Naval Battery, view S.



Maryland Heights, Spur Battery Harpers Ferry NHP 015511011 Washington Co. MD Yarıla Keel Dec. 1998 neg. W. HFNHP Naval Battery powder magazine View E. 20/22



Maryland Heights - Spur Battery Harpers Ferry NHP Washington Co. MD Tanla S. Reed Dec. 1998 ny we HFNHP parder magazine, Naval Battay 21/22 View NE



Mary land Heights - Sper Battery Harpers Ferry NIHP Washington Co. MD Parila Reel Dec. 1998 neg. we. HENHP eartnowns, Navae Battery, View Sw. 22/22