NPS Form 10-900 (Rev. 10-90)

United States Department of the Interior National Park Service

AUG 2 7 2002

1246

NATIONAL REGISTER OF HISTORIC PLACES REGISTRATION FORM

This form is for use in nominating or requesting determinations for individual properties and districts. See instructions in How to Complete the National Register of Historic Places Registration Form (National Register Bulletin 16A). Complete each item by marking "x" in the appropriate box or by entering the information requested. If any item does not apply to the property being documented, enter "N/A" for "not applicable." For functions, architectural classification, materials, and areas of significance, enter only categories and subcategories from the instructions. Place additional entries and narrative items on continuation sheets (NPS Form 10-900a). Use a typewriter, word processor, or computer, to complete all items.

1. Name of Property	
historic name Irwin Consolidated School	
other names/site number	
2. Location	
street & number North Street	not for publication <u>N/A</u>
city or town Irwin	vicinity <u>N/A</u>
state <u>lowa</u> code <u>IA</u> county <u>Shelby</u>	code <u>165</u> zip code <u>51446</u>
3. State/Federal Agency Certification	
As the designated authority under the National Historic Preserv that this _X _ nomination request for determination of e registering properties in the National Register of Historic Place requirements set forth in 36 CFR Part 60. In my opinion, the properties are Criteria. I recommend that this property be consideredX _ locally. (See continuation sheet for additional comments.) Signature of certifying official	ligibility meets the documentation standards for ses and meets the procedural and professional perty <u>X</u> meets <u></u> does not meet the National
STATE HISTORICAL SOCIETY OF IOWA	
State or Federal agency and bureau	
In my opinion, the property meets does not meet t (See continuation sheet for additional comments.)	he National Register criteria.
Signature of commenting or other official	Date

State or Federal agency and bureau

Irwin Consolidated School Shelby County, Iowa

4. National Park Service Certification	
I hereby certify that this property is: entered in the National Register See continuation sheetdetermined eligible for the National Register See continuation sheet.	Dancel J. Villa 1924/200
determined not eligible for the National Register	
removed from the National Register other (explain):	
Signature of t	he Keeper Date of Action
5. Classification	
Ownership of Property (Check as many boxes as apply.) private public-local public-State public-Federal	Category of Property (Check only one box.) X building(s) district site structure object
Number of Resources within Property	
Contributing Noncontributing buildir sites struct 1 object 1 Total	ures
Number of contributing resources previous	Isly listed in the National Register:0
	(enter "N/A" if property is not part of a multiple property listing):

Irwin Consolidated School Shelby County, Iowa

6. Function o	r Use		
Historic Functi Cat:	ons (ente EDUCA	r categories from instructions) TION Sub: School	
Current Functi Cat:	ons (ente	r categories from instructions) TION Sub: School	
7. Description	n		
Cat: LATE Cat: LATE Materials (enter foundation roof walls other	to 19 th And 19 th A	ion (enter categories from instructions): ND 20 th CENTURY REVIVALS ND 20 th CENTURY AMERICAN MOVEMENTS Sub: Ses from instructions): CONCRETE ASPHALT BRICK escribe the historic and current condition of the property on one or more continuation	
8. Statement	of Signif	icance	
Applicable Na	ntional Renne or more	egister Criteria be boxes for the criteria qualifying the property for National Register listing.) Property is associated with events that have made a significant contribution to the groad patterns of our history.	
	B P	roperty is associated with the lives of persons significant in our past.	
	C Property embodies the distinctive characteristics of a type, period, or method of construction or represents the work of a master, or possesses high artistic values, or represents a significant and distinguishable entity whose components lack individual distinction.		
		roperty has yielded, or is likely to yield information important in prehistory or istory.	

Irwin Consolidated School Shelby County, Iowa

		deratio I the bo	ns xes that apply.)
		Α	owned by a religious institution or used for religious purposes
		В	removed from its original location
		С	a birthplace or a grave
		D	a cemetery
		E	a reconstructed building, object, or structure
		F	a commemorative property
		G	less than 50 years of age or achieved significance within the past 50 years
Areas	of Sign	ificance	e (enter categories from instructions): EDUCATION

Period of Significance

<u> 1917-1952</u>

Significant Dates 1917

Significant Person (complete if Criterion B is marked above)

N/A

Cultural Affiliation

Architect/Builder

Gernandt, W. F.

Narrative Statement of Significance (Explain the significance of the property on one or more continuation sheets.)

Irwin Consolidated School Shelby County, Iowa

9. Major Bibliographical References
(Cite the books, articles, and other sources used in preparing this form on one or more continuation sheets.)
Previous documentation on file (NPS) preliminary determination of individual listing (36 CFR 67) has been requested. previously listed in the National Register previously determined eligible by the National Register designated a National Historic Landmark recorded by Historic American Buildings Survey # recorded by Historic American Engineering Record #
Primary Location of Additional Data X State Historic Preservation Office Other State agency Federal agency Local government University Other Name of repository
10. Geographical Data
Acreage of Property: 1 Acre
UTM References (Place additional UTM references on a continuation sheet)
Zone Easting Northing Zone Easting Northing 1 _15 316715.757 4629122.017 3
See continuation sheet.
Verbal Boundary Description (Describe the boundaries of the property on a continuation sheet.)
Boundary Justification (Explain why the boundaries were selected on a continuation sheet.)

Irwin Consolidated School Shelby County, Iowa

11. Form Prepared By			
name/title Camilla Deiber, Architectural Historian			
organization The Louis Berger Group, Inc.			date <u>7/10/02</u>
street & number 950 50 th Street		telephone	319-373-3043
city or town Marion	state	lowa	zip code <u>52302</u>
Additional Documentation (Submit the following items with the completed form.)		· · · · · · · · · · · · · · · · · · ·	
Continuation Sheets			
Maps: A USGS map (7.5 or 15 minute series) indicating the p A sketch map for historic districts and properties having	<i>.</i>		
Photographs: Representative black and white photographs of	the pro	perty.	
Additional items (check with the SHPO or FPO for any additional	l items)		
Property Owner			
(Complete this item at the request of the SHPO or FPO.)			
name IKM Community Schools, Superintendent Jeff Kruse			
street & number 755 Main Street	te	lephone	712-654-2852
city or town Manilla state	IA	zip co	de <u>51454</u>

Paperwork Reduction Act Statement: This information is being collected for applications to the National Register of Historic Places to nominate properties for listing or determine eligibility for listing, to list properties, and to amend existing listings. Response to this request is required to obtain a benefit in accordance with the National Historic Preservation Act, as amended (16 U.S.C. 470 et seq.).

Estimated Burden Statement: Public reporting burden for this form is estimated to average 18.1 hours per response including the time for reviewing instructions, gathering and maintaining data, and completing and reviewing the form. Direct comments regarding this burden estimate or any aspect of this form to the Chief, Administrative Services Division, National Park Service, P.O. Box 37127, Washington, DC 20013-7127; and the Office of Management and Budget, Paperwork Reductions Project (1024-0018), Washington, DC 20503.

United States Department of the Interior National Park Service

NATIONAL REGISTER OF HISTORIC PLACES CONTINUATION SHEET

~ ~					
Section	<u> </u>	Page _ 1_	name of property:	Irwin Consolidated School	
			county, state:	Shelby County, Iowa	

DESCRIPTION SUMMARY

The Irwin Consolidated School, built in 1917, is a two-story, concrete brick-clad building that served as a consolidated school for northeast Shelby County. With the exception of entrance and window alterations, the exterior remains largely intact. The interior has a high degree of integrity, retaining its original floor plan and original interior features such as cloakrooms in the classrooms, plumbing and finishes in the rest rooms, a dark room, oak cabinets, and oak doors.

GENERAL DESCRIPTION

The Irwin Consolidated School is located on North Street between Eva and Ann Streets in the town of Irwin. The school building is part of a larger school complex located at the north edge of town atop a large hill. A junior-senior high school building, built in 1957, is located approximately 200 feet north of the consolidated school building. A large blacktop area to the east of the school is used as a playground and has a single metal-pipe swing set. A band of deciduous trees is located on the west side of the school.

The original school, built in 1917, is three stories with a rectangular ground plan. The building is three bays wide by three bays deep and is 68' deep by 110' wide. Simple brick piers divide the main (south) façade into a central entrance bay and two flanking bays of windows. The base of each pier is splayed outward, buttress-like, and features an inset of limestone and decorative terra cotta tiles. The main entrance is emphasized with a concrete entablature, multiple limestone bands, limestone carvings of lions and acanthus leaves, and a limestone tablet inscribed, "Consolidated School". More diminutive brick piers separate the windows, which are grouped in bands of six, in the outer bays. The east and west facades have a central bay that contains a secondary entrance. The southernmost bay of the east and west façade contains no fenestration in the second and third stories. The rear façade has four bays-the two inner bays containing windows and the two outer bays being solid brick. A small one-story brick wing, that contains the boiler and fan rooms, is located on the northeast corner of the structure.

The building has a "fireproof" structural system of reinforced concrete slabs, beams, girders and columns. The outer walls are faced in red "Rug Face" brick that was provided by the school board (Edwards 1916:1). All of the original multi-pane windows have been replaced with modern metal sash and glass block. The entry way has been downsized with glass block and Perma-stone and the original front doors have been replaced with modern metal fire doors.

INTERIOR ARRANGEMENT

The main rooms in the building are arranged on the north and south side of a central hallway. Small rooms, once used for the superintendent's office, the nurse's office and a library, are located at each end of the hallway. The main entrance contains a small vestibule with double doors that open to a double return staircase and a single door on either side that leads to a staircase to the basement level. The hallways in the upper two floors are finished with terrazzo and encaustic tile flooring, plaster walls with an oak dado, and round arch vestibules. The hallway in the basement was finished with a painted concrete floor and plastered walls.

The basement level housed specialty classes such as domestic science, the first floor contained grades 1-6, and the second floor contained high school grade levels. The basement level is accessed via two staircases from the front vestibule. A separate entrance to the basement level was designed to restrict public access to the 61' by 40' gymnasium,

United States Department of the Interior National Park Service

NATIONAL REGISTER OF HISTORIC PLACES CONTINUATION SHEET

Section _7_

Page 2

name of property:

Irwin Consolidated School

county, state: Shelby County, Iowa

which was located in the center of the building. The basement level also contained space for domestic science, arts, and manual training, which were located in classrooms on the east, west and south sides of the gym. Spaces on the east and west sides were used for toilets, lockers, and mechanical functions such as the boiler. The south side, which was exposed to the most light, contained the domestic science and manual training classrooms.

The first floor contained elementary grade classrooms and a small room used as a board room/hospital ward/teachers lounge. First and second grade rooms, located on the north side of the building, had cloak rooms in the classroom with multi-pane clerestory windows. Remaining classrooms contained "ventilated steel wardrobes" along one wall. All of the classrooms have maple tongue and groove flooring, plaster walls, and oak door with multi-pane windows.

Construction drawings show that the north half of the second floor contained a 66' by 29' assembly room with a stage; and a laboratory with a small darkroom and cubby hole used to project movies into the assembly room. The south half contained two recitation rooms and a commercial room. The drawings also show a bank of teller windows installed on the east wall of the commercial room and a typewriting room on the room's west end, neither of which is extant. The assembly room has been divided into classrooms and the stage area has been remodeled as the school library. However, the laboratory still retains its original darkroom, oak cabinets and projector cubbyhole.

United States Department of the Interior National Park Service

NATIONAL REGISTER OF HISTORIC PLACES CONTINUATION SHEET

Section 8

Page 3_

name of property:

Irwin Consolidated School

county, state:

Shelby County, Iowa

SIGNIFICANCE SUMMARY

Irwin Consolidated School is locally significant under Criterion A as it is associated with the era of consolidation of rural townships with independent schools that provided educational services to rural areas in Iowa. Evaluation of the Irwin Consolidated School for National Register eligibility is based upon criteria outlined in the Multiple Property Documentation Form *Public Schools for Iowa: Growth and Change, 1848-1966* (Beedle and Deiber 2002) under the property type "K-12 School." The Irwin school is a K-12 consolidated school that represents that era with a high degree of integrity on its interior, the gymnasium and assembly room being the only rooms to be significantly altered. The Irwin Consolidated School meets all the requirements of a K-12 type of school. It was constructed as a K-12 school and retains its integrity of location, feeling, setting, and association.

RESOURCE HISTORY AND HISTORIC CONTEXT

The first school built to accommodate the children of Irwin was located south of the town and was built by subscription in 1881. The building was moved into Irwin sometime later and continued as a school. A new four-room, school building was constructed in 1884 for \$3700. Initially, two teachers were employed at the school; sometime later four teachers taught at the school, each receiving a salary of \$35. With the addition of two teachers, a high school course was offered.

By 1904, the Irwin school building was deemed unsafe and was torn down. A large, two-story frame schoolhouse was built on the same site in 1904. The school now had five teachers and a twelve-year course of study. Enrollment continued to grow with rooms being partitioned to accommodate new classes and expanded coursework.

In 1914, the secretary of rural Douglas Township District #1 petitioned the Board of Education to become a part of the Irwin Independent School District. The petition was accepted and the consolidation of schools in the northeast part of Shelby County had begun. As more districts petitioned for consolidation into the Irwin Independent School District, the construction of a new school building was considered. One board member argued at a Board of Education meeting, "In other words (not used by Shakespeare) the district school is regarded by Iowans as a back number. Iowans can plainly see the advantages of consolidation. The country schoolmaster is no more, and will positively be 'no more' within the next two or three years" (Irwin Centennial 1981:151). Voters passed bond issues in 1916 and 1917 that totaled \$75,000 for the construction of a new school.

Construction of a new two-story school building started in 1917 and was open by the fall of 1918. The new school building had room for an expanded curriculum that included domestic science, manual training, and physical education/athletic activities though there was a school basketball team as early as 1910. The new gymnasium, located in the basement, gave rise to the first girl's basketball team in Irwin in 1920.

In 1955, the Irwin Community School District (formerly the Irwin Consolidated School District) was reorganized to include the Kirkman school district and was renamed the Irwin-Kirkman Community School. A new school building was built in 1957 to accommodate the new district. The new building, a two-story brick structure, was dedicated on August 28, 1958 and opened that fall with an enrollment of 545.

In February 2002, the 1918 school was vacated by the school district. Currently, there are no plans by the school district for the building.

United States Department of the Interior National Park Service

NATIONAL REGISTER OF HISTORIC PLACES CONTINUATION SHEET

Section 9_

Page <u>4</u>

name of property:

Irwin Consolidated School

county, state: Shelby County, Iowa

MAJOR BIBLIOGRAPHICAL REFERENCES

Edwards, John M.

1917 Proposed New Consolidated School Building. Manuscript on file at the Irwin Junior-Senior High School, Irwin, Iowa.

Gernandt, W. F.

1916 Specifications for General Contract, Public School Building, Irwin, Iowa. Manuscript on file at the Irwin Junior-Senior High School, Irwin, Iowa.

Irwin Historical Committee

1981 Irwin Centennial History Book: 1881-1981. On file at the Irwin Historical Society Museum, Irwin, Iowa.

United States Department of the Interior National Park Service

NATIONAL REGISTER OF HISTORIC PLACES CONTINUATION SHEET

Section 10_

Page 5

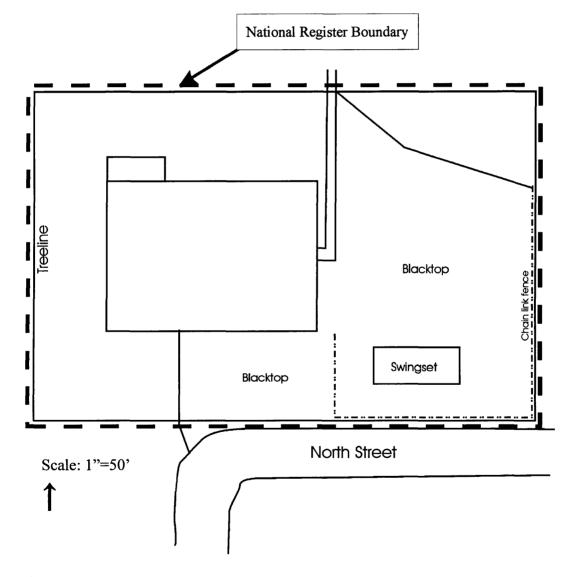
name of property: county, state:

Irwin Consolidated School Shelby County, Iowa

GEOGRAPHICAL DATA

Verbal Boundary Description

The National Register boundary for Irwin Consolidated School is depicted on the following figure.



Boundary Justification

The nominated property includes Irwin Consolidated School and a blacktop playground with a swing set that was installed within the past 20 years and is does not contribute to the significance of the property.

United States Department of the Interior **National Park Service**

NATIONAL REGISTER OF HISTORIC PLACES CONTINUATION SHEET

Section Photos

Page __6_

name of property:

county, state:

Irwin Consolidated School

Shelby County, Iowa

The following items apply to all photographs:

Property Name:

Irwin Consolidated School

Location:

Irwin, Shelby County, Iowa

Photographer:

Camilla R. Deiber

Date of Photographs:

2001

Location of Negatives: The State Historical Society of Iowa, Community Programs Bureau, Des Moines

Individual Photograph Identifications:

- 1. Overall view, looking northwest
- 2. Overall view, looking south by southeast
- 3. Main entrance, looking north
- 4. Base of engaged pier, looking north
- 5. Second floor hallway, looking southwest
- 6. Main floor hallway, looking west by northwest
- 7. Former science room, looking northwest
- 8. Former darkroom, looking north by northeast
- 9. Former kindergarten room with cloakroom, looking southeast
- 10. Classroom with metal lockers, looking northwest
- 11. Fire escape, looking northeast
- 12. Bathroom, looking southwest
- 13. Bathroom, looking west
- 14. Blueprint of second floor

United States Department of the Interior National Park Service

NATIONAL REGISTER OF HISTORIC PLACES CONTINUATION SHEET

Section Photos Page 7 name of property: Irwin Consolidated School county, state: Shelby County, Iowa

- 15. Blueprint of first floor
- 16. Blueprint of basement
- 17. Blueprint of bank of teller windows in Commercial Room
- 18. Historic photo of classrooms, ca 1945
- 19. Historic photo of cafeteria in basement, ca 1945
- 20. Historic photo of gymnasium, ca 1945
- 21. Historic exterior photo, 1939

United States Department of the Interior National Park Service

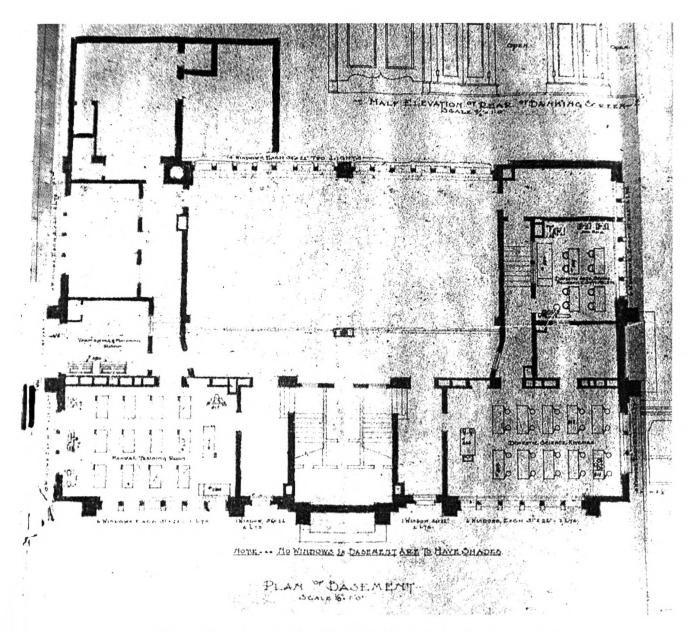
NATIONAL REGISTER OF HISTORIC PLACES CONTINUATION SHEET

Section Floor Plans

Page 8

name of property: county, state:

Irwin Consolidated School Shelby County, Iowa



Original Blueprint. On file at the Main Office, Irwin Community Schools, Irwin, Iowa.

United States Department of the Interior National Park Service

NATIONAL REGISTER OF HISTORIC PLACES **CONTINUATION SHEET**

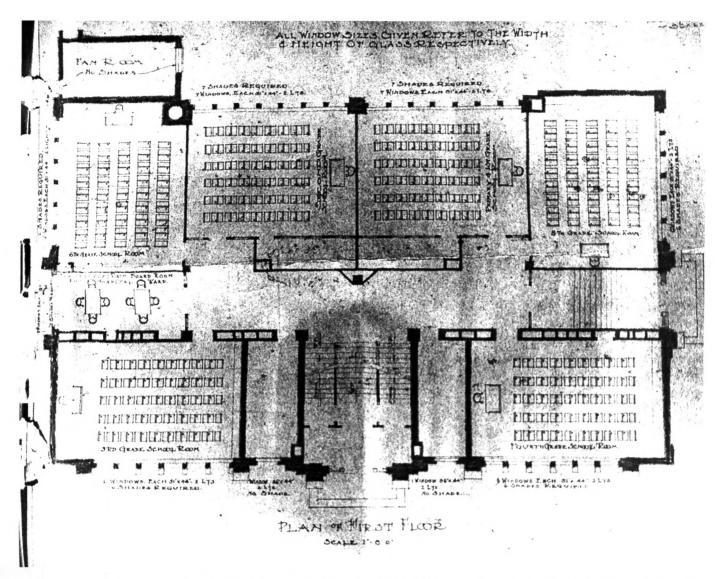
Section Floor Plans

Page 9

name of property:

Irwin Consolidated School

Shelby County, Iowa county, state:



Original Blueprint. On file at the Main Office, Irwin Community Schools, Irwin, Iowa.

United States Department of the Interior National Park Service

NATIONAL REGISTER OF HISTORIC PLACES CONTINUATION SHEET

Section Floor Plans


Page 10

name of property:

county, state:

Irwin Consolidated School

Shelby County, Iowa



Original Blueprint. On file at the Main Office, Irwin Community Schools, Irwin, Iowa.

United States Department of the Interior National Park Service

NATIONAL REGISTER OF HISTORIC PLACES CONTINUATION SHEET


Section Floor Plans

Page __11_

name of property:

county, state:

Irwin Consolidated School Shelby County, Iowa



Original Blueprint of Bank Counter in Commercial Room. On file at the Main Office, Irwin Community Schools, Irwin, Iowa.