NPS Form 10-900

United States Department of the Interior National Park Service

National Register of Historic Places Registration Form

hans Eff

This form is for use in nominating or requesting determinations of eligibility for individual properties or districts. See instructions in *Guidelines* for Completing National Register Forms (National Register Bulletin 16). Complete each item by marking "x" in the appropriate box or by entering the requested information. If an item does not apply to the property being documented, enter "N/A" for "not applicable." For functions, styles, materials, and areas of significance, enter only the categories and subcategories listed in the instructions. For additional space use continuation sheets (Form 10-900a). Type all entries.

1. Name o	of Property								
historic nam		City Hal	11						
other name:	s/site number								
									
2. Location							1 1	ian and Bastian	
street & number 220 W. Monroe Inot for publication							,		
city, town		Mount Pl					vicin		
state	Iowa	code	TA	county	Henry	code	_087	zip code 5	2641
3. Classifi	ication								
Ownership (Category of	Property		Number of Re	sources wi	thin Property	
private			X building			Contributing		ontributing	
Dublic-lo	ral		district	(5)		1	0	buildings	
public-S			site					sites	
public-5			structure					structures	
public-r-i	euerai		=	8		***************************************			
			object			1	0	objects	
						<u> </u>		Total	
Name of rel	ated multiple	property listin	g:		t D1	Number of co	ntributing r	esources previo	ously
Architec	cural & H	istorical	Resources	OI MO	unt Pleasa	int, li se d in the N	ational Reg	gister <u>U</u>	
4. State/F	ederal Age	ncy Certifica	ition						
In my op Signature	inion, the pro	perty mee	ts does no			ssional requirement gister criteria. S			
In my op	inion, the pro	perty mee	ts does no	ot meet th	e National Re	gister criteria. S	e continuati	ion sheet.	<u>_</u>
Signature	of commenting	or other officia	ı				Date	θ	
State or F	ederal agency	and bureau							
5. Nations	al Park Serv	ice Certifica	ition				· w th.	·	
l, hereby, co	ertify that this	property is:		1		ت عدر تا يرتي جدم العداد حد _	al Bogi	rticu	
See o	in the Nationa	et.	6	Xlce	aust	egue !		9/6/	191
		r the National				V			
	. See conti						 -		
	ed not eligibl	e for the							
National	Register.							···	
removed other, (e.		ional Register	·		2	·	-		
				7	Signature of t	he Keeper	-	Date of Acti	lion

Current Functions (enter categories from instructions)		
GOVERN	MENT/City Hall	
Materials (enter categories from instructions)		
foundation	Bedford Stone	
	Bedford Stone	
roof	Asphalt Shingles	
other		
	GOVERNI Materials (er foundation _ walls	

Describe present and historic physical appearance.

This one and one-half story stone building was constructed in 1936 one block west of the northwest corner of the Square (220 W. Monroe). It was built as a combination city hall and fire station. Consequently, we find a building with a symmetrical main block, with an L-shaped fire department/police wing on the east and south sides. The main block of the building measures 31'x40', the east side of the "L" is 24', and the south side is 20' wide.

Rectangular in shape with a gable roof, the main block presents a very formal appearance, with a symmetrical facade on the eave side. The projecting entrance is flanked by pilasters, and capped by an entablature with round arch and rosette windows above. Modillions are found just below the roof along the cornice, and the major windows and doors are jack arched. These classical elements are counterbalanced by a gable roof with stepped ends, and a projecting gable above the front door which create a strong Dutch Colonial feeling. The building is constructed of random ashlar stone that was salvaged from the Seeley Memorial Y.M.C.A./High School when it burned in 1932. Rusticated stone is used for the high foundation, and the arches above windows. The L-shaped wing is built at ground level, and is a single story in front, but two stories, plus a tall fire hose drying tower, across the back.

The wing to the east (fire department) has undergone the most changes. Originally the fire door was set back approximately 8' from the front plane of the building. This was extended forward to provide additional space when the fire department moved, but the jack arched opening was also moved forward, then blocked-in. Windows along the east wall were also blocked-in with stone. The opposite end of the "L" was also closed in at that time. The other major exterior alteration is the replacement of the tile roof with asphalt shingles, sometime after 1952. In spite of these alterations, the basic design of the building remains.

On the interior, the main block is one-half story above street level. All floors are terrazzo and woodwork is oak. A central hall on the main floor has offices opening off to each side. The basement level continues this plan. Stairs at the south end of the hall lead both to the basement, and to the upper level. The top floor is only a half story and contains two rooms. The L-shaped wing is accessible from the main block through a doorway at the south end by the stairs. Overall, few changes have been made on the interior. See continuation sheet

8. Statement of Significance		
Certifying official has considered the significance of this pro-	perty in relation to other properties: statewide incally	
Applicable National Register Criteria A B XC	□□	
Criteria Considerations (Exceptions)	□D □E □F □G	
Areas of Significance (enter categories from instructions) Architecture	Period of Significance 1936	Significant Dates 1936
	Cultural Affiliation N.A.	
Significant Person N.A.	Architect/Builder K.A. Bergdahl, Bldr. Wm. Weibley, Archt.	

State significance of property, and justify criteria, criteria considerations, and areas and periods of significance noted above.

This building is significant under Criterion C as an example of revival style public architecture (city hall) designed and executed during the 1930s.

This relatively small stone city hall was constructed in 1936 as a W.P.A. project. It is an eclectic blending of colonial revival styles (Dutch, Georgian, a touch of Mission). This is somewhat unusual, as classical revival was most often used for public buildings. There is not a monumental quality to this building. It appears almost cottage-like when compared to the Henry County Courthouse (1913) or U.S. Post Office (1936). The fire department/police wing does nothing to dispel this feeling. Despite the lack of monumentality, this a a nicely executed design for a municipal building in a county seat town.

The architect of the building was Wm. Weibley of Burlington. He had been involved with a remodeling of the Brazelton House Hotel coffee shop in the 1920s. It has not been determined if public architecture was a specialty of his. K.A. Bergdahl was a well-known local builder who was responsible for many of the early 20th century buildings in Mount Pleasant. During the Depression, Bergdahl worked on several of the W.P.A. projects in the community. The largest of these was the construction of the new city hall in 1936. Even with the stone being salvaged from the burned Seeley Memorial Y.M.C.A./High School, the building was still said to cost \$50,000.

9. Major Bibliographical References	
Mt. Pleasant Free Press, 29 Aug 1935, Historic photographs.	, 5 Sept 1935, 17 Oct 1935
•	See continuation sheet
Previous documentation on file (NPS): preliminary determination of individual listing (36 CFR 67)	Primary location of additional data:
has been requested	State historic preservation office
previously listed in the National Register	Other State agency
previously determined eligible by the National Register	Federal agency
designated a National Historic Landmark	X Local government
recorded by Historic American Buildings	University
Survey #	Other Specify repository:
Record #	opecity repository.
10. Geographical Data	
Acreage of property	
UTM References	
A 1 15 6 2 1 5 5 0 4 5 3 5 8 4 0 Zone Easting Northing	B Zone Easting Northing
	See continuation sheet
Verbal Boundary Description	
Lots 1, 2, Blk 5, Original Town, City	y of Mount Pleasant.
	See continuation sheet
Day to the state of the state o	
Boundary Justification	
This is the area historically associa	ated with this resource.
	
	See continuation sheet
11. Form Prepared By	
name/title Molly Myers Naumann, Consul	
organization City of Mount Pleasant	date <u>May 1991</u>
street & number <u>City Hall, 202 W. Monroe</u>	telephone <u>(319) 385-1470</u>

__ state ___

IA zip code <u>52641</u>

city or town Mount Pleasant

United States Department of the Interior National Park Service

National Register of Historic Places Continuation Sheet

Section number __7 ___ Page __2__



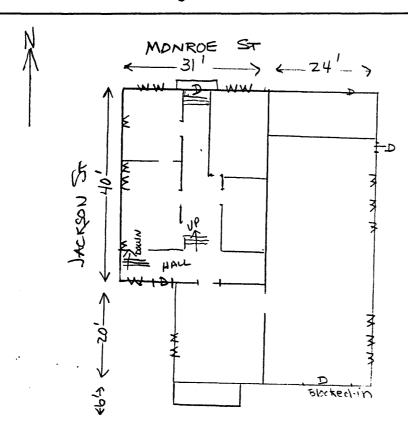
1952 photograph of City Hall.

United States Department of the Interior National Park Service

National Register of Historic Places Continuation Sheet

Section number _____7 Page __3

CFN-259-1116

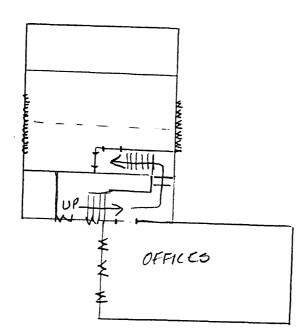


MAIN LEVEL

(L SHAPED AREA AT
GRADE; MAIN BLOCK

UP 1/2 Story)

BASEMENT UNDER MAIN BLOCK ONLY



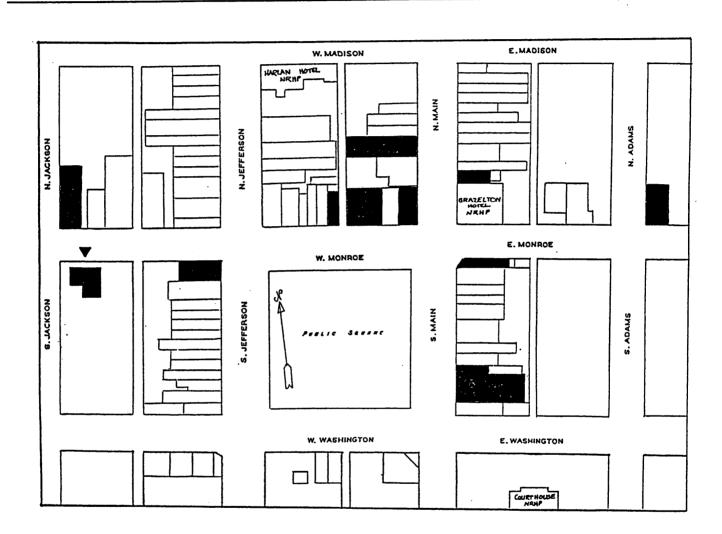
UPPER LEVEL OF MAIN BLOCK
IS A HALF-STORY & IS
HALF A FLOOR ABOUT
"OFFICES."

United States Department of the Interior National Park Service

National Register of Historic Places Continuation Sheet

Section number 7 Page 4

CFN-259-1116



MOUNT PLEASANT PUBLIC SQUARE

Shaded buildings are those being nominated.

indicates specific building being nominated.

United States Department of the Interior National Park Service

National Register of Historic Places Continuation Sheet

Section number Photo Page

CFN-259-1116

