NATIONAL REGISTER OF HISTORIC PLACES INVENTORY -- NOMINATION FORM

FOR NPS USE ONLY

RECEIVED

DATE ENTERED

MAY 31 1978

NOV 1 6 1978

		and the second sec				
SEE INSTRUCTIONS IN HOW TO COMPLETE NATIONAL REGISTER FORMS TYPE ALL ENTRIES COMPLETE APPLICABLE SECTIONS						
1 NAME						
HISTORIC	Bank of Italy					
AND/OR COMMON	Livermore City Hall					
LOCATION						
STREET & NUMBER	2250 First Street					
			NOT FOR PUBLICATION			
CITY, TOWN	CONGRESSIONAL DISTRICT					
	Livermore	VICINITY OF	9			
STATE		CODE	COUNTY	CODE		
,	California	06	Alameda	001	2	
CLASSIFICATION						

CATEGORY	OWNERSHIP	STATUS	PRES	ENTUSE
DISTRICT XBUILDING(S)	PUBLIC X_PRIVATE		AGRICULTURE	MUSEUM
	PRIVATE BOTH	UNOCCUPIED WORK IN PROGRESS	COMMERCIAL EDUCATIONAL	PARK PRIVATE RESIDENCE
SITE	PUBLIC ACQUISITION	ACCESSIBLE	ENTERTAINMENT	RELIGIOUS
OBJECT	IN PROCESS	YES: RESTRICTED XYES: UNRESTRICTED	GOVERNMENT INDUSTRIAL	SCIENTIFIC TRANSPORTATION
		NO	MILITARY	OTHER:

OWNER OF PROPERTY

	NAME	Howard A. Ives and Robert J. Schoen					
	STREET & NUMBER	Two Palo Alto Square, Suite 550					
	CITY, TOWN	Palo Alto			STATE California	94304	
	LOCATION	N OF LEGAL D	ESCRIPTION	J			_
	COURTHOUSE, REGISTRY OF DEEDS	,ETC. Alameda Cour	nty Courthouse				
	STREET & NUMBER	1225 Fallon	Street				
	CITY, TOWN	Oakland			state California	94612	
6	REPRESEN	NTATION IN F	EXISTING SU	RVEYS			_
	TITLE (UNKNO	WN)					
	DATE			FEDERALSTATE	COUNTYLOCAL	· •••••••	_
	DEPOSITORY FOR SURVEY RECORDS		······································				
	CITY, TOWN				STATE		

7 DESCRIPTION

CONDITION		CHECK ONE	CHECK ONE	
EXCELLENT X_GOOD	DETERIORATED RUINS	XUNALTERED ALTERED	XORIGINAL	SITE DATE
FAIR	UNEXPOSED			

DESCRIBE THE PRESENT AND ORIGINAL (IF KNOWN) PHYSICAL APPEARANCE

This "Renaissance Revival" style structure is located on the corner of First Street. The entry facade on First Street is approximately forty-seven feet long and thirty-five feet high. The facade is punctuated with three half round arched openings approximately eight feet wide and twenty-one feet high and spaced symetrically. The center opening is the Building Entrance with glazing above the door to match the adjacent window openings. The openings flanking the entrance are wood sash with clear glass. All openings are recessed to the interior surface to create a heavy shadow pattern. The window sills are approximately four feet above sidewalk level and rest on a solid stone grade beam which runs around the facade of the building.

The remainder of the facade is made up of fourteen courses of rusticated cut stone, a single pilaster projecting three inches from the facade between each of the three openings, and a double pilaster at the corners of the building. The pilasters are rusticated to match the facade wall. Each pilaster has a carved base and an ornate carved capitol of corinthian origin. The keystone above each arched opening has a stone sculptured head of a woman. Above the pilaster capitols is an architrave, a taemia, an entablature with applied relief sculpture of the French "Fleur-de-lis" in line with each pilaster below and the name "Bank of Italy" carved in the center of the span of the architrave. This is topped by a banding of egg and dart, simulated beam ends or triglyphs, and covered with a stone cornice with a coffered soffit. At the roof line of the building is a balustrade of turned balusters, square posts in line with the pilasters below, capped with a simple top rail. Centered above the middle arched opening at the roof is a white painted flag pole.

The facade on South Livermore Avenue is approximately sixty-three feet long and thirty-five feet high and is of identical fenestration to the First Street facade with the exceptions that there are four half round arched window openings, no doorway, and no flag pole at the roof. The remaining two facade are blank and against adjacent buildings. The exterior of the present building remains virtually unchanged from its original appearance.

8 SIGNIFICANCE

PERIOD	OD AREAS OF SIGNIFICANCE CHECK AND JUSTIFY BELOW					
_PREHISTORIC	ARCHEOLOGY-PREHISTORIC	COMMUNITY PLANNING	LANDSCAPE ARCHITECTURE	RELIGION		
1400-1499	ARCHEOLOGY-HISTORIC	CONSERVATION	LAW	SCIENCE		
_1500-1599	AGRICULTURE	ECONOMICS	LITERATURE	SCULPTURE		
_1600-1699	ARCHITECTURE	EDUCATION	MILITARY	SOCIAL/HUMANITARIAN		
_1700-1799	ART	ENGINEERING	MUSIC	THEATER		
_1800-1899	COMMERCE	EXPLORATION/SETTLEMENT	PHILOSOPHY	TRANSPORTATION		
<u>x</u> _1900-	COMMUNICATIONS	INDUSTRY	XPOLITICS/GOVERNMENT	OTHER (SPECIFY)		
	·	INVENTION	•			
SPECIFIC DAT	ES 5/17/21 to 1/3/22	BUILDER/ARCH	HITECT Edward T. Foul Alfred J. Stor	kes - Architect m - Builder		

STATEMENT OF SIGNIFICANCE

The building was designated a historical structure by the Livermore City Council on December 12, 1977 under Chapter 11 of Sections 1 and 2 of Ordinance 905 adopted December 13, 1976 and Ordinance 906 adopted December 20, 1976.

The Bank of Italy commissioned Alfred J. Storm to construct the Building on May 17, 1921 to be the 13th branch of what is now the largest banking system in the world, the Bank of America. During construction, the Bank of Italy operated out of temporary offices next door on Lizzie Street, (now S. Livermore Ave.).

The branch was officially opened on January 3, 1922 by Charles Arnette Smith, manager. The first customers were Lloyd Henry Lassen and Zelda Hazel Lassen, prominent local farmers. The local Chamber of Commerce gave a reception and dinner that evening. The Toastmaster was Mr. Thomas W. Norris, President of the competing First National Branch of Livermore.

The building was purchased by the City of Livermore for use as City Hall on August 28, 1957. Since that time, livermore's population has grown from 12,000 to over 48,000 residents. The building known as "City Hall" for the past 30 years is identified as the focal point of city government during the city's period of major growth. Because of continually expanding needs, the City of Livermore will soon be moving into a newly constructed City Hall Center.

Landmark status has been given to the granite faced building, not only for its own historic and architectural features, but because it stands across Livermore's center from other historical buildings of the same era and style.

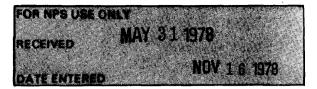
The Bank of Italy is architecturally significant as an early 20th century Second Renaissance Revival bank building, and is an excellent example of the neo-classic architecture which embellished California's early 20th century townscape.

9 MAJOR BIBLIOGRAPHICAL REFERENCES

See Bankitaly Life, January 1922 - Enclosed -

		· · · · · · · · · · · · · · · · · · ·		
10 GEOGRAPHICAL ACREAGE OF NOMINATED PROP	DATA Approx. 2571 Sc	<u>1.</u> Ft. (-1/16 Ac	re)	
QUADRANGLE NAME NE/4	Livermore 15' Quad	irangle	UADRANGLE SCALE	1:2400
UTM REFERENCES A [1, 0] [6] 0, 8] 7, 0, 1 ZONE EASTING C 4 1 1 1 1 1 1 1	0 4, 1, 7, 1, 0, 8, 0 NORTHING		NG NORTH	ING
		FL L		
GLII LII LII		нЦЦ ЦЦ		
VERBAL BOUNDARY DESC	RIPTION			
(See Continu	ation Sheet)			
LIST ALL STATES AN	D COUNTIES FOR PROPER	TIES OVERLAPPING STA	TE OR COUNTY BOU	NDARIES
STATE	CODE	COUNTY		CODE
STATE	CODE	COUNTY	••••••••••••••••••••••••••••••••••••••	CODE
ORGANIZATION N.A. STREET & NUMBER Two Palo	Ives and Robert J. Alto Square, Suite		2/27/78 DATE TELEPHONE (415) 493-4004	
CITY OR TOWN Palo Alto	D		state C alifornia	94304
19 CT ATE INCTODIC		N OFFICED OF		
12 STATE HISTORIC				ÎN .
	LUATED SIGNIFICANCE OF			
NATIONAL	514	TE		
As the designated State Historic hereby nominate this property for criteria and procedures set forth	or inclusion in the National	Register and certify that		
STATE HISTORIC PRESERVATION C	OFFICER SIGNATURE	Knoy	MEllon	· · · · · · · · · · · · · · · · · · ·
TITLE State Historic	Preservation Office	er	DATE 5/22/	78
FOR NPS USE ONLY	C DRODEDTV IS INCLUSED	IN THE NATIONAL OF	INTER	
I HEREBY CERTIFY THAT THI		IN THE NATIONAL REG		
: 1 Chail	- allen		DATE //	. 1678
ATTEST:	AL REGISTER	-	DATE 11.	· 16.78 15-78
CHIEF OF REGISTRATION	<u>~</u>			- •

NATIONAL REGISTER OF HISTORIC PLACES **INVENTORY -- NOMINATION FORM**

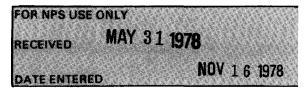


CONTINUATION SHEET	ITEM NUMBER 9	page 2
Bank of Italy - Live MAJOR BIBLIOGRAPHICA		
ADDITIONAL REFERENCE	S ATTACHED (3):	
Livermore Herald, Li	vermore, CA	
DATE	PAGE	REFERENCE
May 21,1921	Front Page	MicroFilm #11
December 31,1921	Front Page	Period January 1, 1921 to December 28, 1923
January 7, 1922	Front Page & Page Eight	Livermore Public Library
Additional Reference	s Available:	
August 2, 1957	Page 2	MicroFilm #28
March 21, 1958	Front Page	August 2, 1957 to May 1, 195 Livermore Public Library
Livermore News, Live	rmore, CA	
July 9, 1957	Front Page	MicroFilm #27
July 30, 1957	Page 2	January 22, 1956 to October

March 25, 1958 Front Page 7, 1958

Livermore Public Library

NATIONAL REGISTER OF HISTORIC PLACES INVENTORY -- NOMINATION FORM



CONTINUATION SHEET

ITEM NUMBER 10 PAGE 1


L-837097

That parcel of land in the City of Livermore, County of Alameda, State of California, described as follows:

Portion of Block 1, Map of the McLeod Tract, filed September 8, 1875, Map Book 6, page 2, Alameda County Records, described as follows:

Beginning at the Point of intersection of the northeastern line of South Livermore Avenue, formerly Lizzie Street, with the north-western line of First Street, as said avenue and street existed November 11, 1942; thence along the said line of South livermore Avenue north 38° 46' west 62.96 feet; thence north 42° 19' 30" east 37.87 feet until intersected by the direct production north-westerly of the southwestern boundary line of that certain parcel of land described in deed to L. Schenone and wife, recorded June 21, 1922, Series No. S-209827, in Book 212 of Official Records of Alameda County, page 278; thence along the said line so produced, and along the southwestern boundary line of the Schenone parcel of land south 47° 40' 30" east 62.20 feet to a point on the said northwestern line of First Street, also known as East First Street; thence along the said last mentioned line south 42°19' 30" west 47.62 feet to the point of beginning.

NATIONAL REGISTER OF HISTORIC PLACES INVENTORY -- NOMINATION FORM



CONTINUATION SHEET

ITEM NUMBER 10 PAGE 2

