


Plate LIII. SUTTER'S FORT, 1849 Sacramento Reproduced through the courtesy of the Bancroft Library, University of California, Berkeley 4, California

33. Sutter's Fort, California, April, 1849. This is the most accurate drawing of this post.

From William Rich Hutton, California, 1847-1852 (San Marino, 1942), Plate LIII.



SUTTER'S FORT NEW HELVETIA.

UNITED STATES DEPARTMENT OF THE INTERIOR NATIONAL PARK SERVICE

NATIONAL REGISTER OF HISTORIC PLACES PROPERTY PHOTOGRAPH FORM

FOR NPS	USE OI	NLY		
RECEIVE	D			
DATEEN	HEHED			

SEE INSTRUCTIONS IN HOW TO COMPLETE NATIONAL REGISTER FORMS TYPE ALL ENTRIES -- ENCLOSE WITH PHOTOGRAPH

1 NAME HISTORIC Sutt	er's Fort			
AND/OR COMMON	itter's Fort			
2 LOCATION				
CITY, TOWN Saci	camentoVICINITY OF	COUNTY Sacramento	STATE	California
3 PHOTO REF	ERENCE			
PHOTO CREDIT	National Archives	DATE OF PHOTO	Unknown	
NEGATIVE FILED AT	Unknown			
4 IDENTIFICA	TION			
DESCRIBE VIEW, DIRECT	ION, ETC. IF DISTRICT, GIVE BUILDING NAME & STREET		PHOTO NO	
Photograph of hist	oric lithrograph of Sutter's For	t		





UNITED STATES DEPARTMENT OF THE INTERIOR NATIONAL PARK SERVICE

NATIONAL REGISTER OF HISTORIC PLACES PROPERTY PHOTOGRAPH FORM

FOR NPS	USE O	NLY		
RECEIVE	D			
-	TEDED			
DATE EN	HEREU			


SEE INSTRUCTIONS IN HOW TO COMPLETE NATIONAL REGISTER FORMS TYPE ALL ENTRIES -- ENCLOSE WITH PHOTOGRAPH

1	NAME HISTORIC	Sutter's Fort			1.9
	AND/OR COMMON	Sutter's Fort			
. 2	LOCATIO	N cramento	VICINITY OF	COUNTY	STATE California
3	PHOTO CREDIT NEGATIVE FILED AT	EFERENCE James Dillon NHL, NPS, 110	0 L St., Washington,	DATE OF PHOTO	Sept. 1975
4 Cer		RECTION, ETC. IF DISTRICT. (GIVE BUILDING NAME & STREET	emaining	ΡΗΟΤΟ ΝΟ.
					INT: 2983-75



UNITED STATES DEPARTMENT OF THE INTERIOR NATIONAL PARK SERVICE

NATIONAL REGISTER OF HISTORIC PLACES PROPERTY PHOTOGRAPH FORM




SEE INSTRUCTIONS IN HOW TO COMPLETE NATIONAL REGISTER FORMS TYPE ALL ENTRIES -- ENCLOSE WITH PHOTOGRAPH

1 NAME			
HISTORIC	Sutter's Fort		
AND/OR COM	MON Sutter's Fort	·····	
2 LOCA	TION	-	
CITY, TOWN	SacramentoVICINITY OF	COUNTY Sacramen	to California
PHOTO	O REFERENCE		
PHOTO CRED	^T James Dillion	DATE OF PHOTO	Sept. 1975
NEGATIVE FIL	ED AT NHL, NPS, 1100 L Street, Washington,	$D_{\bullet}^{\tau}C_{\bullet}$	
IDENT	IFICATION		
DESCRIBE VIE	W, DIRECTION, ETC. IF DISTRICT, GIVE BUILDING NAME & STREET		PHOTO NO.
oking sout	n along 28th St. towards K Street		



> UNITED STATES DEPARTMENT OF THE INTERIOR NATIONAL PARK SERVICE

NATIONAL REGISTER OF HISTORIC PLACES PROPERTY PHOTOGRAPH FORM



SEE INSTRUCTIONS IN HOW TO COMPLETE NATIONAL REGISTER FORMS TYPE ALL ENTRIES -- ENCLOSE WITH PHOTOGRAPH

1	NAME				
	HISTORIC	Sutter's For	t		
	AND/OR COMMO	N Sutter's For	t		*
2	LOCATIO	DN			
	CITY, TOWN	Sacramento	VICINITY OF	COUNTY	California
3	РНОТО	REFERENCE			
	PHOTO CREDIT	James Dillon		DATE OF PHOTO	Sept. 1975
	NEGATIVE FILED	NHL, NES, 1100	L St. Washington	, D.C.	
4	IDENTIF	ICATION			
	DESCRIBE VIEW, I	DIRECTION, ETC. IF DISTRICT, G	IVE BUILDING NAME & STREE	т	ΡΗΟΤΟ ΝΟ.
V	iew along 2	8th St, the east b	ound		

INT: 2983-75