

Form No. 10-301a (Pev. 10-7%) UNITED STATES DEPARTMENT OF THE INTERIOR NATIONAL PARK SERVICE

### NATIONAL REGISTER OF HISTORIC PLACES PROPERTY PHOTOGRAPH FORM

JUN 9 1975 RECEIVED DATE ENTEREDAUG 1 9 1975

FOR NPS USE ONLY

SEE INSTRUCTIONS IN HOW TO COMPLETE NATIONAL REGISTER FORMS TYPE ALL ENTRIES **ENCLOSE WITH PHOTOGRAPH** 

**NAME** 

HISTORIC

CITY, TOWN

PHOTO CREDIT

**NEGATIVE FILED AT** 

AND/OR COMMON Village of Chesterfield

**LOCATION** 

Chesterfield

Recklesstown

VICINITY OF

COUNTY Burlington

March 1975

STATE New Jersey

**PHOTO REFERENCE** 

W#11iam Dale

Box 671, R.D.#4 Vincentown NJ

IDENTIFICATION

DATE OF PHOTO

DESCRIBE VIEW, DIRECTION, ETC. IF DISTRICT, GIVE BUILDING NAME & STREET

Camera facing southwest at intersection B Buttonwood tree



Form No. 10-301a (Pev. 10-7-) UNITED STATES DEPARTMENT OF THE INTERIOR FOR NPS USE ONLY NATIONAL PARK SERVICE JUN 9 1975 RECEIVED NATIONAL REGISTER OF HISTORIC PLACES PROPERTY PHOTOGRAPH FORM DATE ENTERED AUG 1 9 1976 SEE INSTRUCTIONS IN HOW TO COMPLETE NATIONAL REGISTER FORMS TYPE ALL ENTRIES **ENCLOSE WITH PHOTOGRAPH NAME** HISTORIC REcklesstown AND/OR COMMON Village of Chesterfield LOCATION New Jersey **Burlington** Chesterfield CITY, TOWN VICINITY OF COUNTY STATE **PHOTO REFERENCE** PHOTO CREDIT DATE OF PHOTO March 1975 William Dale NEGATIVE FILED AT 08088 Box 671, R.D.#4 Vincentown, NJ

**IDENTIFICATION** 

camera facing northeast

DESCRIBE VIEW, DIRECTION, ETC. IF DISTRICT, GIVE BUILDING NAME & STREET Bullock Mansion(#8 On reference map) Crosswicks-Chesterfield Road

PHOTO NO.



(Pev. 10-7:4) UNITED STATES DEPARTMENT OF THE INTERIOR FOR NPS USE ONLY NATIONAL PARK SERVICE JUN 9 1975 RECEIVED NATIONAL REGISTER OF HISTORIC PLACES PROPERTY PHOTOGRAPH FORM DATE ENTEREDAUG 1 9 1076 SEE INSTRUCTIONS IN HOW TO COMPLETE NATIONAL REGISTER FORMS TYPE ALL ENTRIES **ENCLOSE WITH PHOTOGRAPH NAME** HISTORIC Recklesstown AND/OR COMMON Village of Chesterfield LOCATION COUNTY Burlington STATE New Jersey Chesterfield VICINITY OF

# **PHOTO REFERENCE**

CITY, TOWN

Form No. 10-301a

PHOTO CREDIT William Dale

Box 671 R.D.#4 Vincentown, NJ 08088

**NEGATIVE FILED AT** 

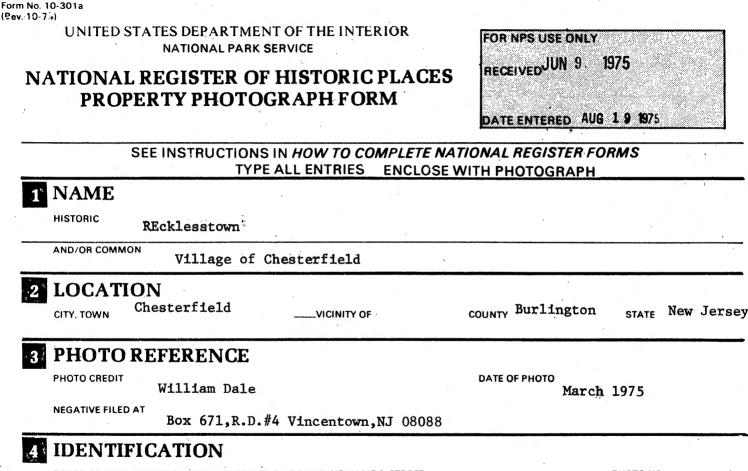
IDENTIFICATION

DESCRIBE VIEW, DIRECTION, ETC. IF DISTRICT, GIVE BUILDING NAME & STREET PHOTO NO Chesterfield Baptist Church (#18 on reference map) Crosswicks-Chesterfield Road camera facing mortheast

DATE OF PHOTO

March 1975





DENTIFICATION

DESCRIBE VIEW, DIRECTION, ETC. IF DISTRICT, GIVE BUILDING NAME & STREET

Recklesstown TAvern(#23 on reference map)

camera facing north



Form No. 10-301a (Pev. 10-73) UNITED STATES DEPARTMENT OF THE INTERIOR NATIONAL PARK SERVICE NATIONAL REGISTER OF HISTORIC PLACES

DATE ENTERED AUG 1 9 1975

1975

March 1975

PHOTO NO.

FOR NPS USE ONLY

RECEIVED JUN 9

COUNTY Burlington

DATE OF PHOTO

PROPERTY PHOTOGRAPH FORM

SEE INSTRUCTIONS IN HOW TO COMPLETE NATIONAL REGISTER FORMS TYPE ALL ENTRIES **ENCLOSE WITH PHOTOGRAPH** 

### **NAME**

HISTORIC Recklesstown

Village of Chesterfield

Chesterfield

LOCATION CITY, TOWN

PHOTO CREDIT

**NEGATIVE FILED AT** 

AND/OR COMMON

PHOTO REFERENCE

camera facing west

William Dale

Box 671, R.D. #4 Vincentown, NJ 08088

VICINITY OF

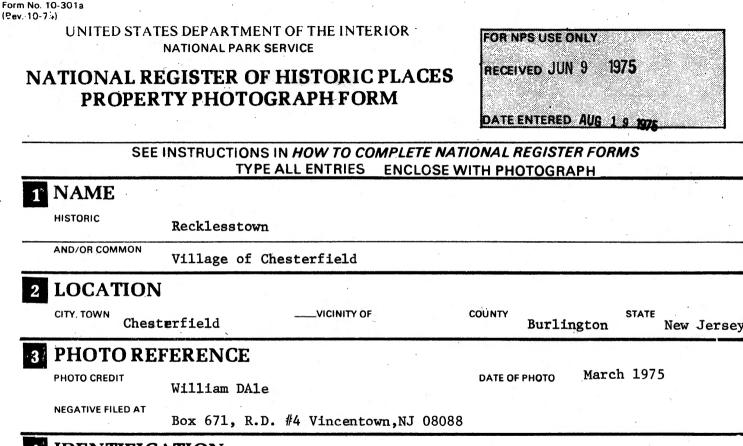
IDENTIFICATION

DESCRIBE VIEW, DIRECTION, ETC. IF DISTRICT, GIVE BUILDING NAME & STREET

#38 of reference map Chesterfield General Store

STATENEW Jersey





**IDENTIFICATION** 

camera facing south

DESCRIBE VIEW, DIRECTION, ETC. IF DISTRICT, GIVE BUILDING NAME & STREET

House #24 on reference map Kessler House

PHOTO NO.



Form No. 10-301a (Pev. 10-7.)

> UNITED STATES DEPARTMENT OF THE INTERIOR NATIONAL PARK SERVICE

#### NATIONAL REGISTER OF HISTORIC PLACES PROPERTY PHOTOGRAPH FORM

FOR NPS USE ONLY RECEIVED JUN 9 1975 DATE ENTERED AUG 1 9 1975

SEE INSTRUCTIONS IN HOW TO COMPLETE NATIONAL REGISTER FORMS TYPE ALL ENTRIES ENCLOSE WITH PHOTOGRAPH

#### **NAME**

HISTORIC Recklesstown

AND/OR COMMON Village of Chesterfield

### **LOCATION**

CITY. TOWN Chesterfield

\_VICINITY OF

COUNTY Burlington STATNew Jersey

# **PHOTO REFERENCE**

PHOTO CREDIT William Dale

NEGATIVE FILED AT Box 671, R.D. A. Vincentown, NJ

#### IDENTIFICATION

DESCRIBE VIEW, DIRECTION, ETC. IF DISTRICT, GIVE BUILDING NAME & STREET

Chesterfield Township Municipal Building

PHOTO NO. 7

DATE OF PHOTO March 1975

#21 on reference map Bordentown-Chesterfield Road camera facing southwest



Form No. 10-301a (Pev. 10-7-) UNITED STATES DEPARTMENT OF THE INTERIOR NATIONAL PARK SERVICE

### NATIONAL REGISTER OF HISTORIC PLACES PROPERTY PHOTOGRAPH FORM

FOR NPS USE ONLY 1975 RECEIVED

AUG 1 9 1975 DATE ENTERED

# SEE INSTRUCTIONS IN HOW TO COMPLETE NATIONAL REGISTER FORMS

#### **NAME**

HISTORIC Recklesstown

AND/OR COMMON Village of Chesterfield

# **LOCATION**

CITY. TOWN Chesterfield

\_VICINITY OF

COUNTY Burlington

DATE OF PHOTO

**ENCLOSE WITH PHOTOGRAPH** 

March, 1975

### **PHOTO REFERENCE**

PHOTO CREDIT William Dale

Box 671, R.D. #4 Vincentown, NJ

TYPE ALL ENTRIES

#### **IDENTIFICATION**

DESCRIBE VIEW, DIRECTION, ETC. IF DISTRICT, GIVE BUILDING NAME & STREET

House #46 of reference map Georgetown-Chesterfield Rd. Phares House camera facing east

STATNew Jersey



Form No. 10-301a (Pev -10-7')

UNITED STATES DEPARTMENT OF THE INTERIOR NATIONAL PARK SERVICE

## NATIONAL REGISTER OF HISTORIC PLACES PROPERTY PHOTOGRAPH FORM

JUN 9 1975 RECEIVED DATE ENTEREDAUG 1 9 1975

# SEE INSTRUCTIONS IN HOW TO COMPLETE NATIONAL REGISTER FORMS

## **NAME**

Recklesstown HISTORIC

AND/OR COMMON Village of Chesterfield

## **LOCATION**

CITY, TOWN

TYPE ALL ENTRIES

VICINITY OF

COUNTY Burlington

DATE OF PHOTO

**ENCLOSE WITH PHOTOGRAPH** 

FOR NPS USE ONLY

STATE New Jerse

# **PHOTO REFERENCE**

PHOTO CREDIT

Chesterfield

William Dale

Box 671, RD 4, Vincentown, N.J.

March, 1975

**NEGATIVE FILED AT** 

**IDENTIFICATION** 

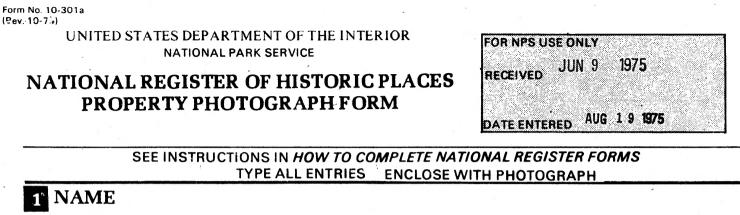
PHOTO NO.

DESCRIBE VIEW, DIRECTION, ETC. IF DISTRICT, GIVE BUILDING NAME & STREET

House # 51 on reference map Georgetown-Chesterfield Rd. Stillwell House

camera facing south





# HISTORIC

AND/OR COMMON

CITY, TOWN

PHOTO CREDIT

NEGATIVE FILED AT

Recklesstown

"Village of Chesterfield

**LOCATION** Chesterfield

VICINITY OF

Burlington

STATE

PHOTO REFERENCE

William Dale

Box 671, R.D.#4 Vincentown, NJ 08088

March 1975

New Jersey

**IDENTIFICATION** 

DESCRIBE VIEW, DIRECTION, ETC. IF DISTRICT, GIVE BUILDING NAME & STREET

**DATE OF PHOTO** 

PHOTO NO. camera facing south Crosswicks-Chesterfield ROad toward intersection

G



Form'No. 10-301a (Pev -10-7-1 UNITED STATES DEPARTMENT OF THE INTERIOR FOR NPS USE ONLY NATIONAL PARK SERVICE JUN 9 1975 RECEIVED NATIONAL REGISTER OF HISTORIC PLACES PROPERTY PHOTOGRAPH FORM DATE ENTERED AUG 1 9 1975 SEE INSTRUCTIONS IN HOW TO COMPLETE NATIONAL REGISTER FORMS TYPE ALL ENTRIES **ENCLOSE WITH PHOTOGRAPH NAME** Recklesstown HISTORIC AND/OR COMMON

Willage of Chesterfield

LOCATION

**PHOTO REFERENCE** 

Chesterfield

VICINITY OF

William Dale

Box 671, R.D.#4 Vincentown, NJ 08088

CITY TOWN

PHOTO CREDIT

**NEGATIVE FILED AT** 

IDENTIFICATION

DESCRIBE VIEW, DIRECTION, ETC. IF DISTRICT, GIVE BUILDING NAME & STREET

March 1975

COUNTY Burlington

DATE OF PHOTO

STATE New Jersey

camera fating west Jacobstown-Chesterfield Road toward intersection Ι



Form No. 10-301a (Pev 10-7-) UNITED STATES DEPARTMENT OF THE INTERIOR NATIONAL PARK SERVICE

### NATIONAL REGISTER OF HISTORIC PLACES PROPERTY PHOTOGRAPH FORM

JUN 9 1975 RECEIVED DATE ENTERED AUG 1 9 1975 SEE INSTRUCTIONS IN HOW TO COMPLETE NATIONAL REGISTER FORMS

TYPE ALL ENTRIES

# NAME

AND/OR COMMON

Recklesstown HISTORIC

# LOCATION

Village of Chesterfield

#### Chesterfield CITY TOWN

VICINITY OF

**ENCLOSE WITH PHOTOGRAPH** 

Burlington

FOR NPS USE ONLY

# **PHOTO REFERENCE**

William DAle PHOTO CREDIT

Box 671, R.D. #4, Vincentown, NJ 08088

DATE OF PHOTO

March 1975

PHOTO NO.

NEGATIVE FILED AT

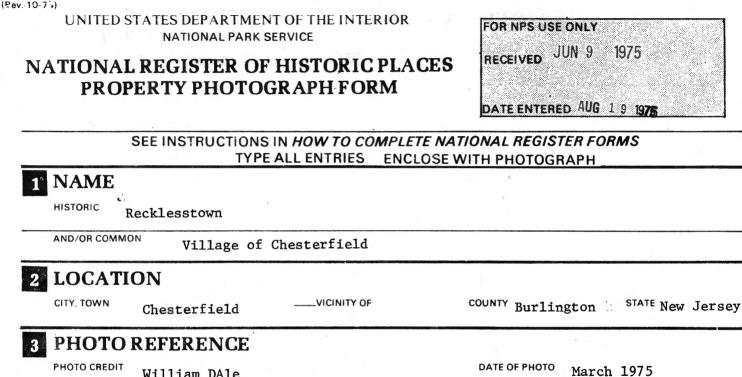
**IDENTIFICATION** 

New Jersey

DESCRIBE VIEW, DIRECTION, ETC. IF DISTRICT, GIVE BUILDING NAME & STREET

camera facing southeast Bordentown-Chesterfield Road toward intersection





# **NEGATIVE FILED AT**

Form No. 10-301a

IDENTIFICATION

Box 671, R.D.#4 Vincentown, NJ 08088

DESCRIBE VIEW, DIRECTION, ETC. IF DISTRICT, GIVE BUILDING NAME & STREET

camera facing northwest Crosswicks-Chesterfield Rd from intersection

PHOTO NO.



Form No. 10-301a (Pay .10-7:4) UNITED STATES DEPARTMENT OF THE INTERIOR FOR NPS USE ONLY NATIONAL PARK SERVICE RECEIVED JUN 9 1975 NATIONAL REGISTER OF HISTORIC PLACES PROPERTY PHOTOGRAPH FORM DATE ENTERED AUG 1 9 1975 SEE INSTRUCTIONS IN HOW TO COMPLETE NATIONAL REGISTER FORMS TYPE ALL ENTRIES ENCLOSE WITH PHOTOGRAPH **NAME** Recklesstown HISTORIC AND/OR COMMON Village of Chesterfield LOCATION Chesterfield COUNTY Burlington CITY. TOWN STATENEW Jersey VICINITY OF

**PHOTO REFERENCE** 

William Dale

Box 671, R.D. #4 Vincentown, NJ 08088

PHOTO CREDIT

**NEGATIVE FILED AT** 

IDENTIFICATION

DESCRIBE VIEW, DIRECTION, ETC. IF DISTRICT, GIVE BUILDING NAME & STREET

**DATE OF PHOTO** 

PHOTO NO. 14 €

March 1975

camera facing south Crosswicks-Chesterfield Road toward intersection



Form No. 10-301a (Pev. 10-7.) UNITED STATES DEPARTMENT OF THE INTERIOR NATIONAL PARK SERVICE

NATIONAL REGISTER OF HISTORIC PLACES PROPERTY PHOTOGRAPH FORM

RECEIVED JUN 9 1975 DATE ENTERED AUG 1 9 1975

#### SEE INSTRUCTIONS IN HOW TO COMPLETE NATIONAL REGISTER FORMS TYPE ALL ENTRIES \_ENCLOSE WITH PHOTOGRAPH

# NAME

HISTORIC Recklesstown

Village of Chesterfield

# **LOCATION**

PHOTO CREDIT

NEGATIVE FILED AT

CITY, TOWN

AND/OR COMMON

Chesterfield

VICINITY OF

COUNTY Burlington

DATE OF PHOTO

FOR NPS USE ONLY

March 1975

PHOTO NO.

STATE New Jersey

#### PHOTO REFERENCE

William Dale

Box 671, R.D.#4 Vincentown, NJ 08088

#### IDENTIFICATION

DESCRIBE VIEW, DIRECTION, ETC. IF DISTRICT, GIVE BUILDING NAME & STREET

camera facing north Georgetown-Chesterfield Road toward intersection



Form No. 10-301a (Pev. 10-7.) UNITED STATES DEPARTMENT OF THE INTERIOR NATIONAL PARK SERVICE NATIONAL REGISTER OF HISTORIC PLACES

PROPERTY PHOTOGRAPH FORM

JUN 9 1975 RECEIVED DATE ENTERED AUG 1 9 1975 SEE INSTRUCTIONS IN HOW TO COMPLETE NATIONAL REGISTER FORMS

FOR NPS USE ONLY

TYPE ALL ENTRIES ENCLOSE WITH PHOTOGRAPH

\_\_VICINITY OF

# NAME

Recklesstown HISTORIC

AND/OR COMMON Village of Chesterfield

LOCATION

Chesterfield CITY, TOWN

**PHOTO REFERENCE** 

PHOTO CREDIT William Dale Box 671, R.D. #4 Vincentown, NJ 08088 **NEGATIVE FILED AT** 


IDENTIFICATION

DESCRIBE VIEW, DIRECTION, ETC. IF DISTRICT, GIVE BUILDING NAME & STREET camera facin g southeast Crosswicks-Chesterfield Road

houses # 15,17, church 18 on reference map

COUNTY Burlington March 1975 DATE OF PHOTO

STATE New Jersey



Form No. 10-301a (Pev .10-7 A) UNITED STATES DEPARTMENT OF THE INTERIOR

NATIONAL PARK SERVICE NATIONAL REGISTER OF HISTORIC PLACES

PROPERTY PHOTOGRAPH FORM

JUN 9 1975 RECEIVED AUG 1 9 1975 DATE ENTERED

FOR NPS USE ONLY

SEE INSTRUCTIONS IN HOW TO COMPLETE NATIONAL REGISTER FORMS TYPE ALL ENTRIES \_ ENCLOSE WITH PHOTOGRAPH

**NAME** HISTORIC

Recklesstown

AND/OR COMMON Village of Chesterfield

**LOCATION** CITY, TOWN

PHOTO CREDIT

**NEGATIVE FILED AT** 

VICINITY OF Chesterfield

DATE OF PHOTO

COUNTY

March 1975

Burlington

William Dale

Box 671 R.D.#4 Vincentown, NJ 08088

IDENTIFICATION

DESCRIBE VIEW, DIRECTION, ETC. IF DISTRICT, GIVE BUILDING NAME & STREET

PHOTO NO.

New Jersey

Georgetown-Chesterfield Road A camera facing north

**PHOTO REFERENCE**