Form No. 10-300 (Rev. 10-74)

# 10-300 (Rev. 10-74) PHO509 141 UNITED STATES DEPARTMENT OF THE INTERIOR

NATIONAL PARK SERVICE

#### NATIONAL REGISTER OF HISTORIC PLACES **INVENTORY -- NOMINATION FORM**

DATA SHEET

FOR NPS USE ON Y

RECEIVED NOV 22 1977 APR 25 1978

SEEIN	ISTRUCTIONS IN <i>HOW T</i> TYPE ALL ENTRIES (				S
1 NAME					
HISTORIC X					
'Říngst	ton Railroad Stat	ion			
AND/OR COMMON					
Kingst	ton Depot				
2 LOCATION	,				
STREET & NUMBER					
	ton Road			NOT FOR PUBLICATION	
CITY, TOWN	(Wort Vingston)		Ren	congressional distr Edward Beard	IICT ~
outh Kingstown	n (West Kingston)	VICINITY OF CODE	Kep.	COUNTY	CODE
Rhode Island		44	Washi	ington	009
3 CLASSIFICA	ATION			-	
CATEGORY	OWNERSHIP	STATUS		PRES	ENT USE
DISTRICT	PUBLIC	XOCCUPIED		AGRICULTURE	MUSEUM
X_BUILDING(S)	X PRIVATE	UNOCCUPIED		COMMERCIAL	PARK
STRUCTURE	BOTH	WORK IN PROGRESS		EDUCATIONAL	PRIVATE RESIDENC
SITE	<b>PUBLIC ACQUISITION</b>	ACCESSI	BLE	ENTERTAINMENT	
OBJECT	_IN PROCESS	XYES: RESTRIC	TED	GOVERNMENT	SCIENTIFIC
	BEING CONSIDERED	YES: UNREST	RICTED	INDUSTRIAL	X_TRANSPORTATION
		NO		MILITARY	OTHER:
4 OWNER OF		ad 'Daas			
STREET & NUMBER	(National Railro	ad Passer	iger Co	rp.	<del></del>
	Enfant Dlaza Namt	L C M			
CITY, TOWN	<u>Enfant Plaza Nort</u>	<u>n, S. W.</u>		STATE	
Washing	ton —	VICINITY OF		_	024
	OF LEGAL DESCR	IPTION			
COURTHOUSE, REGISTRY OF DEEDS, ET	<sup>rc.</sup> South Kingst	own Town	Hall		
STREET & NUMBER					<del></del>
	66 High Stre	et			
CITY, TOWN	** 1 @			STATE	
	Wakefield			Rhode Islan	nd
6 REPRESENT	TATION IN EXIST	ING SUR V	<b>EYS</b>		
TITLE				•	
	n ronrocontod				
DATE NOL SC	represented	·			
		F	EDERAL _S	STATE _COUNTY _LOCAL	
DEPOSITORY FOR					
SURVEY RECORDS					
CITY, TOWN				STATE	

#### 7 DESCRIPTION

CONDITION

**CHECK ONE** 

**CHECK ONE** 

\_EXCELLENT

\_\_FAIR

\_\_DETERIORATED
\_\_RUINS

\_\_UNEXPOSED

\_\_UNALTERED

XORIGINAL SITE

\_\_MOVED DATE\_

#### DESCRIBE THE PRESENT AND ORIGINAL (IF KNOWN) PHYSICAL APPEARANCE

The Victorian railroad station which has served the "South County" Rhode Island town of Kingston since 1875 is a small frame structure set upon a low, almost invisible masonry foundation. Seven bays long and three bays deep (76 feet by 30 feet), it appears on the exterior as a one-and-one-half-story gabled building with a raised, flat-roofed central section which registers visually as a tower, although its roof-line really does not rise above the ridges of its gabled and dormered flankers. The exterior of this fairly simple, but not entirely unadorned, building is faced to eaves-level with smooth horizontal boarding and, above that with clapboarding. A generous frieze-board with wide overhanging cornice above runs around the building below the eaves and up the gables, but is interrupted by the "tower" section, which has its own capping cornice on large curved brackets.

All major windows, including dormers, have segmental heads (those in the upper east and west elevations of the tower being paired), are surmounted by heavy moulded cornices with dentils, and have two-over-two-paned sash. There are four symmetrically-placed doorways (two on east side, two on west) which have simple moulded enframements, without the cornice elaboration of the windows. All doors were originally six-panelled, but the two serving the northern end of the building now have modern, partially-glazed substitutions. At each end (north and south) of the building there is on the principal floor a centered, semi-hexagonal oriel window between two conventional windows.

A shed-roofed canopy extends the length of the east side of the station, supported by slim square chamfered piers which flare out into brackets at their tops; this canopy covers the 15½-fcot-wide platform paralleling the railroad tracks and originally extended independently much farther north and south of the building, covering a greater length of platform than it now does. Also, at each end of the building is a concave-roofed canopy supported on ornamental, angular Stick-Style brackets; a canopy of this form also formerly extended across the town or entrance front of the station, which is served by a circular driveway surrounding a grass-plot with trees, enclosed by a barrier of granite posts and iron rods or railings. Except for the tower, which has a heavy, cubical, Italianate look, the station has an over-all chalet-like appearance, emphasized by a recent repainting in contrasting colors.


Internally, the spatial arrangement is, as it always was, one of extreme simplicity and practicality. At the ends, two lofty and roomy passenger waiting rooms lighted by ground-floor-level, dormer and gable windows take up together about four-fifths of the floor area. (It is said that one waiting room was for men and, presumably, their families, while the other was for "alone ladies.") The remaining one-fifth of

Form No. 10-300a (Hev. 10-74)

### UNITED STATES DEPARTMENT OF THE INTERIOR NATIONAL PARK SERVICE

## NATIONAL REGISTER OF HISTORIC PLACES INVENTORY -- NOMINATION FORM

1



**CONTINUATION SHEET** 

ITEM NUMBER 7

PAGE 2

417

the space, which forms the central two-storied tower -- the only portion of the structure to have horizontal internal division -- contains what we now call a "service core" accommodating the stationmaster's office with its ticket windows to both waiting rooms, rest rooms, storage spaces, stairs to the cellar heating plant and access (now by a ladder only, former stairs having been removed when the men's toilet was enlarged) to second-floor chambers once used as sleeping-quarters by train crewmen between work-shifts.

Of the two waiting rooms, only the northern one is still used for its original purpose; its southern duplicate is no longer needed and is used as a storage area, unrestored but intact. Both are of good size (about 30 by 29 feet) for local needs and are high -- flat-ceiled above the dormers but below the roof-ridge. Each has central doors on entrance and track-side fronts. At the outer end of each waiting room is a projecting three-sided oriel with windows in only the angled portions, the centre part being filled by a tall mirror in a heavy machinecarved frame. To a height of about six feet, walls are wainscoted in vertical matched sheathing of stained wood capped by a bolection moulding; above this, walls are now of plain white-painted plaster (probably of some muddier color in the 1870s); ceilings are white, and each has an ornamental central medallion from which kerosene lighting fixture depended in earlier years. Floors are of hardwood, and upon them rest honey-coloured wooden back-to-back benches with panelled ends and carved, scrolled armrests. Still extant, too, are the somewhat monumental silver-painted old-fashioned tubular radiators with grilled tops. Into this northern waiting room, at its south-east corner, there projects a corner, one-story, three-sided peninsular extension of the ticket office, which is crowned by a heavy cornice with modillions; this has a little extra bay of its own, allowing for an additional ticket window in what was apparently the busier waiting room. These narrow ticket windows are round-headed and have etched frosted-glass sashes above semi-circular shelves on carved brackets which serve customers for making change and receiving tickets. The stationmaster's office, within the ticket-selling windows, retains its 1870s flavor, having a long, built-in chest of many-sized drawers along its east wall with space for an old safe at one end; and there is still in the western bay window, overlooking the tracks, the long shelf-desk built for the use of the telegrapher-train-watcher.

Form No. 10-300a (Rev. 10-74)

#### UNITED STATES DEPARTMENT OF THE INTERIOR NATIONAL PARK SERVICE

## NATIONAL REGISTER OF HISTORIC PLACES INVENTORY -- NOMINATION FORM



**CONTINUATION SHEET** 

2

**ITEM NUMBER** 


PAGE

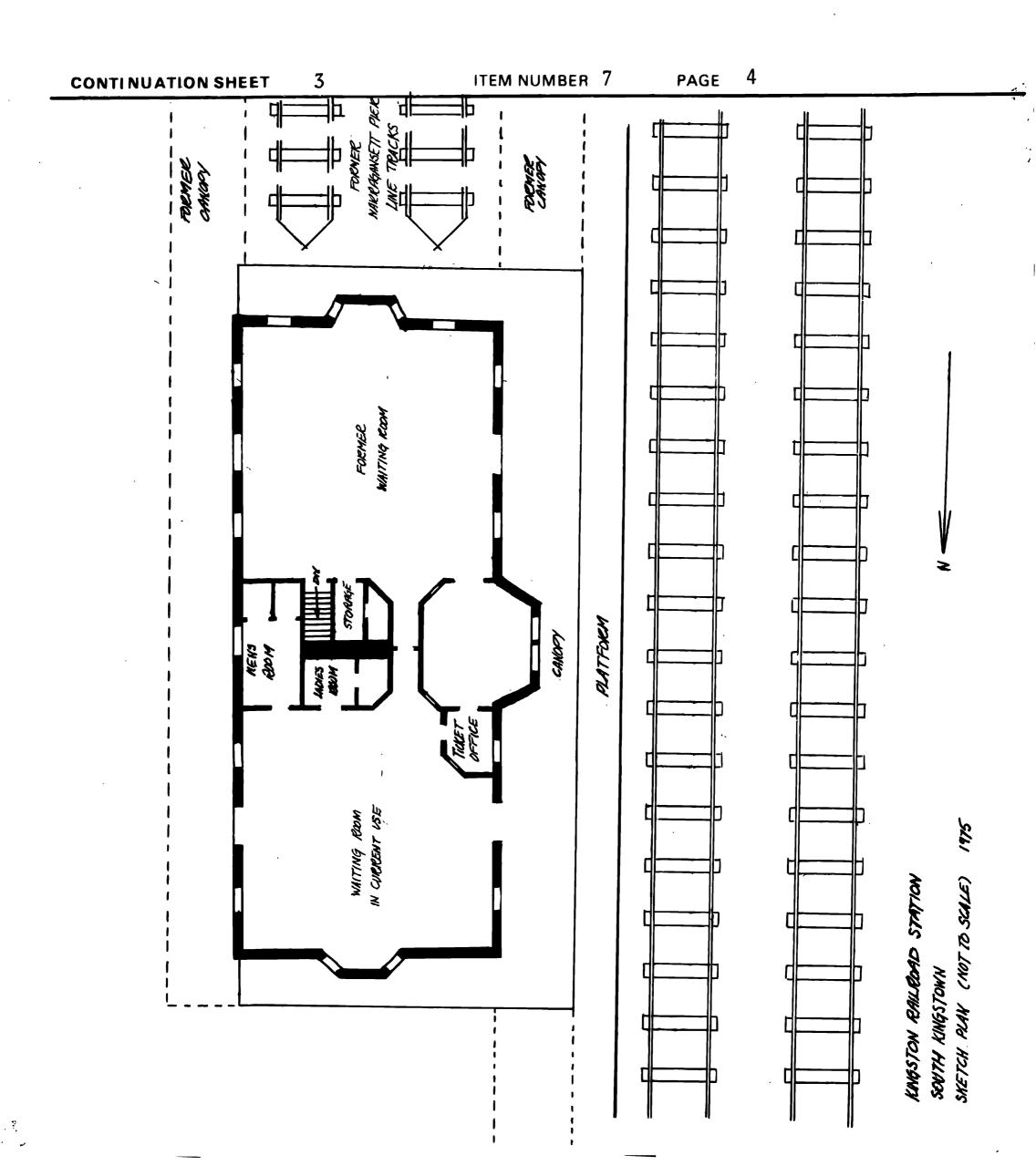
3

This building, in daily use for over one hundred years, had been maintained in fairly good structural condition by its successive corporate owners, although it was allowed to become neglected and grubby in surface appearance. This painfully obvious circumstance resulted in a voluntary community effort in 1973 and 1974 to refurbish the station. The Friends of the Kingston Station were successful in having repaired and repainted both the exterior and the still-used portions of the interior without detracting from the period atmosphere.

### UNITED STATES DEPARTMENT OF THE INTERIOR NATIONAL PARK SERVICE

# NATIONAL REGISTER OF HISTORIC PLACES INVENTORY -- NOMINATION FORM





#### PERIOD AREAS OF SIGNIFICANCE -- CHECK AND JUSTIFY BELOW

PREHISTORIC	ARCHEOLOGY-PREHISTORIC	COMMUNITY PLANNING	LANDSCAPE ARCHITECTURE	RELIGION
1400-1499	ARCHEOLOGY-HISTORIC	CONSERVATION	LAW	SCIENCE
1500-1599	AGRICULTURE	ECONOMICS	LITERATURE	SCULPTURE
1600-1699	XARCHITECTURE	EDUCATION	MILITARY	SOCIAL/HUMANITARIAN
1700-1799	ART	ENGINEERING	MUSIC	THEATER
<u>X</u> 1800-1899	COMMERCE	EXPLORATION/SETTLEMENT	PHILOSOPHY	XTRANSPORTATION
1900-	COMMUNICATIONS	INDUSTRY	POLITICS/GOVERNMENT	_OTHER (SPECIFY)
		INVENTION		·

SPECIFIC DATES

1875

BUILDER/ARCHITECT

#### STATEMENT OF SIGNIFICANCE

The Kingston Station is noteworthy for its vernacular architectural quality and typicality, its continuing function in the history of rail-road transportation in Rhode Island, and its recent role as the focus of community and institutional attention and concerted action.

Just over one hundred years old, the Station, as one sees it now, is an excellent, well-preserved example of the balloon-frame, Stick Style architecture of the General Grant era. It is a picturesque, still-useful building, typical of the many small or intermediate-size rural depots built throughout the United States in the latter half of the nineteenth century, most of which have, in recent decades, fallen to disuse or demolition. Kingston Station is also the only surviving building erected by the New York, Providence, and Boston Railroad which is still in active use.

West Kingston is an attractive small village within the town of South Kingstown. The blue and white railroad station down in its hollow, forms a particular and pleasing adornment of the locale and provides a delightful welcome to it for the disembarking train passenger. Passing through its high, well-lighted waiting room -- with its honey-colored woodwork, white plaster walls, carved benches, large and convenient mirror, monumental silver radiators and small, frosted-glass ticket windows (and no modern posters or vending machines) -- it is difficult not to expect that the train one boards or leaves is composed of wooden coaches pulled by a locomotive with a funnel-shaped stack. Such nostalgia is furthered by the circular carriage drive in front of the station, where a hack, surrey, or buckboard should really be waiting, and by the view beyond to the yellow-and-white-painted former post office and general store. This could all be an expert television mockup or a movie set, but it is neither: it is authentic.


In the 1830s, the principal route of travel from Boston to New York was by stagecoach to Providence and from Providence to New York by overnight steamer. Rough stagecoach rides and rougher seas off the Rhode Island coast soon made it apparent that another form of land transportation would be welcome. In 1835 Boston and Providence was opened from Boston to India Point, on the east side of the Providence harbor. A second line, on the west side of the harbor, the New York, Providence, and Boston Railroad (known locally as the Stonington Railroad) opened

Kingston Friends of t Stedman, Oli Track," i	Railroad St he Kingston ver: "'Frie n the "The	HICAL REFERENCE The Model Station", type Railroad Stands' Apply For Spectator" so 74, Wakefiel	written ation: ace Lift ection o	manuscript Membership . Kingston f the Narra	, 1974. flier, 197 n Depot Bac agansett Ti	76. ck on the
10 GEOGRA ACREAGE OF NO UTM REFERENCE	MINATED PROPERTY _	TA m	2-13	78		
ZONE EA	8 16 2 1 10 LA STING NO LILL L NDARY DESCRIPTION	ORTHING	B ZONE	EASTING	NORTHING	<u>니</u> .
	Map 3, Lot (	DL8	1			
LIST ALI	STATES AND COL	INTIES FOR PROPERTI	ES OVERLAPP	ING STATE OR CO	UNTY BOUNDARIE	<u></u>
STATE		CODE	COUNTY		COI	
STATE		CODE	COUNTY		COI	DE STATE
	Richard B.	Harrington, Lynch, Natio				
		ervation Comm	ission	Augu	st. 1977 PHOÑE	
01d State	_	Benefit Stre	et	(401) 27		
city on town Providence				Rhode Is		3 .
		ESERVATION	OFFICE			
		ED SIGNIFICANCE OF 1				
	TIONAL	STATE			L	20.005)
hereby nominate t	his property for incl	vation Officer for the Nausion in the National Re National Park Service.				
FEDERAL REPRES	ENTATIVE SIGNATURE	Tuesank	oill, Cal	MSph		<u></u>
	Historic	Preservation	Officer	DAT	E November	17, 1977
FOR NPS USE ONLY I HEREBY CERT	IFY THAT THIS PRO	PERTY IS INCLUDED I	N THE NATION	AL REGISTER DAT	= 4/2a	be.
ATTEST VERNERAL STATES	LANGE AND ADDRESS OF THE SAME ADDRESS	O E	- Consumeron	KERRERA	F 74.18.78	LL REGISTION

### UNITED STATES DEPARTMENT OF THE INTERIOR NATIONAL PARK SERVICE

## NATIONAL REGISTER OF HISTORIC PLACES INVENTORY -- NOMINATION FORM

4



CONTINUATION SHEET

ITEM NUMBER

PAGE

2

in 1837 from Providence to Stonington, Connecticut. Through passengers and freight were ferried across the harbor between the two lines until 1847 when they were connected. The final link in the all-rail route from Boston to New York was not completed, however, until 1889, when a drawbridge over the Thames River between Groton and New London was finished. In 1893, the New York, New Haven, and Hartford Railroad acquired the Boston and Providence line and subsequently operated the entire run between Boston and New York.

The opening of the railroad to Stonington, November 10, 1937, was a locally important occasion, for it made South Kingstown among the first communities in the United States to be served by the new means of transportation. The first American passenger train had begun operation seven years before and there were only about 2,000 miles of track in the entire United States at the time. I

The first Kingston depot was built west of the tracks on Waites Corner Road, an east-west thoroughfare in the village. This location proved incovenient for a number of reasons and a movement to relocate the station was successfully organized in 1874. The new station opened June 1, 1875. An anticipatory article in the Narragansett Times May 28, 1875, described the station in detail and judged that it was "tasty in style and architecture" and "supplied with modern accommodations and appliances." The article concluded that "with its long spacious platforms and gravelled carriage drives, this might well be termed the model station of the road."

The new location, half a mile southwest of the earlier depot but on the east side of the tracks, gave the bulk of the passenger traffic, which came from Wakefield and Kingston to the east, easy access to the depot and permitted long freight trains to stand at the station without blocking the cross highway to the north. A separate freight station west of the tracks was apparently constructed the following year.

<sup>&</sup>lt;sup>1</sup>Stewart Schneider, "The Model Station of the Road - The Story of the Kingston Railroad Station."

Form No. 10-300a (Rev. 10-74)

### UNITED STATES DEPARTMENT OF THE INTERIOR NATIONAL PARK SERVICE

## NATIONAL REGISTER OF HISTORIC PLACES INVENTORY -- NOMINATION FORM



CONTINUATION SHEET

ITEM NUMBER

PAGE 3

The new depot quickly became a center of community activity. Its up to date facilities attracted the establishment of a new West Kingston post office and, shortly thereafter, a number of businesses dependent on rail transport. In July, 1876, the Narragansett Pier Railroad opened, using the Kingston Station as its western terminus. Narragansett Pier was a fashionable summer resort in the 1890s and opening decades of the 1900s and many of the famous -- including President Grover Cleveland and Admiral George Dewey -- and the not-so-famous passed through Kingston en route to private summer cottages and public hotels in Narragansett. The founding of the University of Rhode Island (then the Rhode Island College of Agricultural and Mechanic Arts) in 1892 also increased rail traffic through Kingston. It is said that every President of the United States from Grant to Hoover stopped at least once at Kingston Station to make a campaign appearance and that General Pershing detrained here shortly after World War I.

The rise of the automobile in the 1920s caused a decline in rail travel which is still a problem today. Use of the railroad revived briefly during World War II as a result of the gasoline shortage and the proximity of the Quonset Naval Air Station; and in the late 1940s, riding the crest of the wave of war-related prosperity, the New York, New Haven, and Hartford proposed modernization of the facilities at Kingston. Town officials persuaded the railroad to update the existing depot instead of replacing it with a new structure. Declining revenues in the 1950s, however, cut short not only New Haven's plans for modernization but also their commitment to maintenance. Kingston station thus entered upon a quarter century of neglect.


By the early 1970s the future of the station seemed in serious question. Both the freight house and the express office had been demolished in 1969; by this time, too, passenger service had been drastically reduced. AMTRAK instituted further reductions when it took over operation of inter-city passenger trains in 1971.

Two factors combined to save the station from what appeared to be its inevitable end: nascent recognition of the energy crisis and the formation of the Friends of the Kingston Railroad Station in the spring of 1973. Declaring that they were "interested in the preservation of the Kingston Railroad Station and the development of its grounds, and dedicated to the promotion and revitalization of rail travel in the

#### UNITED STATES DEPARTMENT OF THE INTERIOR NATIONAL PARK SERVICE

## NATIONAL REGISTER OF HISTORIC PLACES INVENTORY -- NOMINATION FORM

б



**CONTINUATION SHEET** 

ITEM NUMBER 8

PAGE 4

Northeast Corridor," the Friends spearheaded a drive to reclaim the station from its decline through unchecked deterioration. They not only overcame considerable Penn Central resistance to the undertaking, but secured from the railroad upwards of \$10,000 in funding and repair work. AMTRAK took care of such structural matters as patching leaks in the roof and replacing rotted areas, while two hundred volunteers during one week in June, 1974, scraped, primed, and painted the entire exterior. In the fall of 1974 Penn Central restored the station's interior to its present well-groomed condition. The station is today an excellent reminder of what civic and corporate pride working together can achieve.

The Friends of the Kingston Station are still active and they continue to hold periodic cleanups at the station. They are also involving themselves in the movement to encourage the Rhode Island Department of Transportation to invest in mass transit options instead of new highway proposals.

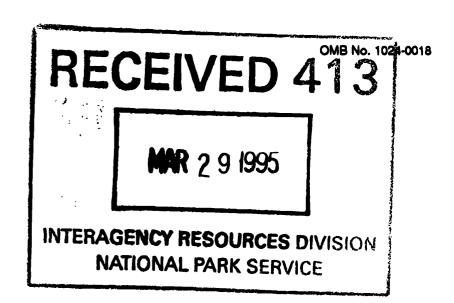
Kingston, fortunately, is still an important Rhode Island railroad stop for AMTRAK and promises to be even more vital in the future. The Kingston Station, with continued appreciation and care, will remain a charming, useful and typical reminder of the wooden architecture which characterized the United States' great age of steam.

<sup>&</sup>lt;sup>2</sup>Membership Flier, Friends of the Kingston Railroad Station, 1976.

NPS Form 10-900 (Rev. 8-86)

## **United States Department of the Interior**National Park Service

#### National Register of Historic Places Registration Form



1. Name of Property	
historic name: <u>Kingston Railroad Sta</u>	ition
other name/site number: <u>Kingston Depot</u>	
2. Location	
street & number: <u>Kingston Road</u>	
	not for publication: <u>N/A</u>
city/town: <u>South Kingstown</u> v	vicinity: <u>N/A</u>
state: RI county: Washington	_ code: <u>009</u> zip code: <u>02892</u>
3. Classification	
Ownership of Property: Public	
Category of Property: <u>Building</u>	<del>-</del>
Number of Resources within Property:	
Contributing Noncontributing	
buildings sites	
structures	
objects Total	
Number of contributing resources previously listed	d in the National Register:1_
Name of related multiple property listing: <u>N/A</u>	

4. State/F	ederal Agency Certification			
X no properties 36 CFR Pa	signated authority under the National Historic Promination request for determination of eligin the National Register of Historic Places and fart 60. In my opinion, the property _X_ meets of certifying official	jibility meets t meets the pro	the documentation stand cedural and profession	dards for registering all requirements set forth in
	ederal agency and bureau			
In my opin	nion, the property meets does not	meet the Nat	ional Register criteria. —	_ See continuation sheet.
Signature (	of commenting or other official		Date	
State or Fe	ederal agency and bureau			
5. Nationa	al Park Service Certification		•	
I hereby ce	ertify that this property is:			
	entered in the National Register  See continuation sheet.  determined eligible for the National Register  See continuation sheet.  determined not eligible for the National Register removed from the National Register  other (explain):	HA X	Swage	5/8/95
•	more approved foignature	of Keeper		Date of Action
6. Functio	on or Use	<u> </u>		
Historic:	TRANSPORTATION	Sub:	rail-related	
Current:	TRANSPORTATION	 Sub:	rail-related	

USDI/NPS N Property nar	_		Railroad	Station,	Washington	County, S	So. Ki	Page 3 Ingstown
7. Description	on							
Architectural	Classificati	on:						
Late Vic	ctorian							
Other Descri	iption:							
	foundation walls	STONE/BRI	ICK	roof other	WOOD		_	
Describe pre	esent and hi	storic physical	appearance.					
						<u>x</u> s	ee contir	nuation sheet.
8. Statemen	nt of Signifi	cance						
Certifying off	ficial has co	nsidered the s	ignificance of	this property ir	relation to other	properties: 10	cally	, ,
Applicable N	lational Reg	ister Criteria:	A & C					
Criteria Cons	siderations	(Exceptions):						
Areas of Sig	nificance:	ARCHITECT TRANSPORT						,
Period(s) of	Significance	e: <u>1875</u>						
Significant D	ates: <u>18</u>	<u>75</u>						
Significant P	erson(s):							
Cultural Affili	ation:							
Architect/Bu	ilder:							

State significance of property, and justify criteria, criteria considerations, and areas and periods of significance noted above.

X See continuation sheet.

USDI/NPS NRHP Registration Form
Page 4
Property name <u>Kingston Railroad Station, Washington County, So. Kingstown</u>

9. Major Bibliographical References		
See continuation sheet.		
Previous documentation on file (NPS):		
preliminary determination of individual listing (36 CFR 67) has been represented in the National Register previously determined eligible by the National Register designated a National Historic Landmark recorded by Historic American Buildings Survey # recorded by Historic American Engineering Record #	equested.	
Primary Location of Additional Data:		
X State historic preservation office Other state agency Federal agency Local government University Other Specify Repository:		
10. Geographical Data		
Acreage of Property: <u>3.51 acres</u>		
UTM References:         Zone         Easting         Northing         Zone         Easting           A         19         286210         4595450         B		
See continuation sheet.		
Verbal Boundary Description: See continuation sheet.		
South Kingstown Assessor's Map 22-4, Lot 6	<b>66.</b>	
Boundary Justification: See continuation sheet.	·	
For justification of move, see section 8. be unchanged.	The existing	boundary will
11. Form Prepared By	<del></del>	
Name/Title: Clifford M. Renshaw, A.I.A.		
Organization: Clifford M. Renshaw Architects		Date: April 94
Street & Number: 580 Ten Rod Road	Telephone:	401-294-6538
City or Town: North Kingstown	State: RI	ZIP: <u>02852</u>

### United States Department of the Interior National Park Service

# National Register of Historic Places Continuation Sheet

Property name	Kingston	Railroad	Station,	Washington	Cty.,	So.	Kingstown,	RI
Section number _	7						Pa	age 5

#### Description

Built in 1875, the wood-frame Kingston Railroad Station stands in its original location on an almost flat site at the east side of the Northeast Corridor Amtrak railway line in the village of West Kingston. The station sits very close to the tracks. The main body of the structure is approximately 14 feet from the tracks, and the original bracket platform canopy which is planned for reconstruction will be approximately 7 feet from the track's edge. Presently, an asphalt paved platform extends between the tracks and the station, and a similarly paved walkway 7 feet wide surrounds the station on the other three sides.

The station rests on a primarily stone foundation with a full cellar below the central portion and crawl spaces at either end. The upper 18 inches of the foundation is brick. Evidence of abandoned window openings in the stonework suggests that the station may have been raised at some point in the building's history, perhaps to align with a change in elevation of the railroad tracks. No foundation masonry is exposed on the exterior.

The station faces a wide paved parking area (approximately 60 feet wide) and is on axis with a circular approach drive approximately 100 feet in diameter. This driveway is in very poor condition, and one quadrant has been barricaded from passage for safety reasons. At the interior of the drive is a circle formed by 26 granite bollards with iron hitching rings which support an upper and lower iron pipe rail. This site feature appears from historical photographs to date from the turn of the century, although the configuration of the driveway itself probably dates from the time of the station's construction. The railings are now rusted and many of them are bent or disconnected.

Except for a large beech tree and some mature shrubs immediately to the south of the station, there is no planting material adjacent to the station. The driveway circle is shaded by a random grouping of old maple trees which are mostly diseased. There are no other site features of historical significance remaining in the immediate environs of the station.

It is proposed that station will be moved approximately 16 feet to the east and 35 feet to the north of its present location. Although the parking area it faces will be somewhat reduced in width, it will remain relatively wide, and the circular drive will be relocated to remain on axis with the building. As part of the project, the ring of bollards and railings will be rebuilt using original materials and will be restored to

\_\_\_\_OMB Approval-No. 1024-0018

United States Department of the Interior National Park Service

# National Register of Historic Places Continuation Sheet

RECEIVED 413
MAR 2 9 1995

INTERAGENCY RESOURCES DIVISION
NATIONAL PARK SERVICE

Property name

Kingston Railroad Station, Washington Ctv. So. Kingstown,

Section number \_\_\_7

Page 6

its original appearance. New trees will be planted within the circle to be similar in appearance to the existing.

It is also proposed that the station will be raised up approximately 3 feet to align with a new raised track platform that must be installed to meet handicapped accessibility standards. However, proposed new site grading will allow the retention of the original relationship of the station structure to grade. A new perimeter walkway will be built to match the configuration of the original which aligned with a surrounding bracketed canopy that is also being restored as part of this project.

The station will be moved to its new site intact. In anticipation of the move, the building is presently being restored to reestablish its structural integrity that was severely compromised by fire several years ago. Damaged roof structure is being replaced and wall structure is also being reinforced. Wood floor beams and sills which have been damaged over time by rot are being repaired.

Because the proposed new site is partially over the existing foundation, it is anticipated that the station will first be moved to a flat, open area just to the southeast where it will rest temporarily while a new foundation is excavated and built. The station will then be placed on its new foundation and the exposed areas of the old foundation will be covered over.

The moving of the building will be done using traditional means by qualified professionals with demonstrated experience in moving historical structures. Steel beams will be inserted through the existing foundation to support lines of bearing. These then will be carefully jacked up to allow rollers to be installed. All operations will be thoroughly monitored to minimize potential damage to the existing historic finishes of the building which will remain intact.

Archeological investigation of the site is presently being done under supervision of the office of the State Historic Preservation Officer. It is anticipated that no archeological resources of significance will be adversely affected by this project.

### **United States Department of the Interior**National Park Service

# National Register of Historic Places Continuation Sheet

Property name	<u>Kingston</u>	Railroad	Station,	Washington	Cty.,	So.	Kingstown, RI	•
Section number _	8						Page	7

#### Significance

The relocation of the station is proposed for several reasons. Plans are underway for the electrification of the Amtrak rail line to accommodate high speed rail service along the Northeast Corridor by the year 2010. It is projected that these high speed trains will pass the Kingston Station multiple times each day at speeds in excess of 150 mph. In addition to potential safety concerns for individuals caught on the existing narrow platform between the station and the tracks, computer modeling has revealed that the vibration caused by air turbulence from the high-speed trains will have a serious impact on the structural stability of the station. Also, new requirements for handicapped accessibility require that full length elevated platforms be provided at Kingston Station. It is felt that raising the station and regrading the site will minimize the visual impact of these platforms and will allow the station to more fully retain its original relationship to its site and historic site features.

In summary, it is anticipated that upon completion of this restoration and relocation project, the Kingston Station will retain sufficient integrity to meet the standards to maintain its listing on the National Register of Historic Places. The station structure itself will remain fully intact and will be restored to its documented c. 1875 appearance. Damaged and deteriorated structure and finish will be repaired, and all original fabric possible will be retained. Elements which have been lost through time, such as the north and south portions of the original bracketed canopy, will be reconstructed, and more historically appropriate lighting and other site furnishings will be installed. Moving the station to its proposed new location will allow it to more satisfactorily accommodate its original and continued use as a railroad passenger station. Its structural integrity will be protected from potential damage by vibration and air turbulence, and life safety features and accessibility for passengers will be provided. New site work will allow the restoration of visual relationships of the station to significant site features to maintain and enhance the overall historical integrity of the property.