


> UNITED STATES DEPARTMENT OF THE INTERIOR NATIONAL PARK SERVICE

NATIONAL REGISTER OF HISTORIC PLACES PROPERTY PHOTOGRAPH FORM




		NS IN HOW TO COMPLE _L ENTRIES ENCLOSE	<i>TE NATIONAL REGISTER</i> WITH PHOTOGRAPH	FORMS
1 NAME	Friends First	Day School and Frier	nds Meeting House	
HISTORIC	Chard	weeka)		
AND/OR COMM	ON			
2 LOCATI	ON			
CITY, TOWN	Crosswicks	VICINITY OF	STATE NJ	COUNTYBURLington
3 РНОТО	REFERENCE			
PHOTO CREDIT	Willia		DATE OF PHOTO	
NEGATIVE FILED	n.J.			
4 IDENTI	FICATION			
DESCRIBE VIEW	, DIRECTION, ETC. IF DISTR	ICT, GIVE BUILDING NAME & STREE	T	PHOTO NO. 1 01.31

School and Meeting House Corner of Front And Church Streets Camera - NE



> UNITED STATES DEPARTMENT OF THE INTERIOR NATIONAL PARK SERVICE

NATIONAL REGISTER OF HISTORIC PLACES PROPERTY PHOTOGRAPH FORM



SEE INSTRUCTIONS IN HOW TO COMPLETE NATIONAL REGISTER FORMS TYPE ALL ENTRIES -- ENCLOSE WITH PHOTOGRAPH

1	NAME HISTORIC	Crosswicks Community Center			
<u> </u>	AND/OR COMMON				
2	LOCATION				
	CITY, TOWN Cro	SSWICKSVICINITY OF	STATE NJ	COUNT	Burlington
3	PHOTO RE	FERENCE			
	PHOTO CREDIT	William Dale	DATE OF PHOTO	1975	
	NEGATIVE FILED AT	Box 671, M.U. R.D. 4 Vincentown NJ 08088			
4	IDENTIFIC	ATION			
	DESCRIBE VIEW DIREC	CTION FTC IF DISTRICT GIVE BUILDING NAME & STREET		PHOTON	0 2.12.

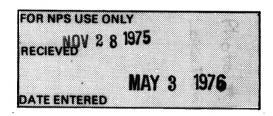
Crosswicks Community Center Church and Main Streets facing South

201



UNITED STATES DEPARTMENT OF THE INTERIOR NATIONAL PARK SERVICE

NATIONAL REGISTER OF HISTORIC PLACES PROPERTY PHOTOGRAPH FORM



```	SEE INSTRUCTIONS IN HOW TO COMPLETE NATIONAL REGISTER FORMS TYPE ALL ENTRIES ENCLOSE WITH PHOTOGRAPH							
1	NAME J	. P. Bunting House						
	HISTORIC		- Cen					
	AND/OR COMMON	Marsen Marsen		· · ·				
2	LOCATION							
	CITY, TOWN Cros	SWLCKSVICINITY OF	STATE NJ	COUNTY Burlington				
3	<b>PHOTO REFI</b>	ERENCE						
	PHOTO CREDIT	William Dale	DATE OF PHOTO	1975				
	NEGATIVE FILED AT	Box 671 R.D. 4 Vincentown NJ 08088						
4	<b>IDENTIFICA</b>	TION	······································					
	DESCRIBE VIEW, DIRECTIO	DN, ETC. IF DISTRICT, GIVE BUILDING NAME & STREET		PHOTO NO. 3 af 31				


J. P. Bunting House Ward Avenue and Buttonwood Street facing South

GPO 892-454



> UNITED STATES DEPARTMENT OF THE INTERIOR NATIONAL PARK SERVICE

## NATIONAL REGISTER OF HISTORIC PLACES PROPERTY PHOTOGRAPH FORM



	SEE INSTRUCTIONS IN HOW TO COMPLETE NATIONAL REGISTER FORMS TYPE ALL ENTRIES ENCLOSE WITH PHOTOGRAPH						
1 NAM	IE Metho	dist Church					
HISTORIC	:	Crosswicks					
AND/OR C	COMMON					·····	
2 LOCA	ATION VN Crosswic	ksv			STATE NJ		COUNTY Burlington
3 PHO	TO REFER	ENCE					
рното сг	REDIT	William D <b>ale</b> Box 671		٠	DATE OF PHOTO	1975	
NEGATIVE	FILED AT	R.D. 4 Vincentown NJ	08088				
4 IDEN	TIFICATI	ON					
DESCRIPT	VIEW DIRECTION		NO MANE & CTOP				DUCTONO 11121

Methodist Church Church Aand Ward Avenue facing South West



> UNITED STATES DEPARTMENT OF THE INTERIOR NATIONAL PARK SERVICE

## NATIONAL REGISTER OF HISTORIC PLACES PROPERTY PHOTOGRAPH FORM

RECIEN	PS USE NOV VED	2 8	3 1975	•		
			MAY	3	1976	


	SEE INSTRUCTIONS IN HOW TO COMPLETE NATIONAL REGISTER FORMS TYPE ALL ENTRIES ENCLOSE WITH PHOTOGRAPH								
1	NAME HISTORIC	J. Da	vidson House (Ivins 1	Tavern)					
	AND/OR COMM	NON	sewan						
2	LOCAT	ION Crosswicks	VICINITY OF		STATE	NJ		COUNTY	Burlington
3	РНОТО	REFERE	NCE						
	PHOTO CREDIT		William Dale		DATE OF P	ното	L975		
	NEGATIVE FILE	DAT	Box 671 R.D. 4 <u>Vincentown NJ 08088</u>		•				
4	IDENTI	FICATIO	N						
	DESCRIBE VIEW	V. DIRECTION, ETC.	IF DISTRICT, GIVE BUILDING NAME	& STREET				PHOTO NO	5-231

J. Davidson House Front Street between Buttonwood Street and Church Street facing North



> UNITED STATES DEPARTMENT OF THE INTERIOR NATIONAL PARK SERVICE

## NATIONAL REGISTER OF HISTORIC PLACES PROPERTY PHOTOGRAPH FORM




	SEE INSTRUCTIONS IN HOW TO COMPLETE NATIONAL REGISTER FORMS TYPE ALL ENTRIES ENCLOSE WITH PHOTOGRAPH								
1	NAME HISTORIC AND/OR COMMON	T. Woodward Grocery Store							
2	LOCATIO	OSSWICKS VICINITY OF	state NJ	COUNTY Burlington					
3	<b>PHOTO</b> R	EFERENCE							
	PHOTO CREDIT	William Dale Box 671 R.D. 4 Vincetown NJ 08088	DATE OF PHOTO 1975						
4	IDENTIFI								
	DESCRIBE VIEW, DI	IRECTION, ETC. IF DISTRICT, GIVE BUILDING NAME & STREET		PHOTO NO. 6 M 31					

T. Woodward Grosery Store Brick Alley and Main Street Facing West



UNITED STATES DEPARTMENT OF THE INTERIOR NATIONAL PARK SERVICE

## NATIONAL REGISTER OF HISTORIC PLACES PROPERTY PHOTOGRAPH FORM



	SEE INS	TRUCTIONS IN HOW TO COMPLE TYPE ALL ENTRIES ENCLOSE		ER FORMS
1	NAME J. S.	tead Tavern		
	HISTORIC	1077 h		
	AND/OR COMMON			
2	LOCATION		· ·	
	CITY, TOWN Crosswic		STATE NJ	COUNTY Burlington
3	PHOTO REFER	ENCE		
	PHOTO CREDIT	William Dale	DATE OF PHOTO	1975
	NEGATIVE FILED AT	Box 671 R.D. 4 Vincentown NJ 08088		
4	IDENTIFICATI	ON		

DESCRIBE VIEW, DIRECTION, ETC. IF DISTRICT, GIVE BUILDING NAME & STREET

PHOTO NO. 7231


J. Stead Tavern Main and Chesterfield-Crosswicks Road Camera facing North

GPO 892-454



East

UNITED STATES DEPARTMENT OF THE INTERIOR NATIONAL PARK SERVICE



						ATIONAL REGISTE	ER FORMS	
1	NAME	C. Elli	is House,	A. Miers Bui	lding			
	HISTORIC .	Cros	miks					
_	AND/OR COMM	ION			A &			
2	LOCAT	ION			and provide the second			
	CITY, TOWN	Crosswicks		VICINITY OF		STATE NJ	COUNTYB	urlington
3	РНОТО	REFERE	NCE					
	PHOTO CREDIT		William .	Dale		DATE OF PHOTO	1975	
	NEGATIVE FILE	D AT	Box 671 R.D. 4 Vincetow	n Ni 08088		•		
4	IDENTI	FICATION						
	DESCRIBE VIEW	, DIRECTION, ETC.	IF DISTRICT, GIVE	BUILDING NAME &	STREET		PHOTO NO.	8421
	C. Ellis	House, A. M	liers Build	ding between	Brick	Alley and Church	n Street fac	ing



> UNITED STATES DEPARTMENT OF THE INTERIOR NATIONAL PARK SERVICE

## NATIONAL REGISTER OF HISTORIC PLACES PROPERTY PHOTOGRAPH FORM

FOR NPS USE ON	VL.T	
RECIEVED NOV	2 8 1975	
DATE ENTERED	MAY 3 1976	

SEE INSTRUCTIONS IN HOW TO COMPLETE NATIONAL REGISTER FORMS
TYPE ALL ENTRIES ENCLOSE WITH PHOTOGRAPH

1 NAME	Franklin Hall			
HISTORIC	Cronsureste			
AND/OR COMMON	1			
2 LOCATIO	DN			
CITY, TOWN	Crosswicks	VICINITY OF	STATE NJ	COUNTYBurlington
3 PHOTO R	EFERENCE			
PHOTO CREDIT	William Dale	e	DATE OF PHOTO	1975
NEGATIVE FILED A	Box 671 TR.D.4 Vincentown 1	NJ 08088		
<b>A IDENTIFI</b>	CATION			

### DESCRIBE VIEW, DIRECTION, ETC. IF DISTRICT, GIVE BUILDING NAME & STREET Franklin Hall Between Church Street and Brick Alley

PHOTO NO. 9 231



> UNITED STATES DEPARTMENT OF THE INTERIOR NATIONAL PARK SERVICE

## NATIONAL REGISTER OF HISTORIC PLACES PROPERTY PHOTOGRAPH FORM

FOR NPS		- 10	7.5	
RECIEVE	IOV 2	8 19	(9	
ILCILYL				
	MAY	6	10.20	
	MAY	ð	18775	

· · ·	SEE INSTRUCTIONS IN HOW TO COM TYPE ALL ENTRIES ENCL	MPLETE NATIONAL REGISTER FORMS OSE WITH PHOTOGRAPH
1 NAM	E Union Fire House	
HISTORIC	Crossmiths	
AND/OR CO		
2 LOCA	TION	
CITY, TOWN	NVICINITY OF Crosswicks	STATE COUNTY New Jersey Burlington
3 PHOT	<b>FO REFERENCE</b>	
PHOTO CRE	EDIT William Dale Box 671	DATE OF PHOTO 1975
NEGATIVE		

# **IDENTIFICATION**

DESCRIBE VIEW, DIRECTION, ETC. IF DISTRICT, GIVE BUILDING NAME & STREET Location Main and Church Streets facing West

PHOTO NO. 10 231



#### UNITED STATES DEPARTMENT OF THE INTERIOR NATIONAL PARK SERVICE

## NATIONAL REGISTER OF HISTORIC PLACES PROPERTY PHOTOGRAPH FORM

FOR NPS USE O	NLY			
RECIEVED	2819	75		
ILCOLVED				
	MAY	3	1976	
DATE ENTERED				

SEEINS	TRUCTIONS IN HOW TO COMPLETE TYPE ALL ENTRIES ENCLOSE W		RMS
NAME Bricks	Mincemeat Factory	•	
HISTORIC	wedneska		
AND/OR COMMON			
2 LOCATION			
CITY, TOWN Crosswic	VICINITY OF	state New Jersey	COUNTY Burlingtor
<b>PHOTO REFE</b>	RENCE		
PHOTO CREDIT	William Dale Box 671	DATE OF PHOTO	75
NEGATIVE FILED AT	RD 4 Vincentown NJ 08088		
IDENTIFICAT	ION		
DESCRIBE VIEW, DIRECTION	, ETC. IF DISTRICT, GIVE BUILDING NAME & STREET		PHOTO NO. 11 al 31

Location Chesterifeld-Crosswicks Rd and Front Street facing East



> UNITED STATES DEPARTMENT OF THE INTERIOR NATIONAL PARK SERVICE

## NATIONAL REGISTER OF HISTORIC PLACES PROPERTY PHOTOGRAPH FORM

28	1076	
~ 0	13/3	
MAY	3	1976
	_	2 8 19 <b>75</b> May 3

				N HOW TO COMP			ORMS	
1	NAME	Blacksm	ith Shop					
	HISTORIC	CL	vanned	es				
<u> </u>	AND/OR COMM	ION						
2	LOCAT	ION						
	<b>сіту, тоwn</b> Сі	rosswicks		VICINITY OF	ST	New Jersey	COUNT	Burlington
3	рното	REFERE	ENCE		•			
	PHOTO CREDIT		William Da Box 671	le	DA	TE OF PHOTO	19B	
	NEGATIVE FILE		RD 4 Vincentown	NJ 08088				
	IDENT	FICATIC						

## IDENTIFICATION

DESCRIBE VIEW, DIRECTION, ETC. IF DISTRICT, GIVE BUILDING NAME & STREET

Location Chesterfield-Crosswicks and Ellisdale Roads facing East

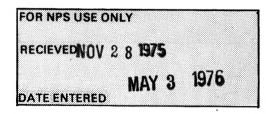
PHOTO NO. 1 2 4 31

GPO 892-454



### UNITED STATES DEPARTMENT OF THE INTERIOR NATIONAL PARK SERVICE

## NATIONAL REGISTER OF HISTORIC PLACES PROPERTY PHOTOGRAPH FORM



S		ONS IN HOW TO COMPLETE N ALL ENTRIES ENCLOSE WITH		R FORMS	
1 NAME	Gibson Hou				
HISTORIC	Cusan	utes			·
AND/OR COMMON					
2 LOCATIO	)N			,,,,,,,,,,,,,,,,,,,,,,,,,,,,,,,,,,,,,,	
CITY, TOWN	sswicks		state New Jei	county rsey ]	Burlington
<b>3 PHOTO R</b>	EFERENCI	Е			
PHOTO CREDIT		William Dale Box ó71	DATE OF PHOTO	1975	
NEGATIVE FILED AT	r	RD 4 Vincentown NJ 08088			
4 IDENTIFI	CATION				
		TRICT, GIVE BUILDING NAME & STREET		PHOTO NO	13-131
Logation 127			-		

Location Ellisdale Rd near Chesterfield Crosswicks Road facing South West



#### UNITED STATES DEPARTMENT OF THE INTERIOR NATIONAL PARK SERVICE

## NATIONAL REGISTER OF HISTORIC PLACES PROPERTY PHOTOGRAPH FORM

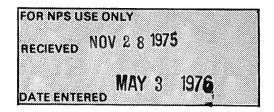
FOR NPS USE OF	NLY		
RECIEVED OV 2	8 1975		
DATE ENTERED	MAY 3	1976	
		· 📲	

		SEE INSTRUCTIONS IN HOW TYPE ALL ENTRIES -	TO COMPLETE NATIONAL RE - ENCLOSE WITH PHOTOGRA	
	NAME	D. Barcalow House		
		Crosswicks		
· ·	AND/OR COMM	DN		· · · · · · · · · · · · · · · · · · ·
2	LOCATI	ON		
	CITY, TOWN	Crosswicksvic	NITY OF STATE NO	W Jersey COUNTY Burlington
3	рното	REFERENCE	P.	
_	PHOTO CREDIT	William Dale	DATE OF PH	oto 1975
1	NEGATIVE FILED	AT RD 4 Vincentown NJ (	8088	
4	IDENTI	FICATION		
. (	DESCRIBE VIEW	DIRECTION, ETC. IF DISTRICT, GIVE BUILDIN	IG NAME & STREET	РНОТО NO. 14 2

Location Ellisdale near chesterfield Crosswicks Roads facing west



> UNITED STATES DEPARTMENT OF THE INTERIOR NATIONAL PARK SERVICE



SEE I	NSTRUCTIONS IN HOW TO COMPLET TYPE ALL ENTRIES ENCLOSE W	
NAME Meth	odist Cemetery	
HISTORIC	ν	
AND/OR COMMON	Marine frag	
LOCATION		
CITY, TOWN Crossw	icksVICINITY OF	STATE New Jersey COUNTY Burlingt
<b>PHOTO REF</b>	ERENCE	
PHOTO CREDIT	William Dale	<b>ДАТЕ ОГ РНОТО</b> 1975
NEGATIVE FILED AT	Box 671 RD 4 Vincentown NL 08088	
IDENTIFICA		
	ION, ETC. IF DISTRICT, GIVE BUILDING NAME & STREET	PHOTO NO. 15-0/
Location Ellis	dale and Chesterfield Crosswicks	F



### UNITED STATES DEPARTMENT OF THE INTERIOR NATIONAL PARK SERVICE

FOR NPS USE (	NLY
RECIEVED N	)V 2 8 1975
	MAY 0 1076
DATE ENTERED	MAY 3 1976


			CTIONS IN HOW TO CON PEALL ENTRIES ENCI			TER FORMS	
1	NAME	A. 1	Maps Building				
	HISTORIC	. Cr	much				
	AND/OR COMM	MON	B to set the system			- 	
2	LOCAT	ION					
	CITY, TOWN	Crosswicks	VICINITY OF		STATE NOW J	ersey cour	""Burlington
3	РНОТО	REFEREN	CE				
	PHOTO CREDIT	T	William Dale		DATE OF PHOTO	1975	
	NEGATIVE FILE	D AT	Box 671 RD 4 Vincentown NJ 0808	8			
4	IDENTI	FICATION					
	DESCRIBE VIEW	N, DIRECTION, ETC. IF	DISTRICT, GIVE BUILDING NAME	& STREET		PHOTO	NO. 16 MZ
	Location	Ellisdale Ro	and Chesterfield C	rosswicks H	Road facing 1	North East	pal.




#### UNITED STATES DEPARTMENT OF THE INTERIOR NATIONAL PARK SERVICE

FOR NPS USE ON	LY				
RECIEVED NOV	8 8	197	'5		
DATE ENTERED		MA	٢	3	1976

SEE I	NSTRUCTIONS IN HOW TO COMPLET TYPE ALL ENTRIES ENCLOSE V		
1 NAME HISTORIC	J. P. Bunting Mansion		
AND/OR COMMON			
2 LOCATION	· · · · · · · · · · · · · · · · · · ·		
CITY, TOWN Cross	SWICKSVICINITY OF	STATE NOW Jersey COUNTY Burli	ngton
<b>3 PHOTO REF</b>	ERENCE		
PHOTO CREDIT	William Dale	DATE OF PHOTO 1975	
NEGATIVE FILED AT	Box 671 RD 4 Vincentour NJ 08088		
4 IDENTIFICA	TION		
DESCRIBE VIEW, DIRECT	ION, ETC. IF DISTRICT, GIVE BUILDING NAME & STREET	Г РНОТО NO. / 7 л	131
Location Ward	Avenue Near Buttonwood Street fa		



> UNITED STATES DEPARTMENT OF THE INTERIOR NATIONAL PARK SERVICE




NAME	J. E.	ALLENTRIES ENCLOSE W			·
HISTORIC					
AND/OR COMMON	<u> </u>	resurches			
LOCATIO	N				
CITY, TOWN C	rosswicks	VICINITY OF	STATE New	Jersey COUNTY	Burling
<b>PHOTO</b> R	EFERENC	Е			
PHOTO CREDIT		William Jale Box 671	DATE OF PHOTO	1975	
NEGATIVE FILED AT		RD 4 Vincentown NJ 08088			
IDENTIFI	CATION				
DESCRIBE VIEW, DI	RECTION, ETC. IF DIS	TRICT, GIVE BUILDING NAME & STREET		ΡΗΟΤΟ Ν	0.18 43
Location Bu	ttonwood and	Front Streets facing W	est.		~




> UNITED STATES DEPARTMENT OF THE INTERIOR NATIONAL PARK SERVICE

#### NATIONAL REGISTER OF HISTORIC PLACES PROPERTY PHOTOGRAPH FORM




#### SEE INSTRUCTIONS IN HOW TO COMPLETE NATIONAL REGISTER FORMS TYPE ALL ENTRIES -- ENCLOSE WITH PHOTOGRAPH

1	NAME HISTORIC	Orthodox Mee	ting H _o use					
	AND/OR COMM	ON						
2	LOCATI	ION						······
	CITY, TOWN	Crosswicks	VICINITY OF	STATE	New	Jersey	COUNTY	Burlingtor
3	РНОТО	REFERENCE						
	PHOTO CREDIT		iam Dale	DATE O	РНОТО	1975	ó	
	NEGATIVE FILED	DAT Box 6 RD 4 Vince	571 antown NJ 08088					
4	IDENTI	FICATION						
	DESCRIBE VIEW	, DIRECTION, ETC. IF DISTR	RICT. GIVE BUILDING NAME & STREET				PHOTO NO	19431
	Location W	Mard Avenue and	Buttonwood Street fac	ing North				(



#### UNITED STATES DEPARTMENT OF THE INTERIOR NATIONAL PARK SERVICE

### NATIONAL REGISTER OF HISTORIC PLACES PROPERTY PHOTOGRAPH FORM



				PLETE NATIONAL REGISTER FO DSE WITH PHOTOGRAPH	ORMS
1	NAME HISTORIC	Cive	ting House		
2	LOCATI		VICINITY OF	STATE New Jersey	COUNTY Burlington
3	РНОТО	REFERENC	E		
	PHOTO CREDIT	AT BO: RD	lliam Dale x 671 4 acentown NJ 08088	DATE OF PHOTO	1975
4	DESCRIBE VIEW,	<b>TICATION</b>	strict. Give Building NAMe & s nd Buttonwood Street		рното NO. 20 431



> UNITED STATES DEPARTMENT OF THE INTERIOR NATIONAL PARK SERVICE

### NATIONAL REGISTER OF HISTORIC PLACES PROPERTY PHOTOGRAPH FORM

FOR NPS					
RECIEVE	_d Nov	28	1975		
DATE EN	TERED	M	AY 3	197	6

			NS IN <i>HOW TO COMPLETE N</i> LL ENTRIES ENCLOSE WITI		DRMS
1	NAME	Streetscape			
	HISTORIC	Circo	· · · /· )		
	AND/OR COMM		wiiny		
2	LOCAT	ION			
	CITY, TOWN	Crosswicks	VICINITY OF	STATE New Jersey	COUNTY Burlington
3	РНОТО	REFERENCE			
	PHOTO CREDIT	Wills	iam DAle	DATE OF PHOTO 19	75
	NEGATIVE FILE	RD 4	571 entown NJ 08088		
4	IDENTI	FICATION			
	DESCRIBE VIEW	, DIRECTION, ETC. IF DIST	RICT, GIVE BUILDING NAME & STREET		PHOTO NO. 21 231

Looking Southwest toward intersection of Main andChurch Streets



> UNITED STATES DEPARTMENT OF THE INTERIOR NATIONAL PARK SERVICE


### NATIONAL REGISTER OF HISTORIC PLACES PROPERTY PHOTOGRAPH FORM

`

FOR NPS U	NOV 2	8	197	5	
DATE ENTE	MA	Y	3	1976	

SEE INSTRUCTIONS IN HOW TO COMPLETE NATIONAL REGISTER FORMS
TYPE ALL ENTRIES ENCLOSE WITH PHOTOGRAPH


1	NAME HISTORIC	50100	tscape	5						
	AND/OR COM	MON								. <u></u> .
2	LOCAT	Crosswic	rke	VICINITY OF		STATE	Nou	Jersey	COUNTY	Dumlington
							MGM	001.20 y		Burlington
3	PHOTO	) REFER	<b>ENCE</b>							
	PHOTO CREDI	т	William	Dale		DATE O	F PHOT	0	1975	
	NEGATIVE FILI	ED AT	Box 671 RD 4 Vincento	wn NJ 08088						
4	IDENT	IFICATI								
	DESCRIBE VIE	W. DIRECTION.	ETC. IF DISTRICT	. GIVE BUILDING NAME	& STREET				PHOTO NO	22431
	Looking S	outhwest	from inte	rsection of M	ain and Churc	ch St	reets	3		<i>e</i>



2

#### UNITED STATES DEPARTMENT OF THE INTERIOR NATIONAL PARK SERVICE

### NATIONAL REGISTER OF HISTORIC PLACES PROPERTY PHOTOGRAPH FORM



		NS IN <i>HOW TO CON</i> L ENTRIES ENCL			RMS	
NAME	Streetscar	)8				
HISTORIC	Cro	sumulu				
AND/OR COMM			 			
LOCAT	ION					
CITY, TOWN C	rosswicks	VICINITY OF	state New	Jersey	COUNTY	Burlington

# **3 PHOTO REFERENCE**

PHOTO CREDIT	William Dale	DATE OF PHOTO 1975	
NEGATIVE FILED AT	Box 671 RD 4 Vincentown NJ 08088		

## **IDENTIFICATION**

DESCRIBE VIEW, DIRECTION, ETC. IF DISTRICT, GIVE BUILDING NAME & STREET


Looking Southwest on Ward Avenue



> UNITED STATES DEPARTMENT OF THE INTERIOR NATIONAL PARK SERVICE

#### NATIONAL REGISTER OF HISTORIC PLACES PROPERTY PHOTOGRAPH FORM

Looking Northeast on Main Street




NAME	Streetscape		
HISTORIC	Cenzenich		
AND/OR COMMON			<u> </u>
LOCATION	J		
CITY, TOWN Cr	OSSWICKSVICINITY OF	STATE New Jersey COUNTY Bur	lingtor
<b>PHOTO RE</b>	FERENCE		
PHOTO CREDIT	William Dale	DATE OF PHOTO 1975	
NEGATIVE FILED AT	Box 671 RD 4 Vincentown NJ 08088		



> UNITED STATES DEPARTMENT OF THE INTERIOR NATIONAL PARK SERVICE

### NATIONAL REGISTER OF HISTORIC PLACES PROPERTY PHOTOGRAPH FORM

Looking Northeast on Main Street




NAME	Streetscape	
HISTORIC	oscurada	
AND/OR COMMON		· · · · · · · · · · · · · · · · · · ·
LOCATION		
LOCATION CITY. TOWN Cross		STATE New Jersey COUNTY Burlingt
	WICKSVICINITY OF	STATE New Jersey COUNTY Burlingt
CITY, TOWN Cross	WICKSVICINITY OF	STATE New Jersey COUNTY Burlingt



> UNITED STATES DEPARTMENT OF THE INTERIOR NATIONAL PARK SERVICE

### NATIONAL REGISTER OF HISTORIC PLACES PROPERTY PHOTOGRAPH FORM




SEE INSTRUCTIONS IN HOW TO COMPLETE NATIONAL REGISTER FORMS
TYPE ALL ENTRIES ENCLOSE WITH PHOTOGRAPH

1	NAME	Streetscape			
	HISTORIC	Cussure	ika		
	AND/OR COMM	ON			24
2	LOCAT	ION			
	CITY, TOWN	Crosswicks	VICINITY OF	STATE New Jer	sey countyBurlington
3	РНОТО	REFERENCE			
	PHOTO CREDIT	William		DATE OF PHOTO	1975
	NEGATIVE FILE	100 4	.own NJ 08088		•
4	IDENTI	FICATION		(NJ 4)	
	DESCRIBE VIEW	, DIRECTION, ETC. IF DISTRIC	r, GIVE BUILDING NAME & STRE		PHOTO NO. 26 231
	Looking S	Southwest on Main	Street	$\sim$ (A)	



> UNITED STATES DEPARTMENT OF THE INTERIOR NATIONAL PARK SERVICE

#### NATIONAL REGISTER OF HISTORIC PLACES **PROPERTY PHOTOGRAPH FORM**



#### SEE INSTRUCTIONS IN HOW TO COMPLETE NATIONAL REGISTER FORMS **TYPE ALL ENTRIES -- ENCLOSE WITH PHOTOGRAPH**


1	NAME	Streetscape				
	HISTORIC	Cross	inclead			
	AND/OR COMM		······································			
2	LOCAT	ION	· · · · · ·			
	CITY, TOWN	Crosswicks	VICINITY OF	STATE New	Jersey COUNTY	Burlington
3	РНОТО	REFERENCE	2			
	PHOTO CREDIT		iam Jale	DATE OF PHOTO	1975	
	NEGATIVE FILE	nu 4	entown NJ 08088	·		
4	IDENTI	FICATION		14		
	DESCRIBE VIEW	N, DIRECTION, ETC. IF DIST	RICT, GIVE BUILDING NAME & STRE	EET	ΡΗΟΤΟ ΝΟ	270131

Looking Northeast on Main Street



#### UNITED STATES DEPARTMENT OF THE INTERIOR NATIONAL PARK SERVICE

### NATIONAL REGISTER OF HISTORIC PLACES **PROPERTY PHOTOGRAPH FORM**



			IONS IN HOW TO COMPLETE N ALL ENTRIES ENCLOSE WIT	
1	NAME HISTORIC	Streetscap	e	
	AND/OR COMM	ION		
2	LOCAT	ION Crosswicks	VICINITY OF	STATE New Jersey county Burlington
3	РНОТО	REFERENC	Œ	
	PHOTO CREDIT	DAT	William Dale Box 671 RD 4 Vincentown NJ 08088	DATE OF PHOTO 1975
4	IDENTI	FICATION		


DESCRIBE VIEW, DIRECTION, ETC. IF DISTRICT, GIVE BUILDING NAME & STREET

PHOTO NO. 20-231 Streetscape Looking North on Church Street from intersection of Front and Church Streets



> UNITED STATES DEPARTMENT OF THE INTERIOR NATIONAL PARK SERVICE

#### NATIONAL REGISTER OF HISTORIC PLACES PROPERTY PHOTOGRAPH FORM



SEE INSTI	RUCTIONS IN HOW	TO COMPLETE	NATIONAL RE	GISTER FORMS
•	TYPE ALL ENTRIES -	- ENCLOSE W	TH PHOTOGRA	APH

1	NAME	Street	scape					
	HISTORIC							
	AND/OR COM	IMON						
2	LOCAT	TION						Ð
	CITY, TOWN	Crosswicks	VICINITY OF	STATE	New	Jersey	COUNTY	Burlington
3	РНОТС	O REFERENC	Æ	<u> </u>				
	PHOTO CRED	т	William Dale	DATE OF	рното	1975		
	NEGATIVE FIL	ED AT	Box 671 RD 4 Vincentown NJ 08088					•
4	IDENT	IFICATION				· · · · · · · · · · · · · · · · · · ·		

DESCRIBE VIEW, DIRECTION, ETC. IF DISTRICT, GIVE BUILDING NAME & STREET

Streetscape Looking East on Front Street


PHOTO NO. 31



Form No. <u>1</u>0-301a (Rev. 10-74)

> UNITED STATES DEPARTMENT OF THE INTERIOR NATIONAL PARK SERVICE

### NATIONAL REGISTER OF HISTORIC PLACES PROPERTY PHOTOGRAPH FORM



SEE INSTRUCTIONS IN HOW TO COM	PLETE NATIONAL REGISTER FORMS
TYPE ALL ENTRIES ENCLO	SE WITH PHOTOGRAPH

1	NAME HISTORIC	Streetscape			
	AND/OR COMMON				
2	LOCATIO	N	an the state	ę	
	CITY, TOWN C:	rosswicks	VICINITY OF	state New Jersey	COUNTY Burlington
3	PHOTO R	EFERENCE			······································
	PHOTO CREDIT	William	Dale	DATE OF PHOTO	1975
-	NEGATIVE FILED AT	КD Ц	wn. NJ 08088		
4	IDENTIFI	CATION			
		RECTION, ETC. IF DISTRICT Looking West o	. Give Building NAME & STREET n Front Street		рното NO. 30 0431



> UNITED STATES DEPARTMENT OF THE INTERIOR NATIONAL PARK SERVICE

#### NATIONAL REGISTER OF HISTORIC PLACES PROPERTY PHOTOGRAPH FORM

FOR NPS USE O	NLY
RECIEVEDNOV	2 8 1975
DATE ENTERED	MAY 3 1976

SEE INSTRUCTIONS IN HOW TO COMPLETE NATIONAL REGISTER FORMS
TYPE ALL ENTRIES ENCLOSE WITH PHOTOGRAPH

1	NAME	Streetso	ape				
	HISTORIC						
	AND/OR COMMON						
2	LOCATIO	<b>N</b>			24		
	CITY, TOWN Cro	sswicks	VICINITY OF	STATE	NJ	COUNTY	Burlington
3	PHOTO R	EFEREN	CE				
	PHOTO CREDIT		William Dale Box 671	DATE O	РНОТО	1975	
	NEGATIVE FILED AT	ſ	R.D. 4 Vincentown NJ 08088				
4	IDENTIFI	CATION					
	DESCRIBE VIEW, DI	RECTION, ETC. IF	DISTRICT, GIVE BUILDING NAME & STREET			PHOTO NO	31231
	Streetscape	looking S	outh on Church Street				