


> UNITED STATES DEPARTMENT OF THE INTERIOR NATIONAL PARK SERVICE

NATIONAL REGISTER OF HISTORIC PLACES PROPERTY PHOTOGRAPH FORM




SEE INSTRUCTIONS IN HOW TO COMPLETE NATIONAL REGISTER FORMS TYPE ALL ENTRIES -- ENCLOSE WITH PHOTOGRAPH

NAME				
HISTORIC	Henry D.	Clayton House		
AND/OR COMM		on Plantation		
LOCATI	ON			2
city, town C	layton	_X_VICINITY OF	соинту Barbour	STATE Alabama
РНОТО	REFERENCE	2		
PHOTO CREDIT DOPOTHY K. Dickens Assistant Editor, AASLH NEGATIVE FILED AT			DATE OF PHOTO June 1975	
Н	istoric Site	s Survey, 1100 L	Street, NW, Was	shington, D.C.
IDENTI	FICATION			
	DIRECTION ETC IE DIST	RICT, GIVE BUILDING NAME & STR	EET	PHOTO NO.



> UNITED STATES DEPARTMENT OF THE INTERIOR NATIONAL PARK SERVICE

NATIONAL REGISTER OF HISTORIC PLACES PROPERTY PHOTOGRAPH FORM




SEE INSTRUCTIONS IN HOW TO COMPLETE NATIONAL REGISTER FORMS TYPE ALL ENTRIES -- ENCLOSE WITH PHOTOGRAPH

1 NAME			
HISTORIC			
Henry I	D. Clayton House		
AND/OR COMMON			
Cla	ayton Plantation		
2 LOCATION			
CITY, TOWN	_X_VICINITY OF	COUNTY	STATE
Clayton		Barbour	Alabama
3 PHOTO REFERENCE			
PHOTO CREDIT Dorothy K. I	PHOTO CREDIT Dorothy K. Dickens		
Assistant Ed	litor, AASLH	June 197	'5
NEGATIVE FILED AT			
Historic Sites	Survey, 1100 L S	treet, NW, Washi	ngton, D.C.
4 IDENTIFICATION			
bescribe view, direction, etc. if district, give building name & street Main house: Entrance, north side.			PHOTO NO.
			2
			copy 3



> UNITED STATES DEPARTMENT OF THE INTERIOR NATIONAL PARK SERVICE

NATIONAL REGISTER OF HISTORIC PLACES PROPERTY PHOTOGRAPH FORM



INT: 2983-75


SEE INSTRUCTIONS IN HOW TO COMPLETE NATIONAL REGISTER FORMS TYPE ALL ENTRIES -- IENCLOSE WITH PHOTOGRAPH

1 NAME			
HISTORIC			
Henry	D. Clayton House		
AND/OR COMMON	ayton Plantation		
2 LOCATION			
CITY, TOWN	VICINITY OF	COUNTY	STATE
Clayton		Barbour	Alabama
PHOTO REFEREN	ICE		
PHOTO CREDIT Dorothy K. Assistant NEGATIVE FILED AT	Dickens Editor, AASLH	DATE OF PHOTO June 19	•
	es Survey, 1100 L S	Street, NW, Wash	ington, D.C.
IDENTIFICATION	[
bescribe view, direction, etc. if Main house: West	DISTRICT, GIVE BUILDING NAME & STR side.	REET	рното NO. З
			COPY 3



> UNITED STATES DEPARTMENT OF THE INTERIOR NATIONAL PARK SERVICE

NATIONAL REGISTER OF HISTORIC PLACES PROPERTY PHOTOGRAPH FORM



INT: 2983-75

SEE INSTRUCTIONS IN HOW TO COMPLETE NATIONAL REGISTER FORMS TYPE ALL ENTRIES -- IENCLOSE WITH PHOTOGRAPH

1	NAME					-
	HISTORIC					
_		Henry D. Cl	ayton House			
	AND/OR COMM			Sel te MATIONA.		
		Claytor	Plantation			
2.	LOCATI	ION				
	CITY, TOWN		VICINITY OF	COUNTY	STATE	
_	1.5	Clayton		Barbour	Alabama	
3	РНОТО	REFERENCE				
	PHOTO CREDIT	Dorothy K. Dick	ens	DATE OF PHOTO		
	NEGATIVE FILED	Assistant Edito	or, AASLH	June 197	5	
-	Hi	storic Sites Sur	vey, 1100 L S	treet. NW, Wash	ington, D.C.	
4	IDENTI	FICATION				
	DESCRIBE VIEW	DIRECTION, ETC. IF DISTRICT, G	VE BUILDING NAME & STRI	ET	PHOTO NO.	
	Law Offi	ce: west facade			4	
					(mail 3	