



Mamme Shipley Run Historic District Location: 809 West 10th Street Photographer: Randall Baron Date: April 1984 Location of Negative: Wilmington Planning Department c/o Pat Maley

Description:



Location: 1004-1008 N. Adams Street Photographer: Randall Baron Date: April 1984 Location of Negative: Wilmington Planning Department

Description:



Name: Shipley Run Historic District Location:1022-4 North Adams Photographer: Randall Baron Date: April 1984 Location of Negative: Wilmington Planning Department

Description:


Shipley Run Historic District 800-804/West 11th Street

0

ONE

tocation: 800-804 W. 11th Street
Photographer: Randall Baron
Date: April 1984
Location of Negative: Wilmington Planning Department

Description:



Location: 1022-1004 North Monroe Street Photographer: Randall Baron Date: April 1984 Location of Negative: Wilmington Planning Department

Description:



- Location: 910-906 North Madison
- Photographer: Randall Baron
- Date: April 1984 Location of Negative Wilmington Planning Department

Description:



Location: 1001-1007 North Madison Street Photographer: Randall Baron Date: April 1984 Location of Negative: Wilmington Planning Department


Description:



- Location: 900 block North Monroe Street
- Photographer: Randall Baron
- Date: April 1984
- Location of Negative:

Wilmington Planning Department

Description:



Name: Shipley Run Historic District Location: 1008-1002 North Monroe Street Photographer: Randall Baron Date: April !984 Location of Negative: Wilmington Planning Department


Description:



Location: 1007-1013 Trenton Place

Photographer: Randall Baron Date: April 1984 Location of Negative: Wilmington Planning Department

Description:



Location: 613-609 West 10th St.

Photographer: Randall Baron Date: April 1984 Location of Negative: Wilmington Planning Department

Description:

Shipley Run Hist. Dist



Location: 910-900 North Adams St.

Photographer: Randall Baron Date: April 1984 Location of Negative: Wilmington Planning Department

Description:




Location: 838-820 North Monroe St. Photographer: Randall Baron Date: April 1984 Location of Negative: Wilmington Planning Department

Description:




Location: 903 North Madison Street Photographer: Randall Baron Date: April 1984 Location of Negative: Wilmington Planning Department

Description:



Location: 511 West 9th Street Photographer: Randall Baron Date: April 1984 Location of Negative: Wilmington Planning Department

Description: view from Sothwest Photograph Number: 15



Location: 815- 835 Morrow Street Photographer: Randall Baron Date: April 1984 Location of Negative: Wilmington Planning Department

Description: view from southeast



- Location: 820-808 North Adams Street
- Photographer: Randall Baron
- Date: April 1984 Location of Negative: Wilmington Planning Department

Description: view from southwest



Name: Shipley Run Historic District Location: 817-835 North Monroe St. Photographer: Randall Baron Date: April 1984 Location of Negative: Wilmington Planning Department

Description: view from southeast



Location: 800-812 North Madison Street Photographer: Randall Baron Date: April 1984 Location of Negative: Wilmington Planning Department

Description: view from southwest

Shipley Run Historic District 617-601 West 9th Street

A IN

5

Location: 617-601 West 9th Street Photographer: Randall Baron Date: April 1984 Location of Negative: Wilmington Planning Department

Description: view from southwest



Location: 509-505 West 9th Street Photographer: Randall Baron Date: May 10,1984 Location of Negative: Wilmington Planning Department


Description: view from southwest



Location: 602-506 West 8th Street Photographer: Randall Baron Date: April 1984 Location of Negative: Wilmington Planning Department

Description:





Location: Sacred Heart R. C. Church

Photographer: Randall Baron Date: April 1984 Location of Negative: Wilmington Planning Department

Description: View from NE



Location: 10th Street Photographer: Randall Baron Date: April 1984 Location of Negative: Wilmington Planning Dept.

Description: view from north



Location: Windsor Street Photographer: Randall Baron Date: April 1984 Location of Negative: Wilmington Planning Department

Description:

111ND59



Name: Shipley Rún Historic District Location: Madison Street, 900 Block Photographer: Randall Baron Date: April 1984 Location of Negative: Wilmington Planning Department

Description: view from west

Shipley Run Hist. Dist.

Sacred Heart R.C. Church



Location: Sacred Heart Roman Catholic Church Photographer: Zebley Date: Location of Negative: Delaware State Archives

Description:

CREDIT **DELAWARE STATE ARCHIVES** DOVER, DEL. COPYRIGHT RESERVED PHOTO. NO. hurches Wilming TON

Sacred Hear



7th & Monroe St., St. Lukes Church Location: Probably Frank Zebley Photographer: 1940's Date: Location of Negative: Del. State Archives, Dover, DE

Shows church before current remodelling Description:

Photograph Number:

28

CREDIT: DELAWARE STATE ARCHIVES DOVER, DEL. COPYRIGHT RESERVED PHOTO. NO./Lobley rehes Ell Wilmin St. Lukes