OMB No. 1024-0018

United States Department of the InteriorNational Park Service

DUL 2 0 1990.

National Register of Historic Places Registration Form

NATIONAL REGISTER

This form is for use in nominating or requesting determinations of eligibility for individual properties or districts. See instructions in *Guidelines for Completing National Register Forms* (National Register Bulletin 16). Complete each item by marking "x" in the appropriate box or by entering the requested information. If an item does not apply to the property being documented, enter "N/A" for "not applicable." For functions, styles, materials, and areas of significance, enter only the categories and subcategories listed in the instructions. For additional space use continuation sheets (Form 10-900a). Type all entries.

1. Name of Property			
	anding Historic District		
other names/site number			
2. Location			
street & number E.&W.Main Stre	et, Mill & intersecting	sts., Mays Landing	not for publication
city, town Hamilton Township			vicinity
state New Jersey code	034 county Atlant:	code 00	zip code 08330
3. Ciassification			
Ownership of Property	Category of Property	Number of Res	ources within Property
\mathbf{x} private	building(s)	Contributing	Noncontributing
x public-local	x district	259	36 buildings
public-State	site	4	1 sites
public-Federal	structure	3	1 structures
	Object	3	0objects
			38_ Total
Name of related multiple property list	ina:		tributing resources previously
N/A	<u> </u>		• •
N/A		iisted in the Na	tional Register2
4. State/Federal Agency Certific	ation		
In my opinion, the property x me Signature of certifying official Acting Commissioner, DE State or Federal agency and bureau In my opinion, the property mee Signature of commenting or other official	EP/ DSHPO ets does not meet the National		
5. National Park Service Certific	eation	Entered 1	n the
, hereby, certify that this property is:	_	National	Register
entered in the National Register. See continuation sheet. determined eligible for the National Register. See continuation sheet. determined not eligible for the National Register.		yer/	
removed from the National Registe other, (explain:)			
	✓ Signatur	e of the Keeper	Date of Action

Current Functions (enter categories from instructions)
DOMESTIC/ single dwelling
COMMERCE/ specialty store
GOVERNMENT/ courthouse
RELIGION/ religous structure
INDUSTRY/ mill
41.001X1
Materials (enter categories from instructions)
foundation <u>Stone</u>
walls wood
brick
roof <u>Asphalt</u>
other Wooden porches

Describe present and historic physical appearance.

The Mays Landing Historic District is an irregularly shaped area within the town of Mays Landing in Hamilton Township in Atlantic County, New Jersey. are a total of 309 resources in the district, of which 38 or 12 percent are non-contributing). The resources include 297 buildings (of which 12 percent are non-contributing), five sites, four structures, and three objects. One boundary roughly follows the Great Egg Harbor River, which runs through the town and is visually prominent. The district includes Main Street and a section of Cape May Avenue where there is a mix of residential, commercial, religious, and government It also includes Mill Street and the other streets near the former cotton mill. The district extends in all directions from the towns major intersection where Main Street meets Cape May Avenue. Buildings with all the functions associated with a small town during the period of significance, 1837 to 1935, are within the district. The County Court House complex and other public buildings are an important feature of Mays Landing which has been the County Seat since 1837. The cotton mill and houses of the mill workers represent the industrial nature of the town throughout much of the period of significance. level of integrity is generally high throughout the district. It is highest in As is often the case, renovations have been less the residential buildings. sensitive on government buildings. The majority of the residential buildings are of wood, while the industrial and government buildings tend to be of brick. The workmanship is good throughout the district whether in the more imposing buildings or in the small nineteenth-century vernacular residences. Traffic on the main streets is very heavy, but on the side streets the remaining buildings evoke a feeling of the nineteenth and early twentieth-century small town.

The Mays Landing Historic District, like the town of Mays Landing itself, has an irregular shape which partially follows the course of the Great Egg Harbor River. Although the course of the river and the contour of its banks have changed many times over the years by the construction and destruction of dams, floods, dredging, and filling, the waterway has always been a strong influence on the town's physical and economic well-being. Today the dam which once helped to supply power for the cotton mill can still regulate the flow of the river; more important it provides a tranquil view upstream from the Mill Street bridge. In Mays Landing this navigable and tidal river becomes a broad and curving waterway which is the town's major recreational resource. In warm weather pleasure boats dot the waterfront and fishermen try their luck from the shore. Gaskill Park (NJHSI #0112-126) always affords a view of the water and beyond. Although Mays

8. Statement of Significance										
Certifying official has considered the		nce of tational		erty in state		o other		es:		
Applicable National Register Criteria	x A	□в	хc	□ D					3 2	
Criteria Considerations (Exceptions)	X A	хВ	С		E	□F	G			
Areas of Significance (enter categorie			•			of Signif 7-1935				Significant Dates
Industry										1865
Politics/ Government Community Development		<u>.</u>			····					
					Cultura N/A	Affiliation	on 			
Significant Person						ct/Builde		Ustic	k	

State significance of property, and justify criteria, criteria considerations, and areas and periods of significance noted above.

The Mays Landing Historic District is a large section of the town of Mays Landing, the county seat of Atlantic County, New Jersey. The district is significant under Criterion A for its association with the political, economic, and social history of Mays Landing between 1837 and 1935. The town's designation as the county seat in 1837 and the establishment in 1865 of the local cotton mill, known as the Mays Landing Water Power Company, were largely responsible for the growth and prosperity of Mays Landing for nearly one hundred years. When the New Jersey Legislature formed Atlantic County in 1837 and designated Mays Landing as the county seat the town became an important political center. The local cotton mill was the town's largest and most important employer for nearly a century after 1865 and its economic and social influence equalled that of the county government.

The district is also significant under Criterion C. The architecture within the Mays Landing Historic District includes the buildings directly associated with the county government and the cotton mill. These include the government buildings, the mill, homes of attorneys, politicians, tradesmen, and mill workers as well as the churches, schools, and commercial buildings that made up the community. Large houses in Second Empire, Greek Revival, and other styles mix with smaller, less crnate vernacular Victorian houses, cottages, and bungalows. Only one prominent architect, Thomas Ustick Walter, is represented in the district, and only in one minor commission. However, a variety of building types and styles blend together to retain the late nineteenth and early twentieth century village atmosphere of Mays Landing.

HISTORY AND BACKGROUND

Before 1837, Mays Landing had been a minor crossroads hamlet on the main route between Philadelphia and Great Egg Harbor (now Tuckerton), which was the major coastal destination in the vicinity before the emergence of Atlantic City in the 1850s. Mays Landing was significant for its advantageous location at the head of sloop navigation on the Great Egg Harbor River, which was an ideal place

9. Major Bibliographical References	
:	
Andrew, Russell M. Railroading in Atlantic Count County Historical Society, 1981.	y, New Jersey. Atlantic City: Atlantic
Barber, John Warner; and Howe, Henry. Historical Jersey. New Haven, CT: Benjamin Olds, 1844.	Collections of the State of New
	to the part
	x See continuation sheet
Previous documentation on file (NPS):	and the second of the second o
preliminary determination of individual listing (36 CFR 67)	Primary location of additional data:
has been requested previously listed in the National Register	x State historic preservation office Other State agency
previously determined eligible by the National Register	Federal agency
designated a National Historic Landmark	x Local government
recorded by Historic American Buildings	University
Survey # NJ-516, Mays Landing Presbyterian Churc	h 🗓 Other
recorded by Historic American Engineering	Specify repository:
Record #	Atlantic County Historical Society
10. Geographical Data	
Acreage of property 147 acres Mays Landing, NJ Quad	
UTM References	
	$\begin{bmatrix} 1_18 \end{bmatrix}$ $\begin{bmatrix} 5 \end{bmatrix} 2_14 \begin{bmatrix} 1_16_10 \end{bmatrix}$ $\begin{bmatrix} 4_13 \end{bmatrix} 6_16 \begin{bmatrix} 5_10_10 \end{bmatrix}$
Zone Easting Northing	Zone Easting Northing
C 1 8 5 2 2 5 6 0 4 3 6 6 2 8 0 D	$[1_18]$ $[5]2_12[3_16_10]$ $[4_13]6_16[9_12_10]$
E: 1 8 5 2 2 7 4 0 4 3 6 7 1 0 0	□ o control estado el cont
E: 18 5 2 2 7 4 0 4 3 6 7 1 0 0	See continuation sheet
Verbal Boundary Description	
	See continuation sheet
Boundary Justification	
The boundaries of the Mays Landing Historic Dist	rict were selected to include buildings
with a high degree of integrity that are within	
lated to the growth and development of the commu	nity. The Egg Harbor River forms a
natural boundary for most of the southern section	on of the district. Beyond the eastern
boundary, the town takes on a much more rural ch	
buildings are much more numorous. Lake Lenape for	
horder, and the western border was selected to e 11. Form Prepared By	exclude strip development and new housing
name/title Priscilla M. Thompson, Owner; revised by	7 R. Craig, ONJH, July 1989
organization The History Store	date December 18, 1987
street & number 82 Tatnall Street	telephone (302) 654-1727
city or townWilmington	state zip code zip code

National Register of Historic Places Continuation Sheet Mays

Mays Landing HD, Hamilton Township, Atlantic County, NJ

Section number	77	Page	2
----------------	----	------	---

Landing is some distance from the ocean, the broad navigable river lends it some of the recreational advantages of the seashore.

The streets within the district and throughout Mays Landing form a mixed Some early developers made an attempt to follow the familiar grid pattern, but the course of the river and the paucity of bridges dictated an The stranger in Mays Landing is likely to lose his way, irregular street plan. but the residents are comfortable and secure in their houses, some of which are tucked away on small streets that intersect at odd angles or end at an old railroad bed. Main Street is one of several principle thoroughfares and runs through the center of the district. Cape May Avenue crosses it at a right angle and is the main intersection in the district. Within a block of this intersection are the County Court House complex, three churches, the Hamilton Township Hall, two cemeteries, and several businesses. The county court generates business in Mays Landing just as it has since 1837. Today that business means automobile traffic which is always heavy at this intersection and poses some threat to the district.

The other long street in the district is Mill Street. The mill for which the street is named stands near where Mill Street crosses the Great Egg Harbor River. The street extends both north and south from the end of Main Street and also bears a great deal of traffic. The smaller streets which are away from these main routes, are quiet and almost exclusively residential. They are narrow and comfortable for pedestrians and accommodate the automobiles of the residents. Although Lake Lenape is not nominated, it is visible from the eastern part of the district. This lake adds to the open waterfront atmosphere.

The town's designation as the county seat for Atlantic County and its selection for the location of a large cotton mill had a profound influence on the town's architecture as well as on its economy. The buildings within the district are a mix of public buildings, large houses, mill workers houses, and commercial buildings that help to convey the history of the town as a county seat and an industrial village.

A large number of the houses in the district do not really exhibit a particular style, but are vernacular houses displaying some elements of the styles that were popular at the time they were built. Most of the older houses tend to be in the simple rectangle or ell shape. Some have their gable end to the street while others have the gable ridgeline parallel to the street. Most of the latter are of the I-house type and are only one room deep. Thus simple ell-shaped houses or two story cottages may have stick style or Italianate trim or occasionally no

National Register of Historic Places Continuation Sheet Mays

Mays Landing HD, Hamilton Township, Atlantic County, NJ

Section	number	7	Page _	3

trim at all. Most of the houses are probably the products of local builders, acting without the aid of an architect.

One of America's most famous mid-nineteenth century architects, Thomas U. Walter, designed the old jail (NJHSI #0112-107) that now stands behind the court house (NJHSI #0112-157). An architect may have designed one or two other houses such as the Abbott House (NJHSI Inventory #0112-187) or the William Moore, Jr. House (NJHSI #0112-156). Many of the houses were probably built from plans in pattern books or that were available by mail.

Although the Second Empire style is rare in the district, it appears in the Abbott House (NJHSI #0112-187), one of Main Street's landmarks. This style was so popular for public buildings after the Civil War as to become the symbol of corruption, due to graft schedules in the Grant administration and in many major U.S. cities. The same style was equally popular for urban houses. This small town version has the usual hallmarks of the style, including a mansard roof, dormer windows, prominent chimney, and generally monumental character.

The William Moore, Jr. House (NJHSI #0112-156) is in the Italian Villa Style, with its tower containing arch-topped windows and overhanging eaves. Aluminium siding now covers this house, and it has lost some of its original details. Italianate details in the form of scrolled brackets appear on houses throughout the district whether the house itself is Italianate or not. 306 Main Street (NJHSI #0112-190) is a large house with such details, but Italianate brackets also appear on 319 Main Street (NJHSI #0112-174) and other small houses.

Although there are no high style Gothic Revival buildings in the district, many houses, large and small, are embellished with steep pointed cross gables and windows with pointed arches. These are popular versions of this style which was modelled on the earlier Gothic and remained in favor through the last half of the nineteenth century. 200 (NJHSI #0112-192) and 207 Main Street (NJHSI #0112-168) are examples of this type which appears on nearly every street in the district.

Elements of the Stick and Eastlake styles appear individually and as a combination in the porch trim of many houses. Although an architect's design in the Stick style would typically be a very tall house with verandas, carved bargeboards, and porch posts with open brackets, local Mays Landing carpenters freely combined these elements with the Eastlake style. This style generally included heavy turned posts, spindle friezes, and curved brackets. 25 Pennington Avenue (NJHSI #0112-82) combines these two styles with a Gothic window; 105

National Register of Historic Places Continuation Sheet Mays

Mays Landing HD, Hamilton Township, Atlantic County, NJ

Section number <u>7</u> Page <u>4</u>

Farragut Avenue (NJHSI #0112-104) is mostly in stick style and 208 Cape May Avenue (NJHSI #0112-144) is a good example of Eastlake trim.

Although Queen Anne with its variety of window sizes and shapes, surface textures, towers, and trims was very popular in many of the resort towns along the Jersey shore, it is rare in Mays Landing. 207 Main Street (NJHSI #0112-154) is one of the few houses in the district in this style, and it is a late version. There are only a few Foursquare houses in the Mays Landing Historic District. 336 Main Street (NJHSI #0112-185) and 115 Third Street (NJHSI #0112-238B) are among the few houses that have the square shape, hipped roof, and hip-roofed dormers that are the hallmarks of this popular early twentieth century style.

There are some Bungalows in the district. This one story house, generally with a long sloping gable roof and dormer windows takes its name from shelters built for travellers in India. In the 1920s and 1930s it was one of the most popular house styles in America. A notable one within the district is the large wooden Bungalow on Acorn Terrace (NJHSI #0112-292).

Colonial Revival, another style popular during the early twentieth century, was modeled after pre-Revolutionary houses. The Sheriff's House (NJHSI #0112-106) on Farragut Avenue is the district's most elaborate house in this style, but the Hamilton Township Hall (NJHSI #0112-128), the bank at 18 East Main Street (NJHSI #0112-206), and the Dutch Colonial houses (NJHSI #0112-290 & 291) on Acorn Terrace and Mill Street (NJHSI #0112-354-5-6) are other variations of this style.

A majority of the private dwellings are wood, but brick was the material of preference for public and industrial buildings. The Duberson School (NJHSI #0112-122), Court House Complex (NJHSI #0112-157), Sheriff's House (NJHSI #0112-106) and Jail (NJHSI #0112-107), Catholic Church (NJHSI #0112147), Presbyterian Church (NJHSI #0112-159), Waterworks (NJHSI #0112-121), and cotton mill (NJHSI #0112-372) are all brick. The workmanship in the district is good; the houses and other buildings are well-built and carpenters expressed themselves through the creation of fanciful and ornate trim for porches and roofs. White is probably the dominant color in the district, but many property owners are now starting to paint their wooden houses in a variety of Victorian color schemes.

The Mays Landing Water Power Company (NJHSI #0112-372), the local cotton mill, owned many two-family houses for its workers. As is usual in late-nineteenth or early-twentieth century industrial villages, many of these houses are alike and all are comfortable dwellings. They are similar in size and

National Register of Historic Places Continuation Sheet

Mays Landing HD, Hamilton Township, Atlantic County, NJ

Section number	7	Page	5
----------------	---	------	---

type to the single family dwellings which predominate in the district. The commercial buildings stand close to the present sidewalks while most of the dwellings and public buildings are set back from the street and have well-tended lawns, trees, and small gardens. Large trees line Main Street and are an important part of the streetscape. Many of the trees are very tall and create welcome shade during the summer. Other large trees are scattered throughout the district where there are also younger trees and a variety of shrubs. As in all of south Jersey there is a wide variety of vegetation ranging from holly, azalea, and rhododendron which require a mild climate to hardwood trees and hardy plants that prefer cooler weather. Some of the houses have large lots of more than an acre, but most of the smaller houses stand side by side on medium-sized lots.

The period of significance spans nearly a century, and some buildings in the district date from the first half of the nineteenth century. After construction of the court house and the cotton mill, the district assumed much of its present appearance. In the section of small streets north of Main Street there is still a distinct nineteenth century atmosphere even though there are a few twentieth century houses. This same impression exists on much of Main Street and the streets that extend from it. However, the river banks have changed during this time, and there were alterations to Cape May Avenue.

The general condition of the buildings in the district is excellent. The level of maintenance is high, and so is the value of real estate. There are no obvious vacancies, and almost no buildings in a dilapidated condition. The most obvious alterations are storefront additions to houses in the business areas, enclosure of porches, and the addition of modern siding. There was probably more wooden trim on porches and roofs at one time than there is now, but a large variety of trim remains throughout the district.

A local historical commission diligently guides all building permits and discourages unsympathetic renovation. The Mays Landing Historic District is within a locally-designated historic area where review by this commission is required prior to issuing building permits. This same commission has also encouraged renovation for historic preservation tax credits. Notable restoration projects on Main Street include the Abbott House at 320 (NJHSI #0112-187), the Sugar Hill Inn (NJHSI #0112-01), and the former hotel at 44 West Main Street (NJHSI #0112-196). There are other meticulous restorations of private houses throughout the district. The level of integrity of privately owned buildings is high. Renovation of public buildings, including the Court House (NJHSI #0112-157), American Hotel (NJHSI #0112-210), and buildings opposite the court house (NJHSI #0112-204 & 5) have been less sympathetic.

National Register of Historic Places Continuation Sheet Mays

Mays Landing HD, Hamilton Township, Atlantic County, NJ

	Section	number	7	Page	6
--	---------	--------	---	------	---

There are a total of 309 buildings, sites, structures, and objects in the district of which 38 (12%) are non-contributing. Of the total number, 297 are buildings of which 36 (also 12%) are non-contributing. The majority of the buildings are dwellings. Ten are outbuildings and the rest are churches (3), commercial buildings, and government buildings. As shown on the accompanying map, a few buildings are "key" and include such buildings as the court house complex (NJHSI #0112-157), the cotton mill (NJHSI #0112-372), dwellings of major importance (NJHSI #0112-345, 190, 187, 195, 156, 1), and the two buildings that are already listed on the National Register (NJHSI #0112-159, 210).

Contributing resources have a reasonably high degree of architectural integrity and/or historical significance. The Court house, for example has had facade alterations, but much of the complex is intact and the county seat designation is one of the major areas of significance for the district. Smaller buildings are considered to be contributing if they retain their overall form, fit well into the streetscape, were built during the period of significance, and have some reversible alterations. Buildings constructed prior to the period of significance are few, and there is uncertainty about the local attribution of dates prior to 1837. These buildings are considered to be contributing because they were in use and were important during the period of significance. Buildings constructed later than 1935 are noncontributing.

The Mays Landing Historic District does include churches and cemeteries that are an integral part of the district. It also includes a number of houses that were moved from their original location. These are considered to be contributing because they were moved within the period of significance, and for the most part, provided housing for workers at the cotton mill which provides the second important basis of significance for the district. As such they are an integral part of the district. The Frazer House (NJHSI #0112-207), now standing on Pennington Avenue, was recently moved and is a contributing building because of its architectural merit and association with a person important in the history of Mays Landing.

The Mays Landing Historic District is distinguishable from the surrounding area because it contains a very high percentage of buildings constructed between 1837 and 1935. These buildings also retain a large percentage of original fabric and a high degree of integrity. This is the part of town most closely associated with the Court House and the cotton mill upon which the significance is based. Outside the district are areas where the housing is predominantly modern, there is new and incompatible commercial development, or there has been redevelopment. A block by block description of the district follows:

National Register of Historic Places Continuation Sheet Mays

Mays Landing HD, Hamilton Township, Atlantic County, NJ

Section	number	7	Page	7

ABBOTT STREET

This one block long street runs from the south side of West Main Street to the Great Egg Harbor River and was opened in 1891. Nos. 17 (NJHSI #0112-319) and 21 Abbott Street (NJHSI #0112-320) on the west side of the street are two similar houses that date from about the turn of the century. Both are two-and-a-half story houses with steep gable roofs which have cross gables at the side. Both are two bays wide, have an arch-topped window in the gable end facing the street, and have a one-story porch across the facade. No. #21 (NJHSI #0112-320) now has ornate gingerbread trim that is the result of a recent renovation. There is one non-contributing house on each side of the street. (2 contributing buildings, 2 non-contributing buildings)

ACORN TERRACE

This short, one block long street was a part of the Acorn Terrace development of the 1920s. Two Dutch Colonial Revival houses (NJHSI #0112-291, 290), one on each side of the street, and a large, well preserved Bungalow (NJHSI #0112-292) are all contributing buildings on this block. A large garage at 108 Acorn Terrace (NJHSI #0112-292) and a modern one-story house are both non-contributing. (3 contributing buildings, 2 non-contributing buildings).

ATLANTIC AVENUE

Atlantic Avenue is at the extreme western end of the district. The one house on the south side of the street appears to date from near the middle of the nine-teenth century (#522 NJHSI #0112-32) and is a one-room-deep I-house with a gable roof and ridgeline parallel to the street. A cottage beside it is also contributing. Four contributing houses on the north side of the street are in a variety of styles (NJHSI #0112-32, 33, 34, 35). Nos. 515 (NJHSI #0112-33) and 521 (NJHSI #0112-35) date from the last two decades of the nineteenth century, are both ell-shaped, and have undergone some alterations. No. 517 (NJHSI #0112-34), which is between these two houses is a vernacular rectangular-shaped, hip-roofed house of a type that appears frequently in south Jersey. It dates from about 1900. Two non-contributing buildings at the east end of the block include a gas station and an older building that has been radically altered. (6 contributing buildings including one outbuilding, 2 non-contributing buildings)

National Register of Historic Places Continuation Sheet Mays

Mays Landing HD, Hamilton Township, Atlantic County, NJ

Section number ___7 Page __8

CAPE MAY AVENUE

100 Block

Cape May Avenue, also Route 50, runs north from Main Street in the heart of the This block is at the main mid-town intersection in Mays Landing (see Main Street for buildings at intersection) where the Presbyterian Church (NJHSI #0112-159) is across the street from Memorial Park (NJHSI #0112-158). North of the Presbyterian Church is an ell-shaped, two-and-a-half-story vernacular Gothic house (NJHSI #0112-127) which dates from about 1890. Many of its original features, including its wraparound porch remain, but there is a large one-story addition on the north side. This house is now the local Senior Center. north of this house is the Hamilton Township Hall (NJHSI #0112-128), a two-story brick Classical Revival building, which once accommodated the local fire department as well as the municipal offices. The original vehicle entrances on the first floor have been enclosed to create office space but the upper cornice with large dentils and a lower cornice supported by pairs of scrolled brackets are among its original features. Directly across the street from the Town Hall is St. Vincent de Paul Catholic Church (NJHSI #0112-147). Built in 1907, this yellow brick building is three bays wide, has an enclosed gable-roofed entry porch, and a belfry with pyramidal roof. The Rectory (NJHSI #0112-148), which was originally the Sheriff's House and was moved to this site in 1912, stands beside the church. A subsequent fire damaged the two-story house, and it has lost many of its original features. No. 100 Cape May Avenue (NJHSI #0112-149), at the corner of Park Place, is the Presbyterian parsonage. This two-and-a-halfstory hip-roofed house includes Stick and Queen Anne elements. Yellow clapboards cover the exterior, and one-bay wide entry porches have shingles in the pediments and lacy brackets. A porch on the south side has Doric columns on brick piers. (4 contributing buildings)

200 Block

This block forms part of the northern boundary of the district. The Presbyterian Cemetery (NJHSI #0112-129) occupies the entire west side of the block. The five contributing houses on the west side of the block are all in different sizes and shapes. #214 (NJHSI #0112-142) is a 1920s cottage with gable roof and enclosed porch across the facade. The two-story house (NJHSI #0112-143) beside it has a gable roof with its end facing the street trimmed with a lacy bargeboard. It dates from about 1890, as does its neighbor #208 (NJHSI #0112-144). The latter is a two-bay-wide rectangular house with a pyramidal roof. This basically simple house has one of the most elaborate porches in Mays Landing. It has a steep shed

National Register of Historic Places Continuation Sheet Mays

Mays Landing HD, Hamilton Township, Atlantic County, NJ

Section number	7	Page	9
----------------	---	------	---

roof with a projecting cross gable above the entrance. Heavy turned posts support the roof, and elaborate gingerbread trim fills the pediment and forms a frieze. A very small one-and-a-half-story gable-roofed house (NJHSI #0112-145) which probably dates from about the 1880s and a larger two-and-a-half-story gable-roofed house (NJHSI #0112-146) dating from about the same time complete the block. (1 contributing site, 5 contributing buildings)

FARRAGUT STREET

Block between Somers Point-Mays Landing Boulevard & Gaskill Street

Farragut Street runs in a generally north-south direction from the Great Egg Harbor River to north of Main Street. This block near the waterfront includes two houses: a two-story, two-bay-wide house (NJHSI #0112-101) with the end of its gable roof facing the street; and a large Colonial Revival house (NJHSI #0112-102). The latter is three bays wide and has a gable roof with its ridge-line parallel to the street. Most of the windows are six-over-one double-hung sash, and heavy Doric columns support the roof of a one-story porch across the facade. These houses overlook Gaskill Park (NJHSI #0112-126) and the river. (2 contributing buildings)

Block between Gaskill Street and Main Street:

There are five buildings in a variety of styles on the west side of the block. Two of these are houses (NJHSI #0112-103, 104) which appear to date from the midto late-nineteenth century. One has a gable roof with its ridgeline parallel to the street and the other is a gable-roofed ell-shaped house with its gable end facing the street. Both have one-story porches with chamfered posts and intricate wood friezes. A 1920s bungalow (NJHSI #0112-105) and a more modern non-contributing house stand just north of the old railroad bed that crosses Farragut Avenue. The northernmost building on the block is a small one-story, wood-frame building with gable roof, standing behind the Moore Law Office (NJHSI #0112-209, see Main Street). A large modern building housing the local branch of the Atlantic County Library is the only building on the east side of the street. (4 contributing buildings, 2 non-contributing buildings)

Block between Main and Second

The Atlantic County Sheriff's house, #11 Farragut Street (NJHSI #0112-106), is a large two-and-a-half-story brick Georgian Revival House built about 1910. Three gable-roofed dormers project from its hipped roof which is covered with slate and

National Register of Historic Places Continuation Sheet Mays

Mays Landing HD, Hamilton Township, Atlantic County, NJ

Section number ___7 Page __10

has a cornice trimmed with large dentils. The five-bay-wide facade contains nine-over-one double-hung sash windows with keystone lintels. A one-story porch with fluted columns crosses the facade. A round metal two-story bay window projects from the south wall of the house. The old county jail stands behind the house and is not directly visible from Farragut Avenue (NJHSI #0112-107). longer in use, the jail was a design of Thomas Ustick Walter and is a hip-roofed, five-bay-wide, two-story building of brownstone. Behind the jail is the old power plant (NJHSI #0112-108) for the county complex. This is a one-story rectangular building of light yellow brick with a flat roof. A glass-enclosed section extends above the roof and a round stack stands outside the north side of the building. Across the street from the Sheriff's house and the jail are three private residences. These include two late-nineteenth century houses (NJHSI #0112-124, 125) with gable roofs that have their ends facing the street, and one-twentieth century house in the Foursquare mode (NJHSI #0112-123). (5 contributing buildings, 1 contributing structure)

200 Block of Farragut

Public buildings occupy the east side of the block which is the only side included in the district. The J. Harold Duberson School (NJHSI #0112-122), built in 1927, is a two-story brick building with a flat roof and raised basement. slightly projecting central and end pavilions combine to make a seven-bay-wide facade. The main entrance is at the top of a flight of cement steps and is within a one bay entry porch of stone. This entry is in a classical design with the frieze supported by fluted Doric columns. The Mays Landing Water Works #0112-121) stands just north of the school. Ιt is one-and-a-half-story brick building with gable roof with stepped ends. Beyond it is a very small wooden building now used as a transportation office (NJHSI #0112-120). (3 contributing buildings)

HANTHORN STREET

100 Block

This street, which is west of Cape May Avenue, runs in a generally north-south direction from Main Street to Mill Street. Only two houses (NJHSI #0112-274, 275) stand in the 100 block and they are on the east side of the street. They are similar in size and shape and appear to date from near the middle of the nineteenth century. Both have gable roofs with their ridgelines parallel to the street, and both have porches across the facade. The house closer to Second Street is slightly larger and appears to be a two-family house. Most of the

National Register of Historic Places Continuation Sheet Mays

Mays Landing HD, Hamilton Township, Atlantic County, NJ

Section number	7	Page	11
----------------	---	------	----

windows in both houses are two-over-two double-hung sash, but the larger house has six-over-six windows at the attic level. (2 contributing buildings)

200 Block

No. 202 Hanthorn Street (NJHSI #0112-276) on the east side of the street, has as high a degree of integrity as any house in the district. two-and-a-half-story, T-shaped house, with gable roof and wood clapboard siding. The windows are two-over-two double-hung sash. Chamfered posts with Stick Style brackets and balustrade support the hipped roof of the porch. Three additional houses on the same side of the street (NJHSI #0112-277, 278, 279) two-and-a-half-story houses with gable roofs that have their ridgelines parallel to the street. The middle house has a large cross gable on the facade. three originally had front porches although one is now enclosed and one has been replaced with a small entry porch. On the east side of the street are two houses (NJHSI #0112-288, 289). One is an early twentieth century house of which the most unusual feature is its heavy rolled eaves. It was probably a part of the 1920s Acorn Terrace development. The other is a two-and-a-half-story gable-roofed house which retains only a few original details. (6 contributing buildings)

300 Block

The five houses on the east side of the block (NJHSI #0112-280, 281, 282, 283, 284) include three two-story, gable-roofed houses that date from the late nine-teenth century, and two early twentieth century cottages. The three houses on the opposite side of the street (NJHSI #0112-285, 286, 287) all date from near the end of the nineteenth century. Two are gable-roofed, two-bay-wide, two-and-a-half-story cottages with wraparound porches. The third is a larger house with a cross gable containing a Gothic window. (8 contributing buildings)

HUDSON STREET

Hudson Street is west of it and almost parallel to Hanthorn Street. All eight houses (NJHSI #0112-311, 312, 313, 314, 315, 316, 317, 318) here occupy the east side of the street, and they appear to date from near the turn of the century. All are two-and-a-half-story houses with gable roofs with the gable end facing the street. Although there have been some alterations, most have their original Gothic window in the gable peak. All originally had porches and four of the houses still have their wooden posts, balustrades, and brackets. (8 contributing buildings)

National Register of Historic Places Continuation Sheet Mays

Mays Landing HD, Hamilton Township, Atlantic County, NJ

Section number ____7 Page ____12

LONGWOOD AVENUE

Longwood Avenue, west of Mill Street, runs for one block north of Harding Highway Twelve houses, originally identical, stand on the east side of the street (NJHSI #0112-395, 396, 397, 398, 399, 400, 401, 402, 403, 404, 406, 407). They have stood on this block since the 1920s, but one local source says they were moved here from Belcoville to provide housing for mill workers. twelve, No. 928 Longwood Avenue (NJHSI #0112-406) most nearly preserves its It is one-and-a-half-stories high and has a shed-roofed original condition. porch across the facade. The end of its gable roof faces the street, and shed roofed dormers project from each side. The one house on this side of the street which is not of this type is No. 818 (NJHSI #0112-399). It is an ell-shaped two-story house with a hipped roof. Tuscan columns on concrete piers support the shed roof of a wraparound porch. The only non-contributing building on the block is a modern one-story house between Nos. 920 (NJHSI #0112-405) and 928 (NJHSI The five houses on the west side of the street (NJHSI #0112-394, 393, 392, 391, 390) all appear to date from near the turn of the century, and all are two-and-a-half-story houses with gable roofs, porches, and some Gothic The porch on No. 901 (NJHSI #0112-392) has lacy brackets and a sawn frieze making it one of the more interesting porches in the district. The house at 827 Longwood Avenue (NJHSI #0112-393) is the only one on the block that has its ridgeline parallel to the street; a steep cross gable faces the street and a spindle frieze trims its porch. (18 contributing buildings, 1 non-contributing building)

MAIN STREET

1 - 99 Block East

This block at the main intersection in Mays Landing is the center of the business and government area. The County Court House Complex (NJHSI #0112-157) and a public park (NJHSI #0112-158) fill the north side of the block. There have been numerous alterations and additions to the County Court House since its construction in 1837. This building, the central section of the complex, now has a new brick facade and arcades that connect it to the Clerks Office and Surrogate's offices on either side. All the buildings are brick and are two stories high. The court house section has a pyramidal roof supporting an octagonal belfry and domed roof. Both the Clerk's office and the Surrogate's office buildings are five bays wide with flat roof and low parapet. A frontispiece entrance surrounds the main entrance in the central bay of each building. Memorial Park lies to the west of the court house complex. This park is a flat, rectangular space, with

National Register of Historic Places Continuation Sheet Mays

Mays Landing HD, Hamilton Township, Atlantic County, NJ

Section	number	7	Page	13

trees, park benches, a fountain with a statue, curving walks, and a war memorial. (3 contributing buildings, 1 contributing site, 2 contributing objects)

The south side of this block has the weakest integrity in the district, but it also has two of its most interesting buildings. Commercial and government use of the buildings here has encouraged unsympathetic alterations to several buildings. One of the town's older houses has recently been moved out of this block to make space for a new government building. However, the one-story brick building at 18 East Main Street (NJHSI #0112-206) is an intact early twentieth-century small-town bank. It has a glazed terra cotta cornice with modillion brackets and a frontispiece entrance of the same material. This small building is only three bays wide and one story high and its side windows have their original steel security shutters. The rectangular one-story building with low pitch gable roof was built in the 1870s and was the William Moore law office (NJHSI #0112-209). It is the only surviving law office of this date in the district and is probably a rare survivor in the region. (7 contributing buildings)

200 and 300 Blocks East

The buildings in the 200 block are more widely scattered and include some prominent non-contributing buildings, as well as two of the most important contributors to the significance of the district. Non-contributing buildings include a modern school, a gas station, and a group of unstable buildings that may have been a motel. The William Moore, Jr. House (NJHSI #0112-156) on the north side of the block between Farragut and Linwood Avenues is an imposing three story house in the Italian Villa style. It has a flat roof, square belfry, and a broad veranda. On the same side of the street, No. 207 (NJHSI #0112-154) is a large early twentieth-century Queen Anne style house. The two houses at the extreme east end of the block, Nos. 305 (NJHSI #0112153) and 309 (NJHSI #0112-152), are both large two-and-a-half-story houses with gable roofs which date from the A plaque on the Wheaton House at 305 states that it was nineteenth century. There are also two large contributing outbuildings at this end of built in 1830. the block. (7 contributing buildings, 4 non-contributing buildings)

The American Hotel (NJHSI #0112-210), the large, three-story gable roofed building at 106 Main Street, dominates the south side of this block. The main entrance is in the center of the five-bay-wide facade which is crossed by a one-story porch. Stucco covers the exterior and a square belfry projects from the center of the roof. This building is individually listed on the National Register of Historic Places, and is now attached to the new public library behind it. Just east of the American Hotel are three houses (NJHSI #0112-213, 214,

National Register of Historic Places Continuation Sheet Mays

Mays Landing HD, Hamilton Township, Atlantic County, NJ

Section number ____7 Page ____14__

215); the first has a storefront addition, the second has a mansard roof in Second Empire style, and the third has a gable roof and wraparound porch. Spread out along the rest of the block are a modern non-contributing house, a house of the Foursquare type (NJHSI #0112-216), a concrete block one-story garage and commercial building, and a one-story house that originally was a store. (7 contributing buildings, 1 non-contributing building).

1 - 99 Block West

Much of the north side of this block is devoted to religious buildings. The Mays Landing Presbyterian Church (NJHSI #0112-159), built in 1841, stands at the busy corner of Main Street and Cape May Avenue. The facade of this brick building is laid in Flemish bond. A Doric portice with the pediment shelters the main entrance and two large flanking windows. The church is individually listed on the National Register. The Westcoat Free Burying Ground (NJHSI #0112-160) contains the oldest graves in the community and lies between the Presbyterian Church and the First United Methodist Church (NJHSI #0112-161). This church in the Gothic mode is an ell-shaped building with gable roof and a square tower rising to a pyramidal spire. The tower contains the main entrance to the church. All the windows are Gothic, and brackets with quatrefoil motif trim the eaves of Four more buildings on this side of the block include three houses, one of which has a substantial storefront addition, and a two-story store built in the late nineteenth century. 41 Main Street (NJHSI #0112-165) was originally Simon Hanthorn's store and has a low-pitch gable roof with its end facing the street. There is a storefront on the first floor of the facade and large nine-over-nine double-hung sash windows on the second. There non-contributing building at the (6 contributing buildings, rear. non-contributing building, 1 contributing site)

The south side of this block has two prominent non-contributing buildings near the intersection of Main Street and Cape May Avenue. These are a commercial building and a new bank. The rest of this side of the street is filled with a cluster of five commercial buildings (NJHSI #0112-196, 197, 198, 199, 200). The first is a two-story commercial building with a low-pitch gable roof which has its end to the street. The facade is five-bays-wide and has a porch across the second floor above a storefront with recessed entrance in the central bay. A small one-story building beside it has a substantial alteration on the front, but was originally a meat store. The next two buildings are both two-story and one has an intact early storefront on the first floor despite prominent porch alterations on the second floor. The other is a yellow brick building with flat roof and metal cornice at both the roof line and above the storefront. This building

National Register of Historic Places Continuation Sheet Mays

Mays Landing HD, Hamilton Township, Atlantic County, NJ

Section number _____7 Page ____15

dates from the 1920s and has had few alterations. The last building on the block is a large three-story hotel building at 44 West Main Street (NJHSI #0112-196). A one-story porch crosses the eight-bay-wide facade. All the windows are two-over-two double-hung wooden sash surrounded by wooden frames with moulded lintels. A recent restoration has removed modern siding and restored the building to its original late nineteenth century appearance. This block contains the best group of early commercial buildings in the district. (2 non-contributing buildings, 5 contributing buildings)

100 Block West

This block runs roughly between Hanthorn and Abbott Streets. On the south side of the street stands a large five bay wide, hip-roofed two-story house (NJHSI #0112-195) which dates from the mid-nineteenth century. Wood clapboards cover the exterior and a transom and sidelights surround the door in the central bay. Two other contributing houses on this side of the street are late nineteenth The larger one (NJHSI #0112-193) has a gable roof with a cross gable facing the street. A one-story modern house stands at the corner. Across the street two non-contributing buildings are a new telephone building and a restaurant. Two contributing houses include a two-and-a-half-story house (NJHSI #0112-166), which now has a large store addition in the front; it has Gothic windows in the attic. There is a non-contributing outbuilding at the rear of Beside it is 119 West Main Street, the T. Cain House (NJHSI #0112**-**167). built in the mid-nineteenth century. Ιt is two-and-a-half-story house with gable roof which has its ridgeline parallel to A one-story porch crosses the two-bay-wide facade. well-preserved example of a small vernacular house of this time and place. (5 contributing buildings, 4 non-contributing buildings).

200 Block West

There are only a few buildings within the short 200 block. On the north side of the street are two buildings which date from the late-nineteenth century and have intricate wooden trim. The large house at 207 (NJHSI #0112-168) has a gable roof broken by two cross gables facing the street. Sawn bargeboards, fish-scale shingles, and arched windows with hood-moulds trim the cross gables and end gables. A three-bay-wide porch crosses the facade. Chamfered posts with lacy brackets and a sawn balustrade trim the porch. The two-and-a-half-story building (NJHSI #0112-169) beside it has a storefront on the first floor and a second floor porch with chamfered posts, openwork brackets, and sawn balustrade. Next to it is a non-contributing building. Across the street is a large Gothic house

National Register of Historic Places Continuation Sheet

Mays Landing HD, Hamilton Township, Atlantic County, NJ

Section number _____ Page ____16__

(NJHSI #0112-192) similar to 207, but with less trim and with a wraparound porch, and a smaller two-and-a-half story house which has a gable roof with its end facing the street. (4 contributing buildings, 1 non-contributing building)

300 Block West

The long 300 block of West Main Street contains 21 primary buildings, two of which are key to the significance of the district, and only one of which is There are also four contributing outbuildings in the block. non-contributing. This block has a high degree of integrity and in a smaller town would probably qualify as an historic district on it own. The two key buildings are the Champion House at 306 Main Street (NJHSI #0112-190) and the Abbott House at 320 (NJHSI The former is a two-story, five-bay-wide house with Italianate features including a bracketed cornice. White wooden clapboards cover the exterior and the first floor windows are full length. Heavy Doric columns support the roof of a porch across the facade. The Abbott House, once the home of a local attorney, is a three-story house with mansard roof in the Second A square belfry rises above the roof, and there is a three-bay-wide porch across the front. A two-story porch crosses the east side. These two houses have a total of three contributing outbuildings. buildings on the south side of the street include ell-shaped houses with some Gothic features and Foursquare houses. There is a similar diversity on the north side of the block which also includes several older houses which have gable roofs with their ridgelines parallel to the street. At the east end of the street a very good example of an ell-shaped house (NJHSI #0112-180) with Gothic window and fancy porch trim stands beside a triangular shaped concrete block commercial building (NJHSI #0112-181). (24 contributing buildings, 1 non-contributing building)

MILL STREET

300 Block

This block of Mill Street (sometimes called Lenape Street) runs diagonally north from Main Street to Park Road which is one of the district boundaries. There are eight contributing houses in a variety of types and ages on the east side of the street. These include bungalows and two-and-a-half-story houses with gable roofs. All but one of the houses have porches, some of which are original. The porch at 326 Mill Street (NJHSI #0112-339) is either well-preserved or restored and has open scrolled brackets and a sawn balustrade. Two of the nine houses on the west side of the street are too new to be contributing. The others are in a

National Register of Historic Places Continuation Sheet Mays

Mays Landing HD, Hamilton Township, Atlantic County, NJ

Section number ____7 Page ___17

variety of sizes and styles. Nos. 345 (NJHSI #0112-374), 335 (NJHSI #0112-376), and 309 (NJHSI #0112-380) are ell-shaped houses with gable roofs which have one gable end facing the street. All have wraparound porches. Nos. 339 (NJHSI #0112-375) and 323 (NJHSI #0112-378) have gable roofs with their ridgelines parallel to the street. Two other houses have large cross gables facing the street and have been two-family houses since early in the twentieth century. (15 contributing buildings, 3 non-contributing buildings including one outbuilding)

400 Block

There are only two buildings in this short block near the Great Egg Harbor River. house on the west side οf the street is a shingle-covered two-and-a-half-story house with a gable roof (NJHSI #0112-373). street at the river's edge is a two-story house (NJHSI #0112-343) with hipped roof and wraparound porch. A spindle frieze and sawn balustrade trim the porch. This house, like several others in the district, has full length windows on the first floor. (2 contributing buildings)

500 Block

The former George Wood and Sons or Mays Landing Water Power Company cotton mill (NJHSI #0112-372) dominates this section of Mill Street. There are three brick buildings. The oldest is a three-story building with a square tower. Closer to mill street is a one-story building with low pitch gable roof. The gable end facing the street is nine bays wide and the openings have been enclosed with concrete. The third dates from the 1920s and is a three-story, five-bay-wide building in the commercial style. A square power plant also stands on the property beside the river. Across the street from the mill is a group of seven buildings, five of which were associated with the mill. The present Masonic Lodge (NJHSI #0112-344), a two-story building with a low pitch gable roof has a pediment facing the street and pilasters at the corners and on either side of the These features may be recent alterations for the building was originally the mill's company store. To the south of the Masonic Hall, three large houses (NJHSI #0112-345, 346, 347) (some with commercial alterations) have gable roofs and were probably two family houses for mill workers at one time. small house of a similar type and a modern non-contributing house complete this 506 Mill Street (NJHSI #0112-349) which is a slight distance from the others is now the Mays Landing Inn and is a key building in the district. Today this is a large six-bay-wide, two-and-a-half-story building with three gable-roofed dormers facing the street. Originally this was the house of the locally well-known Rape family and was expanded to become a a popular restaurant

National Register of Historic Places Continuation Sheet Mays 1

Mays Landing HD, Hamilton Township, Atlantic County, NJ

Section number	' <u> </u>	Page	18
----------------	------------	------	----

named The Lafayette Inn in the twentieth century. (9 contributing buildings, 1 non-contributing building, 1 contributing structure)

600 and 700 block

Six houses and a one-room school stand on the west side of the street here. The east side of the street is not included in the district. The school (NJHSI #0112-365) with its red clapboard siding, gable roof, and Gothic window dates from the early twentieth century and is one of the few still in use as a school. The houses in this block have a high degree of integrity. Four are ell-shaped houses with one end of their gable roofs facing the street. All have wraparound porches and Gothic windows in their gable peaks. The porches at 701 (NJHSI #0112-366) and 643 (NJHSI #0112-368) have their original open scrolled brackets and heavy turned posts. The other two houses on the block also have Gothic elements including steep cross gables facing the street. (7 contributing buildings)

800 and 900 block

This long block runs from Railroad Avenue to Harding Highway and only the houses on the west side of the street are within the district. They include seven late nineteenth century houses, Nos. 811 through 917. This group includes three houses with Gothic windows in their gable ends facing the street. 917 (NJHSI #0112-357) is slightly unusual because the edges of the rectangular A shed-roofed porch with heavy turned posts and open house are chamfered. brackets wraps around the front wing of this T-shaped house. Two of the houses in this group are three bays wide, two-and-a-half-stories high and have steep cross gables facing the street. The house at 803 (NJHSI #0112-364) and the three Dutch Colonial Revival houses (NJHSI #0112-254, 355, 356) at the south end of the block date from the early twentieth century and according to local sources were moved to their present location from Belcoville by the local mill owners. contributing buildings)

OAK STREET

This one block long street runs between Hanthorn and Hudson Streets. Here are five late nineteenth century houses with much original fabric and well-preserved trim. The wraparound porch on 125 Oak Street (NJHSI #0112-305) has lacy sawn brackets which meet to form shallow arches between heavy turned posts. No. 117 Oak Street (NJHSI #0112-306) is now painted in Victorian colors of grey, blue and red and has a steep cross gable containing a Gothic window. Doric columns

National Register of Historic Places Continuation Sheet Mays 1

Mays Landing HD, Hamilton Township, Atlantic County, NJ

Section number ____7 Page __19__

support the flat roof of its front porch. 204 Oak Street (NJHSI #0112-308) also has a cross gable on the facade and its porch has open scrolled brackets, a wood balustrade and a second cross gable in the porch roof. The porch of 212 Oak Street (NJHSI #0112-309) has a bracketed cornice, chamfered posts, and sawn balustrade. A bargeboard and sawn pendant trims the gable end of 220 (NJHSI #0112-310). The other two houses on the street are a bungaloid cottage and a small gable-roofed nineteenth century house on which the porch has been enclosed to form a room. The one non-contributing building on the block is a modern commercial building at the corner of Hanthorn Street. (7 contributing buildings, 1 non-contributing building)

OLD HARDING HIGHWAY

The district includes a short section of Old Harding Highway running west from Mill Street. The houses here have been associated with the cotton mill, and all but one are two-family houses. On the south side of the street 620 (NJHSI #0112-381) is a four-bay-wide house which has a gable roof with its end to the street. The other two-family houses have gable roofs with their ridgelines parallel to the street. The one single-family house is 700 (NJHSI #0112-383) which has a low hipped roof. A parking lot and one radically altered house are both non-contributing. (6 contributing buildings, 1 non-contributing building, 1 non-contributing site)

PARK PLACE

There are only two houses on this short street on the north side of Memorial Park. Both belong to the Methodist Church. The Parsonage at 13 Park Place (NJHSI #0112-220) is a three-bay-wide two-and-a-half-story house with low pitch gable roof covered with tin. Heavy Doric columns support the roof which crosses the facade. Beside it 9 Park Place (NJHSI #0112-219) is a small two-and-a-half-story house with a gable roof which has its end facing the street. A porch across the facade has stick style brackets. (2 contributing buildings)

PENNINGTON AVENUE

1 - 100 Block

This block of Pennington Avenue is between Main Street and the old railroad bed. The eight contributing houses on the west side of the street are in a variety of sizes and types. There are several houses which have gable roofs with their ridgelines parallel to the street. The one at 25 Pennington Avenue (NJHSI

National Register of Historic Places Continuation Sheet Mays

Mays Landing HD, Hamilton Township, Atlantic County, NJ

Section number _7 Page _____20

#0112-82) has a cross gable and its front porch has chamfered posts and lacy brackets. Some of the houses on the other side of the street have been moved to this location. The Frazer House (NJHSI #0112-207) which now stands near the old railroad bed, stood across from the County Court house until 1987. As late as 1906, the house at 28 Pennington Avenue (NJHSI #0112-87) was the only one on this side of the street. The large house (NJHSI #0112-88) just north of 28 has many early nineteenth century characteristics, but was moved here during the construction of the new Cape May Avenue. A brick bungalow (NJHSI #0112-89) with a hip roofed port-cochiere completes the block. (12 contributing buildings)

100 Block

This block is on the south side of the old railroad bed and is also lined with houses in a variety of styles and ages. 132 Pennington Avenue (NJHSI #0112-90) at the south end of the east side of the street is an excellent example of the vernacular ell-shaped house that appears throughout the district. Wood clapboards cover the exterior and a wraparound porch has heavy turned posts, open brackets, and a wood balustrade. Two other houses on the block were originally similar, but have lost more of their detail. Three bungalows on the block are of a later date and show how empty lots beside older houses were filled in during the early twentieth century. (12 contributing buildings)

SOMERS POINT - MAYS LANDING ROAD

This busy route follows the Egg Harbor River past Gaskill Park and continues to Somers Point. A small one-and-a-half story cottage (NJHSI #0112-66) with gable roof overlooks the river near the end of Pennington Street. Gaskill Park (NJHSI #0112-126) stands on filled land and a former railroad bed. It is a large open space with little formal landscaping. A gazebo, a memorial marker, and a small stone railroad structure stand in the park today. The Moore House (NJHSI #0112-1), now the Sugar Hill Inn, was built in 1846 by William Moore, manager of the Weymouth Iron Works. It is a large two-and-a-half-story house with gable roof and three gable roofed dormers. The symmetrical facade is five bays with the entrance in the central bay within a classical one-bay-wide entry porch. This is a key building in the district. Almost directly across the street from the Moore house is one non-contributing building and the earliest Methodist Parsonage (NJHSI #0112-64). This three-bay-wide one-room-deep house with gable roof appears to date from the early nineteenth century. Wooden clapboards cover the exterior and it has a one-story porch across the facade. The Colwell family gave this house to the church for use by circuit riding preachers. East of the Moore House are a non-contributing commercial building and two smaller wooden

National Register of Historic Places Continuation Sheet Mays 1

Mays Landing HD, Hamilton Township, Atlantic County, NJ

Section number ______ Page ________

houses (NJHSI #0112-2,3), one with a hipped roof and one with a gable roof. These houses form a portion of the eastern boundary of the district. (5 contributing buildings, 2 non-contributing buildings, 1 contributing site, 1 contributing structure, 1 non-contributing structure, 1 contributing object

TAYLOR AVENUE

1 - 99 block

Like Pennington Street, Taylor Avenue has a block on each side of the old railroad bed. The longer block on the north side has a long row of houses on its east side and no houses on the west side. All but one is contributing to the significance of the district. 14 Taylor Avenue (NJHSI #0112-69) at the north end of the block is a large wooden building with a gable roof and cross gables. A one-story porch wraps around the facade and part of the north side of the house. There is a one-story bay window at the side. There are three rectangular and ell-shaped houses with gable roofs with a gable end facing the street. 44 (NJHSI #0112-74) and 52 (NJHSI #0112-76) Taylor Avenue appear to be the oldest houses on These two small gable-roofed houses have their ridgelines parallel At the end of the street beside the old railroad bed is the to the street. railroad station (NJHSI #0112-77) which once served the West Jersey and Seashore Railroad passengers. This is a one-story brick building with hipped slate roof. (8 contributing buildings, 1 non-contributing building).

100 Block

Only two houses stand within the district on this block of Taylor Avenue. The house on the west side of the street (NJHSI #0112-68) is rectangular in shape and has a hipped roof. It is three bays wide and has a front porch. 104 Taylor Avenue (NJHSI #0112-67), across the street, is a two-and-a-half-story ell-shaped house with a gable roof and one-story porch at the junction of the ell. Heavy turned posts support the porch roof. Originally a rectangular shaped house, the ell is an early addition. (2 contributing buildings)

WEST JERSEY AVENUE

This one block long street just off Old Harding Highway is near the western boundary of the district. Three two-family houses (NJHSI #0112-387, 388, 389) that were associated with the cotton mill stand here. All are two-and-a-half-stories high with gable roofs and one story front porches. (3 contributing buildings)

National Register of Historic Places Continuation Sheet Mays 1

Mays Landing HD, Hamilton Township, Atlantic County, NJ

Section number ______ Page _________

SECOND STREET

1 - 99 Block West

This section of Second Street runs north of Main Street between Cape May Avenue and Hanthorn Street. The most prominent building here is a two-and-a-half-story frame building which is presently the building inspector's office (NJHSI #0112-234). The end of its gable roof faces the street and is filled with wood shingles. Originally the headquarters of the Hope Fire Company, the building has served as fire department and American Legion Hall. Beside it is a non-contributing modern cottage. Across the street are a cottage and a bungalow dating from the 1920s, and a one-story modern house. (3 contributing buildings, 2 non-contributing buildings.)

1-99 Block East

The two houses in this block (NJHSI #0112-235, 236), which are within the district, are both two-and-a-half-stories high, three-bays-wide and have gable roofs. On one the porch is enclosed. The other has a porch with heavy turned posts, sawn balustrade, open brackets, and a cross gable above the entrance. (2 contributing buildings)

300 Block East

This block between Mill and Hudson Streets does not connect with the other two blocks of Second Street. The two houses on the south side of the street are a hip-roofed cottage and a two-and-a-half-story gable-roofed house with a Gothic window in the gable end. On the north side of the street are three of the smaller vernacular two-story houses with gable roofs found throughout the district. The one at 311 Second Street (NJHSI #0112-230) seems virtually unchanged since it was built and has wood clapboard siding, two-over-two double-hung windows, one chimney, the entrance in the center of the facade, and a shed-roofed porch with spindle frieze, chamfered posts, and stick style brackets. There is also one bungalow and two two-and-a-half-story houses with Gothic elements. (8 contributing buildings)

National Register of Historic Places Continuation Sheet Mays Landing HD Ha

Mays Landing HD, Hamilton Township, Atlantic County, NJ

Section number ______ Page ____23___

THIRD STREET

100 Block

The one house on the south side of the street is a cottage with hipped roof. On the north side of the street is one Foursquare house on either side of which is a two-story house with gable roof. A plaque on 111 Third Street (NJHSI #0112-238C) gives it a date of 1845. Chamfered posts with sawn brackets support the hipped roof of the porch across the facade. The porch roof has a bracketed cornice. There are two non-contributing outbuildings on this side of the street. (4 contributing buildings, 2 non-contributing buildings)

National Register of Historic Places Continuation Sheet Mays I

Mays Landing HD, Hamilton Township, Atlantic County, NJ

Section number ___7 ___ Page __24___

NON CONTRIBUTING BUILDINGS-MAYS LANDING HISTORIC DISTRICT

Old Harding Highway at intersection with W. Jersey Ave. Large Utility Bldg.

653 Old Harding Highway - modern two-and-a-half-story house with garages below first floor level

926 Longwood - small modern 1-story house

610 Mill - modern 1-story house

347 Mill - two-story modern house

349 Mill - two-story modern house with garage, shed and flat roofs

SW Corner Third & Hudson - Church, brick with small square steeple and pyramidal roof - is later than period of significance

 ${\tt NE}$ corner Hudson & Main - modern one-story cinder block building with modern mansard-type roof on front

Restaurant between Hudson & Hanthorn on Main - one-story brick and T-111 siding, modern building with parking lot

NW corner Hanthorn & Main - Modern one-story masonry and wood building of New Jersey Bell

SW corner Hanthorn & Oak - new "colonial", one-story brick building

204 Acorn, - new one-story brick building with gable roof, bay window on front

20 W. Third St. - This is inventory #237 - 1 1/2-story 1940s house

24 W. Second St. - 1-story modern cottage

NE corner Farragut & Main - St. Vincent school - modern brick school

NW corner Linwood & Main - gas station

NE Corner Linwood & Main - small modern one-story office building

National Register of Historic Places Continuation Sheet Mays

Mays Landing HD, Hamilton Township, Atlantic County, NJ

Section number ____7 Page _25

Between 207 & 305 E. Main - long one-story building, probably a motel at one time, modern construction - structurally unsound and demolition is scheduled

130 Main St. - 1-story, low, gable roof house

East of old parsonage at intersection of Mays Landing-Somers Point Road and Main Street

Between Moore House & 510 - "The Good Guys" liquor store and bar, modern one story, flat roof and diagonal board finish

507 Atlantic Ave - $2 \frac{1}{2}$ story, part of original house may have dated from 1920s, but has new wood cladding, large addition on front and large wooden staircase on exterior.

505 Atlantic Ave - Two-story stucco and modern siding garage and apartment

New library on Farragut - new two-story stucco, large building behind the old American Hotel

19 Farragut - 1 1/2-story house, later than period of significance

3 and 5 Gaskill, two one-story modern houses

2 W. Main St - SW corner Cape May Ave & Main - CW's ice cream and sandwich shop, two-story, stucco and modern siding, commercial building.

SW Corner Taylor & Main - modern brick one-story Bank

120 W. Main - one-story house with gable roof

20 Abbott - modern one-and-a-half story house with gable roof

West Side of Abbott - South of 21 - modern two-story house

OMB Approval No. 1084-0018

United Statea Department of the Interior National Park Service

National Register of Historic Places Continuation Sheet Mays

Mays Landing HD, Hamilton Township, Atlantic County, NJ

Section number __8__ Page __2_

to load the lumber, cardwood and products of nearby iron furnaces that comprised the bulk of local shipment. It was also known for ship building, which flourished as a consequence of its location. Little of Mays Landing in this period, however, is reflected in the community today.

Local business interests provided the land for the court house and other government offices when Atlantic County was created in 1837. Largely made up of people from those same businesses, the Board of Freeholders first met on May 10, 1837 at the home of John Pennington in Mays Landing. Among the first members were Pennington's brother-in-law Lewis M. Walker, owner of Walker's Forge, and John Briggs, manager of the Weymouth Ironworks. Briggs worked for Samuel Richards, owner of the ironworks and a close friend of Walker's. Both Pennington and Richards offered land to the county for the new buildings; the Board accepted Richards' offer. Soon a court house, jail, and offices for the sheriff, clerk, and surrogate were constructed on the site. The 1840 court house, with its pyramidal roof and octagonal belfry stands between the clerk's office and the surrogate's office.

The now-vacant but intact jail dates from 1840 and is attributed to Thomas Ustick Walter (1804-1887), one of America's prominent mid-nineteenth century architects. In 1861, as architect for the federal government, Walters did the work for which he is most famous: the expansion of the U.S. Capitol and the completion of its present dome. Earlier in his career he designed Girard College in Philadelphia, one of the nation's most important Greek Revival buildings. Walter also designed several prisons, including Philadelphia's County Prison and Debtor's Prison. Although the small rectangular hip roofed brownstone jail in Mays Landing is not one of Walter's major works, it is the work of an important architect and attests to the importance of the county seat designation in the development of the town. The building served as a jail for about a century.

The designation of Mays Landing as the county seat brought hotels, law firms, and all the business of the court to the town. Mays Landing took on a political and commercial importance that it still retains. In order to profit from the influx of travelers, Samuel Richards built the American Hotel at the corner of Main Street and Farragut Avenue. As Josephine Di Stefano Kapus has written in The Proud American, the hotel was part of the Weymouth iron operation and was strategically located between the county court house and George Wheaton's

¹ Josephine Di Stefano Kapus, The Proud American, (Vineland, 1982) p.i-iii.

United States Department of the Interior National Park Service

National Register of Historic Places Continuation Sheet Mays I

Mays Landing HD, Hamilton Township, Atlantic County, NJ

Section number	88	Page	3
----------------	----	------	---

wharf. The hotel opened for business in 1840 with William Wescoat as the first operator. He called it Wescoat's Hotel or Mays Landing Hotel. Wescoat advertised the hotel as having an ideal site, excellent food, and fine accommodations. When it was built, the American Hotel was one of the largest buildings in Mays Landing, just as it is today. It almost immediately became a stop on the U.S. Mail stageline between Philadelphia and Great Egg Harbor.

Lewis Walker, an iron forge owner, became the county's first representative in the State Legislative Council. In 1841 he was commissioned a judge, and he subsequently served in the state senate from 1848 to 1850. The establishment of the county court soon brought lawyers to town. Several attorneys from various parts of New Jersey moved to Mays Landing, but it was not until Joseph E.P. Abbott was admitted to the bar in 1865 that a native of the town practiced law there. Abbott's house, built in Second Empire style, still stands at 320 West Main Street.

The population of Mays Landing grew after the town became the county seat, and in addition to new housing, the residents required new churches. In April 1841, local Presbyterians laid the cornerstone of the Mays Landing Presbyterian Church. This is the oldest church in town and has been in continuous use since its dedication on December 4, 1844. It is individually listed in the National Register of Historic Places and is historically significant for its association with Reverend Allen M. Brown. This well-known evangelist was pastor of the church from 1846-1854 and 1862-1872 and helped to establish many Presbyterian churches in New Jersey. Samuel Richards donated the land for the church. The land for the nearby parsonage at 100 Cape May Avenue and the cemetery on Cape May Avenue were gifts of Richards' son-in-law, Stephen Colwell.

The Methodists built a church in 1846 that burned in 1877 and was replaced by the present church. The circuit riders and ministers who first brought Methodism to Mays Landing used the house that still stands at the intersection of Mays Landing-Somers Point Road and Atlantic Avenue for their headquarters and

² Kapus. pp.i-iii.

³ Advertisement of 1841 reproduced in Boucher, Absegami Yesteryear. p. 24.

^{4 &}quot;Walker's Forge", unpublished manuscript prepared for Weymouth Park Investors, N.D., author unknown.

⁵ Hall, Daily Union History, p. 41

⁶ National Register Nomination for Mays Landing Presbyterian Church.

United States Department of the Interior National Park Service

National Register of Historic Places Continuation Sheet Mays I

Mays Landing HD, Hamilton Township, Atlantic County, NJ

Section number	88	Page	4
----------------	----	------	---

parsonage. The congregation built its present parsonage, the large white house on Park Place, in the 1870s. The Wescoat Free Burying Ground between the Presbyterian and Methodist churches contains many old graves, including that of Daniel Frazier, a Revolutionary War veteran who died in 1791. Richard Westcoat donated the land with the stipulation that it become a cemetery for people of all religious denominations.

The Census of 1850 does not differentiate residents of Mays Landing from those in other parts of Hamilton Township, but it does give some information about township residents known to have lived in Mays Landing. The Iszard family operated a forge in Mays Landing; later, members of that family became farmers, merchants, county clerks, and large landholders in Mays Landing. Ambrose Pancoast was a wealthy farmer in 1850; John Pennington and Daniel Frazier were seamen. Farmer Hosea Joslin, physician Thomas Gill, and merchant Elisha E. Hudson were other Mays Landing residents in 1850.

One of the foremost early figures of Mays Landing was William Moore. 1846 while the nearby Weymouth Furnace was still in operation, he became its manager. However, the southern New Jersey iron business did not last long once the availability of anthracite coal in Pennsylvania led to the development of competitive new forges there. As the local iron business came to a halt, the Richards family heirs had little need of their holdings such as the American Hotel, which had really been an extension of the iron business. enterprising individual whose net worth had increased from \$1,000 to \$25,000 between 1850 and 1860, bought the hotel in 1864. By 1870 his estate was worth In order to appreciate how wealthy Moore was, one must consider that the average person earned less than \$300 a year. Conservatively speaking, Moore was a multi-millionaire by today's standards. His home, now the Sugar Hill Inn, was a two-and-a-half-story building with elaborate trim and an iron fence It stood in sharp contrast to the small twoaround a generously sized lot. and-three-bay-wide houses on tiny lots scattered through Mays Landing. promience was further cemented by politics. Moore, a Republican, served two terms as a Congressman from 1867 to 1871, then returned home, serving as a State Senator from 1872 to 1874.

⁷ Manuscript Census 1850, 1860, 1870, 1880.

⁸ Kapus, p.5.

OMB Approval No. 1024-0018

United States Department of the Interior National Park Service

National Register of Historic Places Continuation Sheet

Mays Landing HD, Hamilton Township, Atlantic County, NJ

.	_	^	_	_
Section	number	ŏ	Page	5

Congressman Moore's son, William Jr., shared his father's prominence. He became an attorney and lived after 1870 in the large Italian Villa style house on the north side of Main Street near Farragut Avenue. Moore's law office, constructed in 1872, still stands at 44 West Main Street and is the town's only example of a nineteenth-century building used exclusively as an office. It is also one of very few New Jersey examples of a nineteenth-century building type almost exclusive to rural county seats: the one-room lawyer's office.

In the 1850s, the railroad era in Mays Landing began. The first railroad came to Atlantic County in 1854, taking tourists to the new resort of Atlantic City. Mays Landing was not on that route, but a spur line from Mays Landing to the line at Egg Harbor City was soon developed. This short line lasted only for about twenty years, but in 1880 the railroad came to Mays Landing in earnest. The Newfield branch of the West Jersey and Atlantic Railroad Company was completed through Mays Landing that year. The line eventually merged into the West Jersey and Seashore Railroad and continued to operate until the mid-twentieth century. Although the railroad no longer serves Mays Landing, one small station of the West Jersey Line remains at the foot of Taylor Avenue. It actually dates from after the time when the Pennsylvania Railroad took over the line and in 1929 agreed to close its grade crossings in Mays Landing. The railroad station was part of a project that included a new railroad bridge over Route 50.

According to the census of 1860, Hamilton Township had a total population of 1,945. Although more maritime tradesmen were listed in the census than were farmers, the sailors and seamen included many young men who were not heads of families and did not own property. In contrast, the farmers were nearly all heads of families and on average were much wealthier than those involved in the maritime trades. Those listed as farmers included such well-known local names as Joseph B. Walker, Henry Steelman, the Campbell family, James Steelman, John Abbott, and Hosea Joslin. A large number of residents were laborers, but there were also several innkeepers, teamsters, stage drivers, teachers, ministers, and merchants, as well as the county clerk, surrogate, jailer, and doctor, as might be expected in a small community.

⁹ Andrew. Railroading in Atlantic County. p. 124

^{10 1860} manuscript census on microfilm at Hagley Museum Library and compilation of census returns by Donna Lynne Corson.

OMB Approval No. 1024-0018

United States Department of the Interior National Park Service

National Register of Historic Places Continuation Sheet

Mays Landing HD, Hamilton Township, Atlantic County, NJ

Section number	8	Page	6
----------------	---	------	---

With a railroad link in place, cotton milling was begun in Mays Landing in 1865, and it continued to be the economic mainstay of the town for over eighty years. The Mays Landing Water Power Company cotton mill at the corner of Mill Street and Harding Highway joined the county government as a powerful force in the community. The oldest remaining building from that mill complex appears to be the three-story rectangular one in the center of the present Wheaton Industries complex. The exterior is of brick laid in plain bond with tie bolts showing. The mill and the modest company-owned houses in which the workers lived still stand. Many workers lived in houses that were constructed by the company in the blocks adjacent to the mill or on the north side of the Great Egg Harbor River. The company also moved houses into Mays Landing in the 1920s. The group of one-and-a-half-story houses on Longwood Avenue are workers' houses that originally stood in nearby Belcoville.

The mill was owned by R.D. Wood, a Philadelphia businessman who also owned a cotton mill in Millville. When the mill opened it immediately became the town's largest employer, giving work to roughly a quarter of the town's residents. In 1880, it employed 42 men, 57 women, and 29 children, more people than were employed in any other single profession or business in Mays Landing. There were still some farmers and sea captains in Mays Landing at the time, but there were also many young people, not heads of families, at work in the mill. In this respect, Mays Landing was like many larger industrial cities. As the nineteenth century advanced, the number of farmers fell and the number of industrial workers, including women and children, steadily increased. By the late 1880s, the plant employed over 200 men, women, and children, a figure that rose to approximately 300 throughout the 1890s. By the late 1930s about 25 percent of the town's workforce still worked there.

In addition to living in company-constructed housing, the workers bought many of their necessities at the company store (now a Masonic Lodge) and coalyard. Their electricity, which was shut off at a specified hour each evening, was provided by the company's powerhouse, built in 1920. When the power to the homes was shut down the electricity generated was sold to the Atlantic City

¹¹ Bureau of the Census. 1880 Census of Manufactures. p. 288.

¹² Manuscript Census 1880 and compilation of census at Atlantic County Historical Society.

OMB Approval No. 1024-0018

United States Department of the Interior National Park Service

National Register of Historic Places Continuation Sheet

Mays Landing HD, Hamilton Township, Atlantic County, NJ

Section number 8 Page 7

Electric Company. 13 It is not difficult to imagine the degree of control over labor that this system gave to the company, especially in an era when the balance of power between labor and capital decidedly favored capital.

The system did provide inexpensive, well-maintained housing and a measure of security in times when work was slow. William Hoover, who lived through the Depression in Mays Landing, explained how the factory kept the workforce afloat:

People could charge at the [company] store on charge accounts that would be taken out of their pay from the cotton mill. They were allowed books, four or five dollar books. That's what they were allowed for the week and they had to make them last until the following week when payday came around. There were no other jobs in Mays Landing for them to work at except the cotton mill. They depended upon the cotton mill for everything, and the [company] store.

Despite the apparent advantages of the system, many found it despotic. The worker could not only be fired, he could also be evicted from his home. Debts that he owed after buying merchandise on credit could be called in at any time. The system also prevented the workers from accumulating capital in the form of home equity. It is hardly surprising that the New Jersey legislature abolished these arrangements by law shortly after World War I.. It is perhaps more surprising that there was little evidence of labor unrest until World War II.

In the late nineteenth and early-twentieth centuries, the cotton mill attracted eastern European immigrants to join its workforce. Poles, Czechs, Hungarians, and Italians came to work in Mays Landing. They organized the St. Vincent de Paul Roman Catholic Church, and Bishop McFaul dedicated the present house of worship on Cape May Avenue on June 28, 1908. Until that time, the nearest Catholic church had been in Egg Harbor City, on account of its large German population.

Report of the Inspector of Factories. The Students of Oakcrest High School. "In their own words: An Oral History of Mays Landing". An unpublished manuscript in the Atlantic County Library. p.12-I3 (1980)

¹⁴ Students of Oakcrest High School. "Rhonda Martin Interviewing William Hoover." p.23.

¹⁵ South Jersey Magazine. (Fall, 1982) "Stories of Mays Landing". p.7.

OMB Approval No. 1024-0018

United Statea Department of the Interior National Park Service

National Register of Historic Places Continuation Sheet

Mays Landing HD, Hamilton Township, Atlantic County, NJ

Section number 8 Page 8

During the same years, construction of houses and commercial buildings continued in the area bounded by Main Street, Mill Street, and Cape May Avenue. The Coleman Mansion, a large hotel, started operation at 44 Main Street near the turn of the century. George Jackson, a brickyard owner, bought this hotel about 1903 and renamed it the Jackson House. In its history, it has had several names, including the Madison Hotel, the Homestead, and the Central Hotel. An important landmark in town, the hotel operated for many years and undoubtedly accommodated some of the people who came to Mays Landing for the business of the court.

A growing population required additional services, and a brief spurt of public building occurred just after the turn of the century. Two schools, a waterworks, Hamilton Township Hall, and a new sheriff's residence date from that time and are all still in use. The town built the J. Harold Duberson School on Farragut Street in 1928, after the State Board of Education complained that the schools of Mays Landing were so grossly inadequate as to be endangering the future welfare of the students attending them. The school is an example of the Neo-Classical Revival style very popular for schools at the time. In the 1920s, Mays Landing also built a red, one-room schoolhouse which is still in use today on Mill Street.

Near the turn of the century, the town set aside public land which is today Memorial Park adjacent to the court house complex. Local philanthropist, John W. Underhill, who for many years was the town's only black resident, left his estate to Hamilton Township in 1925, since he had no heirs. Part of his bequest funded a fountain, trees, walks, and other improvements to the park. The park is a pleasant open space in the center of town and now includes park benches, trees, and war memorials. Atlantic County purchased land along the Great Egg Harbor River for public use in 1928. Eventually the county created Gaskill Park, named for an early Mays Landing shipbuilder. By partially filling in the river, the county government has created a place for people to enjoy the waterfront.

The architecture of Mays Landing exhibits two characteristic features of the community: the lateness of its major economic developments, and the conservatism with which they were expressed. The more-or-less Federal-style design of the court house probably represents one of the last times that style was employed in an important public building in New Jersey. The arrival of the railroad in the 1850s took place two decades after railroads came to advantageously located towns

¹⁶ Sanborn atlases, 1906, 1931.

National Register of Historic Places Continuation Sheet Mays 1

Mays Landing HD, Hamilton Township, Atlantic County, NJ

Section	number	8	Page	9
Georion	HAHHDA		raye	

and cities of the New Jersey corridor. The opening of the cotton mill by a waterpower company in the 1860s repeated the experiences of Trenton and New Brunswick in the 1830s. The town's nineteenth-century hotels show little, if any, architectural evolution from high quality taverns of the late eighteenth century. The domestic commercial, and ecclesiastical architecture of Mays Landing exhibits local preferences for established styles over new ones, as in the continued use of the Italian Villa and Gothic Revival styles after the Civil War. The general absence in the town of architect-designed buildings is consistent with this conservatism.

Government buildings form Mays Landing's most conspicuous architecture. The county court house and adjacent jail constituted the necessary beginnings for the county seat. Both have been enlarged and altered as their improvement became necessary to a growing Atlantic County. The Sheriff's house is an unusual feature, and one that suggests both the power and prestige of the sheriff's office in New Jersey generally and in Atlantic County in particular. The largest houses in town belonged to people whose activities centered around the county government. This feature is perhaps best exemplified by the Abbott House on Main Street, a local landmark in the Second Empire Style, and the home of the town's first native-born attorney. At the time of its construction in the 1870's the house probably created an even stronger impression on Main Street than it does today. William Moore Jr.'s law office is another building that contributes to the town's identity as a county seat.

Mays Landing's other public buildings, which include schools, a town hall, and a waterworks, are in various styles, but most incorporate the classical elements deemed appropriate to public architecture in the late nineteenth and twentieth centuries. Other non-domestic buildings in the district include hotels, stores, and an industrial complex. Three small churches are in different The Presbyterians chose the Neo-Classical in 1841, the Methodists selected Gothic in the 1880s, and the Catholics built their church in the early twentieth century in a mix of styles. The American Hotel and the Rape House, which later became a hotel, are simple gable roofed buildings typical of the first half of the nineteenth century. The Coleman Mansion/Jackson House which dates from later in the nineteenth century has the large rectangular shape and spacious porch typical of hotels of its time. The Mays Landing Water Power Company is a large brick industrial complex that has expanded from a typical 1860s factory. It now includes larger brick buildings incorporating clerestories and other features of the later nineteenth century and a commercial style building of the twentieth century.

National Register of Historic Places Continuation Sheet Mays 1

Mays Landing HD, Hamilton Township, Atlantic County, NJ

Section number 8 Page 10

Many of the smaller houses in the district are not in any particular style, but are vernacular houses displaying some elements of the styles that were popular at the time they were built. Thus, simple ell-shaped houses or two story cottages may have Stick style or Italianate trim, or occasionally no trim at all. Most of the houses are undoubtedly the products of local builders who decked some of the houses with their own variations of "gingerbread" trim. Elements of the Stick and Eastlake styles appear individually and in combination in the porch trim of many houses. Although an architect's design in the Stick style would typically be a very tall house with verandas, carved bargeboards, and porch posts with open brackets, local Mays Landing carpenters freely combined these elements with the Eastlake style.

Few residents of Mays Landing could afford to emulate the owners of large Second Empire or Italian Villa style houses, but they did select the popular styles of their day. Although there are no high style Gothic Revival buildings in the district, many houses, large and small, are embellished with steep pointed cross gables, and windows with pointed arches. These versions of the Gothic style remained in favor in Mays Landing through the last half of the nineteenth century.

The bungalow appeared as frequently in Mays Landing as it did throughout the rest of the United States in the 1920s and 1930s. When the population in Mays Landing grew, bungalows filled lots between older houses. The large wooden bungalow on Acorn Street is an outstanding example of the style. Early twentieth century cottages, simple one-story houses with gable roofs that have their ends toward the street, are also numerous in Mays Landing.

A number of buildings in the district have been moved. Owners of the cotton mill brought houses to Mays Landing from Belcoville, a nearby town. Other buildings, including some on Pennington Street, were moved from the path of the new section of Cape May Avenue. Nearly all were moved during the period of significance, and because of their close ties to the mill or the development of the town, are considered to be a part of the historic fabric of the district. The Frazier house which was moved just recently was the home of a locally important person.

Heavy traffic on Main Street, Cape May Avenue, and Somers Point-Mays Landing Boulevard are a threat to the district. Escalating real estate prices which encourage the sale of property for development, and the need for the county government to expand are also threats. At present, strip development and new housing developments have been kept out of the Mays Landing Historic District.

National Register of Historic Places Continuation Sheet

Mays Landing HD, Hamilton Township, Atlantic County, NJ

Section number 8 Page 11

The high percentage of old buildings, and the fact that the town's main historic landmarks—the court house, hotels, churches, and cemeteries—cluster here. distinguishes it from its surroundings. The district contains the largest concentration of buildings that reflect the history of Mays Landing. The area outside the district contains mostly newer buildings. The Mays Landing Historic District contains the tangible evidence of the town's status as a county seat and its historical experience as a mill town.

National Register of Historic Places Continuation Sheet

Mays Landing HD, Hamilton Township, Atlantic County, NJ

Section number ____9 Page ___2

BIBLIOGRAPHY

Bassett, William B.; Poppeliers, John. Es. <u>Historic American Buildings Survey of</u> New Jersey. Newark: The New Jersey Historical Society, 1977.

Beck, Henry Charlton. <u>Jersey Genesis</u>. New Brunswick: Rutgers University Press 1983 - reprint of 1945 edition.

Boucher, Jack E. Absegami Yesteryear. Atlantic County Historical Society, 1963.

Boyer, Charles S. <u>Old Inns and Taverns In West Jersey</u>. Camden: Camden County Historical Society, 1962.

Business Review of the Counties of Burlington, Atlantic and Gloucester, New Jersey. Philadelphia: Pennsylvania Publishing Co., 1891.

Cain, Olive B. "The History of Mays Landing and Vicinity" unpublished manuscript.

Corson, Donna Lynne. <u>United States Census Returns</u>, Atlantic County, Compiled in 1978 from U.S. Census Records of 1860.

Ewing, Sarah W.R.. "Mays Landing Shipping." <u>Atlantic County Historical Society</u> Yearbook. (October 1971).

Hall, John F. The Daily Union History of Atlantic City and County. Atlantic City: Daily Union Printing Company, 1900.

Heston, Alfred M. South Jersey, A History. New York: Lewis Historical Publishing Company, 1924.

Absegammi Annals of Eyren Haven and Atlantic City. Camden: Sinnickson, Chew & Sons, 1904.

______. <u>Jersey Waggon Jaunts</u>. Atlantic County Historical Society, 1926.

"History First Methodist Church." unpublished manuscript in Atlantic County Historical Society file on Methodist churches.

Industrial Land Development Company prospectus. Reprint for Township of Hamilton Bicentennial Committee in 1975, by Historical Documents Publishing Company of Vineland, New Jersey. Originally published New York: The Moss Engraving Company, 1891.

National Register of Historic Places Continuation Sheet

Mays Landing HD, Hamilton Township Atlantic County, NJ

Section number	9	Page	3
----------------	---	------	---

Kapus, Josephine Di Stefano. The Proud American. Vineland 1982.

Kobbe, Gustav. The New Jersey Coast and Pines. Shore Hills: Gustav Kobbe, 1889.

Koedel, R. Craig. "Following the Water, The Shellfish Industry in South Jersey" Atlantic County Historical Society Yearbook 10, 2 (October 1985).

America, 1979. South Jersey Heritage. New York: The University Press of

"Shipbuilding: An Early Shore Industry" Atlantic County Historical Society Yearbook 10, 3 (1986): 102.

Mays Landing 250th Anniversary. Mays Landing: 1960.

McMahon, William. <u>South Jersey Towns, History and Legend</u>. New Brunswick: Rutgers University Press, 1973.

Mounier, R. Alan. "Survey of Cultural Resources of the Historic Era In the Watershed of the Great Egg Harbor and Tuckahoe Rivers." Prepared for Office of Green Acres, State of New Jersey, 1982.

National Register Nominations for Presbyterian Church, American Hotel, Schooner Weymouth, and Daniel Frazer House.

"Shipbuilding" unpublished manuscript, no author, no date in shipbuilding file at Atlantic County Historical Society.

South Jersey Magazine. Spring, 1982, Fall, 1981, Winter, 1982, Fall 1982 - articles by Dr. Ralph K. Turp.

Steelman, Frederick. "Atlantic County Roads." Atlantic County Historical Society Yearbook 10, 2 (October 1985).

"Tombstone Inscriptions of Mays Landing Cemeteries" unpublished manuscript at Atlantic County Historical Society.

"Walker's Forge." unpublished manuscript prepared for Weymouth Park Investors, n.d., no author.

National Register of Historic Places Continuation Sheet

Mays Landing HD, Hamilton Township, Atlantic County, NJ

Section number _	9	Page	4
------------------	---	------	---

Willis, Laura Lavinia Thomas; Balliett, Mrs. L. Dow; and Fish, Mrs. M.R.M. eds. Early History of Atlantic County, NJ. Atlantic County Historical Society, 1915

Wilson, Harold F. <u>The Jersey Shore</u>. New York: Lewis Historical Publishing Company, 1953.

Wilson, Budd. "Cultural Resources Inventory Hamilton Township." Prepared for the Environmental Advisory Commission, 1977. Unpublished manuscript.

. "Gaskill Park Historical Report" unpublished manuscript, 1983.

Beers Map of Atlantic County, 1872.

Beers Atlas of New Jersey, 1872.

Daniel B. Frazer Co. Map of Dry Run, Babcock's Creek, etc., 1908.

Mays Landing Survey of 1886 for C.R. Colwell.

Mays Landing Water Power Company Plan No. 1. 1938.

Saul North Tract. 1925.

Reproduction made in 1959 of "Earliest map located to date of the present Mays Landing."

Rose, T.F. and Woolman, H.C. <u>Historical and Biographical Atlas of the New Jersey</u> Coast. Philadelphia: Woolman & Rose, 1879.

Sanborn Insurance Atlas, 1906.

Sanborn Insurance Atlas, 1931.

Scull, Kenneth. Xerox of map drawn to show location of shipyards and homes, drawn in 1956.

Villa Sites belonging to Jas. J. Brogan (Acorn Terrace). 1926.

National Register of Historic Piaces Continuation Sheet

Mays Landing HD. Hamilton Township, Atlantic County, NJ

Section number $\underline{9}$ Page $\underline{5}$

OTHER SOURCES

Manuscript Census records for Hamilton Township 1830, 1840, 1850, 1860, 1870, 1880 microfilm at New Jersey State Library, Trenton, NJ.

Miscellaneous newspaper clippings, some undated in files of Atlantic County Historical Society, Atlantic City.

Papers, clipping, notes and other materials received from the Hamilton Township Historical Commission.

Atlantic County Deed Records in County Clerk's Office, Mays Landing.

Pictorial and scrapbook collections at Atlantic County Historical Society.

Vertical files and other miscellaneous papers at Atlantic County Library in Mays Landing.

National Register of Historic Places Continuation Sheet

Mays Landing HD, Hamilton Township, Atlantic County, NJ

Section number 10 Page 2

Verbal Boundary Description.

As shown on the accompanying map, the boundaries of the Mays Landing Historic District are as follows: Starting at the north curbline of Atlantic Avenue at the eastern boundary of 525 Atlantic Avenue the boundary follows the west and north boundaries of that lot and continues in a westerly direction along the rear boundary lines of the properties along Atlantic Avenue and East Main Street until it reaches the rear property lines of the properties along the east side of It then continues in a northerly direction along the rear property lines of those properties, crossing East Second Street, and continuing in a northerly direction to the south curb line of East Third Street, then along the south curb line of East Third Street in a westerly direction to the east curb line of Farragut Avenue. It continues in a southerly direction along the east curb line of Farragut Avenue to a point just north of the Sheriff's House at the border of the adjacent parking lot, then crosses Farragut Street and continues in a westerly direction along the border of the parking lot, then in a northerly direction to the south curb line of East Second Street. Thence it continues in a westerly direction along the south curb line of East Second Street to a point opposite the east property line of 15 East Second Street, then crosses East Second Street in a northerly direction and continues along the east boundary line of 15 East Second Street to its rear property line. From that point it continues in a westerly direction along the rear property lines of the houses on the north side of East Second Street, until it intersects with the rear property lines of the houses on the east side of Cape May Avenue, then turns in a northerly direction along those property lines until it reaches the north property line of 214 Cape May Avenue. It then follows in a westerly direction the north property line of 214 Cape May Avenue, crossing that street to its west curb line, then continuing north along the west curb line to its intersection with the south curb line of West Third Street. Thence it continues west along the said south curb line to a point opposite the rear property line of 308 Hanthorn Street, then turns in a northerly direction and continues along the rear of the properties the east side of Hanthorn Street to the north property line of 406 Hanthorn Street. turns westerly and continues along the said line to the curb line on the east side of Hanthorn Street, then turns again in a southerly direction and follows the east curb line of Hanthorn Street to a point opposite the north boundary of It than continues in a westerly direction along the north 317 Hanthorn Street. property line of 317 Hanthorn Street to the south curb line of Mill Street, then turns in a southerly direction to follow the west property line of 119 West Third Street, then crossing West Third Street, and following the west property line of 114 West Third Street to the rear property line of the lots on the north side of Oak Street. At that point, the boundary then follows a westerly direction along

National Register of Historic Places Continuation Sheet

Mays Landing HD, Hamilton Township, Atlantic County, NJ

Section number ______ Page ____3

the said rear lot lines to and across Oak Street to its south curb line, then along the south curb line in a northwesterly direction across Mill Street and along the south curb line of Park Road to the rear property line of 309 Mill Then, the boundary continues along a line fifty (50) feet behind the houses on the northwest side of Mill Street to the north side of the Great Egg It then continues westerly along the north bank of the Great Egg Harbor River to the dam which crosses it, then along the dam top to the south side of the Great Egg Harbor River and along the shore of Lake Lenape to the rear property line of 655 Old Harding Highway. The boundary then continues in a westerly direction along this rear property line to its west property line, then in a southerly direction along the west property line of 655 Old Harding Highway, crossing Old Harding Highway to its south curb line, and then in a westerly direction from, the south curb line to the west property line of 708 Old Harding Highway, then southerly along the west property line of 708 Old Harding Highway and around its rear property line to the rear property line of the houses on the west side of West Jersey Avenue. From that point, it continues southerly along the said rear property lines to the south property line of 633 South Jersey Avenue, then turns in an easterly direction along the south property line of 633 West Jersey Avenue to the west curb line of West Jersey Avenue. It then continues northerly along that curb line to a point opposite the south property line of 607 West Jersey Avenue, then easterly along the rear property lines of the houses on the south side of Old Harding Avenue to the rear property lines of the houses on the west side of Mill Street. Thence it continues southerly along the rear property lines on the west side of Mill Street to an intersection with Longwood Avenue, thence southerly along the west curb line of Longwood Avenue to the north property line of 815 Longwood Avenue, thence westerly along that north property line its rear property line. From that point, it follows the rear lot lines on the west side of Longwood Avenue to the south property line of 909 Longwood Avenue, then turns easterly to follow the south line of 909 Longwood Avenue, then continues southerly along the west curb line of Longwood Avenue to a point opposite the south property line of 932 Longwood Avenue. Thence it continues easterly along that property line to the rear property lines of the lots on the west side of Mill Street, thence southerly along the said rear property lines to The boundary there continues easterly the north curb line on Harding Highway. along the said north curb line to the west curb line of Mill Street, then northeasterly along that west curb line to the north property line of 643 Mill Street, thence easterly across Mill Street and extending to the rear property line of 506 Mill Street. It thence continues northerly along the rear property lines on the east side of Mill Street, crossing the Great Egg Harbor River to its north bank; thence southeasterly along the said bank to a point on the north side of the abandoned railroad track; thence easterly following the north side of the

National Register of Historic Places Continuation Sheet

Mays Landing HD, Hamilton Township, Atlantic County, NJ

Section number 10 Page 4

railroad track to the rear property line of 103 Taylor Avenue. From that point, it continues southerly along said rear property line of 103 to the south property line, thence easterly along that property line and crossing Taylor Avenue to its east curb line; thence southerly and easterly along the said east curb line, crossing Harding Highway and then following the north curb line of the Somers Point-Mays Landing Boulevard to a point opposite its intersection with the shore of the Great Egg Harbor River. It thence follows the shoreline to the rear property line of the Moore House (now called Sugar Hill Inn), and along the rear property line of that property and adjacent properties to the west boundary of No. 510 Somers Point-Mays Landing Boulevard, northerly along that property line and across Somers Point-Mays Landing Boulevard to the rear property line of 522 Atlantic Avenue. From that point it continues easterly along that property line to the east property line of 522 Atlantic Avenue, then northerly across Atlantic Avenue to its north curb line, thence easterly along the said north curb line to the place of beginning.

National Register of Historic Places Continuation Sheet

Mays Landing HD, Hamilton Township, Atlantic County, NJ

Section	number	P	Page	1
			i age	

INDEX TO PHOTOGRAPHS

Street or Bldg. Name	<u>St.#</u>	Photo#
Acorn Terrace		62
Cape May Avenue	100	18
Cape May Avenue @ Second		19
County Court House		35
Duberson School	15	8
East Second Street	15	58
Farragut		10
Farragut Avenue		5
Frazer House		11
Hanthorn Street	217	65
Hanthorn Street	317	64
Harbor Scene & Gaskill Park		4
Hudson Street	12	66
Hudson Street	12	67 41
Longwood Avenue Main Street		23
Main Street		30
Main Street	44	31
Main Street	44	31 37
Main Street	106	38
Main Street	213	24
Main Street	300	29
Main Street	305	39
Main Street	306	25
Main Street	309	40
Main Street	320	26
Main Street	320	27
Main Street	321	28
Main Street	353	22
Main Street & Cape May Avenue		34
Mason's Lodge		47
Memorial Park		21
Methodist Church		32
Methodist Parsonage		3
Mill complex		46
Mill complex		49
Mill Street		44
Mill Street		51
Mill Street	304	52
Mill Street	309	50
Mill Street	326	53
Mill Street	506	45

National Register of Historic Places Continuation Sheet

Mays Landing HD, Hamilton Township, Atlantic County, NJ

Section	number	P	Page	2
Section	Hamber		i age	

INDEX TO PHOTOGRAPHS

Street or Bldg. Name	<u>St.#</u>	Photo#
Mill Street	917	42
Mill Street & Main Street		48
Mill Street (school bldg.)		43
Moore House		2
Moore, William hse.		36
Oak Street		54
Oak Street	117	56
Oak Street	125	55
Old Jail		7
Park Place	13	20
Pennington Avenue		12
Pennington Avenue	25	14
Pennington Avenue	28	13
Pennington Avenue	132	16
Pennington Avenue	133	15
Presbyterian Cemetery		17
Presbyterian Church		33
Second Street		60
Second Street	202	63
Second Street	311	59
Sheriff's House	•	6
Streetscape		1
Taylor Avenue		70
Taylor Avenue		71
Taylor Avenue	14	68
Taylor Avenue	44	69
Third Street	115	61
Waterworks		9
West Second Street	15	57

	Mays Landing HD, Hamilton Townshi Atlantic County, NJ_	DOROTHY! MAYS LANDING QUAD QUAD
		MAIN ST ATLANTIC AVE
JERSEY HERITAGE		MEYMOUTH ROAD THE MAP OF THE MAP
NEW JERSEY DEPARTMENT OF ENVIRONME (PROTECTION, OFFICE OF NEW JERSEY HERITAGE CN 402, TRENTON, NEW JERSEY 08625 (609) 292 · 2028	and a half stories with a gable ro	a three bay wide porch. Grey
VIRONMI	ORIGINAL USE: Residence CONDITION: Poor	CURRENT USE: Residence INTEGRITY: Fair
NEW JERSEY DEPARTMENT OF EN CN 402, TRI	to be one of the two 2 story build in this location on the 1931 Sanbo	72 Atlas as the house of E. Kendall. all who in 1880 was a laborer who en.
_	NATIONAL REGISTER ELIGIBILITY	
	☑ Meets NR Criteria 2s: ☐ Object ☐ Site ☐ Structure	
		mination Filed — Date
i	_	J.E Date
	ERSEY DEPARTMENT OF ENVIRONMENTAL PROTECTION	SURVEY HAMILTON TOWNSHIP 0112
ULLILE		
	E OF NEW JERSEY HERITAGE	DATE 1/87

INVENTORY #

NEG. FILE # 002-11

0112-32

DPF-1858 5/84

PHOTO

Mays Landing HD, Hamilton Township, Atlantic County, NJ

DPF-185B 5/84	РНОТО	INVENTORY # 0112-33
5/64	Mays Landing HD, Hamilton Town Atlantic County, NJ	ship, NEG. FILE # 002-12 MAP DORUTHY! MAYS LANDING QUAD QUAD
		MAP B'
GE		WEYMOUTH THE MAPA
ERSEY HERITA		RT 40 MAP D
PROTECTION, OFFICE OF NEW JERSEY HERITAGE 7 JERSEY 08625 (609) 292 - 2028	gable roof with its end facing the an arch topped window. The facate windows that remain are two over porch with hip roof crosses the factorial scrolled brackets support the rocement blocks. A two story shed this a two family house. The ext	This two and a half story house has a ne street. Within the pediment there is de is three bays wide and the original two double hung wood sash. A one story facade. Chamfered posts topped by of. The balustrade has been replaced by roofed addition on the south side makes terior is covered with white asbestos is with molded lintels and the porch are
VIRONME NTON, NEV	ORIGINAL USE: Residence CONDITION: Good	CURRENT USE: Residence INTEGRITY: Fair
NEW JERSEY DEPARTMENT OF ENVIRONME (CN 402, TRENTON, NEW	SIGNIFICANCE: This house probabl it has a large addition on the si brackets. This is probably the o	y dates from the 1880s, and although de, it retains its porch with scrolled
EW JERSEY I	REFERENCES: See general survey	Bibliography for full citations.
Z	NATIONAL REGISTER ELIGIBILITY	
	Meets NR Criteria as: ☐ Object ☐ Site ☐ Structure ☐ Already Listed — Date ☐ N ☐ SHPO Opinion — Date ☐ D	omination Filed — Date
	☐ Does Not Meet NR Criteria	
	_	SURVEY_HAMILTON TOWNSHIP 0112

5/84	Mays Landing HD, Hamilton Towns		NEG. FILE # 002-1	3
	Atlantic County, NJ	nip,	MAP DOROTHY! MAYS LANDING,	
	·		QUAD QUAD	RT 332
			16.11	
	·		TE ST E	MAP B
			1 13 2 2 51	- EA
			17 A 18 234	
			MAIN	ST ATLANTIC AVE
			3 MAP	
CE		<u> </u>	NEYMOUTH ROAD	Ç.
ITA			740	1
1ER				\$ \ \ \ \ \ \ \ \ \ \ \ \ \ \ \ \ \ \ \
37.1	-		MAP D	S. N
RSI			N. A.	`A!
V JE	ADDRESS/DESCRIPTION: 517 Atlantic Ave		/	
PROTECTION, OFFICE OF NEW JERSEY HERITAGE SEY 08625 (609) 292 - 2028	JIT ALLAHLIC AVE.	A hip roof t	tops this two s	
OF NE - 2028	bay wide house which is now cover are two over two double hung wood	ted with alumi d sash. The m	num slaing. T	he windows
CE	of the facade and is a door with	glass in the	upper half and	a pair of
, OFFICE (609) 292	vertical panels in the lower half	f. A transom	tops the door.	A one
5.8	story porch with roof of raised s side. Chamfered posts support th	seamed tin cro	sses the facade	
101	balusters form a frieze at the to	op of the post	s and the balu	square strade.
TECTIC 08625	•			
20T				
L PE RSE				•
	,			
AE KE		•		
N, N	ORICINAL HSE: Residence	CURRENT	USE: Reside	ango.
ENVIRONME (**). RENTON, NEW JERSEY	ORIGINAL USE: Residence CONDITION: Excellent	INTEGRI'		suce
REI	SIGNIFICANCE:	•	·	
NEW JERSEY DEPARTMENT OF CN 402, T	This house probabl vernacular style that was very po			
MENT 01 CN 402,	probably the house shown as 517 of	on the 1931 Sa	inborn Atlas as	a 2 storv
TM C	dwelling			
AR				
DEF				
EY				
ERS	REFERENCES: See general survey	y Bibliography	for full citat	cions.
¥ .				
N. P. E.				
	NATIONAL REGISTER ELIGIBILITY			
	Maria N. Cristiana College Communication	. Man of a District		
	Meets NR Criteria as: ☐ Object ☐ Site ☐ Structure			
	Already Listed – Date			-
	• • • • • • • • • • • • • • • • • • • •).O.E Date		
3l	Does Not Meet NR Criteria			
	RSEY DEPARTMENT OF ENVIRONMENTAL PROTECTION	CURVEY HAMII	LTON TOWNSHIP 0	112
OFFICE	OF NEW JERSEY HERITAGE	SURVE!	BION TOWNSHIL O	

INVENTORY # 0112-34 NEG. FILE # 002-13

DPF-185B PHOTO 5/84

DPF-185B 5/84	РНОТО	INVENTORY # 0112-35
3/0-	Mayor Landing UD Hamilton Marmahin	NEG. FILE # 002-14
	Mays Landing HD, Hamilton Township, Atlantic County, NJ	DOROTHY! MAYS LANDING, QUAD, QUAD
	•	RT 352
		MAP B'
		The street of th
		The state of the s
		NT.
		MAIN ST ATLANTIC AVE
ய		MAP'S MAP'S
₹		ROAD
BRI		RT 40
Ħ		MAP D
SE		
JER		
L PROTECTION, OFFICE OF NEW JERSEY HERITAGE RSEY 08625 (609) 292 - 2028	ADDRESS/DESCRIPTION: 521 Atlantic Avenu	e. A gable roof tops this ell shaped
I, OFFICE OF NI (609) 292 - 2028	vernacular Gothic house. Light q	reen asbestos siding now covers the
Æ 0	exterior, and bargeboards with op	enwork wood trim in the gable points.
) FIC	lintels. Gothic windows fill eac	retain their wood frames and molded h gable pediment. A porch with shed
90,09	roof across the front and the sid	e of the front leg of the ell has now
0 .c	been enclosed.	• • • • • • • • • • • • • • • • • • •
CT:		
OTE 7 0		
L PROTECTIO		
_ ລັ		
Β₩		
Z Z		
ENVIRONME ENTON, NEW	ORIGINAL USE: Residence CONDITION: Good	CURRENT USE: Residence INTEGRITY: Fair
ENV	SIGNIFICANCE:	INTEGRITY: Fair
NEW JERSEY DEPARTMENT OF ER CN 402, TRI	This house probably	y dates from about 1890 and is shown
NT V 40	as 521 Absecon Avenue on the 1931 shape as today. The porch original	Sanborn Atlas where it is the same
S S	shape as coday. The porch origina	ally would have been open.
AR	·	
DEP		
EY		
3RS	REFERENCES: See general survey	Bibliography for full citations.
W J1	·	
N N		
	NATIONAL REGISTER ELIGIBILITY	
	Meets NR Criteria as: □ Object □ Site □ Structure	•
		omination Filed — Date
	•	O.E Date
	Does Not Meet NR Criteria	·
	RSEY DEPARTMENT OF ENVIRONMENTAL PROTECTION	SURVEY HAMILTON TOWNSHIP 0112
OFFICE	OF NEW JERSEY HERITAGE	SURVEY THATTETON TOWNSHIP OTTZ
	G SURVEY FORM	DATE

PHOTO

-		Hamilton Township,	NEG. FILE #	002-15
	Atlantic County,	NJ	DOROTHY MAY	S LANDING
	·		GUAD	QUAD RT 332
			161	88
			1	ST E A MAP B
				3"
		•	The state of the s	
			\ \mathref{E}	RT.
			1	MAIN ST ATLANTIC AVE
				MAPA MAPA
Se			ROAD	
Ţ			RT 40	
ER	•		40	
=			MAF	O'D'
SE				7
ER				*
L PROTECTION, OFFICE OF NEW JERSEY HERITAGE RSEY 08625 (609) 292 - 2028	ADDRESS/DESCRIPTION:	5 341 and in 3 8)	1	
£ 82	ortorior of this	5 Atlantic Ave. Dark	brown wood shin	gles cover the
OF NE - 2028	pitch gable roof	two story rectangular faces the street and	nouse. The gar	ole end of the low
E (Overhanging eaves	have narrow beaded b	contains a small	fits. The facade
I, OFFICE (609) 292	is three bays wide	e and is crossed by a	two story porch	supported by
	square posts. The	ere is an entrance do	or in the center	of the facade on
Z	each floor. On e	ither side of the doo	rs is a twelve of	ver one double
)T.	hung wood sash wir	ndow. Square wood ba	lusters form a b	alustrade on the
三 8	floor.	nere is a solid shing	led balustrade o	on the second
8 80 €	11001.			
L PROTECTIC ERSEY 08625				
~ I				
田夏				
Z Z				
25	••••	sidence	CURRENT USE:	Residence
E Z	CONDITION: Exceller	nt	INTEGRITY:	Excellent
回民	SIGNIFICANCE:	is house dates from a	hout 1020 and in	i
2, 0	original condition	is house dates from a n. The Sanborn Atlas	of 1931 shows i	in primarity
N A	the same shape the	en that it is today w	ith its two stor	v front porch and
E 5	small ell at the s	side.		, rrone poren and
IS				
EP.		·		
Z I				
SE	DEFEDENCES.	general curvou Dibl	iography for for	1 sibabis
ER	REFERENCES: See	e general survey Bibl	rography for ful	i citations.
NEW JERSEY DEPARTMENT OF ENVIRONME CN 402, TRENTON, NEW				
Ž.				
	NATIONAL REGISTER ELIGIBILIT	Y		
	Maria ND Cataliana	Site Structure Pa	at a f a Diatairat	
l	Meets NR Criteria as: Object	The Producting The	LI OI S DISTLICE	•

W JERSEY DEPARTMENT OF ENVIRONMENTAL PROTECTION OFFICE OF NEW JERSEY HERITAGE

☐ Already Listed — Date _____

SHPO Opinion - Date

Does Not Meet NR Criteria

SURVEY HAMILTON TOWNSHIP 0112

LISTING SURVEY FORM

DATE __1/87

☐ Nomination Filed — Date _____

☐ D.O.E. - Date____

DPF-1858	PHOTO	INVENT	
5/84	Mays Landing HD, Hamilton To Atlantic County, NJ	MAP	E# 002-16
	retuncte county, No	QUAD	MAYS LANDING QUAD
		16.1	- RT 332
		1	MAP B
		LENA.	
		Į (MAIN ST ATEAUTIC AV
			3 MAPE" MAP
AGE		WEYMOUTH ROAD	
RIT		RT 40	E S
Y HE			MAP D
RSE			
W JE	ADDRESS/DESCRIPTION:		***
, NE 028	exterior of this small one ar	Avenue. White asbestos and a half story cottage	siding covers the
E OI	gable roof faces the street.	A one story porch on	the two bay wide
L PROTECTION, OFFICE OF NEW JERSEY HERITAGE RSEY 08625 (609) 292 - 2028	facade has been enclosed. Th	here is a smaller cotta	ge in the rear.
0 8			
7T10 525			
)TEC			
L PROTECTIC			
3.			
ME NEV			
Z	- 17		Residence
20	ORIGINAL USE: Residence	CURRENT USE:	
ENVIRONME RENTON, NEW	CONDITION: Fair	CURRENT USE: INTEGRITY:	Poor
	CONDITION: Fair SIGNIFICANCE: This house whi	INTEGRITY:	in about 1910 is
	CONDITION: Fair SIGNIFICANCE: This house whi shown as 532 Absecon Avenue of	INTEGRITY: ch probably was built in the 1931 Sanborn Atla	in about 1910 is
	CONDITION: Fair SIGNIFICANCE: This house whi	INTEGRITY: ch probably was built in the 1931 Sanborn Atla	in about 1910 is
	CONDITION: Fair SIGNIFICANCE: This house whi shown as 532 Absecon Avenue of	INTEGRITY: ch probably was built in the 1931 Sanborn Atla	in about 1910 is
	CONDITION: Fair SIGNIFICANCE: This house whi shown as 532 Absecon Avenue of	INTEGRITY: ch probably was built in the 1931 Sanborn Atla	in about 1910 is
	CONDITION: Fair SIGNIFICANCE: This house whi shown as 532 Absecon Avenue of dwelling with a porch across	INTEGRITY: ch probably was built in the 1931 Sanborn Atla	in about 1910 is as, a 1 1/2 story
	CONDITION: Fair SIGNIFICANCE: This house whi shown as 532 Absecon Avenue of dwelling with a porch across	INTEGRITY: ch probably was built on the 1931 Sanborn Atlathe the front.	in about 1910 is as, a 1 1/2 story
NEW JERSEY DEPARTMENT OF ENVIRO CN 402, TRENTON	SIGNIFICANCE: This house whi shown as 532 Absecon Avenue of dwelling with a porch across REFERENCES: See general su	INTEGRITY: ch probably was built on the 1931 Sanborn Atlathe the front.	in about 1910 is as, a 1 1/2 story
	SIGNIFICANCE: This house whi shown as 532 Absecon Avenue of dwelling with a porch across REFERENCES: See general su	INTEGRITY: ch probably was built in the 1931 Sanborn Atlanthe front. ervey Bibliography for the state of th	in about 1910 is as, a 1 1/2 story
	SIGNIFICANCE: This house whi shown as 532 Absecon Avenue of dwelling with a porch across REFERENCES: See general su NATIONAL REGISTER ELICIBILITY Meets NR Criteria as: Object Site St	INTEGRITY: ch probably was built on the 1931 Sanborn Atlanthe front. rvey Bibliography for the structure Part of a District	in about 1910 is as, a 1 1/2 story
	SIGNIFICANCE: This house whi shown as 532 Absecon Avenue of dwelling with a porch across REFERENCES: See general su NATIONAL REGISTER ELIGIBILITY Meets NR Criteria as: Object Site See General Su	INTEGRITY: ch probably was built on the 1931 Sanborn Atlate the front. ervey Bibliography for the continuous Department of a District Nomination Filed - Date	in about 1910 is as, a 1 1/2 story
	SIGNIFICANCE: This house whi shown as 532 Absecon Avenue of dwelling with a porch across REFERENCES: See general su NATIONAL REGISTER ELIGIBILITY Meets NR Criteria as: Object Site Ste SHPO Opinion - Date	INTEGRITY: ch probably was built on the 1931 Sanborn Atlanthe front. rvey Bibliography for the structure Part of a District	in about 1910 is as, a 1 1/2 story
NEW JERSEY DEPARTMENT OF EN CN 402, TRE	SIGNIFICANCE: This house whi shown as 532 Absecon Avenue of dwelling with a porch across REFERENCES: See general su NATIONAL REGISTER ELIGIBILITY Meets NR Criteria as: Already Listed — Date SHPO Opinion — Date SIGNIFICANCE: This house whi shows whi a porch across See general su See general su Site Site Site Stream Shipo Opinion — Date	INTEGRITY: ch probably was built on the 1931 Sanborn Atlanthe front. rvey Bibliography for the cructure Part of a District Nomination Filed - Date D.O.E Date	in about 1910 is as, a 1 1/2 story
NEW JERSEY DEPARTMENT OF EN CN 402, TRE	SIGNIFICANCE: This house whi shown as 532 Absecon Avenue of dwelling with a porch across REFERENCES: See general su NATIONAL REGISTER ELIGIBILITY Meets NR Criteria as: Object Site Ste SHPO Opinion - Date	INTEGRITY: ch probably was built on the 1931 Sanborn Atlanthe front. rvey Bibliography for the cructure Part of a District Nomination Filed - Date D.O.E Date	in about 1910 is as, a 1 1/2 story

PF-185B /84	PHOTO Mays Landing HD, Hamilton Townsh	ip, INVENTOR NEG. FILE	
	Atlantic County, NJ	DOROTHY I M. QUAD	AYS LANDING QUAD
	·		RT 352
		1	MAP B'
	-	E A PE	
			MAIN ST ATLANTICAV TI MAPC" MAP
VGE		WEYMOUTH ROAD	MAP C MAP
L PROTECTION, OFFICE OF NEW JERSEY HERITAGE JERSEY 08625 (609) 292 - 2028		RT 40	E AO
EY HI		M	IP D
JERS			
NEW	ADDRESS/DESCRIPTION: 539 Atlantic Avenuately a wood	de. This ell shaped	house with stick
E OF 20.	stucco. The gable roof has a woo	oden box cornice and	cornice returns.
FFICI 9) 29.	The windows are two over two doul end of the front leg of the ell:	is two bays wide. Th	ne main entrance is
<u>o</u> 8	at the side of the rear leg of the brackets support the porch roof.	ne ell. Chamfered pos	sts with stick
SCTIC 8625			
ROTE EY 0			
L P			
ME			
VVIRONME ENTON, NEW	ORIGINAL USE: Residence CONDITION: Fair	CURRENT USE: INTEGRITY:	Residence Poor
REN	SIGNIFICANCE		
r of 02, T	it retains its stick style porch	s to date from about trim, its stucco ext	erior alters much
MEN.	of its original character. This 1931 Sanborn Atlas.	is shown as 539 Abse	con Avenue on the
ART			
/ DEI			
RSE	REFERENCES: See general survey	y Bibliography for fu	all citations.
NEW JERSEY DEPARTMENT OF EN CN 402, TRE			
Z	NATIONAL REGISTER ELIGIBILITY		
	☐ Meets NR Criteria as: ☐ Object ☐ Site ☐ Structur	Part of a District	
	1	Nomination Filed – Date	
		D.O.E Date	
	<u> </u>		
	Does Not Meet NR Criteria		
	ERSEY DEPARTMENT OF ENVIRONMENTAL PROTECTION	SURVEY HAMILTON TO	
OFFIC		SURVEY HAMILTON TO	WNSHIP 0112

DPF-1858 5/84

₩ JERSEY DEPARTMENT OF ENVIRONMENTAL PROTECTION
OFFICE OF NEW JERSEY HERITAGE

SURVEY HAMILTON TOWNSHIP 0112

LISTING SURVEY FORM

DATE __1/87

Mays Landing HD, Hamilton Township, Atlantic County, NJ

Refs: 250th Anniversary Book and "History of the Methodist Church in Mays Landing". unpublished manuscript in file on Methodist Churches at Atlantic County Historical Society.

Significance continued: Stephen Colwell's son Charles was undoubtedly the C.R. Colwell who later owned the house. He was active in the paper business that replaced the forge and it seems doubtful that he would have lived in the house. Colwell rented the house to the Methodist church which used it for their first parsonage, and it is significant locally for this reason. This is shown as a two story dwelling with porch across the facade on the 1931 Sanborn Atlas.

5 B	РНОТО	Mays Landing up	T	INVENTORY # 0112-66
		Mays Landing HD, F Atlantic County, N	lamilton Township,	NEG. FILE # 004-13
	i.	into country, K	10	DOROTHY! MAYS LANDING
				WUAD CUAD
				RT 352
				MAP B
				The state of the s
			•	S 1 25 1 5
				\\\\\\\\\\\\\\\\\\\\\\\\\\\\\\\\\\\\\\
				MAIN ST ATLANTIC AVE
			•	HEYMOUTH ROAD
	-			RT40
				MAP'O'
				MAP D
	ADDRESSIE	ALCOHOLION.		*
	ADDRESS/L	DESCRIPTION: 149 Taylo	r. This small one :	and a half story shingle or
028	stic	k style cottage prob	ably dates from abou	ut 1890. It has a gable roof
2	with	its pediment facing	the street. Expose	ed rafter ends trim the eaves
292	and	a variety of shingle:	s fill the pediment,	. The house overlooks the
6	Grea	t Egg Harbor River.	The lower part of	the house is wood clapboard.
JERSEY 08625 (609) 292 · 2028	The	paint is a light tan	color. The windows	s are replacements.
. 5				·
362				
20				
E F				
RS				
7				
E E				
ž Ž	057077	HCD:	CURRY	CMM HOE.
₹ C	ORIGINAL CONDITIO			ENT USE: Residence GRITY: Good
INVIKONME RENTON, NEW J			INIEC	JKIII: Good
NEW JERSEY DEPARTMENT OF E CN 402, TR	SIGNIFICAN	 -	ow two story dwelling	ng is shown as 149 on the
T 0	1931			Historical Commission has
N E	deed	search notes (block	747 - lot 7) indica	ating that this house was
T O	built	t in about 1909.		3
AR			•	
<u> </u>				
RSE	REFERENCE	S: See genera	al survey Bibliograp	oby for full
E		citations.	ir survey bibliograp	ony for full
E		•		
Z				
	NATIONAL I	REGISTER ELIGIBILITY		
	DE Marka NE	Criteria as: Object Site	Clean Dipos of a Di	ataint
	· ·	• ,		
	اسا Already Li	sted - Date	Nomination Filed -	Date
	SHPO Opi	nion - Date	D.O.E Date	
	Does Not	Meet NR Criteria		
J				
	RSEY DEPART	MENT OF ENVIRONMENTAL PP	DIECTION	
OFFICE		TMENT OF ENVIRONMENTAL PRO SEY HERITAGE	OTECTION SURVEY HA	AMILTON TOWNSHIP 0112
		SEY HERITAGE	SURVEY HA	

PHOTO

DPF-1858 5/84	PHOTO	INVENTORY # 0112-67 White with the second state of the second sta
	Mays Landing HD, Hamilton Tov Atlantic County, NJ	DOROTHY I MAYS LANDING .
		QUAD QUAD RT 352
		MAP B'
		1 3
		CHANGE TO SEE THE PROPERTY OF
		MAIN ST ATLANTIC AVE
AGE	·	WEYMOUTH ROAD
ERIT		RT 40
ЕУ Н		MAP O'N
IERS		
VEW	ADDRESS/DESCRIPTION: 104 Taylor. T	his two and a half story ell shaped house
I, OFFICE OF NI (609) 292 - 2028	has a gable roof and a one st wooden box cornice and cornic	ory porch at the junction of the ell. A e returns trim the roof. Most of the
FICE () 292	windows are two over two doub	le hung sash and are framed with wooden Heavy turned posts support the flat roof of
, O (60)	the porch. A frontispiece su porch.	rrounds the entrance which is within the
CT10 625	poren.	
VIRONME PROTECTION, OFFICE OF NEW JERSEY HERITAGE NTON, NEW JERSEY 08625 (609) 292 - 2028		
PF ERSE		
EV.		
VIRONME NTON, NE	ORIGINAL USE: Residence	CURRENT USE: Residence
	CONDITION: Good -	INTEGRITY: Good
OF E 2, TR	SIGNIFICANCE: This appears to hav	e been build in about 1870 to 1880. The
ENT	rectangular rather than the i	of the house showing it with a rregular shape it has today. It is the
NRTM C	only house shown on this sect the railroad line. It is show	ion of Taylor Street on a 1908 map showing n as a two story dwelling, much the same
DEP/	shape as it is today, on the not recent.	1931 Sanborn Atlas, so the alterations are
tSEY		orn Atlas, general citations
NEW JERSEY DEPARTMENT OF EN CN 402, TRE	1500 Mapy Bans	orn Actus, general creations
Ä	NATIONAL REGISTER ELIGIBILITY	
	•	Tan m
	✓ Meets NR Criteria as: ☐ Object ☐ Site ☐ Str ☐ Already Listed — Date	
	SHPO Opinion - Date	□ D.O.E Date
	☐ Does Not Meet NR Criteria	
	RSEY DEPARTMENT OF ENVIRONMENTAL PROTECTION OF NEW JERSEY HERITAGE	SURVEY HAMILTON TOWNSHIP 0112
		DATE1/87

PHOTO		NTORY # 0112-68
Mays Landing HD, Hamilton Townshi	P, NEG.	FILE # 004-15
Atlantic County, No	DORATH	MAYS LANDING LANDING
·	- GOAD	RT 332
	161	8/8/
	1 to	MAP B
	1,0	E. 1251
	`	1 2 1 2 1 2 1 2 1 2 1 2 1 2 1 2 1 2 1 2
		MAIN ST ATLANTIC AV
	LEVI	3 MAPE MAP
	ROAD	
	RT 40	1 E E
		MAP D
ADDRESS/DESCRIPTION: 103 Taylor, Very 1	ight gray wooden	claphoards cover the
exterior of this rectangular shap	ed house with hip	roof. The facade is
three bays wide and the main entr	ance is within a	one story hip roofed
addition at the rear.	ang sasm. There	is a small one scory
ORIGINAL USE: Residence	CURRENT USE	
CONDITION: Excellent	CURRENT USE INTEGRITY:	: Residence Good
CONDITION: Excellent SIGNIFICANCE: This house does not appear	INTEGRITY:	Good ap, but is shown as a
CONDITION: Excellent SIGNIFICANCE: This house does not appet two story dwelling with one story	INTEGRITY: ear on the 1908 m porch across the	Good ap, but is shown as a facade, #103, on
CONDITION: Excellent SIGNIFICANCE: This house does not apport two story dwelling with one story 1931 Sanborn Atlas. It is of a second story 1931 Sanborn Atlas.	INTEGRITY: ear on the 1908 m porch across the tyle typical of m	Good ap, but is shown as a facade, #103, on any houses in South
CONDITION: Excellent SIGNIFICANCE: This house does not appet two story dwelling with one story	INTEGRITY: ear on the 1908 m porch across the tyle typical of m	Good ap, but is shown as a facade, #103, on any houses in South
CONDITION: Excellent SIGNIFICANCE: This house does not apport two story dwelling with one story 1931 Sanborn Atlas. It is of a second story 1931 Sanborn Atlas.	INTEGRITY: ear on the 1908 m porch across the tyle typical of m	Good ap, but is shown as a facade, #103, on any houses in South
CONDITION: Excellent SIGNIFICANCE: This house does not apport two story dwelling with one story 1931 Sanborn Atlas. It is of a second story 1931 Sanborn Atlas.	INTEGRITY: ear on the 1908 m porch across the tyle typical of m	Good ap, but is shown as a facade, #103, on any houses in South
CONDITION: Excellent SIGNIFICANCE: This house does not appear two story dwelling with one story 1931 Sanborn Atlas. It is of a start Jersey and probably dates from between two story 1931 sanborn between two story 1931 sanborn between two story 1931 sanborn atlas. It is of a start 1931 sanborn between two story 1931 sanborn between two st	INTEGRITY: ear on the 1908 m porch across the tyle typical of m tween 1910 and 19	Good ap, but is shown as a facade, #103, on any houses in South
CONDITION: Excellent SIGNIFICANCE: This house does not apport two story dwelling with one story 1931 Sanborn Atlas. It is of a second story 1931 Sanborn Atlas.	INTEGRITY: ear on the 1908 m porch across the tyle typical of m tween 1910 and 19	Good ap, but is shown as a facade, #103, on any houses in South
CONDITION: Excellent SIGNIFICANCE: This house does not appear two story dwelling with one story 1931 Sanborn Atlas. It is of a start Jersey and probably dates from between two story 1931 sanborn between two story 1931 sanborn between two story 1931 sanborn atlas. It is of a start 1931 sanborn between two story 1931 sanborn between two st	INTEGRITY: ear on the 1908 m porch across the tyle typical of m tween 1910 and 19	Good ap, but is shown as a facade, #103, on any houses in South
CONDITION: Excellent SIGNIFICANCE: This house does not appear two story dwelling with one story 1931 Sanborn Atlas. It is of a state of Jersey and probably dates from bear 1931 Sanborn Bear	INTEGRITY: ear on the 1908 m porch across the tyle typical of m tween 1910 and 19	Good ap, but is shown as a facade, #103, on any houses in South
CONDITION: Excellent SIGNIFICANCE: This house does not appear two story dwelling with one story 1931 Sanborn Atlas. It is of a state of Jersey and probably dates from bear 1931 Sanborn Bear	INTEGRITY: ear on the 1908 m porch across the tyle typical of m tween 1910 and 19	Good ap, but is shown as a facade, #103, on any houses in South
CONDITION: Excellent SIGNIFICANCE: This house does not apper two story dwelling with one story 1931 Sanborn Atlas. It is of a significant probably dates from being story and probably dates from being story and probably dates from being story. REFERENCES: 1908 Map, 1931 Sand NATIONAL REGISTER ELIGIBILITY Meets NR Criteria as: Object Site Structure	INTEGRITY: ear on the 1908 m porch across the tyle typical of m tween 1910 and 19 born Atlas.	Good ap, but is shown as a facade, #103, on any houses in South 20.
CONDITION: Excellent SIGNIFICANCE: This house does not apper two story dwelling with one story 1931 Sanborn Atlas. It is of a structure process of the story 1931 Sanborn Atlas at a structure process of the story 1931 Sanborn Atlas at a structure process of the story 1931 Sanborn Atlas at a structure process of the story 1931 Sanborn Atlas at a structure process of the	INTEGRITY: ear on the 1908 m porch across the tyle typical of m tween 1910 and 19 orn Atlas. Part of a District formination Filed - Date	Good ap, but is shown as a facade, #103, on any houses in South 20.
CONDITION: Excellent SIGNIFICANCE: This house does not apper two story dwelling with one story 1931 Sanborn Atlas. It is of a structure process of the story 1931 Sanborn Atlas at a structure process of the story 1931 Sanborn Atlas at a structure process of the story 1931 Sanborn Atlas at a structure process of the story 1931 Sanborn Atlas at a structure process of the	INTEGRITY: ear on the 1908 m porch across the tyle typical of m tween 1910 and 19 born Atlas.	Good ap, but is shown as a facade, #103, on any houses in South 20.
CONDITION: Excellent SIGNIFICANCE: This house does not apport two story dwelling with one story 1931 Sanborn Atlas. It is of a structure of the story 1931 Sanborn Atlas Sanborn A	INTEGRITY: ear on the 1908 m porch across the tyle typical of m tween 1910 and 19 orn Atlas. Part of a District formination Filed - Date	Good ap, but is shown as a facade, #103, on any houses in South 20.
CONDITION: Excellent SIGNIFICANCE: This house does not apper two story dwelling with one story 1931 Sanborn Atlas. It is of a structure of two story and probably dates from between two story and probably dates from between two story 1931 Sanborn Atlas. It is of a structure of two story and probably dates from between two	INTEGRITY: ear on the 1908 m porch across the tyle typical of m tween 1910 and 19 born Atlas. Part of a District formination Filed - Date	Good ap, but is shown as a facade, #103, on any houses in South 20.
CONDITION: Excellent SIGNIFICANCE: This house does not apper two story dwelling with one story 1931 Sanborn Atlas. It is of a structure of two story and probably dates from being story and probably dates from	INTEGRITY: ear on the 1908 m porch across the tyle typical of m tween 1910 and 19 born Atlas. Part of a District formination Filed - Date SURVEY HAMILTON	Good ap, but is shown as a facade, #103, on any houses in South 20.
	exterior of this rectangular shap three bays wide and the main entroporch that crosses the facade. Mareplacement one over one double h	ADDRESS/DESCRIPTION: 103 Taylor. Very light gray wooden exterior of this rectangular shaped house with hip three bays wide and the main entrance is within a porch that crosses the facade. Most of the window replacement one over one double hung sash. There

5/84	Mays Landing HD, Hamilton Townshi	NEG. FILE # 004-16
	Atlantic County, NJ	DORUTHY I MAYS LANDING,
		GOAD GUAD
		RT 332
		MAP B
		131" ST & 8
		12 1 25T
		72 100
		MAIN ST ATLAUTIC AVE
		MAPA"
Ë		WEYMOUTH A C
JV.		ROAD
RI		RT40
HE		MAP O
ЕУ		
RS		
/ JE	ADDRESS/DESCRIPTION:	
IEW 8	14 Taylor Avenue.	Pumpkin color wood clapboards cover
F N		on stick and vernacular Gothic style
E 0		with its end to the street. There is a
1CI 29,		ade is three bays wide and the windows
)FI 09)		There is a one story bay window on main entrance is in the south bay of
رج عرب		ectangular transom. A one story porch
110		e north side. Chamfered posts support
EC. 386;	the porch roof and a stick balustr	ade is matched by stick brackets.
7 C	Boards with a sawn and pierced des	sign fill the space between the porch
PR	floor and the ground. This is curr	ently a store called Creations.
L PROTECTION, OFFICE OF NEW JERSEY HERITAGE JERSEY 08625 (609) 292 - 2028		
ш ≱		
Z Z		
RO	ORIGINAL USE: Residence	CURRENT USE: Commercial
F ENVIRONME TRENTON, NEW	CONDITION: Good	INTEGRITY: Excellent
F EI	SIGNIFICANCE: This house dates from all	oout 1890 and is in good original
r 0 02,		trim and bay window are interesting
N A		2 story dwelling, #32 Mistletoe Ave.
₽°		the same shape with its present porch
AR	configuration on the 1931 Sanborn	Atlas, when it is listed as 14
	Taylor.	
EY		
ERS	REFERENCES:	
NEW JERSEY DEPARTMENT OI CN 402,	1908 map and Sanbor	n Atlases.
E E		
	NATIONAL REGISTER ELIGIBILITY	
	☑ Meets NR Criteria as: ☐ Object ☐ Site ☐ Structure	☑ Part of a District
		mination Filed — Date
		D.E Date
	Does Not Meet NR Criteria	
, , j	RSEY DEPARTMENT OF ENVIRONMENTAL PROTECTION	
	OF NEW JERSEY HERITAGE	SURVEY HAMILTON TOWNSHIP 0112
LISTIN	G SURVEY FORM	DATE1/87
	· · · · · · · · · · · · · · · ·	

0112-69

INVENTORY #

NEG. FILE # 004-16

DPF-185B 5/84

PHOTO

DPF-185B 5/84	PHOTO Mays Landing HD, Hamilton Township	INVENTORY # 0112-70 NEG. FILE # 004-17
3	Atlantic County, NJ	DOROTHY I MAYS LANDING QUAD I QUAD
		RT 332 MAP 'B'
		The state of the s
æ		MAIN ST ATLANTIC AVE
RITAG		RT 40
L PROTECTION, OFFICE OF NEW JERSEY HERITAGE RSEY 08625 (609) 292 - 2028		MAP O
VEW JEI		A gable roof with its end to the
I, OFFICE OF NI (609) 292 - 2028	with beige asbestos siding and a short of the facade. The two over two do	ory cottage. The exterior is covered ned roof porch crosses the first floo ouble hung sash windows are surrounde
N, OFF	by wood frames with molded lintels.	. Exposed rafter ends trim the eaves
08625		
VIRONME L PROTECTIC NTON, NEW JERSEY 08625		
VIRONME NTON, NEW		
VIRO	ORIGINAL USE: Residence CONDITION: Good	CURRENT USE: Residence INTEGRITY: Good
AENT OF EN CN 402, TREI	SIGNIFICANCE: This two story cottage is typical of near the turn of the century.	of this area and appears to date from
ARTMEN		
Y DEP		
NEW JERSEY DEPARTMENT OF EN CN 402, TREI	REFERENCES: See general survey in citations.	Bibliography for full
2	NATIONAL REGISTER ELIGIBILITY	
	Meets NR Criteria as: □ Object □ Site □ Structure □ Already Listed − Date □ Non	Part of a District
	•	E Date
	☐ Does Not Meet NR Criteria	
	RSEY DEPARTMENT OF ENVIRONMENTAL PROTECTION OF NEW JERSEY HERITAGE	SURVEY HAMILTON TOWNSHIP 0112
LISTING	S SURVEY FORM	DATE1/87

DPF-185B	РНОТО	INVENTO	
5/84	Mays Landing HD, Hamilton Townshi Atlantic County, NJ	DORDHY! N	E# 004-18 PHICHAL STANDARD AND
	-	To the last of the	MAIN ST ATLANTIC AVE
HERITAGE	-	WEYMOUTH ROAD RT 40	MAP C MAP
RSEY			
L PROTECTION, OFFICE OF NEW JERSEY HERITAGE JERSEY 08625 (609) 292 · 2028	ADDRESS/DESCRIPTION: 26 Taylor Ave. Gr of this gable roofed ell shaped h the ell faces the street and its are a mix of two over two and six enclosed porch crosses the first probably dates from about 1880.	facade is two bays over six. A shed	d of the long leg of wide. The windows roofed screen
JT OF ENVIRONME 402, TRENTON, NEW	ORIGINAL USE: Residence CONDITION: Fair	CURRENT USE: INTEGRITY:	Residence Fair
NEW JERSEY DEPARTMENT OF ENVIRONME CN 402, TRENTON, NE	SIGNIFICANCE: This house appears to destance of the house it seems to be Atlas. It is shown as a two story facade, 26 Taylor Avenue, on the Township Historical Commission has 5) indicating that this was built few years older than that.	#20 Mistletoe on the dwelling with a post 1931 Sanborn Atlas. s deed record notes	Judging from the ne 1906 Sanborn orch across the The Hamilton (block 744 - lot
NEW JERSE	REFERENCES: Sanborn Atlases.		
_	NATIONAL REGISTER ELIGIBILITY		
	Meets NR Criteria as: Object Site Structure		•
	Already Listed — Date N		
		.O.E Date	
, .]	☐ Does Not Meet NR Criteria		
	RSEY DEPARTMENT OF ENVIRONMENTAL PROTECTION OF NEW JERSEY HERITAGE	SURVEY HAMILTON TO	WNSHIP 0112

N JERSEY DEPARTMENT OF ENVIRONM OFFICE OF NEW JERSEY HERITAGE

DATE 1/87

LISTING SURVEY FORM

DPF-1858 5/84	PHOTO Mays Landing HD, Hamilton Township	
	Atlantic County, NJ	DORDTHY I MAYS LANDING DAUD DAUD DAUD RT 352
		WAP 'B'
GE CE		MAIN ST ATEANTIC AV MAP C' MAP
SY HERITAO		RT 40 MAP D
ERSE		
ME L PROTECTION, OFFICE OF NEW JERSEY HERITAGE NEW JERSEY 08625 (609) 292 - 2028	river which is across the street f Gothic house has a gable roof and	is now covered with beige aluminium two double hung wooden sash. The ns the main entrance door which is
VIRONI NTON, I	ORIGINAL USE: Residence CONDITION: Excellent	CURRENT USE: Residence INTEGRITY: Fair
NEW JERSEY DEPARTMENT OF ENVIRONME CN 402, TRENTON, NEW	dated 1895, and the style of the h the 1906 Sanborn Atlas it is shown	as 16 Mistletoe Avenue. It is 34 a porch across the front and side on
	NATIONAL REGISTER ELIGIBILITY	
	☑ Meets NR Criteria as: ☐ Object ☐ Site ☐ Structure	
		nination Filed - Date
	☐ SHPO Opinion — Date ☐ D.O ☐ Does Not Meet NR Criteria	.E Date
, . I	RSEY DEPARTMENT OF ENVIRONMENTAL PROTECTION	
		TO THE TAX TENSOR TO WARREST P. 1112
	OF NEW JERSEY HERITAGE	SURVEY HAMILTON TOWNSHIP 0112 DATE 1/87

DPF-185B 5/84	PHOTO Mays Landing HD, Hamilton Townshi	INVENTORY # 0112-73 NEG. FILE # 004-20
	Atlantic County, NJ	DORDTHY! MAYS LANDING,
	•	QUAD QUAD RT 352
		MAP'B'
		Et 2 1 2 1 2 1 2 1 2 1 2 1 2 1 2 1 2 1 2
		MAIN ST ATLANTIC AVE
ee Ce		WEYMOUTH ROAD THE ROAD
RITA		RT 40
уу не		MAP D'
ERSE		
NEW J	ADDRESS/DESCRIPTION: 40 Taylor Ave. A gamma arch topped windows fill the gamma.	gable roof tops this ell shaped house
E OF 2 - 20	siding covers the exterior. Most	of the windows are two over two double och crosses the facade and the north
I, OFFICE OF NI (609) 292 - 2028	side of the front leg of the ell. tin and is supported by chamfered	The porch roof is made of raised seam
10N, C 5 (60	screening and the main entrance is the porch.	into the rear leg of the ell within
PROTECTION, OFFICE OF NEW JERSEY HERITAGE SEY 08625 (609) 292 - 2028	the poten.	
L PROTECTIC		
3		
IVIRONME ENTON, NEW	ORIGINAL USE: Residence	CURRENT USE: Residence
NVIR ENTC	CONDITION: Excellent	INTEGRITY: Fair
dent of En CN 402, TRE	SIGNIFICANCE: The sign on this house says it is it certainly seems to date from th	the Cadman house built in 1892, and at time. It is probably the house of
NEW JERSEY DEPARTMENT OF ENVIRONME CN 402, TRENTON, NE	the Cadman who was listed in the l	.880 census as a laborer in the cotton
PART		
SY DE		
JERSE	REFERENCES: See general survey citations.	Bibliography for full
NEW		
	NATIONAL REGISTER ELIGIBILITY	
	■ Meets NR Criteria as: Object	Part of a District mination Filed — Date
		O.E Date
	☐ Does Not Meet NR Criteria	
UTT		
	RSEY DEPARTMENT OF ENVIRONMENTAL PROTECTION OF NEW JERSEY HERITAGE	SURVEY HAMILTON TOWNSHIP 0112

HU	10				
	Mays	Landing	HD,	Hamilton	Township,
	Atlar	ntic Cou	nty,	NJ	

INVENTORY # 0112	2-74
NEG. FILE # 004-21	
DORDTHY! MAYS LANDING QUAD QUAD	
	RT 332
TANN ST	MAP'B'
EL 2 2 2 2 2 2 2 2 2 2 2 2 2 2 2 2 2 2 2	
1 1 2 2 2 2 2 2 2 2 2 2 2 2 2 2 2 2 2 2	P RT
MAIN ST	ATLANTIC AVE
WEYMOUTH THE MAP'C"	MAP
HEYMOUTH ROAD	E. E.
RT 40	S 16
1440'6	1
Sign Marie	A N
	

ADDRESS/DESCRIPTION:

44 Taylor Ave. This two and a half story house with steep pitch gable roof appears to be older than others on the street. It appears to be #12 Mistletoe Ave on the 1906 map. The ridgeline of the roof is parallel to the street and a heavy box cornice and cornice returns trim the roof. There is a shed roofed one story addition at the rear and a one story hip roofed porch crosses the facade. This porch roof is trimmed with exposed rafter ends and is supported by square posts. The windows are two over two double hung wooden sash and the wooden frames have molded lintels. The main entrance is at the south side of the facade. Beige wooden clapboards cover the exterior.

ORIGINAL USE: Residence CURRENT USE: Residence CONDITION: Excellent INTEGRITY: Excellent

SIGNIFICANCE:

It is difficult to determine the exact date of construction of this house, even though it looks older than others on the street. Daniel E. Iszard, who had held a number of local offices was the executor of the estate of Maretta Kennedy and sold it to Job Smallwood in 1908, but it was built well before then. It stands on what was referred to as one of the lots of Mary Taylor. This was 12 Mistletoe Ave on the 1906 Sanborn Atlas and also appears on the 1931 Atlas.

REFERENCES: See general survey Bibliography for full citations, also atlases and deed records.

NATIONAL REGISTER ELIGIBILITY	
Meets NR Criteria as: Object Site	Structure
Already Listed - Date	☐ Nomination Filed — Date
SHPO Opinion — Date	□ D.O.E Date
Does Not Meet NR Criteria	

W JERSEY DEPARTMENT OF ENVIRONMENTAL PROTECTION OFFICE OF NEW JERSEY HERITAGE

SURVEY HAMILTON TOWNSHIP 0112

LISTING SURVEY FORM

DATE __1/87

DPF-1858	РНОТО			VENTORY		-75
5/84	Mays Landing HD, Hamil	ton Township			004-02	
	Atlantic County, NJ		DÓR Qi	AP DTHY! MAYS UAD!	LANDING	
				1		RT 332
				4	8 3	MAP "B"
				1	ST CE ST	
		-		The state of the s		
					MAIN ST	RT.
					3 MAPC	ATLANTIC AVE
95			WEY	MOUTH		
ITA			RT			(Z)
IER	•					\$ \ \ \ \ \ \ \ \ \ \ \ \ \ \ \ \ \ \ \
37.1				MAP		E N
RSE				A Property of the State of the		· Ag
W JE	ADDRESS/DESCRIPTION:					
L PROTECTION, OFFICE OF NEW JERSEY HERITAGE RSEY 08625 (609) 292 - 2028	48 Taylo	or Ave. Stuc	co in a stone	e desig	n covers	the
I, OFFICE OF NI (609) 292 - 2028	forms a balustrade on t	the porch acr	oss the faca	de. The	e house l	has a hip
1CE	roof and has undergone	many alterat	ions.			E
OFF						
Š,	_					
CTI(
OTE 08						
PR SEY		·				
I						
L PROTECTIC						
ਬ *						
ਬ *			CURRENT I	ice.		
ਬ *	ORIGINAL USE: Residence	e	CURRENT U		Residenc	ce
VVIRONME ENTON, NEW JE	CONDITION: Good - SIGNIFICANCE:		INTEGRITY	:	Poor	
VVIRONME ENTON, NEW JE	CONDITION: Good SIGNIFICANCE: This how	se probably	INTEGRITY	rior to	Poor 1920 and	
VVIRONME ENTON, NEW JE	CONDITION: Good - SIGNIFICANCE:	se probably	INTEGRITY	rior to	Poor 1920 and	
VVIRONME ENTON, NEW JE	CONDITION: Good SIGNIFICANCE: This how	se probably	INTEGRITY	rior to	Poor 1920 and	
VVIRONME ENTON, NEW JE	CONDITION: Good SIGNIFICANCE: This how	se probably	INTEGRITY	rior to	Poor 1920 and	
VVIRONME ENTON, NEW JE	CONDITION: Good SIGNIFICANCE: This how	se probably	INTEGRITY	rior to	Poor 1920 and	
VVIRONME ENTON, NEW JE	CONDITION: Good SIGNIFICANCE: This hou shown as a one story dw	se probably on the	INTEGRITY dates from presented in 1931 Sanbor	rior to	Poor 1920 and	
VVIRONME ENTON, NEW JE	CONDITION: Good SIGNIFICANCE: This how shown as a one story dw REFERENCES: See gene	se probably	INTEGRITY dates from presented in 1931 Sanbor	rior to	Poor 1920 and	
VVIRONME ENTON, NEW JE	CONDITION: Good SIGNIFICANCE: This hou shown as a one story dw	se probably on the	INTEGRITY dates from presented in 1931 Sanbor	rior to	Poor 1920 and	
ਬ *	CONDITION: Good SIGNIFICANCE: This how shown as a one story dw REFERENCES: See general citations.	se probably on the	INTEGRITY dates from presented in 1931 Sanbor	rior to	Poor 1920 and	
VVIRONME ENTON, NEW JE	CONDITION: Good SIGNIFICANCE: This how shown as a one story dw REFERENCES: See gene	se probably on the	INTEGRITY dates from presented in 1931 Sanbor	rior to	Poor 1920 and	
VVIRONME ENTON, NEW JE	CONDITION: Good SIGNIFICANCE: This how shown as a one story dw REFERENCES: See general citations.	se probably of the celling on the celling on the celling of the ce	INTEGRITY dates from presented in the second	rior to	Poor 1920 and	
VVIRONME ENTON, NEW JE	CONDITION: Good SIGNIFICANCE: This hou shown as a one story dw REFERENCES: See general citations.	se probably of the ling on the ral survey B.	INTEGRITY dates from presented in the second	rior to	Poor 1920 and	
VVIRONME ENTON, NEW JE	SIGNIFICANCE: This house shown as a one story dwarf. REFERENCES: Citations. NATIONAL REGISTER ELIGIBILITY Meets NR Criteria as: Object Site.	se probably of the ling on the real survey B:	INTEGRITY dates from property 1931 Sanbor	rior to	Poor 1920 and	
VVIRONME ENTON, NEW JE	SIGNIFICANCE: Shown as a one story descriptions. REFERENCES: Citations. NATIONAL REGISTER ELIGIBILITY Meets NR Criteria as: Object Site Already Listed - Date	se probably of the ling on the real survey B:	INTEGRITY dates from property in the 1931 Sanbor ibliography if	rior to	Poor 1920 and	
NEW JERSEY DEPARTMENT OF ENVIRONME CN 402, TRENTON, NEW JE	CONDITION: Good SIGNIFICANCE: This hou shown as a one story dw shown as a one story dw shown as a one story dw citations. REFERENCES: See general citations. NATIONAL REGISTER ELIGIBILITY Meets NR Criteria as: Object Sital Company of the story of the story dw shown as a one story dw shown a	e Structure Normi	INTEGRITY dates from presented 1931 Sanbor ibliography for the strict process of the str	rior to	Poor 1920 and	l is
NEW JERSEY DEPARTMENT OF ENVIRONME CN 402, TRENTON, NEW JE	CONDITION: Good SIGNIFICANCE: This hou shown as a one story dw REFERENCES: See generations. NATIONAL REGISTER ELIGIBILITY Meets NR Criteria as: Object Site Already Listed — Date SHPO Opinion — Date SHPO Opinion — Date	se probably overling on the velling of the velling	INTEGRITY dates from property in the 1931 Sanbor ibliography if	rior to ch Atlas	Poor 1920 and	l is

LISTING SURVEY FORM

784	Mays Landing HD, Hamilton Townsh	ip,	NEG. FILE #		
	Atlantic County, NJ	0	ORDTHY I MAYS	LANDING .	
	·		QUAD	DAULO	57.724
					RT 332
			18 1	\$ 3	MAP B'
			18	511 57	
	-		18		
) PE	1	RY
			4		ATLANTIC AV
				MAPC /	MAP
GE		<u> </u>	EYMOUTH		SE!
Ŧ		[140	(0) 3	1 (a
ER				'^ Y	I
X X		j	MAP	·0	E P
SE					**************************************
JER					%
<u>*</u>	ADDRESS/DESCRIPTION: Railroad station	at the foot o	f Taylor	Ave. Th	is one
X 80	story railroad station has a stee				
OF .	The building is brick, but has st	ucco covering	parts o	f the sid	
ICE 292	create quoins at the corners and				'he
FF (8)		e is also a r	emnant o	f an outh	ouse at
L PROTECTION, OFFICE OF NEW JERSEY HERITAGE RSEY 08625 (609) 292 - 2028	the east end of the station.				
jo s					
SCT 862					
0 /					
PR SE					
L PROTECTION LERSEY 08625	·				
N N					
S S	ORIGINAL USE: RR Station	CURRENT	USE:	Vacant	
X X	CONDITION: Fair	INTEGRI	TY:	Good	
ENVIRONME FRENTON, NEW	SIGNIFICANCE: This is significant as the only r		-		
— `	Landing, which once had several.	emaining rail	road sta	tion in M	lays
F 5	Jersey and Seashore Railroad stat				
S K	1920s.	rono una proz	asij aac	CD IIOM C	
IRI					
E		•			
2					
SE	REFERENCES: See general survey	Ribliography	for ful	1	
JER	citations.	Dibliography	IOI IUI	•	
NEW JERSEY DEPARTMENT O CN 402,					
Z					
	NATIONAL REGISTER ELIGIBILITY				
	□ Meets NR Criteria as: □ Object □ Site □ Structure	Part of a Dietrict			
		Iomination Filed — Date			
		.O.E Date		•	
	Does Not Meet NR Criteria				
	RSEY DEPARTMENT OF ENVIRONMENTAL PROTECTION	SURVEY HAMI	TON TOWN		2
OFFICI	E OF NEW JERSEY HERITAGE			ADDITE OTT	
LISTIN	G SURVEY FORM	DATE1/87			

РНОТО

DPF-185B 5/84 INVENTORY # 0112-77 NEG. FILE # 004-24

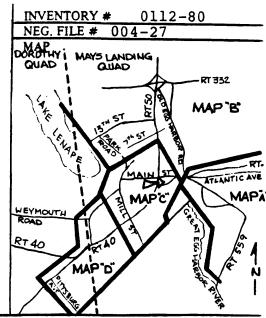
DPF-185B 5/84	РНОТО	INVENTORY # 0112-78 NEG. FILE # 004-25		
3,04	Mays Landing HD, Hamilton Townshi Atlantic County, NJ	MAP DOROTHY! MAYS LANDING		
1		QUAD QUAD RT 352		
		MAP B		
	·	FLA TO STATE OF THE STATE OF TH		
		MAIN ST ATLANTICAN		
36		WEYMOUTH MAPE OF THE MAP		
ITAC		RT 40		
HER		MAP D		
SEY				
W JEI	ADDRESS/DESCRIPTION:			
L PROTECTION, OFFICE OF NEW JERSEY HERITAGE RSEY 08625 (609) 292 - 2028	Remnants of railro	oad bridge. Wooden planks have n trestles appear to be in good		
I, OFFICE OF NI (609) 292 - 2028	condition.			
) FFI(9) 29				
ON, C				
ECTI(8625				
L PROTECTIC JERSEY 08625				
L P				
*				
avironme enton, new	ORIGINAL USE: RR Tracks	CURRENT USE: Ruins		
ENT	CONDITION: N/A	INTEGRITY: N/A		
NEW JERSEY DEPARTMENT OF ENVIRONME CN 402, TRENTON, NE		Jersey and Seashore Railroad on the		
ENT N 40		s Landing in 1880 and continued until		
RTTM		le is also near the site of Kate's or lding site. The riverbank here was		
DEPA	completely altered in the late nin			
SEY 1				
JER	REFERENCES: See narrative for mailroad and Kate's Landing.	nore details on		
NEW				
	NATIONAL REGISTER ELIGIBILITY			
	☐ Meets NR Criteria as: ☐ Object ☐ Site ☐ Structure ☐ Part of a District			
		omination Filed — Date		
	☐ SHPO Opinion — Date ☐ D.(☑ Does Not Meet NR Criteria	O.E Date		
,. NJE	RSEY DEPARTMENT OF ENVIRONMENTAL PROTECTION			
	OF NEW JERSEY HERITAGE	SURVEY HAMILTON TOWNSHIP 0112		
LISTING	G SURVEY FORM	DATE		

LISTING SURVEY FORM

F-185B 84	PHOTO Mays Landing HD, Hamilton Township,	INVENTORY # 0112-79 NEG. FILE # 004-26
	Atlantic County, NJ	DARDHY I MAYS LANDING DALD JALD
		MAP B'
យ		MAIN TO ATLANTIC AVE
SEY HERITAG	- -	RT 40 KAO
ERS		
IE L PROTECTION, OFFICE OF NEW JERSEY HERITAGE IEW JERSEY 08625 (609) 292 - 2028	cottage has a gable roof with its end fac is covered with light green asbestos sidi wide and has a shed roofed porch across t are two over two double hung wooden sash lintels. Exposed rafter ends trim both t	ng. The facade is two bays he first floor. The windows with wood frames and molded
VIRONME NTON, NEW	OMZOZNIE COZY	RRENT USE: Residence FEGRITY: Good
TRE	SIGNIFICANCE: This two story cottage of	the type seen frequently in
NEW JERSEY DEPARTMENT OF ENVIRONME CN 402, TRENTON, NE	South Jersey and elsewhere probably dates century. This is shown as a two story dw across facade, ll Pennington Avenue, on t the same shape and is 119 Cape May Avenue	from after the turn of the elling with one story porch he 1931 Sanborn Atlas. It is
NEW JERSEY I	REFERENCES: See general survey Bibliog citations.	raphy for full
_	NATIONAL REGISTER ELIGIBILITY	
	Meets NR Criteria as: ☐ Object ☐ Site ☐ Structure ☐ Part of	a District
	· ·	d — Date
	☐ Does Not Meet NR Criteria	
	RSEY DEPARTMENT OF ENVIRONMENTAL PROTECTION OF NEW JERSEY HERITAGE SURVEY	HAMILTON TOWNSHIP 0112

DATE __1/87

РНОТО		
Mays Landing HD,	Hamilton	Township,
Atlantic County,	NJ	



ADDRESS/DESCRIPTION: 13 and 15 Pennington. This two family house has a gable roof with its ridgeline parallel to the street. The roof has a wooden box cornice and cornice returns. The overall facade is four bays wide. The windows, including the arch topped windows in the gable ends are two over two double hung sash. The wooden window frames have molded This house has a center chimney and now has two entrance doors lintels. within a shed roofed porch with chamfered posts. Bright green asbestos siding covers the exterior.

ORIGINAL	USE:	
CONDITION	J •	Good

CONDITION:

Residence

CURRENT USE:

Residence

INTEGRITY: Good

SIGNIFICANCE:
This house appears to date from about 1890s and the Hamilton Township Historical Commission deed notes indicate that it was built in 1898. On both the 1906 and 1931 Sanborn Atlases it is shown as a two family, two story house with a porch across the front.

REFERENCES:

See general survey Bibliography for full

citations.

IANOITAN	REGISTER	ELIGIBILITY
----------	----------	-------------

Meets NR Criteria as:	☐ Object ☐	Site Structure	Part of a District	•
☐ Already Listed — Date		DN	omination Filed — Date	
☐ SHPO Opinion — Date			.O.E Date	

☐ Does Not Meet NR Criteria

W JERSEY DEPARTMENT OF ENVIRONMENTAL PROTECTION OFFICE OF NEW JERSEY HERITAGE

SURVEY HAMILTON TOWNSHIP 0112

DATE __1/87

LISTING SURVEY FORM

DPF-185B 5/84	PHOTO Mays Landing HD, Hamilton Township	1120.11EE # 004-20
	Atlantic County, NJ	DAILD EYAM I WHITENOD CALLD CALLD CALLD CETTS CALLD CETTS CALLD CALLD
	•	MAD "B"
		MAIN ST ATLANTICAN
L PROTECTION, OFFICE OF NEW JERSEY HERITAGE RSEY 08625 (609) 292 - 2028	-	RT 40 MAP D T T T T T T T T T T T T T
W JERS	ADDRESS/DESCRIPTION: 10 Page 1975	
I, OFFICE OF NE (609) 292 - 2028	exterior of this two and a half st	t. The windows are replacements and
TION, OFF 25 (609)		
VIRONME L PROTECTIC NTON, NEW JERSEY 08625		
₹ 5		
IVIRONME ENTON, NE	ORIGINAL USE: Residence CONDITION: Excellent	CURRENT USE: Residence INTEGRITY: Poor
ARTMENT OF EN CN 402, TRE	SIGNIFICANCE: The plaque on this leading from 1825. If that is the caltered. It is shown as a two stores facade on both the 1906 and 1931 Same	ry dwelling with porch across the
NEW JERSEY DEPARTMENT OF EN CN 402, TREI	REFERENCES: See general survey I citations.	Bibliography for full
	NATIONAL REGISTER ELIGIBILITY	
	Meets NR Criteria as: ☐ Object ☐ Site ☐ Structure Already Listed — Date ☐ Non	☑ Part of a District mination Filed — Date
).E. — Date
1		
	RSEY DEPARTMENT OF ENVIRONMENTAL PROTECTION OF NEW JERSEY HERITAGE	SURVEY HAMILTON TOWNSHIP 0112

DPF-1858 5/84	PHOTO Mays Landing HD, Hamilton Township	INVENTORY # 0112-82 NEG. FILE # 004-29
	Atlantic County, NJ	DOROTHY! MAYS LANDING,
	-	RT 352 MAP "B"
GE		MAIN ST ATLANTIC AN MAP C' CALL MAP
RSEY HERITA	·	RT 40 MAP O TO
VIRONME L PROTECTION, OFFICE OF NEW JERSEY HERITAGE NTON, NEW JERSEY 08625 (609) 292 - 2028	gable roof on this house. It is the double hung sash windows. An arch A one story porch across the facade chamfered posts topped with lacy by	cross gable breaks the front of the aree bays wide and has two over two topped window fills the cross gable. It has a nearly flat roof supported by tackets and a bracketed cornice. The ontains a panelled door with glass in alar transom above it. White vinyl
VIRONME NTON, NEW	ORIGINAL USE: Residence CONDITION: Good	CURRENT USE: Residence INTEGRITY: Good
NEW JERSEY DEPARTMENT OF EN CN 402, TRE	high. REFERENCES: See general survey H	date it as 1888. Its decorative Jersey gingerbread trim. In 1906
NEW JI	citations.	
	NATIONAL REGISTER ELIGIBILITY ** ** ** ** ** ** ** ** **	☑ Part of a District
	☐ Already Listed – Date ☐ Non	nination Filed - Date
	☐ SHPO Opinion — Date ☐ D.O ☐ Does Not Meet NR Criteria	E Date
	RSEY DEPARTMENT OF ENVIRONMENTAL PROTECTION OF NEW JERSEY HERITAGE	SURVEY HAMILTON TOWNSHIP 0112
LISTING	G SURVEY FORM	DATE1/87

•	Atlantic County, NJ	DOROTHY I MA QUAD	YS LANDING QUAD
		LANGE COLORS	MAP B' MAIN ST ATLANTIC AVE MAPA
JERSEY HERITAGE	·	ROAD II	
L PROTECTION, OFFICE OF NEW JERSEY HERITAGE A JERSEY 08625 (609) 292 - 2028	ADDRESS/DESCRIPTION: 31 Pennington. The gable roof has a one story shed re is three bays wide and contains to The main entrance is in the central porch across the facade.	wo over two double h	rear. The facade ung sash windows.
OF ENVIRONME 2, TRENTON, NEW	ORIGINAL USE: Residence CONDITION: Good	CURRENT USE: INTEGRITY:	Residence
NEW JERSEY DEPARTMENT OF EN CN 402, TRE	SIGNIFICANCE: This house appears the block and the Hamilton Townsh search notes indicating that this when it was 107 Cape May Avenue,	house was built in	sion has deed 1878. In 1906 e as it is today.
		☑ Part of a District omination Filed — Date O.E. — Date	
	☐ Does Not Meet NR Criteria		
	ERSEY DEPARTMENT OF ENVIRONMENTAL PROTECTION E OF NEW JERSEY HERITAGE	SURVEY HAMILTON TOV	VNSHIP 0112
LISTIN	G SURVEY FORM	DATE1/87	

INVENTORY # 0112-83

DPF-185B 5/84 PHOTO

Mays Landing HD, Hamilton Township,
Atlantic County, NJ

PF-185B	PHOTO Mays Landing HD, Hamilton Township	INVENTORY # 0112-84
/84	Atlantic County, NJ	NEG. FILE # 004_31
		QUAD QUAD RT 332
		MAP B'
	-	Etg. 133
		MAIN ST ATLANTIC AVE
Ħ		WEYMOUTH THE MAP
VIRONME L PROTECTION, OFFICE OF NEW JERSEY HERITAGE NTON, NEW JERSEY 08625 (609) 292 - 2028		RT 40
HER		MAP O
SEY		
JER	ADDRESS/DESCRIPTION.	
NEW 28	ADDRESS/DESCRIPTION: 37 Pennington. This	vernacular Gothic house contains som
: OF	rectangular in shape with the narro	in the gable peaks. The house is ow end toward the street. There is a
FICE) 292	arch topped window in the cross gal	ole on the front. There is another
I, OF (609)	roof. The windows are two over two	roofed dormer projects from the rea double hung sash and the foundation
TION 25	is brick. Wooden window frames have	ve molded lintels. The facade is ace is in the south bay of the facade
TEC 086	Within a one story shed roofed porc	ch. There is also a small one story
PRC	wing on the south side. Green asbe	estos siding covers the exterior.
L V JËF		
IME NEV		
IRON TON,	ORIGINAL USE: Residence	CURRENT USE: Residence
NEW JERSEY DEPARTMENT OF ENVIRONME CN 402, TRENTON, NE	CONDITION: Good SIGNIFICANCE:	INTEGRITY: Good
OF 1	This house appears to dat	e from the 1880s and the Hamilton
MENT OI CN 402,	in 1884. Its address was 103 Cape	ed notes indicate that it was built May Avenue in 1906, and in 1931 it
IRTI	had approximately the same shape as	it has today.
DEP/		
SEY		
JER	REFERENCES: See general survey E	sibliography for full
NEW		
	NATIONAL REGISTER ELIGIBILITY	
	☑ Meets NR Criteria as: ☐ Object: ☐ Site ☐ Structure	☑ Part of a District
	☐ Already Listed — Date ☐ Non	
	_	E Date
<u> </u>	Does Not Meet NR Criteria	
	RSEY DEPARTMENT OF ENVIRONMENTAL PROTECTION OF NEW JERSEY HERITAGE	SURVEY HAMILTON TOWNSHIP 0112
	G SURVEY FORM	DATE1/87

DPF-185B 5/84

PHOTO				
Mays	Landing	HD,	Hamilton	Township,
Atlar	ntic Cou	nty,	NJ	

INVENTORY	?# 0112 [‡] 004–33	-86
DOROTHY! MAY	S LANDING	
i	-	RT 332
The state of the s	95 Lb	MAP "B"
AKE LENAPE		RT.
	MAIN ST MAPC	ATLANTIC AVE
WEYMOUTH ROAD		E.
	740	\$5.4 X
MAF	3.0	A N
	[•	\$

ADDRESS/DESCRIPTION:

45 Pennington. The main block of this house is a two and a half story rectangle with a steep pitch gable roof. The neighbor says this house was moved when the railroad tracks went through. It appears to be c. 1860 or perhaps earlier. Most of the windows are replacements, the exterior is covered with white aluminium siding and the one story porch across the facade has been enclosed.

ORIGINAL USE:

Residence

CURRENT USE: INTEGRITY:

Residence

CONDITION:

Excellent

SIGNIFICANCE:

This is a two story ell shaped house with porch across facade on the 1931 Sanborn Atlas. It is the same size and shape on the 1906 Sanborn Atlas. The Hamilton Township Historical Commission has deed search notes indicating that this was built in 1911.

REFERENCES:

See general survey Bibliography for full

citations.

NATIONAL	REGISTER	FITCIBILLIA
	•	

Meets NR Criteria as:	Object Site	Structure	Part of a District	•
Already Listed - Date	<u> </u>	☐ Non	nination Filed — Date _	
SHPO Oninion - Date			E - Date	

Does Not Meet NR Criteria

W JERSEY DEPARTMENT OF ENVIRONMENTAL PROTECTION OFFICE OF NEW JERSEY HERITAGE

SURVEY HAMILTON TOWNSHIP 0112

LISTING SURVEY FORM

DPF-185B 5/84	PHOTO Mays Landing HD, Hamilton Townshi	INVENTORY # 0112-87 NEG. FILE # 004-34
	Atlantic County, NJ	DOROTHY! MAYS LANDING,
	·	QUAD QUAD RT 352
		MAP B'
		The state of the s
		MAIN ST ATLANTIC AVE
ge CE		MEYMOUTH MAPA
RITA	-	RT 40
у не		MAP D'
ERSE		
NEW J	ADDRESS/DESCRIPTION: 28 Pennington. Thi	s rectangular shaped house is one room
E OF 20.2	It appears to date from the early	ts ridgeline prallel to the street. nineteenth century, but most of the
I, OFFICE OF NI (609) 292 - 2028	one story porch across the facade	nium siding covers the exterior. A has been enclosed.
*		
TECT 0862:		
PRO		
3 r 4		
VIRONME 'NTON, NE	ODICINAL LICE.	CURDENT LICE.
	ORIGINAL USE: Residence CONDITION: Excellent	CURRENT USE: Residence INTEGRITY: Poor
OF EI 2, TRI		e only house on this side of the
ENT CN 40	but with a back porch. This is pro	when it is shown with no front porch, bably the house shown as 28 Cape May
ART	dwelling with a porch across almos	on where it appears as a two story t the entire facade. If it is the
Y DEP	A.L. Iszard, county clerk, one of	
ERSE		ng. Bibliography for full
NEW JERSEY DEPARTMENT OF EN CN 402, TRE	citations.	
_	NATIONAL REGISTER ELIGIBILITY	
	☑ Meets NR Criteria as: ☐ Object ☐ Site ☐ Structure	☑ Part of a District
		mination Filed — Date
	☐ Does Not Meet NR Criteria),D, — Date
	RSEY DEPARTMENT OF ENVIRONMENTAL PROTECTION OF NEW JERSEY HERITAGE	SURVEY HAMILTON TOWNSHIP 0112
	G SURVEY FORM	DATE1/87

PHOTO				
Mays	Landing	HD,	Hamilton	Township,
_	ntic Cou			

Residence

INVENTORY # 0112-88
NEG. FILE # 004-35
DORDTHY I MAYS LANDING QUAD QUAD
RT 332 MAP 'B' MAIN ST MAIN ST RT
ATLANTIC AVE
MEYMOUTH MAP'C" CA
RT 40

Residence

ADDRESS/DESCRIPTION:

ORIGINAL USE:

OFFICE OF NEW JERSEY HERITAGE

LISTING SURVEY FORM

Next house north of 28 Pennington. This large Georgian or Federal house appears to date from the late eighteenth or early nineteenth century, but it does not, or at least not in its present It has a cement block foundation. The main block is one room and five bays wide with a gable roof which has its ridgeline parallel to the Three gable roofed dormers project toward the street. windows in the dormers are six over six double hung with segmentally arched upper sash. Fluted pilasters flank each of the dormer windows. Most of the other windows are six over six double hung wooden sash with wooden frames. A one story porch crosses the facade and may be a later It has a hip roof supported by plain doric columns. entrance in the center of the facade is a frontispiece entrance with fluted pilasters and sidelights which are now filled in. There is also a two story flat roofed wing at the rear.

CURRENT USE:

CONDITION: Good -	INTEGRITY: Good
This house was moved to May Avenue was formed. It is shown as the facade on the 1931 Sanborn Atlas. Inear its intersection with Cape May Avenue more than one house.	It was moved from Main street
REFERENCES: See general survey Biblio citations.	ography for full
SHPO Opinion - Date D.O.E Dat	of a District Filed — Date te
☐ Does Not Meet NR Criteria BEY DEPARTMENT OF ENVIRONMENTAL PROTECTION F NEW JERSEY HERITAGE SURVE	HAMILTON TOWNSHIP 0112

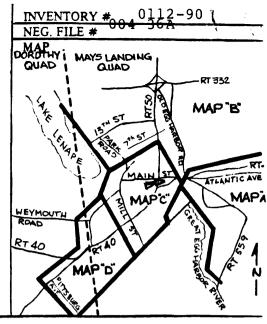
/84	Mays Landing HD Atlantic County	, Hamilton Towns	hip,	NEG. FILE # 0	04-36
	Actancie county	, 110		DOROTHY I MAYS LAI QUAD QUA	NDING
					RT 352
				1	MAP B.
				EL PARTE	7, 51
				JAE JOH	RT.
					MAPA MAPA
GE				ROAD TO	
RITA	·			RT 40	
HE				MAP D	
(SEY					\$ A.
/ JER	ADDRESS/DESCRIPTION:				<u>~</u>
NEW 28		6 Pennington. T	his is a one	story brick	bungalow with
L PROTECTION, OFFICE OF NEW JERSEY HERITAGE RSEY 08625 (609) 292 · 2028	square columns o	n roofed port coc on brick piers su	pport its hip	roof. A si	in porch runs
FICE (292	across the facad	le and part of the over one double	e south side.	The major:	ity of the
I, OFFICE (609) 292	windows are rour	over one double	nung wooden	sasn.	
NOI S					
ECT		•			
L PROTECTION LERSEY 08625					
L P ERS					
Z Z			CURRENT	n HCE.	
ENVIRONME RENTON, NEW	ORIGINAL USE: R CONDITION: Good	esidence	CURRENT INTEGR	rጥህ•	esidence
	SIGNIFICANCE:	ndht - 31 h : 1 +			
T OF	was popular, thi	ndoubtedly built s is shown as a	brick one stop	rv dwelling	with parch on
MENT OI CN 402,	front and port c nothing on the s	ochere at side o	n the 1931 Sai	nborn Atlas:	there is
ART	nothing on the s	ice on the 1900	Samborn Acras	•	
DEP			•		
SEY		_		_	
JER	REFERENCES: S citations.	ee general surve	y Bibliography	for full	
NEW JERSEY DEPARTMENT OF CN 402, 1					
	NATIONAL REGISTER ELIGIBII	LITY			
	Meets NR Criteria as: □ Obje	at Cita Cl Structus	m X Part of a Dietric	mt .	
	Already Listed - Date	<u> </u>	Nomination Filed — Da		
	SHPO Opinion - Date		D.O.E Date		
	Does Not Meet NR Criteria				
	RSEY DEPARTMENT OF ENVIRO	NMENTAL PROTECTION	ormani Hami	LTON TOWNSH	
OFFICE	OF NEW JERSEY HERITAGE		CLIBALA UWW]	TONNOL MOTE	ITE OTTE
	OF NEW JERSET HERITAGE		DATE1/87		

INVENTORY # 0112-89

DPF-185B PHOTO 5/84

PHOTO

Mays Landing HD, Hamilton Township,
Atlantic County, NJ



ADDRESS/DESCRIPTION: 132 Pennington. Light grey wooden clapboards cover the exterior of this two and a half story vernacular Gothic house which is ell shaped. The gable roof has a wooden box cornice and large cornice returns. The windows are two over two double hung wooden sash and the main entrance gives access to the rear leg of the ell. A one story porch crosses the facade and the east side of the front leg of the ell. It has a shed roof with exposed rafter ends. Heavy turned posts with open scrolled brackets support the roof. A wooden balustrade with turned balusters connects the posts. The trim is a deep teal blue.

ORIGINAL USE: CONDITION:

Residence

Excellent

CURRENT USE: INTEGRITY:

Residence Excellent

SIGNIFICANCE:
This is one of the few houses of its type which retains most of the porch details. It appears to date from about the turn the century and in 1931 had the same shape as it has today.

REFERENCES: See general survey Bibliography for full citations. Also Sanborn Atlas, 1931.

•	
Meets NR Criteria as: Object Site	☐ Structure ☐ Part of a District
Already Listed - Date	☐ Nomination Filed — Date
SHPO Opinion - Date	□ D.O.E Date
Does Not Meet NR Criteria	

N JERSEY DEPARTMENT OF ENVIRONMENTAL PROTECTION OFFICE OF NEW JERSEY HERITAGE

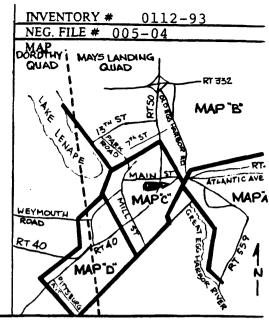
NATIONAL REGISTER ELIGIBILITY

SURVEY HAMILTON TOWNSHIP 0112

LISTING SURVEY FORM

DPF-185B 5/84	PHOTO Mays Landing HD, Hamilton Township		
	Atlantic County, NJ	DOROTHY MAYE	DAUDA QUAD
		4	MAP 'B'
		ELD BE	MAIN ST ATLANTIC AVE
HERITAGE		REYMOUTH ROAD	MAP C C C MAP
ERSEY I		MAP	
L PROTECTION, OFFICE OF NEW JERSEY HERITAGE RSEY 08625 (609) 292 - 2028	ADDRESS/DESCRIPTION: 130 Pennington. Wh side of this one story cottage whi foundation.	ite asbestos siding ch stands on a cemen	now covers the t block
TION, OFFI 25 (609) 2	·		
L PROTECTIC			
*			
VVIRO	ORIGINAL USE: Residence CONDITION: Excellent	CURRENT USE: INTEGRITY:	Residence Good
NEW JERSEY DEPARTMENT OF ENVIRONME CN 402, TRENTON, NE	SIGNIFICANCE: This house probably	dates from the 1930	s.
Y DEPART			
IEW JERSE	REFERENCES: See general survey citations.	Bibliography for ful	1
Z	NATIONAL REGISTER ELIGIBILITY		~
	☐ Meets NR Criteria as: ☐ Object ☐ Site ☐ Structure		
		mination Filed — Date	
	☐ SHPO Opinion — Date ☐ D.0 ☐ Does Not Meet NR Criteria),E, - Date	•
	RSEY DEPARTMENT OF ENVIRONMENTAL PROTECTION OF NEW JERSEY HERITAGE	SURVEY HAMILTON TOWN	NSHIP 0112
	C SUDVEY FORM	DATE 1/87	

PHOTO Mays Landing HD, Hamilton Township, Atlantic County, NJ



ADDRESS/DESCRIPTION: 122 Pennington. This is a one and a half story hip roofed bungalow with hip roofed dormers. A screened porch extends across the first floor and its roof is supported by square columns on brick piers. The facade is three bays wide with the main entrance in the center. Light green aluminium siding covers the exterior.

ORIGINAL USE:

Residence

CURRENT USE:

Residence

Fair

CONDITION: Excellent

INTEGRITY:

SIGNIFICANCE:

This probably dates from the 1930s and is typical of many houses built at that time. This building exhibits few additions other than the aluminum siding.

REFERENCES:

See general survey Bibliography for full

citations.

NATIONAL REGIS	TER E	LIGIR	HITY
----------------	-------	-------	------

Meets NR Criteria as:	Object Site	☐ Structure	2 Part of a District	•
Already Listed - Date		□ Nom	ination Filed – Date	
SHPO Opinion - Date		_ □ D.O.	E Date	

Does Not Meet NR Criteria

W JERSEY DEPARTMENT OF ENVIRONMENTAL PROTECTION OFFICE OF NEW JERSEY HERITAGE

SURVEY HAMILTON TOWNSHIP 0112

LISTING SURVEY FORM

PF-185B /84	PHOTO Mays Landing HD, Hamilton Townshi	INVENTORY # 0112-94 NEG. FILE # 005-05
	Atlantic County, NJ	DOROTHY! MAYS LANDING
	·	CAUD CAUD
		MAP B
		The state of the s
		The state of the s
		MAIN ST ATLANTIC AVE
ш		MAPA"
L PROTECTION, OFFICE OF NEW JERSEY HERITAGE RSEY 08625 (609) 292 - 2028		ROAD TO
IERI	·	RT 40
EY F		MAP D
ERS		
EW J		use on this section of the east side
OF NE - 2028	of Pennington before RR track. Un of this two and a half story gable	usual wood siding covers the exterior roofed house. It appears to be an
ICE (attempt to smooth off the original	clapboards. The ridge line of the
I, OFFICE (609) 292	wing at rear with a shed roofed ad	
10N,	two bays wide and the main entrance	e is within a shed roofed irst floor. The windows are two over
ECTI 3862:	two double hung wood sash surround	
ROT EY (lintels.	
L PROTECTIC		
EV.		
N, N	ORIGINAL USE: Residence	CURRENT USE: Residence
VVIRONME ENTON, NEW	CONDITION: Fair	INTEGRITY: Good
NEW JERSEY DEPARTMENT OF EN CN 402, TRE	SIGNIFICANCE: This is probably c.	1870 and is probably the house shown
NT 0 402,	as 104 Pennington on the 1931 Sanb with porch across front, indicatin	orn Atlas as a two story dwelling
CN	with polen deloss flone, indicatin	g chac it has had lew changes.
PAR		
r de		
RSE		Bibliography for full
W JE	citations.	
NE		
	NATIONAL REGISTER ELIGIBILITY	
	✓ Meets NR Criteria as: ☐ Object ☐ Site ☐ Structure	
		mination Filed — Date
	☐ SHPO Opinion — Date ☐ D.C).E Date
, ,	RSEY DEPARTMENT OF ENVIRONMENTAL PROTECTION	
	OF NEW JERSEY HERITAGE	SURVEY HAMILTON TOWNSHIP 0112
LISTING	G SURVEY FORM	DATE1/87

DPF-185B 5/84

INVENTORY #

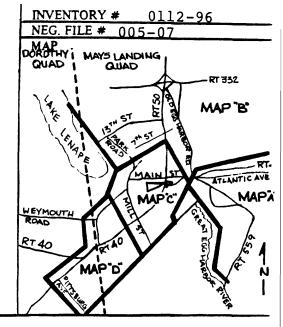
0112 - 95

РНОТО

DPF-185B

PHOTO				
Mays	Landing	HD,	Hamilton	Township

Mays Landing HD, Hamilton Township, Atlantic County, NJ



ADDRESS/DESCRIPTION:

109 Pennington. This ell shaped house with gable roof has some stick style elements including knee braces at the roof line and exposed rafter ends. Most of the windows are two over two double hung sash with wooden frames which have molded lintels. Light gray asbestos siding covers the exterior. The shed roofed sun porch extends to the front and contains the main entrance.

ORIGINAL USE:

Residence

Excellent

CURRENT USE: INTEGRITY:

Residence Fair

CONDITION:
SIGNIFICANCE:

The original decorative gable end fill is a nice example of the bargeboard trim frequently found in South Jersey. It appears to date from near the turn of the century and although the porch has been enclosed, the basic shape of the house has not been altered since the 1930s.

REFERENCES:

See general survey Bibliography for full

☐ D.O.E. - Date___

citations.

NATIONAL	REGIS	TER	ELI	GIBII	$\mathbf{I}\mathbf{T}\mathbf{Y}$
	•				

Meets NR Criteria as:	Object Site	☐ Structure	Part of a District	•
☐ Already Listed — Date		☐ Nor	nination Filed - Date	

☐ SHPO Opinion — Date _____ ☐ Does Not Meet NR Criteria

N JERSEY DEPARTMENT OF ENVIRONMENTAL PROTECTION OFFICE OF NEW JERSEY HERITAGE

SURVEY HAMILTON TOWNSHIP 0112

LISTING SURVEY FORM

DATE $_{1/87}$

DPF-185B 5/84	РНОТО	INVENTOR	
3,04	Mays Landing HD, Hamilton Townsh Atlantic County, NJ	IP,	# 005-08
	Actancia Country, No	QUAD	QUAD RT 352
		14.	MAP B
		1	ST ST & ST
	-	TEL PAR	
		1	MAIN ST ATLANTIC AVE
ਬ		WEYMOUTH	MAPA MAPA
TAG		ROAD TO	
HERI		RT 40	PO
SEY			
JER	A DDD FSC (DFSCD DTION)		\$
NEW 28		ght green asbestos s	
L PROTECTION, OFFICE OF NEW JERSEY HERITAGE RSEY 08625 (609) 292 - 2028	one and a half story cottage. The street. The facade is three bays	wide and the entran	ce is in the center
FICE (of the facade within a one bay wi	de entrance porch wi	th gable roof.
N, OF (609			
:T10 625			
OTEC 7 08			
L PROTECTIC			
¥ JË			
NME V, NE	Residence		Residence
VIRO	ORIGINAL USE: Excellent CONDITION:	CURRENT USE: INTEGRITY:	Good
F EN TRE	SIGNIFICANCE: The basic shape an	d appearance of this	
<u> </u>	l to that of many built in the 1930		addrage on the
402 402	to that of many built in the 1930 1931 Sanborn Atlas there is a rec	s. However, at this tangular two story d	welling with a
CN 402		s. However, at this tangular two story d	welling with a
PARTMENT (CN 402	1931 Sanborn Atlas there is a rec porch across the facade. The pres	s. However, at this tangular two story d	welling with a
Y DEPARTMENT (CN 402	1931 Sanborn Atlas there is a rec porch across the facade. The pres	s. However, at this tangular two story d	welling with a
ERSEY DEPARTMENT (CN 402	1931 Sanborn Atlas there is a recoporch across the facade. The presafter that time. REFERENCES: See general survey	s. However, at this tangular two story d	welling with a edly dates from
EW JERSEY DEPARTMENT (CN 402	1931 Sanborn Atlas there is a rec porch across the facade. The pres after that time.	etangular two story dent building undoubt	welling with a edly dates from
NEW JERSEY DEPARTMENT OF ENVIRONME CN 402, TRENTON, NEW	1931 Sanborn Atlas there is a recoporch across the facade. The presafter that time. REFERENCES: See general survey citations.	etangular two story dent building undoubt	welling with a edly dates from
NEW JERSEY DEPARTMENT (1931 Sanborn Atlas there is a recoporch across the facade. The presafter that time. REFERENCES: See general survey citations. NATIONAL REGISTER ELIGIBILITY	etangular two story described and the story described as a second story of the story described as a second	welling with a edly dates from
NEW JERSEY DEPARTMENT (1931 Sanborn Atlas there is a recoporch across the facade. The presafter that time. REFERENCES: See general survey citations. NATIONAL REGISTER ELIGIBILITY Meets NR Criteria as: Object Site Structure	etangular two story dent building undoubted Bibliography for fu	welling with a edly dates from
NEW JERSEY DEPARTMENT (1931 Sanborn Atlas there is a recoporch across the facade. The presafter that time. REFERENCES: See general survey citations. NATIONAL REGISTER ELIGIBILITY Meets NR Criteria as: Object Site Structure Already Listed - Date	etangular two story described and the story described as a second story of the story described as a second	welling with a edly dates from
NEW JERSEY DEPARTMENT (1931 Sanborn Atlas there is a recoporch across the facade. The presafter that time. REFERENCES: See general survey citations. NATIONAL REGISTER ELIGIBILITY Meets NR Criteria as: Object Site Structure Already Listed - Date Date Date Does Not Meet NR Criteria	Ss. However, at this stangular two story disent building undoubt. Bibliography for further and a District. Formination Filed - Date	welling with a edly dates from
W JE	1931 Sanborn Atlas there is a recoporch across the facade. The presafter that time. REFERENCES: See general survey citations. NATIONAL REGISTER ELIGIBILITY Meets NR Criteria as: Object Site Structure Already Listed - Date	Ss. However, at this stangular two story disent building undoubt. Bibliography for further and a District. Formination Filed - Date	welling with a edly dates from
₩ JE OFFICE	1931 Sanborn Atlas there is a recoporch across the facade. The presafter that time. REFERENCES: See general survey citations. NATIONAL REGISTER ELIGIBILITY Meets NR Criteria as: Object Site Structure Already Listed - Date Date Does Not Meet NR Criteria RSEY DEPARTMENT OF ENVIRONMENTAL PROTECTION	S. However, at this stangular two story disent building undoubt. Bibliography for further building by Bibliography further building by Bibl	welling with a edly dates from

L PROTECTION, OFFICE OF NEW JERSEY HERITAGE

CN 402, TRENTON, NEW JERSEY 08625 (609) 292 - 2028

NEW JERSEY DEPARTMENT OF ENVIRONME

-	INVENTO	RY# 0	112-98	
C	MAP	DHICHAJ EYA QUAD		
	LAKE LENDON	ST ST ST	KT	AP "B"
	ELAPE	MAIN		- RT-
- '	NEYMOUTH ROAD	MAI TRAO	CA THE	MAPA
		40°5" /	S HARRY	\$55 A 2 -

ADDRESS/DESCRIPTION:

This is the next house to the south of lll Pennington. A gable roof tops this vernacular Gothic house that probably dates from about 1890. The roof has a wooden box cornice and cornice returns. The house is an ell shape and light grey wooden clapboards cover the exterior. The trim is a darker shade of grey. What appears to be the original window remains in the gable end facing the street. This facade is two bays wide. A hip roofed porch across the facade and the north side of the ell is now enclosed as a sun porch. Most of the first and second floor windows appear to be replacements.

ORIGINAL USE: Residence CONDITION: Excellent CURRENT USE: Residence
INTEGRITY: Good

SIGNIFICANCE:

This house appears to date from near the turn of the century, and is shown as an ell shaped two story dwelling with porch across the front and side on the 1931 Atlas.

REFERENCES: See general survey Bibliography for full citations.

Meets NR Criteria as: ☐ Object ☐ Site

NATIONAL REGISTER ELIGIBILITY

bject Site Structure Part of a District

☐ Already Listed - Date _____ ☐ Nomination Filed - Date _____

☐ SHPO Opinion - Date _____ ☐ D.O.E. - Date _____

Does Not Meet NR Criteria

W JERSEY DEPARTMENT OF ENVIRONMENTAL PROTECTION OFFICE OF NEW JERSEY HERITAGE

SURVEY HAMILTON TOWNSHIP 0112

OFFICE OF NEW JERSET HERITAGE

DATE __1/87

LISTING SURVEY FORM

W JERSEY DEPARTMENT OF ENVIRONMENTAL PROTECTION OFFICE OF NEW JERSEY HERITAGE

Already Listed - Date _____

SHPO Opinion - Date ___

Does Not Meet NR Criteria

SURVEY HAMILTON TOWNSHIP 0112

Nomination Filed - Date _____

☐ D.O.E. — Date____

LISTING SURVEY FORM

DATE -1/87

MAPA

DPF-1858 5/84	PHOTO Mays Landing HD, Hamilton Townsh:		ENTORY # 0112-101 F. FILE # 005-12
•	Atlantic County, NJ	DORDI QUA	
			RT 352
			1 8
			The state of the s
			MAIN ST ATLANTIC AVE
rage		ROAD ROAD	UTA PE
HERL		RT 40	MAP O
L PROTECTION, OFFICE OF NEW JERSEY HERITAGE RSEY 08625 (609) 292 - 2028		/	
ЕМ ЈЕ	ADDRESS/DESCRIPTION: On the West side of	f Farragut at in	tersection with Taylor.
OF NI - 2028	This house is a rectangular shape street. An arch topped window fi	with gable roof	whose end faces the
I, OFFICE OF NI (609) 292 - 2028	bays wide and most of the windows sash. A one story enclosed porch	across the faca	de has a shed roof with
ON, OO	bracketed cornice. The exterior	is white wooden	clapboard.
FECTI 08625			
L PROTECTIC LERSEY 08625			
ਜ਼ ₹ ,ਦ			
avironme enton, new	Residence ORIGINAL USE: Good	CURRENT US	Residence E: Good
KENT	CONDITION:	INTEGRITY:	he 1931 Sanborn Atlas
NEW JERSEY DEPARTMENT OF EN CN 402, TRE	SIGNIFICANCE: when it was a two story dwelling front and side. It is similar in in Mays Landing and other South J century.	with a one story shape and style	porch across the to many houses built
PART			
ЕУ DE			
7.6			
VEW JERS	REFERENCES: See general survey citations.	Bibliography fo	r full
NEW JERS		Bibliography fo	r full
NEW JERS	Citations. NATIONAL REGISTER ELIGIBILITY Meets NR Criteria as: Object Site Structure	☑ Part of a District	
NEW JERS	Citations. NATIONAL REGISTER ELIGIBILITY Meets NR Criteria as: Object Site Structure Already Listed - Date	Part of a District Comination Filed — Date	
NEW JERS	Citations. NATIONAL REGISTER ELIGIBILITY Meets NR Criteria as: Object Site Structure Already Listed - Date	☑ Part of a District	
, , <u>,</u>	Citations. NATIONAL REGISTER ELIGIBILITY Meets NR Criteria as: Object Site Structure Already Listed — Date	Part of a District Iomination Filed — Date O.E. — Date	

DPF-1858 5/84	PHOTO Mays Landing HD, Hamilton Township Atlantic County, NJ	MAP .	# 0112-102 # 005-13 WS LANDING QUAD RT =322 MAP 'B'
JERSEY HERITAGE	. ADDRESS (DESCRIPTION)	REYMOUTH ROAD RT 40	MAIN STO ATLANTIC AVE MAPA RTA ATLANTIC AVE MAPA RTA ATLANTIC AVE NA ATLANTIC AVE NA
VIRONME L PROTECTION, OFFICE OF NEW JERSEY HERITAGE NTON, NEW JERSEY 08625 (609) 292 - 2028	ADDRESS/DESCRIPTION: block 747, lot 3,. Revival house is two and a half stricts ridge line parallel to the stricts the street. Wide wooden clapboard Most of the windows are six over of three bays wide and the windows are entrance is in the central bay considelights beside it. Heavy Dorict story porch across the facade.	ories high with a geet. Two gable roos painted white cover of the country sash e set in pairs in etains a single Fren	able roof which has fed dormers face er the exterior. The facade is ach bay. The main ch door with
	ORIGINAL USE: Residence CONDITION: Excellent	CURRENT USE: INTEGRITY:	Residence Excellent
NEW JERSEY DEPARTMENT OF EN CN 402, TRE	Although this house in the of many built in the 1920s and 1930 house shown on this site in 1931 where small entrance porch located here. radical alterations or has been more	Os, it does not app hen there was a one Therefore, unless	ear to be the story house with it has undergone
VEW JERSEY	REFERENCES: See general survey is citations.	Bibliography for fu	11
Z	NATIONAL REGISTER ELIGIBILITY		
	Meets NR Criteria as: □ Object □ Site □ Structure Already Listed − Date □ Nor SHPO Opinion − Date □ □ D.O Does Not Meet NR Criteria		
	RSEY DEPARTMENT OF ENVIRONMENTAL PROTECTION OF NEW JERSEY HERITAGE	SURVEY_HAMILTON TOW	NNSHIP 0112
	G SURVEY FORM	DATE	

DPF-1858	РНОТО	INVENTORY # 0112-103
5/84	Mays Landing HD, Hamilton Township Atlantic County, NJ	NEG. FILE # 005-14
		QUAD QUAD RT 332
		MAP B'
	-	EL LONG TO SERVICE TO
		MAIN ST ATLANTIC AVE
36		WEYMOUTH ROAD CO
L PROTECTION, OFFICE OF NEW JERSEY HERITAGE RSEY 08625 (609) 292 - 2028		RT 40
SY HE		MAP D
JERSI		
NEW		two and a half story house has a
I, OFFICE OF NI (609) 292 - 2028	bays wide with the entrance in the	to the street. The facade is three central bay. Some of the openings
) 29 9) 29	siding covers the exterior. A one	ing at the rear. Light green asbesto story porch crosses the facade and a
ON, O		Chamfered posts and open brackets
recti 08625	support the roof.	
VIRONME L PROTECTIC NTON, NEW JERSEY 08625		
A JE		
VIRONME NTON, NE	Residence	Residence
	ORIGINAL USE: Good CONDITION:	CURRENT USE: Fair INTEGRITY:
OF EN 2, TRI	SIGNIFICANCE: This appears to be has undergone some alterations over	the years. However, there is no
ENT N 40		ere was a house on this site in 1906
ARTM	Atlas. The front section of this	as 113 Farragut on the 1931 Sanborn lwelling is two stories high with a
OEP	porch across the front and side. A at rear of varying heights. This	At that time there were two sections nouse may have been moved.
NEW JERSEY DEPARTMENT OF EN CN 402, TRE	REFERENCES: See general survey is citations.	Bibliography for full
~	NATIONAL REGISTER ELIGIBILITY	
	☑ Meets NR Criteria as: ☐ Object ☐ Site ☐ Structure	Part of a District
	Already Listed - Date Non	
	☐ SHPO Opinion — Date ☐ D.O ☐ Does Not Meet NR Criteria	E Date
	RSEY DEPARTMENT OF ENVIRONMENTAL PROTECTION	UNITED MOUNCHED 0112
	OF NEW JERSEY HERITAGE	SURVEY HAMILTON TOWNSHIP 0112
I ICTINO	C SUDVEY FORM	DATE $1/87$

PHOTO				
Mays	Landing	HD,	Hamilton	Township,
Atlaı	ntic Cour	nty,	NJ	

	INVENTOR	Y# 0	112-10) 4
	NEG. FILE	<u># 005-</u>	15	
DC	MAP PROTHY! MA	YS LANDING QUAD	Ţ	GT 714
	TAKE LENDA	IST ST B	A STATE OF THE PARTY OF THE PAR	RT 352
	ELAPE	17 51 MAU	74	ATLANTIC AVE
R	EYMOUTH PAD	Mi Mi	Gred Care	MAP
K)		P D	EGG HAW	\$ 1 1
1/		A		*

ADDRESS/DESCRIPTION: 105 Farragut. This irregularly shaped house appears to date from c. 1890. It has a gable roof with a cross gable at the south end of the facade which contains an arched topped window. The facade is four bays wide and has two over two double hung windows on the second The windows on the first floor are full length and the lower sash contains four lights. The main entrance contains a door with glass in the upper half and is topped with a rectangular transom. aluminium siding covers the exterior. A stick style porch crosses the facade and a part of the north side. Chamfered posts with stick brackets support its roof.

ORIGINAL U	SE:
------------	-----

Residence

CURRENT USE: INTEGRITY:

Residence

Good

CONDITION:

Excellent

SIGNIFICANCE: The 1931 Sanborn Atlas shows 105 Farragut as a two story dwelling of square shape with a porch across the facade and side. its neighbor, this house appears to be older than 1908, when it first appears on a known map. However, it could have been built after the

construction of the railroad, or it may have been moved.

REFERENCES:

See general survey Bibliography for full

citations.

NATIONAL REGISTER	ELIGIBILITY
-------------------	-------------

Meets NR Criteria as:	Object Site	☐ Structure	Part of a District	•
☐ Already Listed - Date		☐ Non	nination Filed — Date	
☐ SHPO Opinion — Date		_ □ D.0	.E Date	

Does Not Meet NR Criteria

W JERSEY DEPARTMENT OF ENVIRONMENTAL PROTECTION OFFICE OF NEW JERSEY HERITAGE

SURVEY HAMILTON TOWNSHIP 0112

LISTING SURVEY FORM

DPF-185B 5/84	PHOTO Mays Landing HD, Hamilton Township Atlantic County, NJ	INVENTORY # 0112-105 NEG. FILE # 001-16 MAP DOROTHY: MAYS LANDING QUAD QUAD
		MAIN ST ATLANTIC AVI
JERSEY HERITAGE		WEYMOUTH THE MAP'C" CAS AND CONTROL OF STATE OF
L PROTECTION, OFFICE OF NEW JERSEY HERITAGE ERSEY 08625 (609) 292 - 2028	of this one and a half story bunga	e aluminium siding covers the exteric low which stands on a cement block th exposed rafter ends project from
NEW JERSEY DEPARTMENT OF ENVIRONME LPROTECTION CN 402, TRENTON, NEW JERSEY 08625	ORIGINAL USE: Residence CONDITION: Excellent SIGNIFICANCE: This house, another typic defintely shown at this address as across the facade on the 1931 Sanbarragut Avenue was still called Residence	orn Atlas, when this section of
NEW JERSEY DEPAR	indicate that it was built about 1	925. Bibliography for full
		Part of a District mination Filed — Date Date
	RSEY DEPARTMENT OF ENVIRONMENTAL PROTECTION OF NEW JERSEY HERITAGE	SURVEY HAMILTON TOWNSHIP 0112
I ICTIN	COMMENTARY	DATE 1/87

DPF-185B 5/84	PHOTO Mays Landing HD, Hamilton Township,	INVENTOR NEG. FILE	# 005-17	_
	Atlantic County, NJ	DORDHY! M	AYS LANDING QUAD RT 332	_
		LA TE LEVADE	MAP B	- T.
' HERITAGE		WEYMOUTH ROAD	MAINTE ATLANTIC AV	
JERSEY	ADDRESS (DESCRIPTION)	N. S.		<u> </u>
L PROTECTION, OFFICE OF NEW JERSEY HERITAGE JERSEY 08625 (609) 292 - 2028	ADDRESS/DESCRIPTION: ll Farragut (now attached to the brick Georgian Revival house is two and a hall roof from which three gable roofed dormers problem of the strimmed with large dentils. The and the facade is five bays wide. The window hung sash with stone keystones above them. A facade is now enclosed. Fluted columns support frieze trimmed with triglyphs. A rounded met projects from the main house on the south side.	f storie oject. The brick of are ni to one store the real two stores.	s high with a hip The cornice of the is a light orange ne over one double ry porch across the oof which has a	į
/IRONME	ORIGINAL USE: Municipal CURREN CONDITION: Good INTEGR	T USE:	Municipal Good	
NEW JERSEY DEPARTMENT OF ENVIRONME L PROTECTIC CN 402, TRENTON, NEW JERSEY 08625	SIGNIFICANCE: Both the 1906 and 1931 Sanborn the Sherriff's dwelling. This building is 1i 1981 Survey sheet. UTM references are given This is a fairly elaborate version of Colonia the County Complex. This building replaced to dwelling which was moved in about 1910 to becar A close examination of the 1906 & 1931 shows masonry with slightly different shape. REFERENCES: See general survey Bibliograph citations especially Sanborn atlases	Atlases sted as as 18/52; l Revival he earlie ome the the later	show this site as #0112-52 7 on 3580/4366750. 1 and is part of er sherriff's Catholic Rectory. r house to be	-
	NATIONAL REGISTER ELIGIBILITY			

☐ Structure

Part of a District

☐ Nomination Filed — Date ____

DATE __1/87

SURVEY HAMILTON TOWNSHIP 0112

☐ D.O.E. - Date_

LISTING SURVEY FORM

☑ Meets NR Criteria as: ☐ Object ☐ Site

Already Listed - Date _____

W JERSEY DEPARTMENT OF ENVIRONMENTAL PROTECTION

☐ SHPO Opinion - Date _

OFFICE OF NEW JERSEY HERITAGE

Does Not Meet NR Criteria

L PROTECTION, OFFICE OF NEW JERSEY HERITAGE RSEY 08625 (609) 292 - 2028	hip roofed building of random be and historically important build	ehind 11 Farragut. Thi rownstone. This is an ding in Mays Landing.	architecturally The facade facing
J.E.	the interior courtyard is five but one is barred. Some remnants interior.	bays wide and most wind s of the original cells	ows are boarded, remain on the
TRONI TON, P	ORIGINAL USE: Jail CONDITION: Good	CURRENT USE: INTEGRITY:	Vacant
NEW JERSEY DEPARTMENT OF ENVIRONME CN 402, TRENTON, NEW	SIGNIFICANCE: This and addition early twentieth century according the building was a design of The most important mid-nineteenth converts are probably the dome of Andalusia. The last two were Grand who is credited with bringing the REFERENCES: Biographical Dictions by Tatman and Moss, 1860, other sources as listed in	omas Ustick Walter, one entury architects. Walthe U.S. Capitol, Girar reek Revival designs for its - To continuation stionary of Philadelphia 1870 census, Sanborn At	a jail in the Sanborn Atlases. of America's ter's best known d College, and r Nicholas Biddle heet - Architects
	NATIONAL REGISTER ELIGIBILITY		
	•	ture Part of a District Nomination Filed — Date D.O.E. — Date	
	RSEY DEPARTMENT OF ENVIRONMENTAL PROTECTION OF NEW JERSEY HERITAGE	SURVEY HAMILTON TOW	NSHIP 0112
LISTING	G SURVEY FORM	DATE1/87	

INVENTORY #

DPF-185B 5/84

PHOTO

Mays Landing HD, Hamilton Township, Atlantic County, NJ

Mays Landing HD, Hamilton Township, Atlantic County, NJ

Continued from Significance of #107: architectural style to America. Walter also designed a number of prisons including Moyamensing in Philadelphia. Research by Sandra L. Tatman and Roger W. Moss indicate that the Mays Landing jail, built long before Walter became involved with the U.S. Capitol, may be his only extant prison design.

In 1860 Benjamin Gaskill was the jail keeper. According to

In 1860 Benjamin Gaskill was the jail keeper. According to the 1870 census Elisha Hudson was the jail keeper at that time and apparently lived there with his wife, four children and three prisoners. Two of the prisoners were German and one was Polish. Ten years later John Risley was the jailer (See continuation sheet.) and the jail held six prisoners, all but one of whom had been born in foreign countries.

DPF-185B 5/84	РНОТО		NVENTORY # 0112-108
5/64	Mays Landing HD, Hamilton Town Atlantic County, NJ	ISIIIU,	NEG. FILE # 001-19
			RUTHY MAYS LANDING QUAD
			RT 352
			MAP'B'
			13 7-5
			73.
			MAIN ST ATLANTICA
<u> </u>		W	MAP'C MA
ITA(1	40
IER			The state of the s
EY I			MAP 0
ERS			
L PROTECTION, OFFICE OF NEW JERSEY HERITAGE RSEY 08625 (609) 292 - 2028	ADDRESS/DESCRIPTION: Power Plant.	This low rectangu	lar building of light
F N 2028	yellow brick has a flat roof w	ith overhanging e	eaves trimmed with large
CE C	dentils. A glass enclosed sec stack stands outside the north		ve the roof and a round ding. The round sectio
I, OFFICE OF NI (609) 292 - 2028	of the stack stands on a squar		
S (S)			
CTIC 625			
OTE 7 08			
L PROTECTIC			
3	•		
ME NEV			
VVIRONME ENTON, NEW	ORIGINAL USE: Utlity	CURRENT	
ENT	CONDITION: Good -	INTEGRIT	Y: Good
NEW JERSEY DEPARTMENT OF EN CN 402, TRI			s boiler room in the
NT (40)	center, shows on the 1931 Sanbostack on the 1906 Sanborn Atla		
TME	enlarged in the early twentiet		ac the facility was
PAR			
Y DE			
RSE	REFERENCES: See general sur	vey Bibliography	for full
v JE	citations.		
S. E.			
	NATIONAL REGISTER ELIGIBILITY		
	Meets NR Criteria as: Object Site Stru	cture Part of a District	•
	Already Listed - Date	☐ Nomination Filed — Date	
	SHPO Opinion - Date	☐ D.O.E Date	
	☐ Does Not Meet NR Criteria		
	RSEY DEPARTMENT OF ENVIRONMENTAL PROTECTION	CIRVEY HAMTI.	TON TOWNSHIP 0112
OFFICE	OF NEW JERSEY HERITAGE		
LISTING	G SURVEY FORM	DATE1/87	

/84	Mays Landing HD, Hamilton Townsh	ip,	NEG. FILE	# 005-20	
	Atlantic County, NJ	/c	MAP MA	YS LANDING ,	
		<u> </u>	QUAD	CALLO	
		j	. \	-	RT 332
			14	8/8/	MAP "B"
			1	TH ST & B	WWW 5
			18	13 7 51 1	
	•		14		
			1	MAINET	RI
			1.		ATLANTIC AVE
		İ		MAPC /	MAP
S		 	EYMOUTH TO AND		E. C.
T		i	- "		[2]
33	•	15	740	RTAU V	
H			MA	PD	製 食
ΕY			1		3 p
RS			N. Villes	X	
JE JE	ADDRESS/DESCRIPTION.				
E	ADDRESS/DESCRIPTION: 215 Farragut. Th	is one and a	half sto	ory bungal	ow has a
N 80	gable roof with gerkin head. A si				
OF NE - 2028	front. The facade is three bays				
CE 32	small sun porch. White aluminium				
FE (the windows are six over one doub			acci ici.	11000
I, OFFICE (609) 292	0.00				
z e					
25	•				
23 88 86.					
E.					
PRC					
L PROTECTION, OFFICE OF NEW JERSEY HERITAGE RSEY 08625 (609) 292 - 2028					
3					
3					
3					
3	ORIGINAL USE: Residence	CURRENT		Residenc	:e
3	ORIGINAL USE: Residence CONDITION: Good	CURRENT INTEGRI		Residenc Fair	:e
environme Renton, New je	1.002 401100				e.
F ENVIRONME TRENTON, NEW JE	CONDITION: Good SIGNIFICANCE: This house probabl	INTEGRI	TY:	Fair 930. Its	gerkin
F ENVIRONME TRENTON, NEW JE	CONDITION: Good SIGNIFICANCE: This house probabl head roof adds a touch of variety	INTEGRI y dates from . This is sh	TY: about 19 own as a	Fair 930. Its a one stor	gerkin
F ENVIRONME TRENTON, NEW JE	CONDITION: Good SIGNIFICANCE: This house probabl head roof adds a touch of variety dwelling with a porch at the corn	y dates from This is sher on the 193	TY: about 19 own as a 1 Sanbon	Fair 930. Its a one stor rn Atlas,	gerkin
F ENVIRONME TRENTON, NEW JE	CONDITION: Good SIGNIFICANCE: This house probabl head roof adds a touch of variety dwelling with a porch at the corn indicating that except for the si	y dates from This is sher on the 193	TY: about 19 own as a 1 Sanbon	Fair 930. Its a one stor rn Atlas,	gerkin
F ENVIRONME TRENTON, NEW JE	CONDITION: Good SIGNIFICANCE: This house probabl head roof adds a touch of variety dwelling with a porch at the corn	y dates from This is sher on the 193	TY: about 19 own as a 1 Sanbon	Fair 930. Its a one stor rn Atlas,	gerkin
F ENVIRONME TRENTON, NEW JE	CONDITION: Good SIGNIFICANCE: This house probabl head roof adds a touch of variety dwelling with a porch at the corn indicating that except for the si	y dates from This is sher on the 193	TY: about 19 own as a 1 Sanbon	Fair 930. Its a one stor rn Atlas,	gerkin 'Y
F ENVIRONME TRENTON, NEW JE	CONDITION: Good SIGNIFICANCE: This house probabl head roof adds a touch of variety dwelling with a porch at the corn indicating that except for the si	y dates from This is sher on the 193	TY: about 19 own as a 1 Sanbon	Fair 930. Its a one stor rn Atlas,	gerkin 'Y
F ENVIRONME TRENTON, NEW JE	CONDITION: Good SIGNIFICANCE: This house probabl head roof adds a touch of variety dwelling with a porch at the corn indicating that except for the sitime it was built.	INTEGRI y dates from This is sh er on the 193 ding it has c	TY: about 19 own as a 1 Sanbon hanged 1	Fair 930. Its a one stor rn Atlas, little fro	gerkin 'Y
F ENVIRONME TRENTON, NEW JE	CONDITION: Good SIGNIFICANCE: This house probable head roof adds a touch of variety dwelling with a porch at the corn indicating that except for the sit time it was built. REFERENCES: See general survey	INTEGRI y dates from This is sh er on the 193 ding it has c	TY: about 19 own as a 1 Sanbon hanged 1	Fair 930. Its a one stor rn Atlas, little fro	gerkin
F ENVIRONME TRENTON, NEW JE	CONDITION: Good SIGNIFICANCE: This house probabl head roof adds a touch of variety dwelling with a porch at the corn indicating that except for the sitime it was built.	INTEGRI y dates from This is sh er on the 193 ding it has c	TY: about 19 own as a 1 Sanbon hanged 1	Fair 930. Its a one stor rn Atlas, little fro	gerkin
F ENVIRONME TRENTON, NEW JE	CONDITION: Good SIGNIFICANCE: This house probable head roof adds a touch of variety dwelling with a porch at the corn indicating that except for the sit time it was built. REFERENCES: See general survey	INTEGRI y dates from This is sh er on the 193 ding it has c	TY: about 19 own as a 1 Sanbon hanged 1	Fair 930. Its a one stor rn Atlas, little fro	gerkin
environme Renton, New je	CONDITION: Good SIGNIFICANCE: This house probable head roof adds a touch of variety dwelling with a porch at the corn indicating that except for the sit time it was built. REFERENCES: See general survey citations.	INTEGRI y dates from This is sh er on the 193 ding it has c	TY: about 19 own as a 1 Sanbon hanged 1	Fair 930. Its a one stor rn Atlas, little fro	gerkin
F ENVIRONME TRENTON, NEW JE	CONDITION: Good SIGNIFICANCE: This house probable head roof adds a touch of variety dwelling with a porch at the corn indicating that except for the sit time it was built. REFERENCES: See general survey	INTEGRI y dates from This is sh er on the 193 ding it has c	TY: about 19 own as a 1 Sanbon hanged 1	Fair 930. Its a one stor rn Atlas, little fro	gerkin 'Y
F ENVIRONME TRENTON, NEW JE	CONDITION: Good SIGNIFICANCE: This house probable head roof adds a touch of variety dwelling with a porch at the cornindicating that except for the sitime it was built. REFERENCES: See general survey citations.	y dates from This is shor on the 193 ding it has c	about 19 own as a 1 Sanbon hanged 1	Fair 930. Its a one stor rn Atlas, little fro	gerkin
F ENVIRONME TRENTON, NEW JE	SIGNIFICANCE: This house probable head roof adds a touch of variety dwelling with a porch at the corn indicating that except for the sitting it was built. REFERENCES: See general survey citations. NATIONAL REGISTER ELIGIBILITY Meets NR Criteria as: Object Site Structure	INTEGRIANT DISTRICT	about 19 own as a 1 Sanbon hanged 1	Fair 930. Its a one stor rn Atlas, little fro	gerkin
F ENVIRONME TRENTON, NEW JE	SIGNIFICANCE: This house probable head roof adds a touch of variety dwelling with a porch at the corn indicating that except for the sitting it was built. REFERENCES: See general survey citations. NATIONAL REGISTER ELIGIBILITY Meets NR Criteria as: Object Site Structure	y dates from This is shor on the 193 ding it has c	about 19 own as a 1 Sanbon hanged 1	Fair 930. Its a one stor rn Atlas, little fro	gerkin 'Y
F ENVIRONME TRENTON, NEW JE	SIGNIFICANCE: This house probable head roof adds a touch of variety dwelling with a porch at the cornindicating that except for the situine it was built. REFERENCES: See general survey citations. NATIONAL REGISTER ELIGIBILITY Meets NR Criteria as: Object Site Structure Already Listed - Date	INTEGRIANT DISTRICT	about 19 own as a 1 Sanbon hanged 1	Fair 930. Its a one stor rn Atlas, little fro	gerkin
F ENVIRONME TRENTON, NEW JE	CONDITION: Good SIGNIFICANCE: This house probable head roof adds a touch of variety dwelling with a porch at the cornindicating that except for the situine it was built. REFERENCES: See general survey citations. NATIONAL REGISTER ELIGIBILITY Meets NR Criteria as: Object Site Structure Already Listed - Date	INTEGRION AND AND AND AND AND AND AND AND AND AN	about 19 own as a 1 Sanbon hanged 1	Fair 930. Its a one stor rn Atlas, little fro	gerkin 'Y
NEW JERSEY DEPARTMENT OF ENVIRONME CN 402, TRENTON, NEW JE	SIGNIFICANCE: This house probable head roof adds a touch of variety dwelling with a porch at the corn indicating that except for the situine it was built. REFERENCES: See general survey citations. NATIONAL REGISTER ELIGIBILITY Meets NR Criteria as: Object: Site: Structure Already Listed - Date: SHPO Opinion - Date: Does Not Meet NR Criteria	INTEGRION AND AND AND AND AND AND AND AND AND AN	about 19 own as a 1 Sanbon hanged 1	Fair 930. Its a one stor rn Atlas, little fro	gerkin 'Y
NEW JERSEY DEPARTMENT OF ENVIRONME	CONDITION: Good SIGNIFICANCE: This house probable head roof adds a touch of variety dwelling with a porch at the cornindicating that except for the situme it was built. REFERENCES: See general survey citations. NATIONAL REGISTER ELIGIBILITY Meets NR Criteria as: Object Site Structure Already Listed - Date SHPO Opinion - Date SHPO Opinion - Date SHPO Opinion - Date SEY DEPARTMENT OF ENVIRONMENTAL PROTECTION	INTEGRION AND AND AND AND AND AND AND AND AND AN	about 19 own as a 1 Sanbon hanged 1	Fair 930. Its a one stor rn Atlas, little fro	gerkin y m the
NEW JERSEY DEPARTMENT OF ENVIRONME	SIGNIFICANCE: This house probable head roof adds a touch of variety dwelling with a porch at the corn indicating that except for the situine it was built. REFERENCES: See general survey citations. NATIONAL REGISTER ELIGIBILITY Meets NR Criteria as: Object: Site: Structure Already Listed - Date: SHPO Opinion - Date: Does Not Meet NR Criteria	INTEGRIANT DISTRICT OF THE STATE OF THE STAT	about 19 own as a 1 Sanbon hanged 1	Fair 930. Its a one stor rn Atlas, little fro	gerkin y m the

INVENTORY #

DPF-1858 PHOTO

LISTING SURVEY FORM

OFFICE OF NEW JERSEY HERITAGE

W JERSEY DEPARTMENT OF ENVIRONMENTAL PROTECTION

SURVEY HAMILTON TOWNSHIP 0112

DPF-185B 5/84	PHOTO Mays Landing HD, Hamilton Township	INVENTORY # 0112-111 NEG. FILE # 005-22
	Atlantic County, NJ	DOROTHY! MAYS LANDING, QUAD, QUAD
		MAP B
		THE ST E BY ST E BY ST
		MAIN AT ATLANTIC AVI
IGE		MEYMOUTH THE MAP
IERIT/		RT 40
L PROTECTION, OFFICE OF NEW JERSEY HERITAGE RSEY 08625 (609) 292 - 2028		MAP O
EW JE	ADDRESS/DESCRIPTION:	reef tens this are storm materials
OF NE 2028	cottage. Aluminium siding in white	roof tops this one story rectangula covers the facade which is three
I, OFFICE OF NI (609) 292 - 2028	the windows are six over one double the central bay of the facade.	vered with wood clapboards. Most of hung sash. The main entrance is in
N, OF (609	the central bay of the facade.	
ECT10 8625		
L PROTECTIC		
- च		
NME I, NEW		
aent of Environme Cn 402, trenton, new	ORIGINAL USE: Residence CONDITION: Excellent	CURRENT USE: Residence INTEGRITY: Good
OF EN	SIGNIFICANCE:	one story dwelling with a porch
ENT (across the facade on the 1931 Sanboabout that time.	
ARTM		
Y DEP	·	
NEW JERSEY DEPARTMENT OF EN CN 402, TRE		Bibliography for full
NEW.	citations.	
	NATIONAL REGISTER ELIGIBILITY	
	☐ Meets NR Criteria as: ☐ Object ☐ Site ☐ Structure	
		rination Filed — Date
	Does Not Meet NR Criteria	
	RSEY DEPARTMENT OF ENVIRONMENTAL PROTECTION OF NEW JERSEY HERITAGE	SURVEY HAMILTON TOWNSHIP 0112
		DATE1/87

OPF-1858	РНОТО	INVENTORY # 0112-120 NEG. FILE # 001-31
	Mays Landing HD, Hamilton Township Atlantic County, NJ	MAP MAYS LANDING
	·	RT 352
		MAP B'
		WALL THE WILL AND THE WALL AND
(7)		MAP'S" MAP
L PROTECTION, OFFICE OF NEW JERSEY HERITAGE RSEY 08625 (609) 292 - 2028		RT 40
Y HER	·	MAP O
ERSE		
NEW J		ordinator's office. This is a very
E OF NE		th pyramidal roof. The eaves are and the windows are six over six double
, OFFICE (609) 292	nung sasn.	
710N,	·	
OTECTIC 08625		
L PRO ersey		
3		
NVIRONME ENTON, NEW	ORIGINAL USE: Residence CONDITION: Fair	CURRENT USE: Residence INTEGRITY: Good
	SIGNIFICANCE:	e a one story dwelling on this site on
ENT OI N 402,		it is not the same shape. Could this
ARTM C		
r dep		
NEW JERSEY DEPARTMENT OF EI CN 402, TR	REFERENCES: See general survey citations.	Bibliography for full
Z	NATIONAL REGISTER ELIGIBILITY	
	Meets NR Criteria as: Object Site Structure	
		mination Filed — Date
	☐ SHPO Opinion — Date ☐ D.0	J.E Dete
	RSEY DEPARTMENT OF ENVIRONMENTAL PROTECTION OF NEW JERSEY HERITAGE	SURVEY HAMILTON TOWNSHIP 0112
LISTING SURVEY FORM		DATE1/87

DPF-185B PHOTO 5/84

DPF-185B	РНОТО	INVENTORY # 0112-121		
5/84	Mays Landing HD, Hamilton Townshi Atlantic County, NJ	- I MAP		
	· · · · · · · · · · · · · · · · · · ·	DORDTHY I MAYS LANDING QUAD QUAD RT 332		
		1 ST & B		
	-			
		MAINIST ATLANTIC AVE		
GE		WEYMOUTH THE MAP'C MAP		
RITA	·	ROAD RAD THE TOTAL THE TOT		
ү не		MAP O		
ERSE				
EW JI	ADDRESS/DESCRIPTION: Mays Landing Water	Works The stone in the foreste		
ADDRESS/DESCRIPTION: Mays Landing Water Works. The stone in the facade indicates that it dates from 1906-07. This is a one and a half syellow brick building with a steep slate gable roof which has ste gable ends. The facade is three bays wide with the main entrance center. A pair of small arched windows and the sign fill the gab There is a small square one story wing on the south side and a hi steel water tower.				
FICE 292	gable ends. The facade is three b	ays wide with the main entrance in the		
, OFI (609)	There is a small square one story	ndows and the sign fill the gable end wing on the south side and a high		
T10N	steel water tower.			
L PROTECTIC LERSEY 08625				
L PR				
<u>*</u>				
avironme enton, new	ORIGINAL USE: Waterworks	CURRENT USE:		
	ORIGINAL USE: Waterworks CONDITION: Good	INTEGRITY: N/A Excellent		
AENT OF EN CN 402, TRE	SIGNIFICANCE: The stone plaque says, " C.D. Make	peace 1907: Committee: Lucien S.		
ENT N 400	Corson, Damiel W. McGuire, Josph Bauer; Geo. H. Kramer, Contractor, William Boardman, Engineer." It is significant as a public utilities			
RTM	building which is relatively unchar	nged from the time it was built.		
DEPA				
SEY	DEEEDENGEG.			
NEW JERSEY DEPARTMENT OF EN CN 402, TRI	REFERENCES: See general survey of citations.	Bibliography for full		
NEV				
	NATIONAL REGISTER ELIGIBILITY			
	☑ Meets NR Criteria as: ☐ Object ☐ Site ☐ Structure			
		mination Filed — Date		
	Does Not Meet NR Criteria			
	RSEY DEPARTMENT OF ENVIRONMENTAL PROTECTION OF NEW JERSEY HERITAGE	SURVEY_HAMILTON TOWNSHIP 0112		
LISTING SURVEY FORM		DATE1/87		

OFFICE OF NEW JERSEY HERITAGE

Does Not Meet NR Criteria

W JERSEY DEPARTMENT OF ENVIRONMENTAL PROTECTION

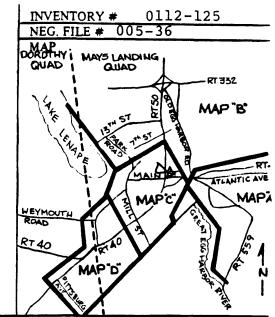
SURVEY HAMILTON TOWNSHIP 0112

MAPA

LISTING SURVEY FORM

DPF-185B 5/84	РНОТО	INVENTORY # 0112-124		
3/6-	Mays Landing HD, Hamilton Township, Atlantic County, NJ	I MAP		
		QUAD QUAD		
		RT 332		
		MAP B		
	-	FE TO SERVICE STATE OF THE SER		
		MAIN TO ATLANTIC AVE		
		MAP C' MAP		
AGE		ROAD THE		
ERIT		RT40		
У Н		MAP O		
ERSE				
L PROTECTION, OFFICE OF NEW JERSEY HERITAGE RSEY 08625 (609) 292 - 2028	ADDRESS/DESCRIPTION:			
F NI 2028	26 Farragut. This two	and a half story house is in		
I, OFFICE OF NI (609) 292 - 2028	vernacular Gothic styles with a gat original house is an ell shape and	ole roof. What was probably the has Gothic windows in the gable		
OFFI 09) 2	${\sf pediments.}$ The windows are two over	er two double hung sash with wooden		
0N, (6	frames and molded lintels. A one s most of it is a replacement. Blue	asbestos siding covers the		
ECT1	exterior.			
ROTI SY 0				
L PI ERSI				
E E				
N. X.	ODICINAL MCD.	CURRENT HEE.		
NVIRONME L PROTECTIC ENTON, NEW JERSEY 08625	ORIGINAL USE: Residence CONDITION: Good	CURRENT USE: Residence INTEGRITY: Good		
F EN TRE	SIGNIFICANCE: This house proba	bly dates from about 1890 Early		
MENT OI CN 402,	maps indicate that it originally di	d not have a porch across the		
NEW JERSEY DEPARTMENT OF EN CN 402, TRE	entire facade. However, by 1931 th	e present porch existed.		
PAR				
/ DE				
RSE	REFERENCES: See general survey Bi	bliography for full citations.		
W JE	gonesia carret	and the second seconds.		
Z E				
	NATIONAL REGISTER ELIGIBILITY			
	☑ Meets NR Criteria as: ☐ Object ☐ Site ☐ Structure ☐	Part of a District		
	_	ation Filed - Date		
		- Date		
OFFICE OF NEW JERSEY HERITAGE SURVEY HAMILTON TOWNSHIP 0112				
LISTING SURVEY FORM DATE 1/87				

PHOTO				
Mays	Landing	HD,	Hamilton	Township,
Atla	ntic Cou	nty,	NJ	



ADDRESS/DESCRIPTION:

Block 807, Lot 1, south of 26 on Farragut. This was originally mostly in the four square style, but there appear to have been some alterations. The house is square with a pyramidal roof and hip roofed dormer. Aluminium siding covers the exterior. There is an enclosed porch on the south side and some of the window openings have been altered.

ORIC	GINAL	USE:
		-

Residence

CURRENT USE:

Residence

CONDITION:

Good

INTEGRITY:

Poor

SIGNIFICANCE:

This appears to be the almost square two story house shown with a one story porch on the south side on the 1931 Sanborn Atlas. It was probably built in the Four Square style in the mid 1920s.

REFERENCES:

See general survey Bibliography for full citations.

NATIONAL REGISTER ELIGIBILITY

☐ Meets NR Criteria as:	Object Site	Structure	Part of a District	•
☐ Already Listed — Date		Nor	mination Filed — Date	
SHPO Opinion - Date		□ D.0).E Date	

Does Not Meet NR Criteria

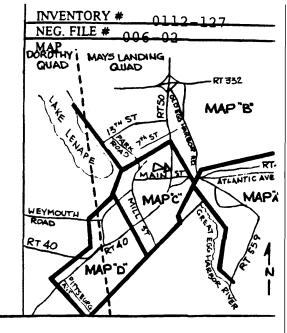
 $\ensuremath{\textit{W}}$ JERSEY DEPARTMENT OF ENVIRONMENTAL PROTECTION OFFICE OF NEW JERSEY HERITAGE

SURVEY HAMILTON TOWNSHIP 0112

orrior or the verteer tendering

DATE __1/87

DPF-1858 5/84	PHOTO Mays Landing HD, Hamilton Town Atlantic County NI	
	Atlantic County, NJ	DORDTHY! MAYS LANDING QUAD QUAD
		RT 352 MAP 'B'
		MAIN ST ATLANTIC AVE
36		MAP'S MAP'S MAP'S
HERITAC		RT 40 MAP D
RSEY		
VIRONME L PROTECTION, OFFICE OF NEW JERSEY HERITAGE NTON, NEW JERSEY 08625 (609) 292 - 2028	County purchased the property 250th anniversary of Mays land indication of how the land has the park was water, but the ra	ark was established long after Atlantic in 1928, and today it commemorates the ling 1710 - 1960. Old maps give a good been filled in to form the park. Most of allroad track did run through the present k along the Egg Harbor River, a bandstand, stone building.
VIRONME NTON, NE	ORIGINAL USE: Park CONDITION: N/A	CURRENT USE: Park INTEGRITY: N/A
NEW JERSEY DEPARTMENT OF ENT CN 402, TREI	SIGNIFICANCE: The 1870s maps 1931 give a fairly clear idea this park. The Wheaton Ship y here. Although little evidenc park itself is a part of the l included the construction of R and the broadening of Cape May tracks. REFERENCESRefs: Maps and notes and	as well the Sanborn Atlases of 1906 and of how much water was filled in to create and (Inventory #65) was also located e of earlier activity remains today, the ater development of Mays Landing which oute 50 over the Great Egg Harbor River Avenue and its bridge over the railroad
	NATIONAL REGISTER ELIGIBILITY	
	Meets NR Criteria as: Object Site Stru	
	Aiready Listed - Date	
1	☐ SHPO Opinion — Date	□ D.O.E Date
	RSEY DEPARTMENT OF ENVIRONMENTAL PROTECTION OF NEW JERSEY HERITAGE	SURVEY_HAMILTON TOWNSHIP 0112
	C SUBVEY FORM	DATE 1/87



ADDRESS/DESCRIPTION:

Township of Hamilton Senior Citizens' Center - west side Cape May Ave opposite Park Place. This vernacular Gothic house is an ell shape and has a gable roof. Light grey asbestos siding covers the exterior and there is a small Gothic window in the gable end that faces the street. Most of the windows are replacements, but some are two over two. The first floor windows are full length. A shed roofed porch crosses the facade and the south side of the front leg of the ell. There is a two story bay window on the south side and a new one story addition on the north side.

ORIGINAL USE:	
CONDITION:	,

Residence

CURRENT USE:

Sr. Center

INTEGRITY:

SIGNIFICANCE:

Dating from about 1890, this is shown as a two story dwelling with a porch across the front and side on the 1906 Sanborn Atlas. It is shown the same way on the 1931 Sanborn Atlas when it is 101 Cape May Ave.

REFERENCES:

See general survey Bibliography for full citations.

NATIONAL REGISTER ELIGIBILITY

Meets NR Criteria as:	☐ Object ☐ Site ☐	Structure	Part of a District	•
☐ Already Listed — Date		☐ Non	nination Filed — Date _	
☐ SHPO Opinion — Date		□ D .0.	E Date	

Does Not Meet NR Criteria

N JERSEY DEPARTMENT OF ENVIRONMENTAL PROTECTION OFFICE OF NEW JERSEY HERITAGE

SURVEY HAMILTON TOWNSHIP 0112

LISTING SURVEY FORM

DATE __1/87

W JERSEY HERITAGE	ADDRESS/DESCRIPTION:		MEYMOUTH THAP'S MAP'D' MAP' M	MAP B' RT. ATLANTIC AVE MAPA OSS N OSS OSS N O
L PROTECTION, OFFICE OF NEW JERSEY HERITAGE	building laid in plain cornice below the para three bays wide and the the corners of the bushing pairs of arches define what were	on Township Hall. This n bond. A parapet rises apet is trimmed with lar ne windows are replaceme ilding. A second cornic scrolled brackets. Bel re probably originally volows. There is also a d	g above a flat roo ge dentils. The ents. Bricks form e above the first ow this cornice t wehicle entrances.	f and a facade is quoins at floor is hree They are
NEW JERSEY DEPARTMENT OF ENVIRONME CN 402, TRENTON, NEW	Atlas, but the 1931 Sawith the fire department a number of interior abuildings is signification. Township Hall.	CURRENT INTEGRET INTE	ITY: ion on the 1906 S as Hamilton Towns Although there has over the years, ole as the Hamilton	anborn hip Hall, ave been the on
NEW JEF	NATIONAL REGISTER ELIGIBILITY Meets NR Criteria as: Object: Oscillation of the Criteria	Site Structure Part of a Distric	ct ·	J115 .
	RSEY DEPARTMENT OF ENVIRONMENTAL OF NEW JERSEY HERITAGE	L PROTECTION SURVEY HAM	ILTON TOWNSHIP 011	.2
LISTING	G SURVEY FORM	DATE1/87		

INVENTORY #

NEG. FILE # 006-03

DOROTHY! MAYS LANDING QUAD! QUAD

0112-128

PHOTO

Mays Landing HD, Hamilton Township, Atlantic County, NJ

DPF-185B 5/84

DPF-185B 5/84	PHOTO Mays Landing HD, Hamilton Townshi	INVENTORY # 0112-129 NEG. FILE # 006-04
	Atlantic County, NJ	DOROTHY; MAYS LANDING, QUAD QUAD
		RT 332
		MAP B
	-	Et al 18 1 1 1 1 1 1 1 1 1 1 1 1 1 1 1 1 1 1
		MAIN ST ATLANTIC AVE
ЕЙ		MAP'S MAP'S
UTAG		RT 40
/ HER		MAP D'
L PROTECTION, OFFICE OF NEW JERSEY HERITAGE RSEY 08625 (609) 292 - 2028		
EW JE	ADDRESS/DESCRIPTION: Presbyterian Cemet	ery on the West side of Cape May
OF NE	Avenue north of Second Street. The rectangular flat lot and is surrou	is cemetery occupies a large
I, OFFICE (609) 292	758, lot 6	mada by a simple from rence. Brock
N, OF (609)		
TECT101 08625		
ROTE SY 08		
L PRO		
*		
VIRONME NTON, NEW	ORIGINAL USE: Cemetary	CURRENT USE: Cemetary
	CONDITION: N/A SIGNIFICANCE:	INTEGRITY: N/A
MENT OF EN CN 402, TRE		o be buried here was Rachel Wescoat, set aside as a cemetery in about
MEN CN 4	1847 and in 1868 a committee organ	ized to sell lots. In 1869 they built present one. They dug a well and put
PART	in a pump house and pump in the la	te 1880s. The cemetery is shown in 1931 Sanborn Atlases. It was shown
EY DE	as Presbyterian Cemetery on 1870s	
NEW JERSEY DEPARTMENT OF EN CN 402, TRE	REFERENCESRefs: "History of Methodist unpublished manuscript in Met County Historical Society.	Church in Mays Landing" hodist Church file at Atlantic
Ä	NATIONAL REGISTER ELIGIBILITY	
	☑ Meets NR Criteria as: ☐ Object ☐ Site ☐ Structure	⊠ Part of a Dietrict
	_	mination Filed - Date
		D.E Date
	Does Not Meet NR Criteria	
	RSEY DEPARTMENT OF ENVIRONMENTAL PROTECTION OF NEW JERSEY HERITAGE	SURVEY HAMILTON TOWNSHIP 0112

DPF-185B 5/84	PHOTO Mays Landing HD, Hamilton Township	
	Atlantic County, NJ	DORDTHY I MAYS LANDING QUAD QUAD
	·	MAP 'B'
TAGE		MAIN ATT ATEANTIC AVERTIC AVER
JERSEY HERI		MAP D
L PROTECTION, OFFICE OF NEW JERSEY HERITAGE RSEY 08625 (609) 292 - 2028	Ave. A lacy bargeboard trims the	are two over two double hung sash
L PROTECTION, LERSEY 08625 (
VIRONME NTON, NEW	ORIGINAL USE: Residence CONDITION: Good	CURRENT USE: Residence INTEGRITY: Good
NEW JERSEY DEPARTMENT OF EN CN 402, TREI	the two story dwelling with a porch	l of the 1890s, this appears to be h across the facade that is shown as nborn Atlas. It is also shown on the
NEW JERSEY DEP	REFERENCES: See general survey	Bibliography for full citations.
2	NATIONAL REGISTER ELIGIBILITY	
	☑ Meets NR Criteria as: ☐ Object ☐ Site ☐ Structure	
į		mination Filed — Date
	☐ SHPO Opinion — Date ☐ D.C ☐ Does Not Meet NR Criteria	J.E Date
	RSEY DEPARTMENT OF ENVIRONMENTAL PROTECTION	SURVEY HAMILTON TOWNSHIP 0112
	OF NEW JERSEY HERITAGE	
LISTING	S SURVEY FORM	DATE

PF-185B	РНОТО		INVENTORY #		144
/84	Mays Landing HD, Hamilton Townsh Atlantic County, NJ		NEG. FILE # MAP ORDTHY : MAYS!		
	-	U	-	DHIDHA	
			_		— RT 332
			The state of the s	ST & G	MAP "B"
	-		1/2	27,51	
		1	JAE 1		RT
				MAINE	ATLANTIC AVE
<u> </u>		ļ.	EYMOUTH	A MAP'C	LAMP
L PROTECTION, OFFICE OF NEW JERSEY HERITAGE RSEY 08625 (609) 292 - 2028		į	T40		
HER	•		MAP D	. Y	E 1
EYI			MAP I		Sat N
ERS			N. S.		THE STATE OF THE S
EW J	ADDRESS/DESCRIPTION: 208 Cape May Ave	. This rectan	gular hou	se is two	o bavs
OF NE	wide, two stories high, and has	a hip roof. B	lue asbes	tos sidi:	ng cover
E 0	the exterior. A one story porch with a cross cable above the ent	across the fa	cade has a	a steep sts sunn	shed roo
I, OFFICE (609) 292	porch roof. The pediment and fr	ieze are fille	d with ela	aborate	wood
0,8	gingergread trim and the balustr small balusters.	ade is a combi	nation of	lattice	and
T101	Small Salastels.				
TEC 086					
PRO					
L PROTECTIC					
- ≰					
Z Z	ORIGINAL HSE: Residence	OUDDENT	uce.	n	
VIRONME NTON, NEW	ORIGINAL USE: Residence CONDITION: Good	CURRENT INTEGRI		Residenc Good	е
REN	SIGNIFICANCE	that wanting a			
NEW JERSEY DEPARTMENT OF CN 402, T	The porch detail intricate style which undoubtedly	that remains o y graced many	n this not Mays Land:	use is i ing House	n tne es when
MENT OI CN 402,	they were built. Few other simi	lar examples r	emain. Th:	is house	is on
RTY	the 1906 Sanborn Atlas as a two facade. It is shown the same wa	story awelling v on the 1931	Sanborn A	orcn acro tlas when	oss the n it is
EPA	208 Cape May Avenue.				
3Y D					
RSI	REFERENCES: See general surve	y Bibliography	for full	citation	ns.
X					
Z					
	NATIONAL REGISTER ELIGIBILITY				
	Meets NR Criteria as: Object Site Structur	e Part of a District			
		Nomination Filed — Date			
		D.O.E Date			
	☐ Does Not Meet NR Criteria				
	RSEY DEPARTMENT OF ENVIRONMENTAL PROTECTION	SURVEY HAMII	mon mount	מונה מוני)
OFFICE	OF NEW JERSEY HERITAGE				
LISTING	G SURVEY FORM	DATE $\frac{1/87}{}$			

DPF-1858 5/84

DPF-1858 5/84	PHOTO Mays Landing HD, Hamilton Townshi	INVENTORY # 0112-145 NEG. FILE # 006-21
	Atlantic County, NJ	DOROTHY I MAYS LANDING, QUAD QUAD
		RT 332
		K. ST. E. S.
		MAIN 32 ATLANTIC AVI
99		MAP & MAP
ERITAC	·	ROAD RT 40
L PROTECTION, OFFICE OF NEW JERSEY HERITAGE RSEY 08625 (609) 292 · 2028		MAP D
SW JER	ADDRESS/DESCRIPTION: 204 Cape May Ave.	This small rectangular house is
OF NE - 2028	covered with light green asbestos and a half story house faces the	siding. The gable roof of this one
I, OFFICE OF NI (609) 292 - 2028		
10N, C		
OTEC1 Y 0862		
VIRONME L PROTECTIC NTON, NEW JERSEY 08625		
NEW	Residence	Residence
VIRO	ORIGINAL USE: Fair CONDITION:	CURRENT USE: Poor INTEGRITY:
aent of en CN 402, trei	SIGNIFICANCE: This house appears there is no house in this location shown on 1906 and 1908 maps. It	to date from the 1880s. Although on the 1870s maps, this house is
CN 40	dwelling shown as 206 on the 1931	
EPART		
RSEY I	REFERENCES: See general survey	Bibliography for full citations.
NEW JERSEY DEPARTMENT OF ENVIRONME CN 402, TRENTON, NE		
	NATIONAL REGISTER ELIGIBILITY	
	Meets NR Criteria as: □ Object □ Site □ Structure Already Listed − Date □ No	☑ Part of a District omination Filed — Date
	·	O.E. — Date
	☐ Does Not Meet NR Criteria	
	RSEY DEPARTMENT OF ENVIRONMENTAL PROTECTION OF NEW JERSEY HERITAGE	SURVEY HAMILTON TOWNSHIP 0112
LISTING	G SURVEY FORM	DATE1/87

/84	Mays Landing HD, Hamilton T	Township,	NEG. FILE # 006-22
	Atlantic County, NJ	- '	DOROTHY I MAYS LANDING
			QUAD CAUD CAUD
			MAP B
			13" "5"
		•	The state of the s
			MAIN ST ATEANTIC AVE
			MAPE MAPE
ä			WEYMOUTH
IAC			ROAD (L)
ER			RT40
E			MAP O N
SE			
L PROTECTION, OFFICE OF NEW JERSEY HERITAGE RSEY 08625 (609) 292 · 2028			
<u>*</u>	ADDRESS/DESCRIPTION: Block 801. 10	ot 1. at corner of	2nd and Cape May Ave.
OF NE - 2028	This two and a half story	house is three bay	s wide with a gable roof
0 OF	that has a ridgeline paral:	lel to the street.	The shed roof porch is
1CE 292	probably a later addition	and has heavy plai	n columns. Windows are
I, OFFICE (609) 292	two over two double hung so bay.	asn and the main e	entrance is in the central
رج چ	εα , .		
T10			
TEC 086			
ROJ SY			
L PROTECTION LERSEY 08625			
Ä			
E E			
N.Y.	ORIGINAL USE: Residence	CURREN'	T HCF.
7.E	CONDITION: Good	INTEGR	1.00-00.00
ENVIRONME RENTON, NEW	SIGNIFICANCE:	·	
	Like its three		e north, this house
NEW JERSEY DEPARTMENT OF CN 402, 1	probably dates from between		
CN	maps, but the Sanborn Atlas porch across only part of the		
IRT	to be 200 Cape May Avenue, a		
EP/	facade and a small porch at	the rear. Deed re	cords indicate that the
Y D	Mays Landing Building and Lo Kirby in 1906.	oan Association ac	quired it from Samuel
SE		survey Bibliograph	y for full citations.
JEI		-movey -morrograps.	Tot tall ordations.
S			
=			
Z	NATIONAL REGISTER ELIGIBILITY		
Z	NATIONAL REGISTER ELIGIBILITY		
Z	NATIONAL REGISTER ELIGIBILITY ☑ Meets NR Criteria as: ☐ Object ☐ Site ☐	Structure	ct ·
Z	•		ct ·
Z	Meets NR Criteria as: ☐ Object ☐ Site ☐		
Z	Meets NR Criteria as: □ Object □ Site □ Already Listed − Date □	☐ Nomination Filed — Da	
, . J	Meets NR Criteria as: ☐ Object ☐ Site ☐ Already Listed — Date ☐ SHPO Opinion — Date ☐ Does Not Meet NR Criteria RSEY DEPARTMENT OF ENVIRONMENTAL PROTEC	☐ Nomination Filed — Da ☐ D.O.E. — Date	
w JE OFFICE	Meets NR Criteria as: ☐ Object ☐ Site ☐ ☐ Already Listed — Date ☐ SHPO Opinion — Date ☐ Does Not Meet NR Criteria	☐ Nomination Filed — Da ☐ D.O.E. — Date	ILTON TOWNSHIP 0112

0112-146

INVENTORY #

DPF-185B 5/84

PHOTO

ADDRESS/DESCRIPTION: St. Vincent de Paul Catholic Church, corner of Cape May Ave. and Second Street. This is a one story rectangular church of yellow brick. There are three front bays, four side bays, and pairs of Moorish arched windows within segmental arched lintels on the sides. There is a front enclosed entry porch. The gable roof is slate. Slate also covers the square louvered belfry. ORIGINAL USE: Church CONDITION: Excellent INTEGRITY: Excellent SIGNIFICANCE: A two story square building labelled "old and vacant" is on this site on the 1906 Samborn Atlas. It is shown as St. Vincent de alid in 1907 and the first services in the new church were on Christment Bay 1908. Prior to construction of St. Vincent de Paul's, Mays Landing's Catholics attended church in Egg Harbor City and in temporary REFERENCES: See general survey Bibliography for full citations. WIESEY DEPARTMENT OF ENVIRONMENTAL PROTECTION ORIGINAL USE: Church ORIGINAL USE: Church CONDITION: Excellent INTEGRITY: Excellent ORIGINAL USE: Church ORIGINAL USE: Church CONDITION: Excellent INTEGRITY: Excellent NOTIONAL REGISTER ELIGIBILITY Meets NR Criteria as: Object Site Structure Den Not Meet NR Criteria as: Object Site Noticent Den St. Vincent de Paul Dook Not Meet NR Criteria WIESEY DEPARTMENT OF ENVIRONMENTAL PROTECTION SURVEY HAMILTON TOWNSHIP 0112 LISTING SURVEY FORM	/84		, Hamilton Town	ship,		# 006-23	
ADDRESS/DESCRIPTION: Ave. and Second Street. This is a one story rectangular church of yellow brick. There are three front bays, four side bays, and pairs of Moorish arched windows within segmental arched lintels on the sides. There is a front enclosed entry porch. The gable roof is slate. Slate also covers the square louvered belfry. ORIGINAL USE: Church CURRENT USE: Church CONDITION: Excellent INTEGRITY: Excellent SIGNIFICANCE: A two story square building labelled "old and vacant" is on this site on the 1906 Sanborn Atlas. It is shown as St. Vincent de Paul R.C. Church on the 1931 Atlas. The cornerstone for the church was laid in 1907 and the first services in the new church were on Christone and yof that year. Bishop McFaul dedicated the completed church sinal add yof that year. Bishop McFaul dedicated the completed church in June 28, 1908. Prior to construction of St. Vincent de Paul's, Mays Landing's Catholics attended church in Egg Harbor City and in temporary REFERENCES: See general survey Bibliography for full citations. WHERSEY DEPARTMENT OF DEVIRONMENTAL PROTECTION OFFICE OF NEW MERSEY HERITAGE SURVEY HAMILTON TOWNSHIP 0112		Atlantic County	, NJ		DOROTHY! MA	YS LANDING,	
ADDRESS/DESCRIPTION: St. Vincent de Paul Catholic Church, corner of Cape May Ave. and Second Street. This is a one story rectangular church of yellow brick. There are three front bays, four side bays, and pairs of Moorish arched windows within segmental arched lintels on the sides. There is a front enclosed entry porch. The gable roof is slate. Slate also covers the square louwered belfry. ORIGINAL USE: Church CURRENT USE: Church slate. Slate also covers the square louwered belfry. ORIGINAL USE: Church INTEGRITY: Excellent SIGNIFICANCE: A two story square building labelled "old and vacant" is on this site on the 1906 Sanborn Atlas. It is shown as St. Vincent de Paul R.C. Church on the 1931 Atlas. The cornerstone for the church was day of that year. Bishop McFaul dedicated the complete Church on June 28, 1908. Prior to construction of St. Vincent de Paul's, Mays Landing's Catholics attended church in Egg Harbor City and in temporary REFERENCES: See general survey Bibliography for full citations. NATIONAL REGISTER ELIGIBILITY Mets NR Criteria ss: Object Site Structure Mart of a District Shruft of District Observed Construction of St. Vincent de Paul shruft of District Observed Construction of St. Vincent de Paul shruft of District Observed Construction of St. Vincent de Paul shruft of District Observed Construction of St. Vincent de Paul shruft of District Observed Construction of St. Vincent de Paul shruft of District Observed Construction of St. Vincent de Paul shruft of District Observed Construction of St. Vincent de Paul shruft of District Observed Construction of St. Vincent de Paul shruft of District Observed Construction of St. Vincent de Paul shruft of District Observed Construction of St. Vincent de Paul shruft of District Observed Construction of St. Vincent de Paul shruft of District Observed Construction of St. Vincent de Paul shruft of District Observed Construction of St. Vincent de Paul shruft of District Observed Construction of St. Vincent de Paul shruft of District Observed Construction		-			QUAD	CAULO	DT #32
ADDRESS/DESCRIPTION: APPLIAND AND ADDRESS/DESCRIPTION: Ave. and Second Street. This is a one story rectangular church of yellow brick. There are three front bays, four side bays, and pairs of Moorish arched windows within segmental arched lintels on the sides. There is a front enclosed entry porch. The gable roof is slate. Slate also covers the square louvered belfry. ORIGINAL USE: Church CURRENT USE: Church INTEGRITY: Excellent SIGNIFICANCE: On this site on the 1906 Samborn Atlas. It is shown as St. Vincent de Paul R.C. Church on the 1931 Atlas. The cornerstone for the church was laid in 1907 and the first services in the new church were on Christmas day of that year. Bishop McFaul dedicated the completed church on June 28, 1908. Prior to construction of St. Vincent de Paul's, Mays Landing's Catholics attended church in Egg Harbor City and in temporary REFERENCES: See general survey Bibliography for full citations. **NATIONAL REGISTER ELIGIBILITY** Mets NR Chieria z: Object Site Structure Meta of a Datrict Advanced Church in Egg Harbor City and in temporary Double Church in Egg Harbor City and in temporary Church Chu					16/1	287	-
ADDRESS/DESCRIPTION: St. Vincent de Paul Catholic Church, corner of Cape May Ave. and Second Street. This is a one story rectangular church of yellow brick. There are three front bays, four side bays, and pairs of Moorish arched windows within segmental arched lintels on the sides. There is a front enclosed entry porch. The gable roof is slate. Slate also covers the square louvered belfry. ORIGINAL USE: CONDITION: Excellent ORIGINAL USE: On this site on the 1906 Sanborn Atlas. It is shown as St. Vincent de Paul R.C. Church on the 1931 Atlas. The cornerstone for the church was alaid in 1907 and the first services in the new church were on Christman day of that year. Bishop McFaul dedicated the completed church on June 28, 1908. Prior to construction of St. Vincent de Paul's, Mays Landing's Catholics attended church in Egg Harbor City and in temporary REFERENCES: See general survey Bibliography for full citations. WIENSEY DEPARTMENT OF ENVIRONMENTAL PROTECTION OFFICE OF NEW JERSEY HERITAGE SURVEY_HAMILTON TOWNSHIP 0112					1	5T & 8	WAP B
ADDRESS/DESCRIPTION: St. Vincent de Paul Catholic Church, corner of Cape May Ave. and Second Street. This is a one story rectangular church of yellow brick. There are three front bays, four side bays, and pairs of Moorish arched windows within segmental arched lintels on the sides. There is a front enclosed entry porch. The gable roof is slate. Slate also covers the square louvered belfry. ORIGINAL USE: CONDITION: Excellent ORIGINAL USE: CONDITION: Excellent SIGNIFICANCE: On this site on the 1906 Sanborn Atlas. It is shown as St. Vincent de Paul R.C. Church on the 1931 Atlas. The cornerstone for the church was alaid in 1907 and the first services in the new church were on Christman day of that year. Bishop McFaul dedicated the completed church on June 28, 1908. Prior to construction of St. Vincent de Paul's, Mays Landing's Catholics attended church in Egg Harbor City and in temporary REFERENCES: See general survey Bibliography for full citations. NATIONAL REGISTER ELICIBILITY Meets NR Criteria as: Object Site Structure Dear of Dole Date Does No Meet NR Criteria WIERSEY DEPARTMENT OF ENVIRONMENTAL PROTECTION OFFICE OF NEW JERSEY HERITAGE SURVEY_HAMILTON TOWNSHIP 0112					18	13.7.57	
ADDRESS/DESCRIPTION: St. Vincent de Paul Catholic Church, corner of Cape May Ave. and Second Street. This is a one story rectangular church of yellow brick. There are three front bays, four side bays, and pairs of Moorish arched windows within segmental arched lintels on the sides. There is a front enclosed entry porch. The gable roof is slate. Slate also covers the square louvered belfry. ORIGINAL USE: CONDITION: Excellent ORIGINAL USE: On this site on the 1906 Sanborn Atlas. It is shown as St. Vincent de Paul R.C. Church on the 1931 Atlas. The cornerstone for the church was alaid in 1907 and the first services in the new church were on Christman day of that year. Bishop McFaul dedicated the completed church on June 28, 1908. Prior to construction of St. Vincent de Paul's, Mays Landing's Catholics attended church in Egg Harbor City and in temporary REFERENCES: See general survey Bibliography for full citations. WIENSEY DEPARTMENT OF ENVIRONMENTAL PROTECTION OFFICE OF NEW JERSEY HERITAGE SURVEY_HAMILTON TOWNSHIP 0112			-		APE.		
ADDRESS/DESCRIPTION: Ave. and Second Street. This is a one story rectangular church of yellow brick. There are three front bays, four side bays, and pairs of Moorish arched windows within segmental arched lintels on the sides. There is a front enclosed entry porch. The gable roof is slate. Slate also covers the square louvered belfry. ORIGINAL USE: Church CURRENT USE: Church CONDITION: Excellent INTEGRITY: Excellent on this site on the 1906 Sanborn Atlas. It is shown as St. Vincent de Paul R.C. Church on the 1931 Atlas. The cornerstone for the church was day of that year. Bishop McFaul dedicated the completed church on June 28, 1908. Prior to construction of St. Vincent de Paul's, Mays Landing's Catholics attended church in Egg Harbor City and in temporary REFERENCES: See general survey Bibliography for full citations. WIERSEY DEFARMENT OF ENVIRONMENTAL PROTECTION OFFICE OF NEW JERSEY HERITAGE AVE. ADDRESS/DESCRIPTION: Ave. and Second Street. This is a one story rectangular church of Cape May Ave. and Second Street. This is a one story rectangular church of Expending St. Vincent de Paul's, Mays Landing's Catholics attended church in Egg Harbor City and in temporary REFERENCES: See general survey Bibliography for full citations.					7	MAINTST	ATLANTIC AVE
ADDRESS/DESCRIPTION: St. Vincent de Paul Catholic Church, corner of Cape May Ave. and Second Street. This is a one story rectangular church of yellow brick. There are three front bays, four side bays, and pairs of Moorish arched windows within segmental arched lintels on the sides. There is a front enclosed entry porch. The gable roof is slate. Slate also covers the square louvered belfry. ORIGINAL USE: Church CONDITION: Excellent SICNIFICANCE: A two story square building labelled "old and vacant" is on this site on the 1906 Sanborn Atlas. It is shown as St. Vincent de Paul R.C. Church on the 1931 Atlas. The cornerstone for the church was laid in 1907 and the first services in the new church were on Christmas day of that year. Bishop McFaul dedicated the completed church on June 28, 1908. Prior to construction of St. Vincent de Paul's, Mays Landing's Catholics attended church in Egg Harbor City and in temporary REFERENCES: See general survey Bibliography for full citations. NATIONAL REGISTER ELIGIBILITY Meets NR Criteria as: Object Site Structure Mormination Filed - Date Street of the NR Criteria as: Object Site Structure Mormination Filed - Date Street of the NR Criteria as: Object Site Structure Str					1	MAPC /	MAP
ORIGINAL USE: Church CURRENT USE: Church CONDITION: Excellent INTEGRITY: Excellent SIGNIFICANCE: A two story square building labelled "old and vacant" is on this site on the 1906 Sanborn Atlas. It is shown as St. Vincent de Paul R.C. Church on the 1931 Atlas. The cornerstone for the church was laid in 1907 and the first services in the new church were on Christmas day of that year. Bishop McFaul dedicated the completed church on June 28, 1908. Prior to construction of St. Vincent de Paul's, Mays Landing's Catholics attended church in Egg Harbor City and in temporary REFERENCES: See general survey Bibliography for full citations. NATIONAL REGISTER ELIGIBILITY Meets NR Criteria as: Object Site Structure Part of a District Already Listed - Date Does Not Meet NR Criteria NJERSEY DEPARTMENT OF ENVIRONMENTAL PROTECTION OFFICE OF NEW JERSEY HERITAGE SURVEY HAMILTON TOWNSHIP 0112	VCE				ROAD		E. S.
ORIGINAL USE: Church CURRENT USE: Church CONDITION: Excellent INTEGRITY: Excellent SIGNIFICANCE: A two story square building labelled "old and vacant" is on this site on the 1906 Sanborn Atlas. It is shown as St. Vincent de Paul R.C. Church on the 1931 Atlas. The cornerstone for the church was laid in 1907 and the first services in the new church were on Christmas day of that year. Bishop McFaul dedicated the completed church on June 28, 1908. Prior to construction of St. Vincent de Paul's, Mays Landing's Catholics attended church in Egg Harbor City and in temporary REFERENCES: See general survey Bibliography for full citations. NATIONAL REGISTER ELIGIBILITY Meets NR Criteria as: Object Site Structure Part of a District Already Listed - Date Does Not Meet NR Criteria NJERSEY DEPARTMENT OF ENVIRONMENTAL PROTECTION OFFICE OF NEW JERSEY HERITAGE SURVEY HAMILTON TOWNSHIP 0112	ZE.				RT 40	140	
ORIGINAL USE: Church CURRENT USE: Church CONDITION: Excellent INTEGRITY: Excellent SIGNIFICANCE: A two story square building labelled "old and vacant" is on this site on the 1906 Sanborn Atlas. It is shown as St. Vincent de Paul R.C. Church on the 1931 Atlas. The cornerstone for the church was laid in 1907 and the first services in the new church were on Christmas day of that year. Bishop McFaul dedicated the completed church on June 28, 1908. Prior to construction of St. Vincent de Paul's, Mays Landing's Catholics attended church in Egg Harbor City and in temporary REFERENCES: See general survey Bibliography for full citations. NATIONAL REGISTER ELIGIBILITY Meets NR Criteria as: Object Site Structure Part of a District Already Listed - Date Does Not Meet NR Criteria NJERSEY DEPARTMENT OF ENVIRONMENTAL PROTECTION OFFICE OF NEW JERSEY HERITAGE SURVEY HAMILTON TOWNSHIP 0112	HE					6.4. X	1
ORIGINAL USE: Church CURRENT USE: Church CONDITION: Excellent INTEGRITY: Excellent SIGNIFICANCE: A two story square building labelled "old and vacant" is on this site on the 1906 Sanborn Atlas. It is shown as St. Vincent de Paul R.C. Church on the 1931 Atlas. The cornerstone for the church was laid in 1907 and the first services in the new church were on Christmas day of that year. Bishop McFaul dedicated the completed church on June 28, 1908. Prior to construction of St. Vincent de Paul's, Mays Landing's Catholics attended church in Egg Harbor City and in temporary REFERENCES: See general survey Bibliography for full citations. NATIONAL REGISTER ELIGIBILITY Meets NR Criteria as: Object Site Structure Part of a District Already Listed - Date Does Not Meet NR Criteria NJERSEY DEPARTMENT OF ENVIRONMENTAL PROTECTION OFFICE OF NEW JERSEY HERITAGE SURVEY HAMILTON TOWNSHIP 0112	EY						\$ P.
ORIGINAL USE: Church CURRENT USE: Church CONDITION: Excellent INTEGRITY: Excellent SIGNIFICANCE: A two story square building labelled "old and vacant" is on this site on the 1906 Sanborn Atlas. It is shown as St. Vincent de Paul R.C. Church on the 1931 Atlas. The cornerstone for the church was laid in 1907 and the first services in the new church were on Christmas day of that year. Bishop McFaul dedicated the completed church on June 28, 1908. Prior to construction of St. Vincent de Paul's, Mays Landing's Catholics attended church in Egg Harbor City and in temporary REFERENCES: See general survey Bibliography for full citations. NATIONAL REGISTER ELIGIBILITY Meets NR Criteria as: Object Site Structure Part of a District Already Listed - Date Does Not Meet NR Criteria NJERSEY DEPARTMENT OF ENVIRONMENTAL PROTECTION OFFICE OF NEW JERSEY HERITAGE SURVEY HAMILTON TOWNSHIP 0112	ERS				N. S.		TEN .
ORIGINAL USE: Church CURRENT USE: Church CONDITION: Excellent INTEGRITY: Excellent SIGNIFICANCE: A two story square building labelled "old and vacant" is on this site on the 1906 Sanborn Atlas. It is shown as St. Vincent de Paul R.C. Church on the 1931 Atlas. The cornerstone for the church was laid in 1907 and the first services in the new church were on Christmas day of that year. Bishop McFaul dedicated the completed church on June 28, 1908. Prior to construction of St. Vincent de Paul's, Mays Landing's Catholics attended church in Egg Harbor City and in temporary REFERENCES: See general survey Bibliography for full citations. NATIONAL REGISTER ELIGIBILITY Meets NR Criteria as: Object Site Structure Part of a District Already Listed - Date Does Not Meet NR Criteria NJERSEY DEPARTMENT OF ENVIRONMENTAL PROTECTION OFFICE OF NEW JERSEY HERITAGE SURVEY HAMILTON TOWNSHIP 0112	<u>5</u>	ADDRESS/DESCRIPTION:					
ORIGINAL USE: Church CURRENT USE: Church CONDITION: Excellent INTEGRITY: Excellent SIGNIFICANCE: A two story square building labelled "old and vacant" is on this site on the 1906 Sanborn Atlas. It is shown as St. Vincent de Paul R.C. Church on the 1931 Atlas. The cornerstone for the church was laid in 1907 and the first services in the new church were on Christmas day of that year. Bishop McFaul dedicated the completed church on June 28, 1908. Prior to construction of St. Vincent de Paul's, Mays Landing's Catholics attended church in Egg Harbor City and in temporary REFERENCES: See general survey Bibliography for full citations. NATIONAL REGISTER ELIGIBILITY Meets NR Criteria as: Object Site Structure Part of a District Already Listed - Date Does Not Meet NR Criteria NJERSEY DEPARTMENT OF ENVIRONMENTAL PROTECTION OFFICE OF NEW JERSEY HERITAGE SURVEY HAMILTON TOWNSHIP 0112	NE 88						
ORIGINAL USE: Church CURRENT USE: Church CONDITION: Excellent INTEGRITY: Excellent SIGNIFICANCE: A two story square building labelled "old and vacant" is on this site on the 1906 Sanborn Atlas. It is shown as St. Vincent de Paul R.C. Church on the 1931 Atlas. The cornerstone for the church was laid in 1907 and the first services in the new church were on Christmas day of that year. Bishop McFaul dedicated the completed church on June 28, 1908. Prior to construction of St. Vincent de Paul's, Mays Landing's Catholics attended church in Egg Harbor City and in temporary REFERENCES: See general survey Bibliography for full citations. NATIONAL REGISTER ELIGIBILITY Meets NR Criteria as: Object Site Structure Part of a District Already Listed - Date Does Not Meet NR Criteria NJERSEY DEPARTMENT OF ENVIRONMENTAL PROTECTION OFFICE OF NEW JERSEY HERITAGE SURVEY HAMILTON TOWNSHIP 0112	OF - 20						
ORIGINAL USE: Church CURRENT USE: Church CONDITION: Excellent INTEGRITY: Excellent SIGNIFICANCE: A two story square building labelled "old and vacant" is on this site on the 1906 Sanborn Atlas. It is shown as St. Vincent de Paul R.C. Church on the 1931 Atlas. The cornerstone for the church was laid in 1907 and the first services in the new church were on Christmas day of that year. Bishop McFaul dedicated the completed church on June 28, 1908. Prior to construction of St. Vincent de Paul's, Mays Landing's Catholics attended church in Egg Harbor City and in temporary REFERENCES: See general survey Bibliography for full citations. NATIONAL REGISTER ELIGIBILITY Meets NR Criteria as: Object Site Structure Part of a District Already Listed - Date Does Not Meet NR Criteria NJERSEY DEPARTMENT OF ENVIRONMENTAL PROTECTION OFFICE OF NEW JERSEY HERITAGE SURVEY HAMILTON TOWNSHIP 0112	ICE 292	of Moorish arcl	hed windows with	in segmental a	rched li	ntels on t	he
ORIGINAL USE: Church CURRENT USE: Church CONDITION: Excellent INTEGRITY: Excellent SIGNIFICANCE: A two story square building labelled "old and vacant" is on this site on the 1906 Sanborn Atlas. It is shown as St. Vincent de Paul R.C. Church on the 1931 Atlas. The cornerstone for the church was laid in 1907 and the first services in the new church were on Christmas day of that year. Bishop McFaul dedicated the completed church on June 28, 1908. Prior to construction of St. Vincent de Paul's, Mays Landing's Catholics attended church in Egg Harbor City and in temporary REFERENCES: See general survey Bibliography for full citations. NATIONAL REGISTER ELIGIBILITY Meets NR Criteria as: Object Site Structure Part of a District Already Listed - Date Does Not Meet NR Criteria NJERSEY DEPARTMENT OF ENVIRONMENTAL PROTECTION OFFICE OF NEW JERSEY HERITAGE SURVEY HAMILTON TOWNSHIP 0112	PFF 99)						is
ORIGINAL USE: Church CURRENT USE: Church CONDITION: Excellent INTEGRITY: Excellent SIGNIFICANCE: A two story square building labelled "old and vacant" is on this site on the 1906 Sanborn Atlas. It is shown as St. Vincent de Paul R.C. Church on the 1931 Atlas. The cornerstone for the church was laid in 1907 and the first services in the new church were on Christmas day of that year. Bishop McFaul dedicated the completed church on June 28, 1908. Prior to construction of St. Vincent de Paul's, Mays Landing's Catholics attended church in Egg Harbor City and in temporary REFERENCES: See general survey Bibliography for full citations. NATIONAL REGISTER ELIGIBILITY Meets NR Criteria as: Object Site Structure Part of a District Already Listed - Date Does Not Meet NR Criteria NJERSEY DEPARTMENT OF ENVIRONMENTAL PROTECTION OFFICE OF NEW JERSEY HERITAGE SURVEY HAMILTON TOWNSHIP 0112	z. 8	state. State a	also covers the	square louvere	ed beltry	•	
ORIGINAL USE: Church CURRENT USE: Church CONDITION: Excellent INTEGRITY: Excellent SIGNIFICANCE: A two story square building labelled "old and vacant" is on this site on the 1906 Sanborn Atlas. It is shown as St. Vincent de Paul R.C. Church on the 1931 Atlas. The cornerstone for the church was laid in 1907 and the first services in the new church were on Christmas day of that year. Bishop McFaul dedicated the completed church on June 28, 1908. Prior to construction of St. Vincent de Paul's, Mays Landing's Catholics attended church in Egg Harbor City and in temporary REFERENCES: See general survey Bibliography for full citations. NATIONAL REGISTER ELIGIBILITY Meets NR Criteria as: Object Site Structure Part of a District Already Listed - Date Does Not Meet NR Criteria NJERSEY DEPARTMENT OF ENVIRONMENTAL PROTECTION OFFICE OF NEW JERSEY HERITAGE SURVEY HAMILTON TOWNSHIP 0112	[] 25						
ORIGINAL USE: Church CURRENT USE: Church CONDITION: Excellent INTEGRITY: Excellent SIGNIFICANCE: A two story square building labelled "old and vacant" is on this site on the 1906 Sanborn Atlas. It is shown as St. Vincent de Paul R.C. Church on the 1931 Atlas. The cornerstone for the church was laid in 1907 and the first services in the new church were on Christmas day of that year. Bishop McFaul dedicated the completed church on June 28, 1908. Prior to construction of St. Vincent de Paul's, Mays Landing's Catholics attended church in Egg Harbor City and in temporary REFERENCES: See general survey Bibliography for full citations. NATIONAL REGISTER ELIGIBILITY Meets NR Criteria as: Object Site Structure Part of a District Already Listed - Date Does Not Meet NR Criteria NJERSEY DEPARTMENT OF ENVIRONMENTAL PROTECTION OFFICE OF NEW JERSEY HERITAGE SURVEY HAMILTON TOWNSHIP 0112	EC.]						
ORIGINAL USE: Church CURRENT USE: Church CONDITION: Excellent INTEGRITY: Excellent SIGNIFICANCE: A two story square building labelled "old and vacant" is on this site on the 1906 Sanborn Atlas. It is shown as St. Vincent de Paul R.C. Church on the 1931 Atlas. The cornerstone for the church was laid in 1907 and the first services in the new church were on Christmas day of that year. Bishop McFaul dedicated the completed church on June 28, 1908. Prior to construction of St. Vincent de Paul's, Mays Landing's Catholics attended church in Egg Harbor City and in temporary REFERENCES: See general survey Bibliography for full citations. NATIONAL REGISTER ELIGIBILITY Meets NR Criteria as: Object Site Structure Part of a District Already Listed - Date Does Not Meet NR Criteria NJERSEY DEPARTMENT OF ENVIRONMENTAL PROTECTION OFFICE OF NEW JERSEY HERITAGE SURVEY HAMILTON TOWNSHIP 0112	S (
ORIGINAL USE: Church CURRENT USE: Church CONDITION: Excellent INTEGRITY: Excellent SIGNIFICANCE: A two story square building labelled "old and vacant" is on this site on the 1906 Sanborn Atlas. It is shown as St. Vincent de Paul R.C. Church on the 1931 Atlas. The cornerstone for the church was laid in 1907 and the first services in the new church were on Christmas day of that year. Bishop McFaul dedicated the completed church on June 28, 1908. Prior to construction of St. Vincent de Paul's, Mays Landing's Catholics attended church in Egg Harbor City and in temporary REFERENCES: See general survey Bibliography for full citations. NATIONAL REGISTER ELIGIBILITY Meets NR Criteria as: Object Site Structure Part of a District Already Listed - Date Does Not Meet NR Criteria NJERSEY DEPARTMENT OF ENVIRONMENTAL PROTECTION OFFICE OF NEW JERSEY HERITAGE SURVEY HAMILTON TOWNSHIP 0112	L PI RSE						
A two story square building labelled "old and vacant" is on this site on the 1906 Sanborn Atlas. It is shown as St.Vincent de Paul R.C. Church on the 1931 Atlas. The cornerstone for the church was laid in 1907 and the first services in the new church were on Christmas day of that year. Bishop McFaul dedicated the completed church on June 28, 1908. Prior to construction of St. Vincent de Paul's, Mays Landing's Catholics attended church in Egg Harbor City and in temporary REFERENCES: NATIONAL REGISTER ELIGIBILITY Meets NR Criteria as: Object Site Structure Meets NR Criteria as: Object Site Structure Meets NR Criteria as: Object Does Not Meet NR Criteria	Ē						
A two story square building labelled "old and vacant" is on this site on the 1906 Sanborn Atlas. It is shown as St.Vincent de Paul R.C. Church on the 1931 Atlas. The cornerstone for the church was laid in 1907 and the first services in the new church were on Christmas day of that year. Bishop McFaul dedicated the completed church on June 28, 1908. Prior to construction of St. Vincent de Paul's, Mays Landing's Catholics attended church in Egg Harbor City and in temporary REFERENCES: NATIONAL REGISTER ELIGIBILITY Meets NR Criteria as: Object Site Structure Meets NR Criteria as: Object Site Structure Meets NR Criteria as: Object Does Not Meet NR Criteria	E S						
A two story square building labelled "old and vacant" is on this site on the 1906 Sanborn Atlas. It is shown as St.Vincent de Paul R.C. Church on the 1931 Atlas. The cornerstone for the church was laid in 1907 and the first services in the new church were on Christmas day of that year. Bishop McFaul dedicated the completed church on June 28, 1908. Prior to construction of St. Vincent de Paul's, Mays Landing's Catholics attended church in Egg Harbor City and in temporary REFERENCES: NATIONAL REGISTER ELIGIBILITY Meets NR Criteria as: Object Site Structure Meets NR Criteria as: Object Site Structure Meets NR Criteria as: Object Does Not Meet NR Criteria	Z, Z	ODICINAL UCE.	7 h h	CHDDEN	r lice.	6 1 1	
A two story square building labelled "old and vacant" is on this site on the 1906 Sanborn Atlas. It is shown as St.Vincent de Paul R.C. Church on the 1931 Atlas. The cornerstone for the church was laid in 1907 and the first services in the new church were on Christmas day of that year. Bishop McFaul dedicated the completed church on June 28, 1908. Prior to construction of St. Vincent de Paul's, Mays Landing's Catholics attended church in Egg Harbor City and in temporary REFERENCES: NATIONAL REGISTER ELIGIBILITY Meets NR Criteria as: Object Site Structure Meets NR Criteria as: Object Site Structure Meets NR Criteria as: Object Does Not Meet NR Criteria	X ST		· · -				+
A two story square building labelled "old and vacant" is on this site on the 1906 Sanborn Atlas. It is shown as St.Vincent de Paul R.C. Church on the 1931 Atlas. The cornerstone for the church was laid in 1907 and the first services in the new church were on Christmas day of that year. Bishop McFaul dedicated the completed church on June 28, 1908. Prior to construction of St. Vincent de Paul's, Mays Landing's Catholics attended church in Egg Harbor City and in temporary REFERENCES: NATIONAL REGISTER ELIGIBILITY Meets NR Criteria as: Object Site Structure Meets NR Criteria as: Object Site Structure Meets NR Criteria as: Object Does Not Meet NR Criteria	REP			•		<u> LACCITCI</u>	
NATIONAL REGISTER ELIGIBILITY Meets NR Criteria as: Object Site Structure Part of a District Already Listed - Date Normination Filed - Date SHPO Opinion - Date Does Not Meet NR Criteria ### JERSEY DEPARTMENT OF ENVIRONMENTAL PROTECTION OFFICE OF NEW JERSEY HERITAGE SURVEY HAMILTON TOWNSHIP 0112	OF 2, T	1					
NATIONAL REGISTER ELIGIBILITY Meets NR Criteria as: Object Site Structure Part of a District Already Listed - Date Normination Filed - Date SHPO Opinion - Date Does Not Meet NR Criteria ### JERSEY DEPARTMENT OF ENVIRONMENTAL PROTECTION OFFICE OF NEW JERSEY HERITAGE SURVEY HAMILTON TOWNSHIP 0112	F 5						
NATIONAL REGISTER ELIGIBILITY Meets NR Criteria as: Object Site Structure Part of a District Already Listed - Date Normination Filed - Date SHPO Opinion - Date Does Not Meet NR Criteria ### JERSEY DEPARTMENT OF ENVIRONMENTAL PROTECTION OFFICE OF NEW JERSEY HERITAGE SURVEY HAMILTON TOWNSHIP 0112	S K						
NATIONAL REGISTER ELIGIBILITY Meets NR Criteria as: Object Site Structure Part of a District Already Listed - Date Normination Filed - Date SHPO Opinion - Date Does Not Meet NR Criteria ### JERSEY DEPARTMENT OF ENVIRONMENTAL PROTECTION OFFICE OF NEW JERSEY HERITAGE SURVEY HAMILTON TOWNSHIP 0112	ARI	day of that year	r. Bishop McFau	l dedicated th	e complet	ted church	on June
NATIONAL REGISTER ELIGIBILITY Meets NR Criteria as: Object Site Structure Part of a District Already Listed - Date Normination Filed - Date SHPO Opinion - Date Does Not Meet NR Criteria ### JERSEY DEPARTMENT OF ENVIRONMENTAL PROTECTION OFFICE OF NEW JERSEY HERITAGE SURVEY HAMILTON TOWNSHIP 0112	₩ 1						
NATIONAL REGISTER ELIGIBILITY Meets NR Criteria as: Object Site Structure Part of a District Already Listed - Date Normination Filed - Date SHPO Opinion - Date Does Not Meet NR Criteria ### JERSEY DEPARTMENT OF ENVIRONMENTAL PROTECTION OFFICE OF NEW JERSEY HERITAGE SURVEY HAMILTON TOWNSHIP 0112		Landing's Cathol	lics attended ch	urch in Egg Ha	rbor City	y and in t	emporary
NATIONAL REGISTER ELIGIBILITY Meets NR Criteria as: Object Site Structure Part of a District Already Listed - Date Normination Filed - Date SHPO Opinion - Date Does Not Meet NR Criteria ### JERSEY DEPARTMENT OF ENVIRONMENTAL PROTECTION OFFICE OF NEW JERSEY HERITAGE SURVEY HAMILTON TOWNSHIP 0112	RSE	REFERENCES:	See general surv	ey Bibliograph	y for ful	ll citatio	ns.
NATIONAL REGISTER ELIGIBILITY Meets NR Criteria as: Object Site Structure Part of a District Already Listed - Date Normination Filed - Date SHPO Opinion - Date Does Not Meet NR Criteria ### JERSEY DEPARTMENT OF ENVIRONMENTAL PROTECTION OFFICE OF NEW JERSEY HERITAGE SURVEY HAMILTON TOWNSHIP 0112	/ JE		-		_		
NATIONAL REGISTER ELIGIBILITY Meets NR Criteria as: Object Site Structure Part of a District Already Listed - Date Normination Filed - Date SHPO Opinion - Date Does Not Meet NR Criteria ### JERSEY DEPARTMENT OF ENVIRONMENTAL PROTECTION OFFICE OF NEW JERSEY HERITAGE SURVEY HAMILTON TOWNSHIP 0112	ZEV						
Meets NR Criteria as: Object	_	NATIONAL REGISTER ELIGIBI	LITY				
Already Listed - Date Nomination Filed - Date D.O.E Date D.O.E Date Dross Not Meet NR Criteria ### JERSEY DEPARTMENT OF ENVIRONMENTAL PROTECTION OFFICE OF NEW JERSEY HERITAGE SURVEY HAMILTON TOWNSHIP 0112		•					
SHPO Opinion - Date D.O.E Date Does Not Meet NR Criteria ***JERSEY DEPARTMENT OF ENVIRONMENTAL PROTECTION OFFICE OF NEW JERSEY HERITAGE SURVEY HAMILTON TOWNSHIP 0112		🖾 Meets NR Criteria as: 🔲 Obje	ct Site Struct	ture Depart of a Distri	ct	•	
# JERSEY DEPARTMENT OF ENVIRONMENTAL PROTECTION OFFICE OF NEW JERSEY HERITAGE SURVEY HAMILTON TOWNSHIP 0112		Already Listed - Date		Nomination Filed — De	te		
W JERSEY DEPARTMENT OF ENVIRONMENTAL PROTECTION OFFICE OF NEW JERSEY HERITAGE SURVEY HAMILTON TOWNSHIP 0112		SHPO Opinion - Date		D.O.E Date		_	
OFFICE OF NEW JERSEY HERITAGE SURVEY HAMILTON TOWNSHIP 0112		Does Not Meet NR Criteria					
OFFICE OF NEW JERSEY HERITAGE SURVEY HAMILTON TOWNSHIP 0112	, . I	RSEY DEPARTMENT OF ENVIRO	NMENTAL PROTECTION			*	
LISTING SUBVEY FORM				SURVEY HAM	LTON TOW	NSHIP 011:	2
		_		1/07	ı		

INVENTORY # 0112-147

DPF-185B 5/84

PHOTO

Continuation Sheet for Inventory #147

quarters in Veal's Opera House. In 1936 Father Raymond Kavanagh, who was then Pastor, was responsible for building the shrine standing in front of the church. Although there have been a number of renovations and improvements to the church sanctuary and interior through the years, the major ones date from the late 1950s.

DPF-185B 5/84	PHOTO	INVENTOR	
	Mays Landing HD, Hamilton Townshi Atlantic County, NJ	DOROTHY! MA	# 006-24 YS LANDING,
		QUAD	QUAD RT 332
		1/4/K	MAP B
	-	The state of the s	13.77.21
		196	MAIN ST ATLANTIC AV
EJ .		MEYMON.	MAP C MAP
ITAG		ROAD RT 40	
HER	•		Po
RSEY			
W JE	ADDRESS/DESCRIPTION:	V.	7
NEV		, South of the Church	This house has
I, OFFICE OF NI (609) 292 - 2028	lost much of its original detail.	It is a two and hal	lf story three bay
FFIC 9) 29	<pre>building with an added dormer wit pedimented porch roof on metal po</pre>	h a shed roof. Over t sts.	the entrance is a
0,8			
110 25			
اوزن			
OTEC			
L PROTECTION, OFFICE OF NEW JERSEY HERITAGE ERSEY 08625 (609) 292 - 2028			
ਜ਼ ੇ			
ਜ਼ ੇ	ODICINAL USE:	CUDDENT USE.	
ਜ਼ ੇ	ORIGINAL USE: Residence CONDITION: Poor	CURRENT USE: INTEGRITY:	Residence Poor
ਜ਼ ੇ	CONDITION: Poor - SIGNIFICANCE:	INTEGRITY:	Poor
ਜ਼ ੇ	CONDITION: Poor SIGNIFICANCE: This house was original to this site in about 1912 when t	INTEGRITY: ly the sheriff's hous he new sheriff's hous	Poor se and was moved se was built.
ਜ਼ ੇ	CONDITION: Poor SIGNIFICANCE: This house was original to this site in about 1912 when t Subsequently a fire destroyed muc It is much altered from its origi	INTEGRITY: ly the sheriff's hous he new sheriff's hous h of the house and it nal appearance. A ph	Poor se and was moved se was built. was repaired. notograph of this
ਜ਼ ੇ	CONDITION: Poor SIGNIFICANCE: This house was original to this site in about 1912 when t Subsequently a fire destroyed muc It is much altered from its origi building at an uncertain date sho	INTEGRITY: ly the sheriff's hous he new sheriff's hous h of the house and it nal appearance. A ph	Poor se and was moved se was built. was repaired. notograph of this
ਜ਼ ੇ	CONDITION: Poor SIGNIFICANCE: This house was original to this site in about 1912 when t Subsequently a fire destroyed muc It is much altered from its origi	INTEGRITY: ly the sheriff's hous he new sheriff's hous h of the house and it nal appearance. A ph	Poor se and was moved se was built. was repaired. notograph of this
ਜ਼ ੇ	CONDITION: Poor SIGNIFICANCE: This house was original to this site in about 1912 when t Subsequently a fire destroyed muc It is much altered from its origi building at an uncertain date sho cross gable and front porch.	INTEGRITY: ly the sheriff's hous he new sheriff's hous h of the house and it nal appearance. A ph	Poor se and was moved se was built. was repaired. notograph of this wide with a
ਜ਼ ੇ	CONDITION: Poor SIGNIFICANCE: This house was original to this site in about 1912 when t Subsequently a fire destroyed muc It is much altered from its origi building at an uncertain date sho cross gable and front porch.	INTEGRITY: ly the sheriff's hous he new sheriff's hous h of the house and it nal appearance. A ph ws this as three bays	Poor se and was moved se was built. was repaired. notograph of this wide with a
3	CONDITION: Poor SIGNIFICANCE: This house was original to this site in about 1912 when t Subsequently a fire destroyed muc It is much altered from its origi building at an uncertain date sho cross gable and front porch.	INTEGRITY: ly the sheriff's hous he new sheriff's hous h of the house and it nal appearance. A ph ws this as three bays	Poor se and was moved se was built. was repaired. notograph of this wide with a
ਜ਼ ੇ	SIGNIFICANCE: This house was original to this site in about 1912 when t Subsequently a fire destroyed muc It is much altered from its origi building at an uncertain date sho cross gable and front porch. REFERENCES: See general survey	INTEGRITY: ly the sheriff's house he new sheriff's house house and it nal appearance. A phase this as three bays Bibliography for ful	Poor se and was moved se was built. was repaired. notograph of this wide with a
ਜ਼ ੇ	SIGNIFICANCE: This house was original to this site in about 1912 when t Subsequently a fire destroyed muc It is much altered from its origi building at an uncertain date sho cross gable and front porch. REFERENCES: See general survey	INTEGRITY: ly the sheriff's house he new sheriff's house house and it nal appearance. A phase this as three bays Bibliography for full	Poor se and was moved se was built. was repaired. notograph of this s wide with a
ਜ਼ ੇ	SIGNIFICANCE: This house was original to this site in about 1912 when t Subsequently a fire destroyed muc It is much altered from its origi building at an uncertain date sho cross gable and front porch. REFERENCES: See general survey NATIONAL REGISTER ELIGIBILITY Meets NR Criteria as: Object Site Structure Already Listed - Date	INTEGRITY: ly the sheriff's house he new sheriff's house house and it nal appearance. A phase this as three bays Bibliography for full	Poor se and was moved se was built. was repaired. notograph of this s wide with a
ਜ਼ ੇ	SIGNIFICANCE: This house was original to this site in about 1912 when t Subsequently a fire destroyed muc It is much altered from its origi building at an uncertain date sho cross gable and front porch. REFERENCES: See general survey NATIONAL REGISTER ELIGIBILITY Meets NR Criteria as: Object Site Structure Already Listed - Date	INTEGRITY: ly the sheriff's house he new sheriff's house house and it nal appearance. A phase this as three bays Bibliography for full Part of a District Commination Filed - Date	Poor se and was moved se was built. was repaired. notograph of this s wide with a
NEW JERSEY DEPARTMENT OF ENVIRONME CN 402, TRENTON, NEW JE	SIGNIFICANCE: This house was original to this site in about 1912 when t Subsequently a fire destroyed muc It is much altered from its origi building at an uncertain date sho cross gable and front porch. REFERENCES: See general survey NATIONAL REGISTER ELIGIBILITY Meets NR Criteria as: Object Site Structure Already Listed - Date D	INTEGRITY: ly the sheriff's house he new sheriff's house house and it nal appearance. A phase this as three bays Bibliography for full Part of a District Commination Filed - Date	Poor se and was moved se was built. was repaired. notograph of this s wide with a

784	Mays Landing HD, Hamilton Town	ship.	NEG. FILE	# 006-25	
	Atlantic County, NJ		DOROTHY! MA	YS LANDING,	
			QUAD	CALLO	
			. 1	-	RT 332
		}	16	કશ્ચિ	MAP B
			1/2	UST & B	MAN D
			16	13.00	
	_		140		
			1) Y MAIN AL	ATLANTIC AVE
			1		A A
EZ)			WEYMOUTH A	MAPE	MAP
AG.		·	ROAD		18 1 1 1 1 1 1 1 1 1 1 1 1 1 1 1 1 1 1
Ħ		Ļ	RT 40	10	
E				Y Y	3 61
7			MA (MA	PO	S. N
SE		1	THE STATE OF THE S		المُحْرِدُ ا
JER				1	<u>~~~~~~~~~~~~~~~~~~~~~~~~~~~~~~~~~~~~~</u>
≥	ADDRESS/DESCRIPTION: 100 Cape May Ave	This two and	a balf	ataur bia	
NE 88	house, a variant of stick and	Oueen Anne sty	a nair	the Proch	ntorian
OF NE	Parsonage. Yellow wood clapbo	pards cover the	exterio	r and one	hav wide
CE 92	entry porches have shingles in	the pediments	and lac	v brackets	The
FI(porch on the south side has do	oric columns on	brick p	iers. A	cross
L PROTECTION, OFFICE OF NEW JERSEY HERITAGE RSEY 08625 (609) 292 - 2028	gable faces Cape May Ave. The	windows are in	n a varī	ety of siz	
Z, C	configurations and have moulde	d wood lintels	•	-	
L PROTECTIC					
7EC 086	·				
× 301					
PESE					
19	·				
ΣZ					
O Z	ORIGINAL USE: Residence	CURRENT	USE:	Residenc	70
Z Z	CONDITION: Excellent	INTEGRI		Exceller	
F ENVIRONME TRENTON, NEW	SIGNIFICANCE:				
ЭF , Т	This is shown as	an almost squa	are two	story dwel	lling
1 T (with a small porch on the north	side on the 19	906 Sanb	orn Atlas.	. On the
N E	1931 Atlas it is 200 Cape May A	venue and has a	a porch	across the	south
ŽĮ.	side as well as the small porch	on the north	side. T	his house	has
A.	served as the Presbyterian pars	onage since its	s constr	uction nea	ir the
)EF	turn of the century.				
; <u>;</u>					
RSE.	REFERENCES: See general surv	ev Bibliography	y for fu	ll citatio	ns.
ЭЕ		o ₁	, 101 14		
NEW JERSEY DEPARTMENT O CN 402,					
Z			 		
	NATIONAL REGISTER ELIGIBILITY				
	☑ Meets NR Criteria as: ☐ Object ☐ Site ☐ Struc			•	
	Already Listed - Date	☐ Nomination Filed — Dat	e		
	SHPO Opinion - Date	D.O.E Date		_	
	Does Not Meet NR Criteria				
N IF	THE TOTAL DESCRIPTION OF THE PROPERTY AND ADDRESS OF THE PROPERTY ADDRESS OF THE PROPERTY AND ADDRESS OF THE PROPERTY ADDRESS OF THE PROPERTY AND ADDRESS OF THE PROPERTY ADDRESS OF T				
	RSEY DEPARTMENT OF ENVIRONMENTAL PROTECTION	CINDUEN HAMT	LTON TOW	NSHIP 011	2
	OF NEW JERSEY HERITAGE	SURVEY HAMI	LTON TOW	NSHIP 011	2

<u>INVENTORY # 011</u> NEG. FILE # 006-25

DPF-1858 5/84 РНОТО

OPF-185B	PHOTO Mays Landing HD, Hamilton Townsh	INVENTOR NEG FILE	RY # 0112-150
	Atlantic County, NJ	MAP.	PHICHAL EYAL CALLO
		J. J	MAP 'B'
		A P.E.	MAIN ATLANTIC AVE
ERITAGE		ROAD RT 40	
JERSEY H	ADDRESS/DESCRIPTION:	M. A.	AP D
L PROTECTION, OFFICE OF NEW JERSEY HERITAGE JERSEY 08625 (609) 292 - 2028	a half story bungalow which prob block is a rectangular shape wit the street. The facade is two b and the main entrance. A bracke entrance door. A shed roofed do roof and a gable roofed dormer e has an exposed rafter end. Ther side and a screened porch on the	h a gable roof with a ays wide and contains ted gable roofed hood rmer extends from one xtends from the other e is a small one stor	the pediment facing s a triple window d covers the main e side of the main r side. The roof
IVIRONME I ENTON, NEW JEI	ORIGINAL USE: Residence CONDITION: Excellent	CURRENT USE: INTEGRITY:	Residence Good
NEW JERSEY DEPARTMENT OF ENV CN 402, TREN	SIGNIFICANCE:	wn on the 1931 Sanbo	rn Atlas and is one
IEW JERSEY DEP	REFERENCES: Saul North Tract Bibliography for full citat	Map. See general sui ions.	rvey
Z	NATIONAL REGISTER ELIGIBILITY		
	☑ Meets NR Criteria as: ☐ Object ☐ Site ☐ Structur	e 🗵 Part of a District	
	☐ Already Listed – Date ☐		· · · · · · · · · · · · · · · · · · ·
	SHPO Opinion - Date	D.O.E Date	
	Does Not Meet NR Criteria		
	RSEY DEPARTMENT OF ENVIRONMENTAL PROTECTION OF NEW JERSEY HERITAGE	SURVEY HAMILTON TO	WNSHIP 0112

OFFICE OF NEW JERSEY HERITAGE

DPF-1858 5/84	РНОТО	INVENTORY # 0112-151
3/64	Mays Landing HD, Hamilton Township Atlantic County, NJ	MAP
	·	DOROTHY I MAYS LANDING QUAD QUAD RT 352
		1/4 MAP B
		IST ST & MAD B
	-	The state of the s
		MAIN ATLANTIC AVE
EŽ		WEYMOUTH ROAD THE ROA
ITAG		RT 40
HER	•	MAP O
SEY		
/ JER	ADDRESS/DESCRIPTION:	
NEW	216 Linwood. This	small one and a half story stucco
E OF 2 - 20	covered house was probably once id- Linwood. It is covered with stucc	and has a gable roof with its end
I, OFFICE OF NI (609) 292 - 2028	facing the street. The facade is window and main entrance on the fi	two bays wide and contains a triple
0,50 (609)	beneath a bracketed gable roofed he south side.	ood. There is a screened porch on the
CT10 625	south side.	
L PROTECTION, OFFICE OF NEW JERSEY HERITAGE RSEY 08625 (609) 292 - 2028		
L PROTECTIC		
*		
VIRONME NTON, NEW		CURRENT MCE.
VIRC	ORIGINAL USE: Residence CONDITION: Excellent	CURRENT USE: Residence INTEGRITY: Good
F EN	SIGNIFICANCE:	this is shown as a one story
NT 0 1 402	dwelling, 216 LKinwood, on the 193	l Sanborn Atlas. It is also on one
CN	of the lots shown in the Saul North	i fract laid out in 1925.
EPAR	•	
EY D		
JERS	REFERENCES: Saul North Tract Plants Bibliography for full citation	an. See general survey
NEW JERSEY DEPARTMENT OF EN CN 402, TRE	bibliography for full creation	15.
_	NATIONAL REGISTER ELIGIBILITY	
	☑ Meets NR Criteria as: ☐ Object ☐ Site ☐ Structure	☑ Part of a District
	Already Listed - Date Nor	
		.E Date
, ,	Does Not Meet NR Criteria RSEY DEPARTMENT OF ENVIRONMENTAL PROTECTION	
	E OF NEW JERSEY HERITAGE	SURVEY HAMILTON TOWNSHIP 0112
LISTING	G SURVEY FORM	DATE1/87

PHOTO				
Mays	Landing	HD,	Hamilton	Township,
Atla	ntic Cou	nty,	NJ	-

Residence

INVENTORY NEG. FILE #	007-06	-152
DOROTHY MAYS	LANDING QUAD	— RT 332
14	ST ST TO ST	
TAKE LENASE	MAIN	ATLANTIC AVE
WEYMOUTH ROAD	MAPC	MAPA
MAP	, AO	SECTION AND ADDRESS OF THE PARTY OF THE PART
Triple.		

ADDRESS/DESCRIPTION:

ORIGINAL USE:

LISTING SURVEY FORM

309 East Main St. White wooden clapboards cover this two and a half story house which probably dates from the middle of the nineteenth century. The main roof is a gable with its ridgeline parallel to the street. A steep cross gable on the front contains a pair of slender Gothic windows; scrolled brackets with pendants trim the Most of the second floor windows are two over two double roof cornice. hung wooden sash and there are many one over one double hung windows on the first floor. A bay window extends on the east side of the house and a one story porch with gallery above it crosses the facade. Behind the house is a one story outbuilding with gable roof and a one and a half story barn which has a square gable roofed belfry. A stone wall with wrought iron fence above it separates the house from the street. appears to be an older house which has been Victorianized. It has a large lot with mature trees.

CURRENT USE:

ΣŽ	CONDITION: Good	·	INTEGRITY:	Excellent
NEW JERSEY DEPARTMENT OF ENVIR CN 402, TRENT	on the 1931 Sanbo of the house give	rn Atlas. Althoug the impression th	house and outbuild h some research and at this house dates younger than that.	the appearance
NEW JERSEY DI	REFERENCES: Secritations.	e general survey B	ibliography for ful	1
	NATIONAL REGISTER ELIGIBILIT	TY		
	Meets NR Criteria as: Object			•
	Already Listed - Date		ination Filed — Date	
	☐ SHPO Opinion — Date ☐ Does Not Meet NR Criteria	□ D.O.	E Date	_
	RSEY DEPARTMENT OF ENVIRONS OF NEW JERSEY HERITAGE	MENTAL PROTECTION	SURVEY HAMILTON TOW	NSHIP 0112

DATE __1/87

)PF-185B 5/84	Mays Landing HD, Hamilton Townsh Atlantic County, NJ		ILE # 007-07
		DORDTHY; QUAD	MAYS LANDING DAILD CALLS
		TAR.	MAP B
		, in the second	MAIN THE ATLANTICAVE
UTAGE	<u>-</u>	ROAD RT 40	
L PROTECTION, OFFICE OF NEW JERSEY HERITAGE RSEY 08625 (609) 292 - 2028			MAP 0
v JE	ADDRESS/DESCRIPTION:		7
OF NEV	305 Main St. This the Wheaton House dated 1830. Whatwo and a half story house, which	nite aluminium sidi	
ICE 292	The shape is irregular and a slig	ghtly projecting wi	ng that faces the
OFF 09)	street is two bays wide with a st contains a Gothic window in the p		
رچ چ.	be replacements, but the first fl		
CTI(onto the porch. The three bay wi		
OTE	slightly recessed and contains the length windows. Chamfered column		
PR	and a wooden balustrade appears t	co be a replacement	
1911			
ME			
ENVIRONME L PROTECTIC RENTON, NEW JERSEY 08625	ORIGINAL USE: Residence CONDITION: Excellent	CURRENT USE: INTEGRITY:	Residence Fair
TRE	SIGNIFICANCE: It is shown on the	2 1931 Sanborn Atla	s with two small
MENT OF CN 402, '	outbuildings. This is designated	d as the Wheaton Ho	ouse, but there is
CN	only one building in this area or older house. However, local info		
ART	1830 house of George Wheaton. Ge	eorge Wheaton was a	shipbuilder at the
)EP/	mouth of Babcock Creek as early a		
EY I	Wheaton's ways were at the east e built the schooner "Napoleon" in		
ERS		rom Hamilton Towns	
NEW JERSEY DEPARTMENT OF CN 402, T	Commission, see narrative ar for full citations.	id general survey i	sibliography
Z	NATIONAL REGISTER ELIGIBILITY		
	Meets NR Criteria as: ☐ Object ☐ Site ☐ Structure	Part of a District	
		Nomination Filed - Date	
).O.E. – Date	
	Does Not Meet NR Criteria		

W JERSEY DEPARTMENT OF ENVIRONMENTAL PROTECTION OFFICE OF NEW JERSEY HERITAGE

SURVEY HAMILTON TOWNSHIP 0112

LISTING SURVEY FORM

DATE __1/87

PF-1858 /84	PROTO	NEC FILE # 0112-154
	Mays Landing HD, Hamilton Township, Atlantic County, NJ	NEG. FILE # 007-08
	Actancie Councy, No	DOROTHY I MAYS LANDING, QUAD QUAD
		RT 332
		MAP B
		The state of the s
	-	The state of the s
		TAE VOICE RT.
		MAIN ATLANTIC AVE
(*)		MAPA MAPE
AGI		ROAD
RIT	•	RT40
HE		MAP D
SEY		
ER		
3W.	ADDRESS/DESCRIPTION:	h-16
3 NE	207 Main St. This two and basically rectangular in shape and has som	
30	probably dates from about 1910. Gabled an	
FIC. 297	from the main roof which is basically gabl	e in shape. The facade is
OFI (99)	three bays wide and the main entrance is i story porch which circles around the front	
ξ, β	The porch roof has a cross gable in the ce	
CTI(supported by square wooden columns standing	g on square brick piers.
3E 88	Turned balusters and handrail form the por	
PRO	clapboards cover most of the exterior, but two bay windows - one at the side and one	
L S	Most of the windows are one over one double	e hung sash, but there is a
	stained glass window in the east bay of the	e first floor facade.
Z Z		
0 K	Vegraence	RENT USE: Residence
ENVIRONME L PROTECTION, OFFICE OF NEW JERSEY HERITAGE RENTON, NEW JERSEY 08625 (609) 292 - 2028	9004	EGRITY: Good
	SIGNIFICANCE: This house does not appear	on the 1908 Frazer man, but
402	it is on the 1931 Sanborn Atlas in the same	
MENT OF CN 402,	two story dwelling with wrap around porch.	It is a good example of its
E	type.	
EPA		
ΥD		
RSE	REFERENCES: See general survey Bibliogra	anhy for full
/JE	citations.	apny for rain
NEW JERSEY DEPARTMENT OF CN 402, T		
	NATIONAL REGISTER ELIGIBILITY	
	Maria Data - Data - Data - Maria - Maria - Cara	Nanta .
	Meets NR Criteria as: Object Site Structure Part of a I	
		- Date
	SHPO Opinion - Date D.O.E Date	
	☐ Does Not Meet NR Criteria	
₩ JE	RSEY DEPARTMENT OF ENVIRONMENTAL PROTECTION	MAMILTON TOWNSHIP 0112

DATE __1/87

В	РНОТО		INVENTORY NEG. FILE #		155
	Mays Landing HD, Hamilton Townsh Atlantic County, NJ	nip,	MAP .	S LANDING QUAD	FT-310
			The second	35 T ST S	—RT 332
	•		ELAPE	MAIN MAPC	ATLANTIC AV
			RT 40	K AO	STATE TO THE STATE OF THE STATE
			F. Styles		TANK
	ADDRESS/DESCRIPTION: Behind 207 Main S is covered with white clapboards facade. The facade is four bays the center. The ridgeline of the and from it two gable roofed dors	<pre>, and a one s wide and con e gable roof</pre>	tory porc tains the	ch crosses main ent	its rance in
"	Residence ORIGINAL USE: Good	CURREN		Residenc Good	e
L		INTEGR	ITY:	Good building	with
	ORIGINAL USE: Good CONDITION: SIGNIFICANCE: This is shown as a porch on the 1931 Sanborn Atlas.	INTEGR a one story ac Then, as too	ITY: ccessory day, it s	Good building tood behi	with
	ORIGINAL USE: Good CONDITION: SIGNIFICANCE: This is shown as porch on the 1931 Sanborn Atlas. Main Street. REFERENCES: See general survey	INTEGR a one story ac Then, as too	ITY: ccessory day, it s	Good building tood behi	with
	ORIGINAL USE: Good CONDITION: SIGNIFICANCE: This is shown as a porch on the 1931 Sanborn Atlas. Main Street. REFERENCES: See general survey citations.	INTEGR a one story ac Then, as too	ITY: ccessory day, it s	Good building tood behi	with
	ORIGINAL USE: Good CONDITION: SIGNIFICANCE: This is shown as porch on the 1931 Sanborn Atlas. Main Street. REFERENCES: See general survey citations. NATIONAL REGISTER ELIGIBILITY Meets NR Criteria as: Object Site Structure Already Listed - Date	INTEGR a one story ac Then, as too	ITY: ccessory day, it s for ful	Good building tood behi	with

OFFICE OF NEW JERSEY HERITAGE

LISTING SURVEY FORM

DPF-185B	РНОТО	INVENTORY # 0112-156
5/84	Mays Landing HD, Hamilton Township, Atlantic County, NJ	NEG. FILE # 007-10 MAP DOROTHY I MAYS LANDING QUAD QUAD
	-	MAP B' MAIN ST ATENUTIC AVE
ERSEY HERITAGE	-	MAP'S
VIRONME L PROTECTION, OFFICE OF NEW JERSEY HERITAGE NTON, NEW JERSEY 08625 (609) 292 - 2028	ADDRESS/DESCRIPTION: William Moore Jr. House - St. Built between 1872 and 1879, this three story Villa style has an almost flat roof from which A pair of arched openings filled with louver belfry which has an almost flat roof with tilt bay of this three bay wide house projects sl. siding covers the exterior, but most of the double hung wooden sash surrounded by wood from The main entrance, a double door with arched is in the central bay. A one story porch cre roof is supported by chamfered wooden posts balustrade connects the posts and triple hung either side of the door lead to the porch.	y dwelling in the Italian ch a square belfry projects. s are on each side of the my cross gables. The central ightly. White aluminum windows are two over two rames with molded lintels. panels in the upper half, osses the facade. Its flat with open brackets. A sawn
nvironme Enton, ne	CONDITION: Excellent INTEGR	TT USE: Convent
NEW JERSEY DEPARTMENT OF EN CN 402, TRE	This is shown as a lot belong atlas and the house of William Moore, Jr. is years later on the Woolman & Rose map. Will Moore Sr., who lived nearly across the street attorney practicing in Mays Landing, and like town's most prominent citizens.	shown on the lot a few iam Moore, son of William (Inventory #1) was an
VEW JERSEY	REFERENCES: Atlases and maps as noted; Hall also see narrative and full bibliography.	ll's <u>Daily Union History</u> ,
_	NATIONAL REGISTER ELIGIBILITY	
	☐ Meets NR Criteria as: ☐ Object ☐ Site ☐ Structure ☐ Part of a Distructure	ict ·

W JERSEY DEPARTMENT OF ENVIRONMENTAL PROTECTION

Already Listed - Date _____

SHPO Opinion - Date ____ Does Not Meet NR Criteria

OFFICE OF NEW JERSEY HERITAGE

SURVEY HAMILTON TOWNSHIP 0112

☐ Nomination Filed — Date ___

□ D.O.E. - Date_

DATE __1/87

HOIO	
	Hamilton Township,
Atlantic County,	NJ

INVENTORY #	0112- 007-11,	
DOROTHY I MAYS !		
i a	DAD	RT 332
CARREL SERVICE	ST LLE	MAP "B"
Et Jan	\$4 7" 5" A	
1)	MAIN	ATLANTIC AVE
WEYMOUTH ROAD	MAPC	MAPA
RT 40		\$ 1
MAP		SE 1 N
No. of the last of		THE STATE OF THE S

ADDRESS/DESCRIPTION: Main Street at intersection with Farragut - County Court House Complex. There has been a considerable amount of renovation and alteration on the original Court House building and the two other buildings associated with it. All the buildings have been connected by an arcade, there is much new brick facing, and many windows are replacements. The central section which was the original Court House dates from 1837, the date of the establishment of Atlantic County and the designation of Mays Landing as the county seat. Today this section is three bays wide with a pyramidal roof topped by an octagonal belfry with domed roof.

ORIGINAL	USE:	_
CONDITION	V :	Good

Municipal

CURRENT USE:

Municipal

INTEGRITY: Good

SIGNIFICANCE:

Although there have been mandy alterations to these buildings over the years, they are highly significant to the history of Mays Landing as the tangible evidence of its history as a county seat. Despite alterations, the three buildings retains much of their original fabric, and continue to serve their original purposes. In 1870 the surrogate was Solomon Devinney who lived on the south side of West Main Street, but a separate building was erected for the Surrogate much

REFERENCES: Photographs in post card folder and in Industrial Land Development Brochure, and Absegami Yesteryear. Maps as noted; John W. Barber and Henry Howe. Historical Collections of the State of New Jersey.

N	TIC	NAT	REGIS	TER FI	ICIRII	ITY
712	7 T T		. 1/4/01/3	ILREI	TOIDIT	411

Meets NR Criteria as:	Object Site	☐ Structure	Part of a District	•
☐ Already Listed — Date		_ Non	nination Filed — Date _	
SHPO Opinion - Date		_ D.O	.E Date	
Does Not Meet NR Cri	iteria			

W JERSEY DEPARTMENT OF ENVIRONMENTAL PROTECTION

OFFICE OF NEW JERSEY HERITAGE

SURVEY HAMILTON TOWNSHIP 0112

DATE __1/87

Description for #157 continued: A pedimented frontispiece entrance surrounds the main entrance door in the central bay. The court house is connected by a new arcaded section to the Clerk's Office on the west. The Clerk's office is five bays wide with a four bay wide addition to its west. The roof is flat with a low parapet. The main entrance in the central bay is surrounded by a frontispiece entrance above which there is a small balustrade. The Surrogate's Office is connected to the Court House by another arcaded section to the east. The Surrogate's Office is now identical to the Clerk's Office. There is a sketch of the Court House in the 1844 history by Barber in which the Court House has a very different shape. The Court House with Clerk's Office and Surrogate's Office on either side is also shown in the 1870s maps, but the two offices are not actually the present brick buildings.

Description Continued: later than that. The Clerk's Office has the date 1906 on it, and it is shown in a slightly different shape on the 1906 Sanborn Atlas. Both the Clerk's Office and the Surrogate's Office are shown in their present positions on the 1931 Sanborn Atlas. The Court House complex is important for its association with the history of Atlantic County, Hamilton Township, and Mays Landing. The statue of the native American in front of the complex is the work of Bill Boyer and dates from 1981.

DPF-185B 5/84	PHOTO Mays Landing HD, Hamilton Township	INVENTORY #	007-16-10
RSEY HERITAGE	Atlantic County, NJ	DOROTHY MAYS QUAD WEYMOUTH ROAD RT 40 RAP	MAIN TO ATLANTIC AVE
L PROTECTION, OFFICE OF NEW JERSEY HERITAGE JERSEY 08625 (609) 292 - 2028	ADDRESS/DESCRIPTION: Memorial Park. Th covers about half a block bounded May Avenue and Park. It is a flat trees, park benches, a fountain wi Wescoat, and a modern war memorial now called Park, but at one time i that there were trees here.	, rectangular, piece th a statue, a marker . The small street be	mplex, Main, Cape of land with to Richard hind the Park is
*	ORIGINAL USE: CONDITION: Good	CURRENT USE: INTEGRITY:	Park
NEW JERSEY DEPARTMENT OF ENVIRONME CN 402, TRENTON, NE	On the 1870s maps to current Park Place does not exist. lot near the Surrogate's Office. show Park Place (Grove St.) in plated lot. According to the 250th Anniv by public officials as Industrial The first public drinking fountain and in 1920 a new monument honored	The 1906 and 1931 Sance and the present paersary Book, the site Park near the turn of was installed in the the men who served iook; See general surv	is shown on the born Atlases rk as an empty was set aside the century. park in 1907 n World War I.
2		mination Filed - Date	
	☐ Does Not Meet NR Criteria).E Date	
	RSEY DEPARTMENT OF ENVIRONMENTAL PROTECTION OF NEW JERSEY HERITAGE	SURVEY HAMILTON TOWN	SHIP 0112
LISTING	G SURVEY FORM	DATE1/87	

Significance for #158 Continued: The plate from that monument is now on the exterior of the Building Inspector's office on Second Street. John W. Underhill, for many years the town's only black resident, came to Mays Landing in the early twentieth century. Underhill opened a store and became a highly respected self-educated businessman. When Underhill died without heirs, he left a large portion of his estate to Hamilton Township to benefit education and parks. Two thirds of the Underhill estate funded installation of a fountain and benches and other improvements to Memorial Park. The present fountain, cherry trees, walks, and other improvements were a result of the Underhill bequest. In 1955 the new monument honoring veterans of World Wars I, II, and the Korean War replaced the older World War I monument.

DPF-185B 5/84	PHOTO	INVENTORY # 0112-159	
3/0-	Mays Landing HD, Hamilton Township, Atlantic County, NJ	NEG. FILE # 007-20 MAP DOROTHY I MAYS LANDING	
		QUAD QUUD RT 352	
		MAP B'	
*		13, 1, 51	
		To a series of the series of t	
		MAPC" ATLANTICAVE	
AGE		ROAD TO THE TOTAL	
IERI	·	RT 40	
L PROTECTION, OFFICE OF NEW JERSEY HERITAGE RSEY 08625 (609) 292 - 2028		MAP O	
/ JER	ADDRESS/DESCRIPTION:		
OF NEW	Mays Landing Presbyterian Chur	ch. This church is already	
CE OI	listed in the National Register of Historic Places and the nomination describes it as follows: "Built in 1841, Mays Landing Presbyterian Church is a vernacular neoclassical structure approximately 30 feet		
I, OFFICE (609) 292	wide, 25 feet high, and 42 feet long set upon is fronted by a Roman Doric portico. The four	a full ground floor. It	
10N,	rest on a brick podium surmounted by a wooden rise two transverse flights of steps leading	balustrade behind which	
TECTIC 08625	The windows are double hung sash, 8 over 8 on over 16 in the Sanctuary. The front facade i	the ground floor, and 16	
_ PRO	the other walls are commond bond."	s riemish bond blick while	
1			
NME Z, NE		um van	
F ENVIRONME TRENTON, NEW	ORIGINAL USE: Church CURREL CONDITION: Excellent INTEG	NT USE: Church RITY: Excellent	
OF EN	SIGNIFICANCE: A portion of the statement of	significance says, "Used	
AENT O CN 402,	continuously since its construction in 1841, Presbyterian Church is a fine regional exampl		
IRTM C	Neo-Classical architecture with a simple Gree preserved on the exterior and interior, the p	k Revival interior. Well	
DEP/	associated with Reverend Allen H. Brown, past 1862-72, and a prominent figure in the growth	or from 1846-54 and	
RSEY	Southern New Jersey in the last half of the 1 REFERENCES: National Register Nomination		
NEW JERSEY DEPARTMENT OF EN CN 402, TRE	nacional Register nominacion		
N.	NATIONAL REGISTER ELIGIBILITY		
	MATIONAL REGISTER ELIGIDILITY		

☐ Meets NR Criteria as: ☐ Object ☐ Site Structure Part of a District Already Listed - Date 7/21/81 ☐ Nomination Filed - Date _____ SHPO Opinion - Date □ D.O.E. - Date_ Does Not Meet NR Criteria **N JERSEY DEPARTMENT OF ENVIRONMENTAL PROTECTION** SURVEY HAMILTON TOWNSHIP 0112 OFFICE OF NEW JERSEY HERITAGE

DATE __1/87

LISTING SURVEY FORM

Description #159 Continued: The podium is stretcher bond. The cast iron supports on the ground floor bear the characteristic "W" marking of the Weymouth Iron Furnace. The churh remained virtually unaltered until 1964, when an addition to the original structure was built. One ground floor rear window was removed in order to connect that part of the building to the heater room contained in the addition, and a portion of the back wall aproximately three feet by 6 1/2 feet was removed to link the structure to the hallway of the new section. The addition has not affected the integrity of the original building. It is a one story brick structure, and it is joined to the old church by an enclosed breezeway.

DPF-185B	РНОТО	INVENTORY #	0112-160
5/84	Mays Landing HD, Hamilton Township, Atlantic County, NJ	MAP)1-14
	Actuates Councy, No	DOROTHY I MAYS LAI QUAD I QUA	
			- RT 332
		J. S.	MAP B
		(1) 13 to	7, 51
		AAE 13	A A
			MAPO MAP
39		WEYMOUTH ROAD	MAP
L PROTECTION, OFFICE OF NEW JERSEY HERITAGE RSEY 08625 (609) 292 - 2028		RT 40	
HER		MAP D	Y 1 6 1
SEY			4
JER			· ·
IEW B	ADDRESS/DESCRIPTION: Wescoat Free Burying Ground		
I, OFFICE OF NI (609) 292 - 2028	Presbyterian and Methodist churches on Mair old graves, and has some large trees. The		
ICE (surrounded by hairpin type fence.	P20 00	
OFF 09) 2			
ON, 0	_		
CTI(
L PROTECTIC			
L PR RSE			
JE			
ME			
VIRONME NTON, NEW	Otto =	RENCEUSEary	
		egr gov a	
NEW JERSEY DEPARTMENT OF EN CN 402, TREI	SIGNIFICANCE: The land was a gir		
NT 7 400	Westcoat to provide a burying ground and plantists, Methodists, Presbyterians, Quaker		
TW D	Societies. Several sources say there was a		
PAR	meeting house on the property; it was demole Methodist Church building was erected. The		
Z DE	grave of Martin Synnott who was a partner	in Synnott and	Smiley,
SSE	a firm active in the maritime business. (S REFERENCES: Most general references		
V JEI	include information on this burying ground "Tombstone Inscriptions of Mays Landing Cer		
NE	manuscript in Atlantic County Historical So	ociety.	
	NATIONAL NECESTER ELECTION BY PHY Bibliography for full c	itations.	
	Meets NR Criteria as: Object Site Structure Part of a I	District ·	
		- Date	
	☐ SHPO Opinion — Date ☐ D.O.E. — Date		
	Does Not Meet NR Criteria		
, . J	RSEY DEPARTMENT OF ENVIRONMENTAL PROTECTION		

OFFICE OF NEW JERSEY HERITAGE

SURVEY HAMILTON TOWNSHIP 0112

DATE __1/87

Significance for #160 Continued: Synnott died in 1812 and a relative, Thomas W. Synnott of Wenonah, New Jersey offered to part for part of a new iron fence around the cemetry provided the townspeople would raise the balance of the money needed. They raised the money and the fence that currently surrounds the graveyard is the result. One of the oldest graves is that of Daniel Frazier, who served in the Revolutionary War and died in 1791.

DPI 5/8	B5 B	

INVENTORY #	
NEG. FILE # 07	
QUAD MAYS LAND	ONG
	RT 332
TA ST	WAP 'B'
LE LE STATE OF THE	n 57
Lety 1 ST	RT.
	ATLANTIC AVE
WEYMOUTH	MAPA
TOTAL III	
RT 40	1
/ MAP D /	E N

ADDRESS/DESCRIPTION:

First United Methodist Church. White aluminium siding now covers the exterior of this ell-shaped Gothic church. It was built in 1848 and rebuilt in 1888. A square tower rises to a pyramidal spire at the intersection of the ell. The main entrance is through this tower and is a panelled wooden door. Above the door and on one side are round windows; above them are heavy louvers with sawn work above All windows are Gothic and brackets with a quatrefoil motif trim the eaves of the gable roof.

ORIGINAL USE: CONDITION:

Church Excellent

CURRENT USE: INTEGRITY:

Church Good

Although there was a very simple meeting house on this SIGNIFICANCE: Site in the late eighteenth or early nineteenth century, the first Methodist Church building in this section of Mays Landing was probably a two story6 wooden building constructed here in 1848. Fire destroyed that church in 1888 and the congregation then met in the Presbyterian Church and in the Court House. Bishop Foss dedicated the new church, the present one, in early 1889. In 1910 an expanding congregation created new rooms by raising the basement. In 1925 the church gained new floors, a choir loft, pulpit, and pipe organ.

Methodist Church History, 250th Anniversary book, see

Bibliography for full citations.

NATIONAL REGISTER ELIGIBILITY	
☑ Meets NR Criteria as: ☐ Object ☐ Site	☐ Structure
Already Listed - Date	Nomination Filed — Date
SHPO Opinion - Date	D.O.E Date
Does Not Meet NR Criteria	

W JERSEY DEPARTMENT OF ENVIRONMENTAL PROTECTION

OFFICE OF NEW JERSEY HERITAGE

DATE __1/87

SURVEY HAMILTON TOWNSHIP 0112

LISTING SURVEY FORM

L PROTECTION, OFFICE OF NEW JERSEY HERITAGE CN 402, TRENTON, NEW JERSEY 08625 (609) 292 - 2028 **NEW JERSEY DEPARTMENT OF ENVIRONME**

DPF-185B 5/84	PHOTO Mayo Landing UD Hamilton Mounghin	INVENTORY # 0112-162 NEG. FILE # 007-23
	Mays Landing HD, Hamilton Township Atlantic County, NJ	DOROTHY! MAYS LANDING,
		QUAD QAILO
		MAP B'
		The ST E ST WALL B
		The state of the s
		MAND ST ATLANTIC AVE
		MAPA MAPA
AGE		ROAD TO
L PROTECTION, OFFICE OF NEW JERSEY HERITAGE RSEY 08625 (609) 292 - 2028		RT 40
H X		MAP O N
RSE		
W JE	ADDRESS/DESCRIPTION:	
, NE 128	Main Street. An en	tirely new facade with store window building. This is now Paul V.Sipala
E OF 2 - 2(appliance store.	
I, OFFICE OF NI (609) 292 - 2028		
0,509)		
T102		
TEC 086		
L PROTECTIC		
ä		
AE NE¥		
NO. N.	ORIGINAL USE: Store	CURRENT USE: Store
ENT	CONDITION: Good	INTEGRITY: Poor
NEW JERSEY DEPARTMENT OF ENVIRONME CN 402, TRENTON, NEW	SIGNIFICANCE: This shows as a dru	g store on 1906 Sanborn Atlas and as
NT (a store on 1913. This is probably Dr. D. B. Ingersoll (as per the 187	the house which was the office of 70s atlases) and which was hadly
T S	damaged by the fire which consumed	the first Methodist Church building
PAR	and son Robert in the 1870 and 1880	ician, is listed with his wife Mary census.
Y DE		
RSE	REFERENCES lished manuscript, no author,	
W JE	Atlantic County Historical Society. See general survey F	Bibliography for full
Ä	citations.	
	NATIONAL REGISTER ELIGIBILITY	
	☐ Meets NR Criteria as: ☐ Object ☐ Site ☐ Structure	☐ Part of a District
	Already Listed - Date Non	nination Filed — Date
	SHPO Opinion — Date D.O.	E Date
1	☑ Does Not Meet NR Criteria	
	RSEY DEPARTMENT OF ENVIRONMENTAL PROTECTION OF NEW JERSEY HERITAGE	SURVEY HAMILTON TOWNSHIP 0112
		DATE 1/87

DPF-185B 5/84	PHOTO Mays Landing HD, Hamilton Township	INVENTORY NEG. FILE #	
	Atlantic County, NJ	DOROTHY : MAY	5 LANDING QUAD
		La Kerta	MAP B
<u> </u>		WEYMOUTH ROAD	MAIN ST ATLANTICAY MAP C MAP
EY HERITA	• •	RT 40 MAP	
ERSI			A. A
L PROTECTION, OFFICE OF NEW JERSEY HERITAGE RSEY 08625 (609) 292 - 2028	ADDRESS/DESCRIPTION: 456 Main. This is a gable roof; the gable end faces the formstone and retains almost none of is perpendicular to the street, and the south side originally, before the addition was added to the street side.	street. It is now f its original deta the main entrance ne modern one story	covered with il. The ridgeline was probably on
L PROTECTION JERSEY 08625			
/IRONME VTON, NEW	Residence ORIGINAL USE: Good CONDITION:	CURRENT USE: INTEGRITY:	Residence Poor
RTMENT OF ENV CN 402, TRE	SIGNIFICANCE: This house probably of radically changed. It is shown on b		90, but has been Sanborn Atlases.
NEW JERSEY DEPARTMENT OF ENVIRONME CN 402, TRENTON, NEW	REFERENCES: See general survey Bi	bliography for ful	1
	NATIONAL REGISTER ELIGIBILITY		
	☐ Meets NR Criteria as: ☐ Object ☐ Site ☐ Structure [Part of a District	•
	☐ Already Listed – Date ☐ Nomin	nation Filed - Date	
		Date	•
	Does Not Meet NR Criteria		
	RSEY DEPARTMENT OF ENVIRONMENTAL PROTECTION OF NEW JERSEY HERITAGE	SURVEY HAMILTON TOWN	NSHIP 0112

DPF-1858 5/84	PHOTO Mays Landing HD, Hamilton Township,	INVENTORY # 0112-164 NEG. FILE # 007-25
	Atlantic County, NJ	DOROTHY! MAYS LANDING, QUAD QUAD
		RT 332
		MAP B
		F. F
		MARY ST ATLANTIC AVE
rage		ROAD I
HERIT		RT40
SEY I		MAPO
W JEF	ADDRESS/DESCRIPTION:	*
L PROTECTION, OFFICE OF NEW JERSEY HERITAGE RSEY 08625 (609) 292 - 2028	gable roof with its ridgeline parallel	nd a half story Gothic house has a to the street. A cross gable
FICE (containing a small Gothic window is wit work is now in progress and the facade	is being altered. It was
t, OFI (609)	originally three bays wide and still re hung sash windows. A porch across most	of the facade is undergoing
CT10P 625	work, but has a bracket trimmed cornice siding covers the exterior.	e on its roof. White asbestos
ROTE P 08		
L PROTECTIC		
IVIRONME ENTON, NEW		
IRON TON,	ORIGINAL USE: Residence	CURRENT USE: Vacant INTEGRITY: Fair
F ENV TREN	CONDITION: Poor SIGNIFICANCE:	
AENT OF CN 402, "	This is on both the 1906 a 2 story dwelling with a porch across	and the 1931 Sanborn Atlases as part of the facade.
CN		
EPAR		
SEY D	BEEEDENGE	
NEW JERSEY DEPARTMENT OF EN CN 402, TRE	REFERENCES: See general survey Bibli citations.	ography for full
NE NE	NATIONAL REGISTER ELIGIBILITY	
	•	a of a Western
	Meets NR Criteria as: ☐ Object ☐ Site ☐ Structure	
	SHPO Opinion - Date D.O.E De	ate
	☐ Does Not Meet NR Criteria	
N IE	RSEV DEPARTMENT OF ENVIRONMENTAL PROTECTION	••

W JERSEY DEPARTMENT OF ENVIRONMENTAL PROTECTION OFFICE OF NEW JERSEY HERITAGE

SURVEY HAMILTON TOWNSHIP 0112

LISTING SURVEY FORM

DATE __1/87

	Mays Landing HD, Hamilton Towns			007-26	
	Atlantic County, NJ	000	OTHY MAY	SLANDING,	
	-	G	DAUK	QUAD	
					RT 332
		`	The N	8 3	MAP "B"
			14	37 57 8 8	
	-		12	1 1 1 1 1 1 1 1 1 1 1 1 1 1 1 1 1 1 1	
			APE !	Value A	. By
			~ ` \	MAN ST	ATLANTIC AV
,			1	3 MAPC	MAP
Ħ		WE	MOUTH		
[AC		Ra	1 3	X	(2)
R		RT	40 Jik	140	
HE			MAP		到 食?
ΕY					3 T
RS			Note &		THE T
' JE	ADDRESS/DESCRIPTION:	11			<u> </u>
E	41 Main Street.	This two and a h	alf sto	ry buildi	ng was
OF NE - 2028	probably originally in the Gree	k Revival style.	It is	three bay	s wide
3.0	and five bays deep with a low p	itch gable roof	with it	s pedimen	t facing
1CI 292	the street. The siding is now	a mix of wood cl	apboard	s and asp	halt.
, OFFICE (609) 292	There is a storefront on the fi	rst floor and th	e side	windows o	n the
L PROTECTION, OFFICE OF NEW JERSEY HERITAGE JERSEY 08625 (609) 292 - 2028	first floor have been closed up nine over nine double hung sash	. The windows o	n the s	second flo	or are
101 5	in the over hine doubte hung sash	•			
3CT 862	•				
TE O					
PRC					
LI					
1, 4					
AE É					
Z, Z	077077777 1707	OUDDENT I	uce.	_	
\$ 5 I	ORIGINAL USE: Store	CURRENT I		Bakery	
= -	CONDITION. Bois	ተእነጥ ድ ር ው ተጥነ	v •		
NVII	CONDITION: Fair	INTEGRIT	Y:	Poor	
F ENVII TRENT	SIGNIFICANCE				
r of Environme 02, trenton, new	SIGNIFICANCE: This was the store of Simon Han	thorne, later op	erated	bv Mrs. N	at age
ENT OF ENVII N 402, TRENT	SIGNIFICANCE: This was the store of Simon Han Mattix, Robert Bing and Melvin 40 was the local sheriff and ev	thorne, later op Morse. In 1860 entually became	erated Simon one of	by Mrs. N Hanthorn Mays Land	at age ing's
IMENT OF ENVII CN 402, TRENT	SIGNIFICANCE: This was the store of Simon Han Mattix, Robert Bing and Melvin 40 was the local sheriff and ev richest men and a large landhol	thorne, later op Morse. In 1860 entually became der. One sourc	erated Simon one of e savs	by Mrs. N Hanthorn Mays Land that at o	at age ing's ne time
ARTMENT OF ENVII CN 402, TRENT	SIGNIFICANCE: This was the store of Simon Han Mattix, Robert Bing and Melvin 40 was the local sheriff and ev richest men and a large landhol the second floor was used by th	thorne, later op Morse. In 1860 entually became der. One sourc e Unity Lodge of	erated Simon one of e says the Fr	by Mrs. N Hanthorn Mays Land that at o ee and Ac	at age ing's ne time cepted
DEPARTMENT OF ENVII CN 402, TRENT	SIGNIFICANCE: This was the store of Simon Han Mattix, Robert Bing and Melvin 40 was the local sheriff and evrichest men and a large landhol the second floor was used by th Masons. This building is a gen	thorne, later op Morse. In 1860 entually became der. One sourc e Unity Lodge of eral store on th	erated Simon one of e says the Fr e 1906	by Mrs. N Hanthorn Mays Land that at o ee and Ac Sanborn A	at age ing's ne time cepted
Y DEPARTMENT OF ENVII CN 402, TRENT	SIGNIFICANCE: This was the store of Simon Han Mattix, Robert Bing and Melvin 40 was the local sheriff and ev richest men and a large landhol the second floor was used by th	thorne, later op Morse. In 1860 entually became der. One sourc e Unity Lodge of eral store on th	erated Simon one of e says the Fr e 1906	by Mrs. N Hanthorn Mays Land that at o ee and Ac Sanborn A	at age ing's ne time cepted
ISEY DEPARTMENT OF ENVII CN 402, TRENT	SIGNIFICANCE: This was the store of Simon Han Mattix, Robert Bing and Melvin 40 was the local sheriff and evrichest men and a large landhol the second floor was used by th Masons. This building is a gen By 1930 another building, now d	thorne, later op Morse. In 1860 entually became der. One sourc e Unity Lodge of eral store on th	erated Simon one of e says the Fr e 1906	by Mrs. N Hanthorn Mays Land that at o ee and Ac Sanborn A	at age ing's ne time cepted
JERSEY DE PARTM ENT OF ENVII CN 402, TRENT	SIGNIFICANCE: This was the store of Simon Han Mattix, Robert Bing and Melvin 40 was the local sheriff and evrichest men and a large landhol the second floor was used by th Masons. This building is a gen By 1930 another building, now d	thorne, later op Morse. In 1860 entually became der. One sourc e Unity Lodge of eral store on th emolished, was a	erated Simon one of e says the Fr e 1906 ttached	by Mrs. N Hanthorn Mays Land that at o ee and Ac Sanborn A to it.	at age ing's ne time cepted
EW JERSEY DEPARTMENT OF ENVII CN 402, TRENT	SIGNIFICANCE: This was the store of Simon Han Mattix, Robert Bing and Melvin 40 was the local sheriff and evrichest men and a large landhol the second floor was used by th Masons. This building is a gen By 1930 another building, now d	thorne, later op Morse. In 1860 entually became der. One source Unity Lodge of eral store on the emolished, was a	erated Simon one of e says the Fr e 1906 ttached	by Mrs. N Hanthorn Mays Land that at o ee and Ac Sanborn A to it.	at age ing's ne time cepted
NEW JERSEY DEPARTMENT OF ENVIF	SIGNIFICANCE: This was the store of Simon Han Mattix, Robert Bing and Melvin 40 was the local sheriff and evrichest men and a large landhol the second floor was used by th Masons. This building is a gen By 1930 another building, now described to the second floor was used by the Masons. This building is a gen By 1930 another building, now described to the second floor was used by the Masons. This building is a gen By 1930 another building, now described to the second floor was used by the Masons. This building is a gen By 1930 another building, now described to the second floor was used by the Masons. This building is a gen By 1930 another building, now described to the second floor was used by the Masons. This building is a gen By 1930 another building the second floor was used by the Masons. This building is a gen By 1930 another building the second floor was used by the Masons. This building is a gen By 1930 another building the second floor was used by the Masons. This building is a gen By 1930 another building the second floor was used by the Masons. This building is a gen By 1930 another building the second floor was used by the Masons.	thorne, later op Morse. In 1860 entually became der. One source Unity Lodge of eral store on the emolished, was a	erated Simon one of e says the Fr e 1906 ttached	by Mrs. N Hanthorn Mays Land that at o ee and Ac Sanborn A to it.	at age ing's ne time cepted
NEW JERSEY DEPARTMENT OF ENVII CN 402, TRENT	SIGNIFICANCE: This was the store of Simon Han Mattix, Robert Bing and Melvin 40 was the local sheriff and evrichest men and a large landhol the second floor was used by th Masons. This building is a gen By 1930 another building, now described to the second floor was used by the Masons. This building is a gen By 1930 another building, now described to the second floor was used by the Masons. This building is a gen By 1930 another building, now described to the second floor was used by the Masons. This building is a gen By 1930 another building, now described to the second floor was used by the Masons. This building is a gen By 1930 another building, now described to the second floor was used by the Masons. This building is a gen By 1930 another building the second floor was used by the Masons. This building is a gen By 1930 another building the second floor was used by the Masons. This building is a gen By 1930 another building the second floor was used by the Masons. This building is a gen By 1930 another building the second floor was used by the Masons. This building is a gen By 1930 another building the second floor was used by the Masons.	thorne, later op Morse. In 1860 entually became der. One source Unity Lodge of eral store on the emolished, was a	erated Simon one of e says the Fr e 1906 ttached	by Mrs. N Hanthorn Mays Land that at o ee and Ac Sanborn A to it.	at age ing's ne time cepted
NEW JERSEY DEPARTMENT OF ENVII CN 402, TRENT	SIGNIFICANCE: This was the store of Simon Han Mattix, Robert Bing and Melvin 40 was the local sheriff and evrichest men and a large landhol the second floor was used by the Masons. This building is a gen By 1930 another building, now described and the survey Bibliography for further than the second floor was used by the Masons. This building is a gen By 1930 another building, now described by the survey Bibliography for further than the second floor was used by the Masons. This building is a gen By 1930 another building, now described by the second floor was used by the Masons. This building is a gen By 1930 another building for further than the second floor was used by the Masons. This building is a gen By 1930 another building for further than the second floor was used by the Masons. This building is a gen By 1930 another building for further than the second floor was used by the Masons. This building is a gen By 1930 another building for further than the second floor was used by the Masons. This building is a gen By 1930 another building for further than the second floor was used by the Masons. This building floor floor was used by the Masons. This building for further than the second floor was used by the Masons. This building floor floor floor was used by the Masons of the second floor was used by the Masons of the second floor f	thorne, later op Morse. In 1860 entually became der. One sourc e Unity Lodge of eral store on th emolished, was a r more on Hantho ll citations.	erated Simon one of e says the Fr e 1906 ttached	by Mrs. N Hanthorn Mays Land that at o ee and Ac Sanborn A to it.	at age ing's ne time cepted
NEW JERSEY DEPARTMENT OF ENVII CN 402, TRENT	SIGNIFICANCE: This was the store of Simon Han Mattix, Robert Bing and Melvin 40 was the local sheriff and evrichest men and a large landhol the second floor was used by the Masons. This building is a gen By 1930 another building, now described Bibliography for fusurey Bibliography for fusurey Bibliography for fusurey Bibliography for fusures NR Criteria as:	thorne, later op Morse. In 1860 entually became der. One source Unity Lodge of eral store on the emolished, was a remore on Hantholl citations.	erated Simon one of e says the Fr e 1906 ttached rn and	by Mrs. N Hanthorn Mays Land that at o ee and Ac Sanborn A to it.	at age ing's ne time cepted
NEW JERSEY DEPARTMENT OF ENVII	SIGNIFICANCE: This was the store of Simon Han Mattix, Robert Bing and Melvin 40 was the local sheriff and evrichest men and a large landhol the second floor was used by th Masons. This building is a gen By 1930 another building, now described another building, now described by Bibliography for fusivey Bibliography for fusivey Bibliography for fusivey Bibliography for fusive Meets NR Criteria as: Object Site Struct Already Listed - Date	thorne, later op Morse. In 1860 entually became der. One sourc e Unity Lodge of eral store on th emolished, was a r more on Hantho ll citations. The Part of a District Nomination Filed - Date -	erated Simon one of e says the Fr e 1906 ttached rn and	by Mrs. N Hanthorn Mays Land that at o ee and Ac Sanborn A to it. general	at age ing's ne time cepted
NEW JERSEY DEPARTMENT OF ENVII CN 402, TRENT	SIGNIFICANCE: This was the store of Simon Han Mattix, Robert Bing and Melvin 40 was the local sheriff and evrichest men and a large landhol the second floor was used by the Masons. This building is a gen By 1930 another building, now described another building, now described Bibliography for fusurey Bibliography for fusurey Bibliography for fusures NR Criteria as: Meets NR Criteria as: Object Site Structure Stru	thorne, later op Morse. In 1860 entually became der. One source Unity Lodge of eral store on the emolished, was a remore on Hantholl citations.	erated Simon one of e says the Fr e 1906 ttached rn and	by Mrs. N Hanthorn Mays Land that at o ee and Ac Sanborn A to it. general	at age ing's ne time cepted
NEW JERSEY DEPARTMENT O CN 402,	SIGNIFICANCE: This was the store of Simon Han Mattix, Robert Bing and Melvin 40 was the local sheriff and evrichest men and a large landhol the second floor was used by the Masons. This building is a gen By 1930 another building, now described By 1930 another building, now described Bibliography for fusivey Bibliography fusivey Bibliography for fusivey Bibliography fusivey Bibliography fusivey Bibliography fusivey Bib	thorne, later op Morse. In 1860 entually became der. One sourc e Unity Lodge of eral store on th emolished, was a r more on Hantho ll citations. The Part of a District Nomination Filed - Date -	erated Simon one of e says the Fr e 1906 ttached rn and	by Mrs. N Hanthorn Mays Land that at o ee and Ac Sanborn A to it. general	at age ing's ne time cepted
NEW JERSEY DEPARTMENT O	SIGNIFICANCE: This was the store of Simon Han Mattix, Robert Bing and Melvin 40 was the local sheriff and evrichest men and a large landhol the second floor was used by the Masons. This building is a gen By 1930 another building, now described By 1930 another building, now described Bibliography for fusivey Bibliography fusivey Bibliography for fusivey Bibliography fusivey Bibliography fusivey Bibliography fusivey Bibliography fusivey Bibliog	thorne, later op Morse. In 1860 entually became der. One source Unity Lodge of eral store on the emolished, was a remore on Hantholl citations. The Part of a District Nomination Filed - Date	erated Simon one of e says the Fr e 1906 ttached rn and	by Mrs. N Hanthorn Mays Land that at o ee and Ac Sanborn A to it. general	at age ing's ne time cepted tlas.
O NEW JERSEY DEPARTMENT O	SIGNIFICANCE: This was the store of Simon Han Mattix, Robert Bing and Melvin 40 was the local sheriff and evrichest men and a large landhol the second floor was used by the Masons. This building is a gen By 1930 another building, now described By 1930 another building, now described Bibliography for fusivey Bibliography fusivey Bibliography for fusivey Bibliography fusivey Bibliography fusivey Bibliography fusivey Bib	thorne, later op Morse. In 1860 entually became der. One sourc e Unity Lodge of eral store on th emolished, was a r more on Hantho ll citations. The Part of a District Nomination Filed - Date -	erated Simon one of e says the Fr e 1906 ttached rn and	by Mrs. N Hanthorn Mays Land that at o ee and Ac Sanborn A to it. general	at age ing's ne time cepted tlas.

INVENTORY # 011 NEG. FILE # 007-26

DPF-1858 5/84

РНОТО

Continued Significance for #165: Hanthorn evidently opened his store after serving as sherriff, because the 1870 census lists Hanthorn at age 50 as a dry goods and grocery merchant. His worth was \$40,000 making him one of the richest men in town. He lived with his wife Sarah, five children, a nurse for the children. A hostler and team driver also lived in the same house indicating that he had his own private carriage and horses.

DPF-185B 5/84	PHOTO Mays Landing HD, Hamilton Townshi	INVENTOR NEG. FILE	XY # 0112-167 # 007-28
	Atlantic County, NJ	MAP	ANDING CAUD
		J'E	MAP B
	•	LA PE	MAIN ST ATLANTIC AVE
SEY HERITAGE	•	ROAD RT 40	K AO
JERS	ADDRESS/DESCRIPTION: 110 Main Classification	\\\\\\\\\\\\\\\\\\\\\\\\\\\\\\\\\\\\\\	
L PROTECTION, OFFICE OF NEW JERSEY HERITAGE JERSEY 08625 (609) 292 - 2028	saying it is the T. Cain House, do siding with brown trim now covers ell shaped house with gable roof street. The windows are double have surrounded with wooden frames main entrance which is in the centrace of the street is mostly replacement mater.	the exterior of thi which has its ridgel ung sash with six ov . A modest frontisp tral bay. A one sto	ellow asbestos s three bay wide ine parallel to the ver six lights and biece surrounds the
VVIRONME ENTON, NEW	ORIGINAL USE: Residence CONDITION: Good	CURRENT USE: INTEGRITY:	Residence Fair
NEW JERSEY DEPARTMENT OF EN CN 402, TREI	SIGNIFICANCE:	s as 2 story dwellin ain is listed in the	g on both 1906 and
EW JERSEY D	REFERENCES: See general survey citations.	Bibliography for fu	11
Z	NATIONAL REGISTER ELIGIBILITY		
	Meets NR Criteria as: □ Object □ Site □ Structure	N Part of a Dietrict	
	- · ·	omination Filed — Date	
		O.E Date	
	Does Not Meet NR Criteria		
	RSEY DEPARTMENT OF ENVIRONMENTAL PROTECTION	TIL VITT MAN	WOULD 0112
OFFICE	OF NEW JERSEY HERITAGE	SURVEY HAMILTON TO	NUSHID OTIS

DATE __1/87

LISTING SURVEY FORM

PHOTO							
Ma	ys	Landi	ng HD,	Ham	ilton	Township	,
At	lan	tic C	ounty,	NJ		_	

INVENTORY NEG. FILE #		-168
DOROTHY MAY	'S LANDING QUAD	
A A THE LEWIS DE LA PARTIE DE L	A STAN	RT 332
(ELAPE	WAN II	ATLANTIC AVE
RT 40	MAP'C'	MAP?
MAF		A A N

ADDRESS/DESCRIPTION: 207 Main Street. Red asbestos siding covers much of the exterior of this Gothic and stick style house which probably dates from about 1880. The main roof is a gable with its ridgeline parallel to the street. It is broken by two cross gables on the facade. These cross gables and the end pediments are filled with fishscale shingles and are trimmed with sawn bargeboards. Arch topped windows with drip moulds and small panes surrounding the upper sash fill the front cross gables. The facade is five bays wide and the entrance is in the central bay within a three bay wide porch. Chamfered posts with lacy brackets and a sawn balustrade trim the porch. Most of the windows appear to be replacements.

ORIGINAL U	SE:
CONDITION:	

Residence

Excellent

CURRENT USE: INTEGRITY:

Residence

Good

SIGNIFICANCE:

This is shown as a 2 story dwelling on both 1906 and 1931 Sanborn Atlases. It probably dates from 1880 to 1890 and retains much of its original wood trim.

REFERENCES: See general survey Bibliography for full citations.

NATIONAL REGISTER ELIGIBILITY

Meets NR Criteria as:	Object:	☐ Site	☐ Structure	Part of a District
Already Listed Date			□ Non	sination Filed - Date

☐ SHPO Opinion — Date ______ ☐ D.O.E. — Date _____

Does Not Meet NR Criteria

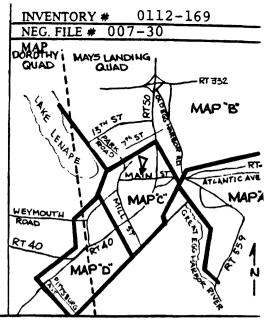
W JERSEY DEPARTMENT OF ENVIRONMENTAL PROTECTION OFFICE OF NEW JERSEY HERITAGE

SURVEY HAMILTON TOWNSHIP 0112

LISTING SURVEY FORM

DATE __1/87

РНОТО	
	Hamilton Township,
Atlantic County,	NJ



ADDRESS/DESCRIPTION:

213 Main St. This two and a half story building has a steep pitch gable roof with its end facing the street. White asbestos siding now covers the exterior. Many of the windows are two over two double hung wooden sash. There is an arch topped window with drip mould in the gable pediment. A second floor porch trimmed with chamfered posts, openwork brackets and sawn balustrade crosses the three bay wide facade. There is a barber shop on the first floor which has two entrances and show windows which are an alteration.

ORIGINAL USE:	Store	CURRENT USE:	Commercial
CONDITION: Go	od <u>-</u>	INTEGRITY:	Good

Deed records indicate that this building was built in about 1890. The balcony is unusual and its interesting wood trim makes the building one of the outstanding ones on Main Street. The 1906 Sanborn Atlas shows the building as vacant and it was a store in 1931.

Therefore, it is uncertain whether it has always had a commercial use

or not.

REFERENCES: See general survey Bibliography for full citations.

NATIONAL REGISTER ELIGIBILITY		
☑ Meets NR Criteria as: ☐ Object ☐ Site	Structure Part of a District	
Already Listed - Date	☐ Nomination Filed — Date	
SHPO Opinion - Date	D.O.E Date	
☐ Does Not Meet NR Criteria		

SURVEY HAMILTON TOWNSHIP 0112

LISTING SURVEY FORM

1/8 4	Mays Landing HD, Hamilton Townsh		NEG. FILE #		
	Atlantic County, NJ	D	MAP DRUTHY I MAYS	I ANDING .	
			QUAD	DAUL	
					- RT 332
			18 1	હીશ્વી	MAP "B"
			1	LA ST & BY	WIL B
			(E)	3 .r. 57 1	
			140		
				X	RT
					ATLANTIC AVE
				3 MAPE	MAP
9		L L	EYMOUTH	\\\\\\\\\\\\\\\\\\\\\\\\\\\\\\\\\\\\\\	
Ţ		1	- 13		
8 8	·	100	740	** \	
Ξ			MAP.	o l	EL P
Ē			Se s		4 T
RS S				,	THE STATE OF THE S
, JE	ADDRESS/DESCRIPTION:				
E .	303 Main St. Thi	s two and a ha	lf story	dwelling	has some
Z 80	Queen Anne elements. Its main ro	of is a gable	with its	shingle f	illed
- 7 O	pediment facing the street. A l				
CE	side above a two story bay windo				
E (the main entrance is in the west	bay. The win	dows are	now board	ed up
ō §	and white asbestos siding covers	the exterior.			
L PROTECTION, OFFICE OF NEW JERSEY HERITAGE JERSEY 08625 (609) 292 - 2028					
TI(
ස ද					
7 2					
PR SE					
一系					
3					
高克					
Ž ,					
2 2	ORIGINAL USE: Residence	CURRENT		Vacant	
<u>≥</u>	CONDITION: Good -	INTEGRI	Y:	Good	
OF ENVIRONME , TRENTON, NEW	SIGNIFICANCE:				
OF 2, 1	This building is				
MENT OI CN 402,	from near the turn of the centur			present s	ize and
	shape on both the 1906 and 1931	Sanborn atlase	s.		
É					
¥.					
NEW JERSEY DEPARTMENT O CN 402,					
SE	REFERENCES: See general surve	w Bibliography	for full	l	
ER	REFERENCES: See general surve	a profrograbit	IOI IUI.	L	
~	r cuarious.				
-	C104010				
Ä	0104010				
Z					
Z	NATIONAL REGISTER ELIGIBILITY				
N.	NATIONAL REGISTER ELIGIBILITY	- Man of a District			
Z	NATIONAL REGISTER ELIGIBILITY Meets NR Criteria as: Object Site Structure				
NE	NATIONAL REGISTER ELIGIBILITY Meets NR Criteria as: Object Site Structure	re ZPart of a District Nomination Filed — Date			
N	NATIONAL REGISTER ELIGIBILITY Meets NR Criteria as: Object Site Structus Already Listed — Date	Nomination Filed - Date		•	
Z.	NATIONAL REGISTER ELIGIBILITY Meets NR Criteria as: Object Site Structus Already Listed — Date				
E	NATIONAL REGISTER ELIGIBILITY Meets NR Criteria as: Object Site Structus Already Listed — Date	Nomination Filed - Date			
• • •	NATIONAL REGISTER ELIGIBILITY Meets NR Criteria as: Object Site Structus Already Listed — Date	Nomination Filed — Date D.O.E. — Date			
, JI	NATIONAL REGISTER ELIGIBILITY Meets NR Criteria as: Object Site Structus Already Listed — Date	Nomination Filed - Date			
w Ji OFFICI	NATIONAL REGISTER ELIGIBILITY Meets NR Criteria as: Object Site Structur Already Listed — Date	Nomination Filed — Date D.O.E. — Date			

<u>INVENTORY</u> # 0112 NEG. FILE # 007-31

0112-170

DPF-1858 5/84 PHOTO

5/84	Mays Landing HD, Hamilton Towns	hip,	NEG. FILE #	007-32	
	Atlantic County, NJ	0	MAP ORDTHY! MAYS	LANDING,	
			QUAD	DAULO	RT 332
			16 11	88	
			14	THE ST E S	MAP B
			The state of the s	1, 1, 2, T	
			APE		RI
			* - *	MAINIST	ATLANTIC AV
(*)			(EV)	MAPC	MAP
AG		1	EYMOUTH TOAD	XX Y	
R		L.	740	AO I	
E			MAP	ים"	E P
SEY			N. J.		Str. A
ER			I Egg		EX.
EW]	ADDRESS/DESCRIPTION: 307 Main St. Thi	s small one st	ory flat	roofed h	uildina
L PROTECTION, OFFICE OF NEW JERSEY HERITAGE RSEY 08625 (609) 292 - 2028	is a rectangular shape with its	narrow end fac	ing the	street.	There is
E OI	a small parapet on the front, ar	nd light green	wooden c	lapboards	cover
FICI 29%	most of the exterior.				
I, OFFICE (609) 292					
Ä, S					
L PROTECTION LERSEY 08625					
) TE					
PRO					
ER C					
N M					
Š Š Š,	ORIGINAL USE: Store	CURRENT		Vacant	
F ENVIRONME TRENTON, NEW	CONDITION: Good	INTEGRI'	TY:	Good	
FE TR	SIGNIFICANCE: This building sho	ws as milliner	v stora /	on the 10	06
NEW JERSEY DEPARTMENT OI CN 402,	Sanborn Atlas and as a store on	the 1931 Sanbo	rn Atlas	on the 19	00
EN C					
RTA					
J. J					
Z DE					
SE	DEEEDENGES. Co. monoyol suyuu	Diblicamanha.	£ £ 1 :	•	
JER	REFERENCES: See general surve	sy Bibliography	for full	L	
EW.	0-50-50				
Z					
	NATIONAL REGISTER ELIGIBILITY				
	Meets NR Criteria as: Object Site Struct	ure			
		Nomination Filed — Date			
		D.O.E Date			
	Does Not Meet NR Criteria	J D.U.E DEIC		•	
]					
	RSEY DEPARTMENT OF ENVIRONMENTAL PROTECTION	SURVEY_HAMI1	TON TOWN	SHIP 0112	2
UFFICE	E OF NEW JERSEY HERITAGE				
LISTIN	G SURVEY FORM	DATE $\frac{1/87}{}$			

PHOTO

DPF-185B 5/84 INVENTORY # 0112-171 NEG. FILE # 007-32

DPF-185B 5/84	PHOTO Mays Landing HD, Hamilton Townsh		VENTORY : EG. FILE #	# 0112·	-1/2
·	Atlantic County, NJ	DOR.	AP OTHY! MAYS	LANDING ,	
		Ch	UAD C	AUAD	RT 332
)	A. T.	ST B	MAP B
			Ety. 13	1.51 A	۱
				MAIN ST	ATLANTIC AVE
Б.		MEA	MOUTH	I MAP'C	MAP
UTAC		RT 4	1 1	X0 34	E A E
ү не			MAP	.D.	\$ 1 _N
ERSE			XXXXIII Y		TANKA I
EW JI	ADDRESS/DESCRIPTION: 311 Main St. This				
(609) 292 - 2028	gable roof with its ridgeline par family house and has been divided	l since at leas	t 1906.	White a	aluminum
7FICE	siding covers the exterior, and in There are two over two double hur				l trim.
N, O, (609)					
3CT10 8625					
ROT EY 0					
L PROTECTION, OFFICE OF NEW JERSEY HERITAGE JERSEY 08625 (609) 292 - 2028					
ä	Store			Residenc	ce
ä	ORIGINAL USE: Excellent	CURRENT U		Residenc Fair	ce
VIRONME NTON, NEW JÊ	ORIGINAL USE: Excellent CONDITION:	INTEGRITY	<u> </u>	Fair	
VIRONME NTON, NEW JÊ	ORIGINAL USE: Excellent CONDITION: SIGNIFICANCE: It appears to date much of the early twentieth century	INTEGRITY from mid nine	: teenth o	Fair century.	For
VIRONME NTON, NEW JÊ	ORIGINAL USE: Excellent CONDITION: SIGNIFICANCE: It appears to date	INTEGRITY from mid nine	: teenth o	Fair century.	For
VIRONME NTON, NEW JÊ	ORIGINAL USE: Excellent CONDITION: SIGNIFICANCE: It appears to date much of the early twentieth century	INTEGRITY from mid nine	: teenth o	Fair century.	For
VIRONME NTON, NEW JÊ	ORIGINAL USE: Excellent CONDITION: SIGNIFICANCE: It appears to date much of the early twentieth centu this building.	INTEGRITY e from mid nine ary there was a	teenth (Fair century. in one ha	For
VIRONME NTON, NEW JÊ	ORIGINAL USE: Excellent CONDITION: SIGNIFICANCE: It appears to date much of the early twentieth century	INTEGRITY e from mid nine ary there was a	teenth (Fair century. in one ha	For
ä	ORIGINAL USE: Excellent CONDITION: SIGNIFICANCE: It appears to date much of the early twentieth centu- this building. REFERENCES: See general survey	INTEGRITY e from mid nine ary there was a	teenth (Fair century. in one ha	For
VIRONME NTON, NEW JÊ	ORIGINAL USE: Excellent CONDITION: SIGNIFICANCE: It appears to date much of the early twentieth centu- this building. REFERENCES: See general survey citations.	INTEGRITY from mid nine ry there was a Bibliography	teenth of store	Fair century. in one ha	For
VIRONME NTON, NEW JÊ	ORIGINAL USE: Excellent CONDITION: SIGNIFICANCE: It appears to date much of the early twentieth centure this building. REFERENCES: See general survey citations. NATIONAL REGISTER ELIGIBILITY Meets NR Criteria as: Object Site Structure	INTEGRITY from mid nine ry there was a Bibliography	teenth of store	Fair century. in one ha	For
VIRONME NTON, NEW JÊ	ORIGINAL USE: Excellent CONDITION: SIGNIFICANCE: It appears to date much of the early twentieth centure this building. REFERENCES: See general survey citations. NATIONAL REGISTER ELIGIBILITY Meets NR Criteria as: Object Site Structure Already Listed - Date	INTEGRITY from mid nine ry there was a Bibliography	teenth of store	Fair century. in one ha	For
VIRONME NTON, NEW JÊ	ORIGINAL USE: Excellent CONDITION: SIGNIFICANCE: It appears to date much of the early twentieth centure this building. REFERENCES: See general survey citations. NATIONAL REGISTER ELIGIBILITY Meets NR Criteria as: Object Site Structure Already Listed - Date	INTEGRITY from mid nine fry there was a Bibliography Part of a District Commination Filed - Date	teenth of store	Fair century. in one ha	For
NEW JERSEY DEPARTMENT OF ENVIRONME	ORIGINAL USE: Excellent CONDITION: SIGNIFICANCE: It appears to date much of the early twentieth centure this building. REFERENCES: See general survey citations. NATIONAL REGISTER ELIGIBILITY Meets NR Criteria as: Object Site Structure Already Listed - Date	INTEGRITY from mid nine fry there was a Bibliography Part of a District Commination Filed - Date	teenth of store	Fair century. in one ha	For alf of

ADDRESS/DESCRIPTION: 313-315 Main. This was once an ell shaped Gothic cottage. It has a gable roof, and lacy bargeboards and pendants trim the roof ends. A small one story commercial addition has been added to the front which is today the office of the Atlantic County Record. White aluminum siding covers the exterior and many of the windows are replacements. There is a screened porch at the intersection of the ell.

ORIGINAL USE: CONDITION: Fair

Residence

CURRENT USE:

Residence

INTEGRITY: Good

SIGNIFICANCE:

This building shows as a single dwelling in the 1906 Sanborn Atlas and its style indicates that it was built in about 1890. By 1931 it had become a two family dwelling and the front commercial addition was made after that date. Although the front addition seems incompatable with the original house, the newspaper it houses is an important part of life in Mays Landing.

REFERENCES: See general survey Bibliography for full citations.

NATIONAL REGISTER ELIGIBILITY

Meets NR Criteria as:	Object Site	☐ Structure	Part of a District	•
☐ Already Listed — Date		☐ Nor	mination Filed — Date.	

☐ SHPO Opinion - Date _____ ☐ D.O.E. - Date_____

Does Not Meet NR Criteria

W JERSEY DEPARTMENT OF ENVIRONMENTAL PROTECTION OFFICE OF NEW JERSEY HERITAGE

SURVEY HAMILTON TOWNSHIP 0112

LISTING SURVEY FORM

DATE __1/87

L PROTECTION, OFFICE OF NEW JERSEY HERITAGE **NEW JERSEY DEPARTMENT OF ENVIRONME**

CN 402, TRENTON, NEW JERSEY 08625

(609) 292 - 2028

DPF-185B 5/84	РНОТО	INVENTORY # 0112-174
5/64	Mays Landing HD, Hamilton Township Atlantic County, NJ	MAP DOROTHY: MAYS LANDING, QUAD QUAD
		RT 352 MAP 'B'
TAGE		MAIN ST ATEANTIC AV
JERSEY HERI		MAP 0
VIRONME L PROTECTION, OFFICE OF NEW JERSEY HERITAGE NTON, NEW JERSEY 08625 (609) 292 - 2028	house has a steep pitch gable roof	wooden sash windows and the main . Tan asbestos siding covers the
VIRONME NTON, NEW	ORIGINAL USE: Dwelling CONDITION: Good	CURRENT USE: Dwelling INTEGRITY: Good
NEW JERSEY DEPARTMENT OF EN CN 402, TREI	SIGNIFICANCE: The 1870s maps indicate from	cate that this might be a Champion near the middle of the nineteenth of Mays Landing purchased the house
NEW JERSEY I	REFERENCES: See general survey I citations.	Bibliography for full
	NATIONAL REGISTER ELIGIBILITY	
		Part of a District mination Filed — Date .E. — Date
	RSEY DEPARTMENT OF ENVIRONMENTAL PROTECTION OF NEW JERSEY HERITAGE	SURVEY HAMILTON TOWNSHIP 0112
	G SURVEY FORM	DATE1/87

DPF-185B 5/84	PHOTO Mays Landing HD, Hamilton Township Atlantic County, NJ	INVENTORY # 0112-175 NEG. FILE # 007-36
ERSEY HERITAGE		DOROTHY I MAYS LANDING QUAD RT 352 MAP 'B' MEYMOUTH ROAD MAP 'D' MAP
E L PROTECTION, OFFICE OF NEW JERSEY HERITAGE Ew Jersey 08625 (609) 292 - 2028	parallel to the street tops this re and a half story house. Most of th hung wooden sash with simple archit family house with two panelled door clapboard with blue trim cover the	re windows are six over six double crave wooden frames. This is a two so on the facade. Tan wooden
VIRONME NTON, NEW	ORIGINAL USE: Residence CONDITION: Good	CURRENT USE: Residence INTEGRITY: Excellent
NEW JERSEY DEPARTMENT OF ENVIRONME CN 402, TRENTON, NEV	and is probably the house of J. Cha early twentieth century it was a tw shown on both the 1906 and 1931 San one of the older houses on Main Str the streetscape.	from the early nineteenth century, mpion on the 1870 maps. By the to family dwelling with a porch as
_	NATIONAL REGISTER ELIGIBILITY	
	Meets NR Criteria as: □ Object □ Site □ Structure □ Already Listed − Date □ Norm	☑ Part of a District ination Filed — Date
		E Date
	RSEY DEPARTMENT OF ENVIRONMENTAL PROTECTION OF NEW JERSEY HERITAGE	SURVEY_HAMILTON TOWNSHIP 0112
	G SURVEY FORM	DATE1/87
''	· - · - · - · - · - · · · · · ·	

DPF-185B	РНОТО	INVENTORY # 0112-177
5/84	Mays Landing HD, Hamilton Township, Atlantic County, NJ	NEG. FILE # 008-03 NEG. FILE # 008-03 DOROTHY MAYS LANDING QUAD RT 332 MAP B ATLANTIC AVE MAP A ROAD RT 40 MAP D MAP D MAP D
ERSE		
VIRONME L PROTECTION, OFFICE OF NEW JERSEY HERITAGE NTON, NEW JERSEY 08625 (609) 292 - 2028	ADDRESS/DESCRIPTION: 329 Main St. This is a one s roof with its ridgeline parallel to street. wide with a door in the central bay within a entrance porch. A screened porch at the nor by plain Tuscan columns.	The facade is three bays one bay wide gable roofed
VIRONME NTON, NEV	ORIGINAL USE: Residence CURRE	NT USE: Residence
VIR	CONDITION: Excellent INTEG	2.022
NEW JERSEY DEPARTMENT OF EN CN 402, TRE	SIGNIFICANCE: This house dates from after l same house shown here on the 1931 Sanborn At	
VEW JERSEY DEI	REFERENCES: See general survey Bibliograp citations.	hy for full
~	NATIONAL REGISTER ELIGIBILITY	

N JERSEY DEPARTMENT OF ENVIRONMENTAL PROTECTION OFFICE OF NEW JERSEY HERITAGE

Already Listed - Date _____

SHPO Opinion - Date ____

Does Not Meet NR Criteria

Meets NR Criteria as: Object Site Structure Part of a District

SURVEY HAMILTON TOWNSHIP 0112

LISTING SURVEY FORM

DATE __1/87

☐ Nomination Filed — Date _____

☐ D.O.E. - Date_____

PHOTO					
May	γs	Landing	HD,	Hamilton	Township,
At:	lar	ntic Cour	nty,	NJ	_

INVENTORY # NEG. FILE # 00	0112-178 08-04
DOROTHY I MAYS LAN	DING,
	RT 332
13 1 5T	MAP 'B'
TAKE CENTRAL STREET	
	MAIN ST ATLANTIC AVE
WEYMOUTH ROAD	MAPA FE
RT 40 MAP D	
MAP D	

339 W. Main Street. This ell shaped Gothic house has a gable roof. The gable end of one leg of the ell faces the street and has large cornice returns. There is an arch topped window with drip mould in the pediment. This facade is three bays wide and the main entrance is in the north bay within a one bay wide entrance porch which has a gable roof supported by clusters of slender Tuscan columns. The other leg of the ell is also three bays wide facing the street and has a steep cross gable which contains an arch topped window with drip mould. Most of the windows are two over two double hung sash. A screened porch with gallery fills the intersection of the ell. White wooden clapboards cover the exterior and full length windows on the facade indicate that it was once crossed by a porch.

ORIGINAL USE: CONDITION:

Residence Excellent CURRENT USE: INTEGRITY:

Residence Excellent

SIGNIFICANCE:

There have been a number of alterations to this house over the years, most of which appear to be fairly fashionable updates. A part of the house may date from the 1870s. It is shown in the 1906 Sanborn Atlas with outbuildings and is also in the 1931 Sanborn Atlas. It has a front porch on the earlier atlas.

REFERENCES: See general survey Bibliography for full citations.

NATIONAL REGISTER ELIGIBILITY

✓ Meets NR Criteria as: ☐ Object ☐ Site ☐ Already Listed — Date ______

Structure Part of a District

☐ Nomination Filed — Date ____

SHPO Opinion — Date ____

□ D.O.E. – Date_____

☐ Does Not Meet NR Criteria

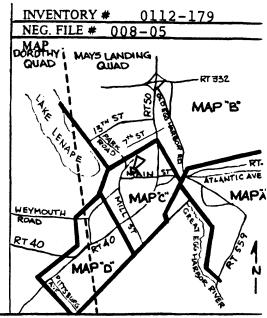
W JERSEY DEPARTMENT OF ENVIRONMENTAL PROTECTION OFFICE OF NEW JERSEY HERITAGE

SURVEY HAMILTON TOWNSHIP 0112

LISTING SURVEY FORM

PHOTO

Mays Landing HD,	Hamilton Township,
Atlantic County,	
<i>1</i>	



ADDRESS/DESCRIPTION: 347 Main St. The three bay wide main section has a gable roof with ridgeline parallel to the street. It now has a large dormer projecting toward the street and a one story addition across the facade. Light green aluminum siding covers the exterior and many of the windows are now three over one double hung wooden sash.

ORIGINAL USE: CONDITION:

Residence

CURRENT USE:

Residence

Excellent

INTEGRITY: Poor

SIGNIFICANCE:

This house probably dates from the 1920s and has undergone many alterations. This building shows as a two story dwelling on both 1906 and 1931 Sanborn Atlases, but the later one might be a different house meaning this dates from the 1920s. Deed records also indicate construction in the 1920s.

REFERENCES:

See general survey Bibliography for full

citations.

NATIONAL	KEGISTER	FLIGIBILITY	•
	•		

Meets NR Criteria as: Object Site Structure Part of a District

Already Listed - Date _____

☐ Nomination Filed — Date _____

☐ SHPO Opinion - Date ___

☐ D.O.E. - Date_

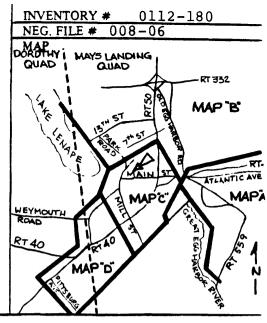
Does Not Meet NR Criteria

W JERSEY DEPARTMENT OF ENVIRONMENTAL PROTECTION OFFICE OF NEW JERSEY HERITAGE

SURVEY HAMILTON TOWNSHIP 0112

LISTING SURVEY FORM

PHOTO					
Mays	Land	ling	HD,	Hamilton	Township,
Atla	ntic	Cou	nty,	NJ	



ADDRESS/DESCRIPTION:

353 Main St. Wooden clapboards and shingles cover the exterior of this two and a half story stick style house with Gothic elements. It is currently painted in two shades of green. This ell shaped house has a steep gable roof, one end of which faces the street. This end is two bays wide and contains the main entrance. Two over two double hung sash windows are trimmed with what appears to be their original louvered blinds and are surrounded by wooden frames with molded lintels. A porch across the facade and side has a shed roof with cross gable above the entrance. Chamfered posts with scrolled openwork brackets support the roof.

ORIGINAL USE:

Residence

CURRENT USE: INTEGRITY:

Residence Excellent

CONDITION:

Excellent

SIGNIFICANCE:

The trim, siding, and other elements of this house are in excellent condition and it is an excellent example of its type. It probably dates from about 1890 and is shown as a two story dwelling, same shape as today, on both the 1906 and 1931 Sanborn Atlases.

REFERENCES:

See general survey Bibliography for full

citations.

N	A]	CIO	N	AL	RE	GIS	TER	ELI	GIBI	LIT	Y
---	----	-----	---	----	----	-----	-----	-----	------	-----	---

Meets NR Criteria as:	Object Site	☐ Structure	Part of a District	•
Already Listed - Date		☐ Non	ination Filed — Date	
☐ SHPO Opinion - Date		_ □ D.O.	E Date	

W JERSEY DEPARTMENT OF ENVIRONMENTAL PROTECTION

OFFICE OF NEW JERSEY HERITAGE

Does Not Meet NR Criteria

SURVEY HAMILTON TOWNSHIP 0112

LISTING SURVEY FORM

PHOTO	INVENTORY # 0112-181
PHOTO Mays Landing HD, Hamilton Township, Atlantic County, NJ	NEG. FILE # 008-07 MAP DORDTHY I MAYS LANDING QUAD RT 332 MAP "B" ATLANTIC AVE MAPA RT 40 RT 40
ADDRESS/DESCRIPTION: At the intersection of 1.01. This two story garage building the intersection of Main and Mill streto simulate coursed stone, it has a confidence are large six over six windows, entrance on the first floor. On the stouched hung sash windows.	eets. Constructed of concret block ombination flat and hipped roof. show windows and a vehicle
ORIGINAL USE: Garage CONDITION: Good SIGNIFICANCE: This dates from before here in 1906; the garage shows in 1931 used for a garage, its earlier use is evidence of the early automobile age in	evident. It is the tangible

REFERENCES: See general survey Bibliography for full citations.

NATIONAL REGISTER ELIGIBILITY

Meets NR Criteria as: Object Site Structure Part of a District
Already Listed - Date _____ Normination Filed - Date _____

SHPO Opinion - Date _____ D.O.E. - Date _____

JERSEY DEPARTMENT OF ENVIRONMENTAL PROTECTION OFFICE OF NEW JERSEY HERITAGE

SURVEY HAMILTON TOWNSHIP 0112

LISTING SURVEY FORM

INVENTORY #

0112-182

PHOTO

DPF-185B

PHOTO

Mays Landing HD,	Hamilton Township,
Atlantic County,	

INVENTORY #	0112-183
NEG. FILE #	008-09
DOROTHY I MAYS LAND	•
TAKE STATE OF THE	NAP 'B'
	MAIN ST ATLANTIC AVE
WEYMOUTH ROAD	MAPA C. C.
RT40 MAP 0	\$55 p
No.	-

ADDRESS/DESCRIPTION: 306 Main St. This is a one and a half story square building with gable roof which has its end toward the street. wooden clapboards cover the exterior. The first floor is a relatively modern storefront with the entrance door in the center. It is the Town Crier Florist.

ORIGINAL	USE:
CONDITION	1 :

Uncertain Good

CURRENT USE: INTEGRITY:

Commercial Good

SIGNIFICANCE:

There seems to be a building on this site on both the 1906 and 1931 Sanborn Atlases, but they do not look like the same The present building probably dates from about 1920.

REFERENCES:

See general survey Bibliography for full citations.

NATIONAL REGISTER ELIGIBILITY

Meets NR Criteria as:	Object Site	☐ Structure	Part of a District
Already Listed - Date		 □ No	mination Filed - Date

SHPO Opinion - Date _

D.O.E. - Date.

Does Not Meet NR Criteria

W JERSEY DEPARTMENT OF ENVIRONMENTAL PROTECTION

SURVEY HAMILTON TOWNSHIP 0112

DATE __1/87

OFFICE OF NEW JERSEY HERITAGE

DPF-185B 5/84	PHOTO Mays Landing HD, Hamilton Town	ship, INVENTORY	
	Atlantic County, NJ	DORATHY MAY	
	· ·	QUAD	QUAD RT 332
		1/4 to	MAP B
			31, 31
		ELAPE TARREST	Walter Fr.
			MAIN STANTICAV
AGE		ROAD I	
ERIT		RT 40	\$ A
ЕУ Н		MAF	D Section
IERS			
VEW J		his was originally an el	
OF 1	house, but it has undergone man end facing the street. Green a	aluminum siding now cove	ers the exterior,
L PROTECTION, OFFICE OF NEW JERSEY HERITAGE RSEY 08625 (609) 292 - 2028	most windows are replacements, intersection of the ell.	and a two story addition	on fills the
, O. (609			
CT10 625			
OTE Y 08			
L PROTECTIC LERSEY 08625	·		
₹ .			
VIRONME NTON, NEW	ORIGINAL USE: Residence	CURRENT USE:	Residence
	CONDITION: Good	INTEGRITY:	Poor
NEW JERSEY DEPARTMENT OF EN CN 402, TRE		the 1906 and 1931 Sanbo	
ENT N 402	story dwelling with a porch act	coss the front and side.	
RTIM			
DEPA		•	
SEY I		Diblicarenho for ful	1
JER	REFERENCES: See general surv citations.	vey Bibliography for ful	.1
NEW			
	NATIONAL REGISTER ELIGIBILITY		
	☑ Meets NR Criteria as: ☐ Object ☐ Site ☐ Struc		
		Nomination Filed – Date D.O.E. – Date	
	☐ SHPO Opinion — Date [☐ Does Not Meet NR Criteria	J J.U.E DAIE	-
	RSEY DEPARTMENT OF ENVIRONMENTAL PROTECTION	UNITY MOVE MOVE	JOHN 0112
OFFICE	OF NEW JERSEY HERITAGE	SURVEY HAMILTON TOWN	NOUTH OTTS
I ISTINA	C CLIDVEY FORM	DATE 1/87	

PF-185B	РНОТО		TORY # 0112-185
1/84 [:]	Mays Landing HD, Hamilton Townshi Atlantic County, NJ	NEG. F	ILE #
i	-	LAKE LEF	RT 352 MAP B
UTAGE		WEYMOUTH ROAD RT 40	MAIN ST ATLANTIC AVI
JERSEY HER			MAP 0
L PROTECTION, OFFICE OF NEW JERSEY HERITAGE JERSEY 08625 (609) 292 - 2028	ADDRESS/DESCRIPTION: 336 Main St. This square style has a hip roof with a The facade is three bays wide with Most of the windows are one over o in pairs. Square wooden columns ship roof of the porch. Light gree	hip roofed dorme the entrance in ne double hung sa et on cement bloc	the central bay. sh and some are set k piers support the
VIRONME NTON, NEW JE	ORIGINAL USE: Residence CONDITION: Excellent	CURRENT USE: INTEGRITY:	Residence Good
NEW JERSEY DEPARTMENT OF EN CN 402, TRE	SIGNIFICANCE: This house dates fr Sanborn Atlas but is on the 1931 S		is not on the 1906 two story dwelling.
NEW JERSEY DI	REFERENCES: See general survey citations.	Bibliography for	full
2	NATIONAL REGISTER ELIGIBILITY		
	Meets NR Criteria as: Object Site Structure	Part of a District	
	Already Listed - Date No.	mination Filed — Date	
).E Date	
	☐ Does Not Meet NR Criteria		
	RSEY DEPARTMENT OF ENVIRONMENTAL PROTECTION OF NEW JERSEY HERITAGE	SURVEY HAMILTON	TOWNSHIP 0112
LISTING	G SURVEY FORM	DATE1/87	

	PHOTO	INVENTORY # 0112-186
5/84	Mays Landing HD, Hamilton Townshi Atlantic County, NJ	DOROTHY I MANYS LANGUAGE
		QUAD QUAD RT 332
		MAP B
		Ety. 1251
		MAIN ST TUTICAY
35		WEYMOUTH THE COMP
RJTA		RT 40
L PROTECTION, OFFICE OF NEW JERSEY HERITAGE RSEY 08625 (609) 292 - 2028		MAP D
JERS	ADDRESS/DESCRIPTION	
NEW	ADDRESS/DESCRIPTION: 330 Main St. This gable roof, the ridgeline of which	house is a rectangular shape with on the front section is parallel to
CE OF 92 - 20	the street. There is a steep cros	ss gable on the front containing an three bays wide and most windows are
I, OFFICE OF NI (609) 292 - 2028	two over two double hung sash. The partially enclosed. Asphalt siding	ne porch across the facade has been
TION, 25 (brackets trim the roof cornice.	
OTEC Y 086		
L PR erse		
AE NEY.		
IRON TON,	ORIGINAL USE: Residence	CURRENT USE: Residence
TRENTON, NEW JERSEY 08625	CONDITION: Good - SIGNIFICANCE:	INTEGRITY: Fair
NT OF ENVIRON 1402, TRENTON,	CONDITION: Good SIGNIFICANCE: The oldest sections date from the 1880s. This shows of	
RTMENT OF ENVIRON CN 402, TRENTON,	CONDITION: Good SIGNIFICANCE: The oldest sections	INTEGRITY: Fair s of this much-altered house probably
DEPARTMENT OF ENVIRON CN 402, TRENTON,	CONDITION: Good SIGNIFICANCE: The oldest sections date from the 1880s. This shows of	INTEGRITY: Fair s of this much-altered house probably
RSEY DEPARTMENT OF ENVIRON CN 402, TRENTON,	CONDITION: Good SIGNIFICANCE: The oldest sections date from the 1880s. This shows of as a 2 story dwelling with porch. REFERENCES: See general survey	INTEGRITY: Fair s of this much-altered house probably
IEW JERSEY DEPARTMENT OF ENVIRON CN 402, TRENTON,	CONDITION: Good SIGNIFICANCE: The oldest sections date from the 1880s. This shows of as a 2 story dwelling with porch.	INTEGRITY: Fair s of this much-altered house probably on both 1906 and 1931 Sanborn Atlases
NEW JERSEY DEPARTMENT OF ENVIRON CN 402, TRENTON,	CONDITION: Good SIGNIFICANCE: The oldest sections date from the 1880s. This shows of as a 2 story dwelling with porch. REFERENCES: See general survey	INTEGRITY: Fair s of this much-altered house probably on both 1906 and 1931 Sanborn Atlases
NEW JERSEY DEPARTMENT OF ENVIRON CN 402, TRENTON,	SIGNIFICANCE: The oldest sections date from the 1880s. This shows of as a 2 story dwelling with porch. REFERENCES: See general survey citations. NATIONAL REGISTER ELIGIBILITY Meets NR Criteria as: Object Site Structure	INTEGRITY: Fair s of this much-altered house probably on both 1906 and 1931 Sanborn Atlases y Bibliography for full E Part of a District
NEW JERSEY DEPARTMENT OF ENVIRON CN 402, TRENTON,	SIGNIFICANCE: The oldest sections date from the 1880s. This shows of as a 2 story dwelling with porch. REFERENCES: Citations. NATIONAL REGISTER ELIGIBILITY Meets NR Criteria as: Object Site Structure Already Listed - Date No.	INTEGRITY: Fair s of this much-altered house probably on both 1906 and 1931 Sanborn Atlases y Bibliography for full Part of a District omination Filed - Date
NEW JERSEY DEPARTMENT OF ENVIRON CN 402, TRENTON,	SIGNIFICANCE: The oldest sections date from the 1880s. This shows of as a 2 story dwelling with porch. REFERENCES: Citations. NATIONAL REGISTER ELIGIBILITY Meets NR Criteria as: Object Site Structure Already Listed - Date No.	INTEGRITY: Fair s of this much-altered house probably on both 1906 and 1931 Sanborn Atlases y Bibliography for full E Part of a District
NEW JERSEY DEPARTMENT OF EN CN 402, TRE	CONDITION: Good SIGNIFICANCE: The oldest sections date from the 1880s. This shows cas a 2 story dwelling with porch. REFERENCES: See general survey citations. NATIONAL REGISTER ELIGIBILITY Meets NR Criteria as: Object Site Structure Already Listed - Date SHPO Opinion - Date Dete	INTEGRITY: Fair s of this much-altered house probably on both 1906 and 1931 Sanborn Atlases y Bibliography for full Part of a District omination Filed - Date

OPF-1858	РНОТО		TORY # 0112-187
5/84	Mays Landing HD, Hamilton Townsh Atlantic County, NJ	ip, NEG. F	ILE # 008-13
	Actancie County, No	QUAD	MAYS LANDING I QUAD RT 352
		14	MAP B
		16	1371 57
			MAIN ST ATLANTIC AVE
(*)		LIE CO.	MAP
TAG		ROAD	
HERI	•	RT 40	MAP O
RSEY			
/ JE	ADDRESS/DESCRIPTION:		7
L PROTECTION, OFFICE OF NEW JERSEY HERITAGE RSEY 08625 (609) 292 - 2028	The Abbot House - three story house in combined Second one of the most impressive in May arch topped windows on each side	ys Landing. A squa	alian Villa styles is are belfry with two
) FFIC 9) 29	Cresting rail trims the belfry as	nd the top of the r	orch. Octagonal
N. 0	shaped slate with a star motif fi brackets trim the cornice below to	the mansard and at	the top of the
3CTI(belfry. The facade is five bays double hung wooden sash. The mai	wide and the windo in entrance is in t	ows are two over two
ROTI	consists of a pair of double door (See continuation sheet)	rs with glass in th	ne upper half.
L PRO	(bee conclude on sneed)		
*			
NVIRONME ENTON, NEW	ORIGINAL USE: Residence	CURRENT USE:	Residence
ENT	CONDITION: Excellent	INTEGRITY:	Excellent
OF EI, TR	SIGNIFICANCE: This house is show	wn on the Beers Map	of 1872 and the
NT (Woolman and Rose Atlas of 1879 as home of Joseph E.P. Abbot, the se	s the J.E.P. Abbot econd native of May	House. This was the
C	admitted to the bar. Abbot becam	me an attorney in l	.865 and continued to
PAR	practice in town until at least l Wiliam W.Thompson, who was the to	own's first native-	born lawyer.
EY DI	Because the deed record on this p	property (see cont.	sheet)
ERSI	REFERENCES: References: Sanbor 1872, Woolman and Rose Atlas of 1	n Atlases 1906, 19	31, Beers Atlas of
NEW JERSEY DEPARTMENT OF ENVIRONME CN 402, TRENTON, NEV	History of Atlantic City and Cour		
_	NATIONAL REGISTER ELIGIBILITY		
	☑ Meets NR Criteria as: ☐ Object ☐ Site ☐ Structur		•
		Nomination Filed — Date	
	_	D.O.E Date	
	☐ Does Not Meet NR Criteria		
	RSEY DEPARTMENT OF ENVIRONMENTAL PROTECTION OF NEW JERSEY HERITAGE	SURVEY HAMILTON	TOWNSHIP 0112

DATE __1/87

Mays Landing HD, Hamilton Township, Atlantic County, NJ

Continued from #187: An arched transom tops it. The three bay wide porch across the facade has a slightly projecting central bay. Its roof is flat and is supported by elaborate non classical columns with large sawn work brackets which meet to form arches between the columns. The exterior finish is wooden clapboards with wooden imitation quoins at the corners. A two story porch extends across the east side; its columns match those on the front porch on the lower level and are simpler on the second level. Sawn balusters and open brackets trim these porches. There is a two story bay window on the east side. This house has obviously undergone renovation recently and is painted in a Victorian combination of dark peach and a teal blue with dark red sash.

Continued from significance of #187: is difficult to follow it is uncertain whether Abbot or a predecessor built the house at 320 West Main St., but it dates from about 1870. Mr. and Mrs. Roy Beach purchased the house in about 1920 from a member of the Abbot family. This house is #0112-54 7 on an inventory of 1981.

DPF-185B 5/84	PHOTO Mays Landing HD, Hamilton Township,	INVENTORY # 0112-188 NEG. FILE # 008-14
	Atlantic County, NJ	DOROTHY! MAYS LANDING, QUAD QUAD
	•	RT 332
		MAP B
	i.	The state of the s
		MAIN ST ATLANTIC AVE
AGE		ROAD THE TOTAL TOT
HERIT		MAP D
L PROTECTION, OFFICE OF NEW JERSEY HERITAGE RSEY 08625 (609) 292 - 2028		
W JE	ADDRESS/DESCRIPTION: 310 Main St. This tw	and a half starm have have
OF NE 2028	roof with its end facing the street. Gothic window. The facade is two bay	o and a half story house has a gabl The roof pediment contains a small
I, OFFICE OF NI (609) 292 - 2028	on the front. White aluminum siding	covers the exterior.
N, OF (609)		
ECTIO 8625	•	
L PROTECTIC		
_ 3		
AVIRONME ENTON, NEW		CURRING HOE.
AVIRC ENTO	ORIGINAL USE: Residence CONDITION: Excellent	CURRENT USE: Commercial INTEGRITY: Fair
AENT OF EN CN 402, TRE	SIGNIFICANCE: This building shows as and 1931 Sanborn Atlases.	s a 2 story dwelling on the 1906
MENT CN 40	and 1931 Samborn Atlases.	
PART	·	
EY DE		
NEW JERSEY DEPARTMENT OF EN CN 402, TRE	REFERENCES: See general survey Bib citations.	oliography for full
NEW		
	NATIONAL REGISTER ELIGIBILITY	Part of a District
		ation Filed — Date
		- Date
N IF	Does Not Meet NR Criteria RSEY DEPARTMENT OF ENVIRONMENTAL PROTECTION	
	OF NEW JERSEY HERITAGE	URVEY HAMILTON TOWNSHIP 0112
LISTING	G SURVEY FORM D	ATE

/84	Mays Landing HD, Hamilton Townsh	ip, NEG. FILE # 008-15
	Atlantic County, NJ	DOROTHY! MAYS LANDING
;		QUAD QUAD RT 352
		MAP'B'
		13 7 51
		\\\\\\\\\\\\\\\\\\\\\\\\\\\\\\\\\\\\\\
		MAIN ST ATLANTICAVE
		MAPE
39		WEYMOUTH ROAD
ITA		RT 40
ER	·	
λH		MAP O
RSE		
L PROTECTION, OFFICE OF NEW JERSEY HERITAGE RSEY 08625 (609) 292 - 2028	A DDD F CC/DF CCP IDTION.	*
» EW	ADDRESS/DESCRIPTION: 308 Main St. This	two and a half story house has a gable
OF NE	roof with its end facing the stre	et. It probably dates from about 1890
E 0	but has undergone many changes.	Asbestos siding in grey and white now
FIC 29	The roof of the one story porch a	he windows appear to be replacements. cross the facade has a cornice trimmed
, OFFICE (609) 292	with small brackets and appears t	o be original.
N. S.	and appears	5 55 522g2.max,
CTI(
E 8		
PRO EY	*	
L PROTECTION LERSEY 08625		
	ORIGINAL USE: Residence	CURRENT USE: Residence
	ORIGINAL USE: Residence CONDITION: Excellent	CURRENT USE: Residence INTEGRITY: Poor
ENVIRONME RENTON, NEW	CONDITION: Excellent SIGNIFICANCE:	INTEGRITY: Poor
ENVIRONME RENTON, NEW	CONDITION: Excellent SIGNIFICANCE: This house, which	INTEGRITY: Poor probably dates from the turn of the
ENVIRONME RENTON, NEW	CONDITION: Excellent SIGNIFICANCE:	INTEGRITY: Poor probably dates from the turn of the
ENVIRONME RENTON, NEW	CONDITION: Excellent SIGNIFICANCE: This house, which century shows as a two story resi	INTEGRITY: Poor probably dates from the turn of the
ENVIRONME RENTON, NEW	CONDITION: Excellent SIGNIFICANCE: This house, which century shows as a two story resi	INTEGRITY: Poor probably dates from the turn of the
ENVIRONME RENTON, NEW	CONDITION: Excellent SIGNIFICANCE: This house, which century shows as a two story resi	INTEGRITY: Poor probably dates from the turn of the
ENVIRONME RENTON, NEW	CONDITION: Excellent SIGNIFICANCE: This house, which century shows as a two story resi	INTEGRITY: Poor probably dates from the turn of the
ENVIRONME RENTON, NEW	CONDITION: Excellent SIGNIFICANCE: This house, which century shows as a two story resi Atlases. REFERENCES: See general survey	INTEGRITY: Poor probably dates from the turn of the
ENVIRONME RENTON, NEW	CONDITION: Excellent SIGNIFICANCE: This house, which century shows as a two story resi Atlases.	INTEGRITY: Poor probably dates from the turn of the dene on the 1906 and 1931 Sanborn
f Environme Trenton, new	CONDITION: Excellent SIGNIFICANCE: This house, which century shows as a two story resi Atlases. REFERENCES: See general survey	INTEGRITY: Poor probably dates from the turn of the dene on the 1906 and 1931 Sanborn
ENVIRONME RENTON, NEW	CONDITION: Excellent SIGNIFICANCE: This house, which century shows as a two story resi Atlases. REFERENCES: See general survey	INTEGRITY: Poor probably dates from the turn of the dene on the 1906 and 1931 Sanborn
ENVIRONME RENTON, NEW	CONDITION: Excellent SIGNIFICANCE: This house, which century shows as a two story resi Atlases. REFERENCES: See general survey citations. NATIONAL REGISTER ELIGIBILITY	INTEGRITY: Poor probably dates from the turn of the dene on the 1906 and 1931 Sanborn Bibliography for full
ENVIRONME RENTON, NEW	CONDITION: Excellent SIGNIFICANCE: This house, which century shows as a two story resi Atlases. REFERENCES: See general survey citations. NATIONAL REGISTER ELIGIBILITY Meets NR Criteria as: Object Site Structure	INTEGRITY: Poor probably dates from the turn of the dene on the 1906 and 1931 Sanborn Bibliography for full
ENVIRONME RENTON, NEW	CONDITION: Excellent SIGNIFICANCE: This house, which century shows as a two story resi Atlases. REFERENCES: See general survey citations. NATIONAL REGISTER ELIGIBILITY Meets NR Criteria as: Object Site Structure Already Listed - Date	INTEGRITY: Poor probably dates from the turn of the dene on the 1906 and 1931 Sanborn Bibliography for full Part of a District formination Filed - Date
ENVIRONME RENTON, NEW	CONDITION: Excellent SIGNIFICANCE: This house, which century shows as a two story resi Atlases. REFERENCES: See general survey citations. NATIONAL REGISTER ELIGIBILITY Meets NR Criteria as: Object Site Structure Already Listed - Date	INTEGRITY: Poor probably dates from the turn of the dene on the 1906 and 1931 Sanborn Bibliography for full
ENVIRONME RENTON, NEW	CONDITION: Excellent SIGNIFICANCE: This house, which century shows as a two story resi Atlases. REFERENCES: See general survey citations. NATIONAL REGISTER ELIGIBILITY Meets NR Criteria as: Object Site Structure Already Listed - Date	INTEGRITY: Poor probably dates from the turn of the dene on the 1906 and 1931 Sanborn Bibliography for full Part of a District formination Filed - Date
NEW JERSEY DEPARTMENT OF ENVIRONME CN 402, TRENTON, NEW	CONDITION: Excellent SIGNIFICANCE: This house, which century shows as a two story resi Atlases. REFERENCES: See general survey citations. NATIONAL REGISTER ELIGIBILITY Meets NR Criteria as: Object Site Structure Already Listed - Date	INTEGRITY: Poor probably dates from the turn of the dene on the 1906 and 1931 Sanborn Bibliography for full Part of a District commination Filed - Date
NEW JERSEY DEPARTMENT OF ENVIRONME	CONDITION: Excellent SIGNIFICANCE: This house, which century shows as a two story resi Atlases. REFERENCES: See general survey citations. NATIONAL REGISTER ELIGIBILITY Meets NR Criteria as: Object Site Structure Already Listed - Date	INTEGRITY: Poor probably dates from the turn of the dene on the 1906 and 1931 Sanborn Bibliography for full Part of a District formination Filed - Date

INVENTORY #

DPF-185B 5/84 **PHOTO**

DPF-1858 5/84	PHOTO Mays Landing HD, Hamilton Townshi	INVENTORY # 0112-190 NEG. FILE # 008-16
	Atlantic County, NJ	DOROTHY I MAYS LANDING QUAD QUAD RT 352
		MAP 'B'
	-	MAIN ST ATEANTIC AVE
UTAGE	<u>-</u>	WEYMOUTH ROAD RT 40
RSEY HE		MAP 0
W JE	ADDRESS/DESCRIPTION:	
L PROTECTION, OFFICE OF NEW JERSEY HERITAGE RSEY 08625 (609) 292 - 2028	This two story house has a nearly Large scrolled brackets with penda cornice. Mostly in Italianate sty	06 Main Street - Boakes Funeral Home. flat roof and a five bay wide facade. ants trim the slightly overhanging room yle, white wooden clapboards cover the
OFF (99)	exterior. The windows are two over first floor facade windows are fu	er two double hung wooden sash, but the
5 (6	Louvered blinds fill all windows.	A one story porch across the facade
ECT!	has a low hip roof supported by he	eavy Doric columns.
PROT		-
L PROTECTIC		
- ≰		
VIRONME NTON, NEW	ORIGINAL USE: Residence CONDITION: Excellent	CURRENT USE: Funeral home INTEGRITY: Fygollopt
FEN	SIGNIFICANCE:	
VT 0	one time owner of the American Hot	0, this was the home of J. Champion, tel, the large building further east
TME	Places. Champion purchased the Am	d in the National Register of Historic merican Hotel in 1866, and managed it
PAR	himself for about seven years and	then leased it to John L. Veal, who #190 Significance Continued: Champion,
Y DE	an orphan, was a native of Mays La	anding who worked on the farm of
ERSE	RICHARD Doughty. Champion and Doughty. REFERENCESyster and fish (See continuate	aghty eventually became partners in tion)
NEW JERSEY DEPARTMENT OF EN CN 402, TRE	See general survey	Bibliography for full
_	NATIONAL REGISTER ELIGIBILITY	
	☑ Meets NR Criteria as: ☐ Object ☐ Site ☐ Structure	☑ Part of a District
1	☐ Already Listed — Date ☐ No	
	☐ Already Listed — Date ☐ No.	
• .	☐ Already Listed — Date ☐ No	omination Filed — Date
	□ Already Listed - Date □ No □ SHPO Opinion - Date □ D.	omination Filed — Date

Mays Landing HD, Hamilton Township, Atlantic County, NJ

business and Champion married Doughty's only daughter. In the 1930s, it was the residence of William A. Mattix. This house is shown as a dwelling with a porch across the facade on both the 1906 and 1931 Sanborn Atlases. It is also shown on the 1872 Beers Atlas as the residence of J. Champion. The main house is Italianate in style and it makes a significant architectural contribution to Main Street.

84	Mays Landing HD, Hamilton Townshi	in.	NEG. FILE #	008-17	
	Atlantic County, NJ	-1-7	DOROTHY : MAYS	LANDING ,	
				CAUL	
				-	· हा 3 52
			The state of the s	8 3 1	WP,B
			12	TI ST CE S	
			12	\$ 1"5" B	
			APE	49.	
			(MAIN ST	ATLANTIC AVE
			i i	MAC	MAP
E		Į.	WEYMOUTH		
Ŋ.		1	ROAD		
돌		-	RT40	A0 \	
里			MAP	T	{ &]
Ε¥				3	St. N
R SI			No. of the Party o		
3	ADDRESS/DESCRIPTION:				
L PROTECTION, OFFICE OF NEW JERSEY HERITAGE RSEY 08625 (609) 292 - 2028	206 Main St. Alum	inum siding			
OF NE - 2028	two and a a half story house which				
7.0	the street. A modern brick one st	ory porch cro	osses the	facade and	d is
4, OFFICE (609) 292	enclosed.				
F 8					
~ @					
S Q					
CT 29	·				
E 8					
EY E					
L PROTECTION LERSEY 08625	·				
画製					
Z Z					
2 5	ORIGINAL USE: Residence	CURRENT		Residence	
	CONDITION: Good	INTEGRI	TY:	Poor	
F ENVIRONME TRENTON, NEW	SIGNIFICANCE: This house probably	V datos from	about the	a turn of t	tho
0.7	century and has undergone many al-				
Z 4	two story dwelling on both 1906 as				LD ub u
E 5	2.00 1.001 a				
Ξ					
⊕	•				
2					
SE					
E	REFERENCES:	Diblicament	. e e1	,	
₹	See general survey citations.	Bibliography	y for ful.	L	
NEW JERSEY DEPARTMENT OI CN 402,	Citations.				
	NATIONAL REGISTER ELIGIBILITY				
		(9) no or of a relation			
	☑ Meets NR Criteria as: ☐ Object ☐ Site ☐ Structure			•	
	Already Listed - Date No	omination Filed — Dat	e		
	SHPO Opinion - Date D.	O.E Date			
	Does Not Meet NR Criteria				
17 77					
	ERSEY DEPARTMENT OF ENVIRONMENTAL PROTECTION E OF NEW JERSEY HERITAGE	SURVEY HAMI	LTON TOWN	SHIP 0112	
OFFIC	COLINEW JERGEL MERCIAGE				
	G SURVEY FORM	DATE $\frac{1/87}{}$			
HOTE					

INVENTORY # 0112-191 NEG. FILE # 008-17

DPF-1858 5/84

РНОТО

DPF-185B 5/84	РНОТО		INVENTORY NEG. FILE #		-192
3,04	Mays Landing HD, Hamilton Town Atlantic County, NJ	ship,	DOROTHY I MAYS	S LANDING QUAD	CT 210
	-		TAX TELEPOOR	A STANCE OF THE	—RT 332 MAP "B"
RITAGE		j	WEYMOUTH ROAD	MAIN ST	ATLANTIC AVI
JERSEY HE			MAP	·6	The Aller
VIRONME L PROTECTION, OFFICE OF NEW JERSEY HERITAGE NTON, NEW JERSEY 08625 (609) 292 - 2028	ADDRESS/DESCRIPTION: 102-200 Main Strain houses in the Gothic style. The line parallel to the street. It containing an arch topped winds the exterior of the first two story porch across the facade a brackets. Both porches are scriptions.	ne main roof is Each house has a ow and filled wa floors is white and side has a	a gable a steep c ith squar wooden c	with its ross gabl e wood sh lapboards	ridge e ingles. . A one
VIRONME NTON, NEW	ORIGINAL USE: Residence CONDITION: Good	CURRENT INTEGRI		Residenc Good	e
NEW JERSEY DEPARTMENT OF EN CN 402, TRE	SIGNIFICANCE: This pair of how shown as a pair of semi-detached Atlases. There is a photograph nearly finished in the Industric promotional booklet of 1891. To of Abbott Strreet. This pair of and is important evidence of the REFERENCES: See general survey.	ed houses on both of this house al Land Develop the photo is into the development of the	th 1906 a under component	nd 1931 S nstructio pany's show the ginal con treet.	anborn n and opening
NEW J	Citations. NATIONAL REGISTER ELIGIBILITY				
	Meets NR Criteria as: ☐ Object ☐ Site ☐ Struc	cture Part of a Distric	et .		
		Nomination Filed — Dat			
		□ D.O.E Date		•	
	□ Does Not Meet NR Criteria				
	RSEY DEPARTMENT OF ENVIRONMENTAL PROTECTION OF NEW JERSEY HERITAGE	SURVEY HAMI	LTON TOWN	SHIP 011	2

LISTING SURVEY FORM

DPF-1858 5/84	PHOTO Mays Landing HD, Hamilton Township, Atlantic County, NJ	INVENTORY NEG. FILE # DOROTHY: MAYE	# 0112-193 008-19 SLANDING SULAD RT 352 MAP 'B'
JERSEY HERITAGE		WEYMOUTH ROAD TO MAP	MAIN ST ATLANTICAVE MAPA ATLANTICAVE MAPA ATLANTICAVE
L PROTECTION, OFFICE OF NEW JERSEY HERITAGE JERSEY 08625 (609) 292 - 2028	a gable roof with cross gable facing the stare two over two double hung sash and those ends have arched tops with drip moulds. The and the main entrance is in the central bay porch. This porch is probably a later additional supported by plain Tuscan columns and has a white aluminum siding now covers the exterior	reet. Most in the cro facade is within a otion. Its gallery ab	of the windows ss gable and gable three bays wide ne bay wide entry flat roof is
NEW JERSEY DEPARTMENT OF ENVIRONME CN 402, TRENTON, NEW J	CONDITION: Excellent INTEGE SIGNIFICANCE: This house appears to date for century, but a plaque on the facade states house built in 1869. It appears to be in the S.R. DeVinney on the 1870s maps. The 1870 as the county Surrogate who was 51 years old Sarah. This is shown as a two story dwelling facade on both 1906 and 1931 Sanborn Atlases	that it is ne position census listed and lived ng with pores.	the Simpkins of the house of ed S.R. DeVinney with his wife ch across the
NEW JERS	REFERENCES: 1870 census, and other source Bibliography for full citations. NATIONAL REGISTER ELIGIBILITY Meets NR Criteria as: Object Site Structure Part of a Dis		eral survey

W JERSEY DEPARTMENT OF ENVIRONMENTAL PROTECTION OFFICE OF NEW JERSEY HERITAGE

Already Listed - Date _____

☐ SHPO Opinion — Date ____

Does Not Meet NR Criteria

SURVEY HAMILTON TOWNSHIP 0112

LISTING SURVEY FORM

DATE __1/87

☐ Nomination Filed — Date _____

☐ D.O.E. - Date_

DPF-1858 5/84	РНОТО	INVENTORY # 0112-194	
310-1	Mays Landing HD, Hamilton Township Atlantic County, NJ	DOROTHY I MAYS LANDING.	
	· •	QUAD QUAD RT 332	
		MAP'B	
	-	The state of the s	RT.
		MAIN ST ATLANTIC	
ITAGE		ROAD RT 40	
Y HER	•	RT40 KTAO	1 N
ERSE			
L PROTECTION, OFFICE OF NEW JERSEY HERITAGE RSEY 08625 (609) 292 - 2028	roof with its end facing the stree	two and a half story house has a gatet. The porch across the facade has ndows are six over six double hung	>1
i, OFFICE OF NI (609) 292 - 2028	wooden sash. Light grey aluminum	siding covers the extrior.	
TION, C 25 (6			
VIRONME L PROTECTIC NTON, NEW JERSEY 08625			
L PR JERSE			
NME , NEW			
IVIRO	ORIGINAL USE: Residence CONDITION: Excellent	CURRENT USE: Residence INTEGRITY: Fair	
OF EN 2, TRE	SIGNIFICANCE: The present house of	on this lot appears to date from the	
MENT CN 40	2 story dwelling on both 1906 and 1	been much altered. This is shown as 1931 Sanborn Atlases. There was a	a
EPART	house on this lot in the 1870s that Several members of the shipbuilding 1880 census, but none with the firs	g Gaskill family are listed in the	
EY DI	indicated the house of N. Gaskill	, ships carpenter.	
NEW JERSEY DEPARTMENT OF ENVIRONME CN 402, TRENTON, NEV	REFERENCES: See general survey le citations.	Bibliography for full	
	NATIONAL REGISTER ELIGIBILITY		
	☑ Meets NR Criteria as: ☐ Object ☐ Site ☐ Structure		
	☐ Already Listed — Date ☐ Nor ☐ SHPO Opinion — Date ☐ D.O	O.E Date	
	☐ Does Not Meet NR Criteria	J. W Dail	
	RSEY DEPARTMENT OF ENVIRONMENTAL PROTECTION OF NEW JERSEY HERITAGE	SURVEY HAMILTON TOWNSHIP 0112	_
	G SUBVEY FORM	DATE 1/87	

DPF-1858	РНОТО	INV	ENTORY # 0112-195
5/84	Mays Landing HD, Hamilton Towns		G. FILE # 008-21
	Atlantic County, NJ	DÓRÐ! Qua	HY I MAYS LANDING ,
			RT 352
		174	MAP'B
			MAP'B'
	-	'	1 1 1 1 1 1 1 1 1 1 1 1 1 1 1 1 1 1 1
			The Control of the Co
			MAIN ST ATLANTIC AVE
<i>(</i> -)		1.00	MAPA
V CE		WEYMC ROAD	WITH TO SEE THE SEE TH
RIT.	·	RT 40	A A S
Æ			MAP'D'
ĒΥ		 	
ERS			
*	ADDRESS/DESCRIPTION: 102 Main St. A.	in roof tong this	two story rectangular
NE 38			the entrance is in the
OF NE - 2028	central bay surrounded by transc		
ICE 292	over two double hung wooden sash	with louvered bl	inds and wooden frames
1, OFFICE (609) 292	with molded lintels. A semi-cir Light green wooden clapboards co		
S. 3	bight green wooden clapboards co	ver the exterior.	
T10			
LEC 086			
L PROTECTION, OFFICE OF NEW JERSEY HERITAGE JERSEY 08625 (609) 292 - 2028			
L.P.			
NE NE			
O X	ORIGINAL USE: Residence	CURRENT US	E: Residence
ENVIRONME RENTON, NEW	CONDITION: Good	INTEGRITY:	
田屋	SIGNIFICANCE:	a 2 atamia decallin	hath 1000 and
NEW JERSEY DEPARTMENT OF E CN 402, TR	1931 Sanborn Atlases. Local sou	a 2 story dwelling trees believe the	g on both 1906 and
LN3 A			ations over the years,
M D	but the house is an important or		
AR	have been the home of Matthias E 1860 and whose name is shown on	3. Peck, who was a	carriage builder in
DEF	house dates from 1846, it may ha		
EY I	a carriage builder in 1850.		manarar room and was
RSI	REFERENCES: Census records; S	See general survey	Bibliography
V JE	for full citations.		
NE			
	NATIONAL REGISTER ELIGIBILITY		
	☑ Meets NR Criteria as: ☐ Object ☐ Site ☐ Structi	_	•
	Already Listed - Date	Nomination Filed — Date	
	SHPO Opinion - Date	D.O.E Date	
	☐ Does Not Meet NR Criteria		
₩ JE	RSEY DEPARTMENT OF ENVIRONMENTAL PROTECTION		N
OFFICE	OF NEW JERSEY HERITAGE	SURVEY HAMILTO	N TOWNSHIP 0112

DATE __1/87

0112-195

РНОТО

W JERSEY DEPARTMENT OF ENVIRONMENTAL PROTECTION

OFFICE OF NEW JERSEY HERITAGE

LISTING SURVEY FORM

РНОТО

DPF-1858

5/84

SURVEY HAMILTON TOWNSHIP 0112 DATE $_{1/87}$

0112-196

MAP B

MAPA

INVENTORY #

NEG. FILE # 008-22

	Mays Landing H	D, Hamilton Towns	ship,		008-24	
	Atlantic Count	y, NJ	• •	DORDTHY I MAY	5 LANDING,	
				QUAD	QUAD	RT 332
				36 1	3/8/	
				1 to 1	ST	WAP B
				1.6	3,51	
		•		ELAPE		
					MAIN ST	ATLANTIC AVE
				i	1 . S.	MAPA
<u> </u>				WEYMOUTH /	MARC	The same of
<u> </u>				ROAD	X	(E)
R				RT 40	A 40	§ & A
Ξ				MAF	ם"	E N
SE						The state of the s
PROTECTION, OFFICE OF NEW JERSEY HERITAGE SEY 08625 (609) 292 - 2028					l	*
) N	ADDRESS/DESCRIPTION:	24 24 Wain Chuan	h Mhana haas	h	1	
OF NE	this two story	24-34 Main Stree store building.				
0.7		alt siding. The				
1CE 292		ip of raised sea		,		
I, OFFICE (609) 292						
z S						
25	•					
) 980						
52						
L PROTECTION LERSEY 08625						
田夏						
Z Z			011D D E31	n HOD.		
U = 1		a-mm-m-i-1	CURREN'		Commerci	al
¥ 2		Commercial	TNTECE	TTV•		
SNVIR	CONDITION: Fair	Commercial	INTEGR	ITY:	Fair	
OF ENVIRONME , TRENTON, NEW	COMPTETON		·		Fair	orn
IT OF ENVIR 402, TRENTO	CONDITION: Fair SIGNIFICANCE:	This building is	shown as a gr	ocery on	Fair 1906 Sanb	
MENT OF ENVIRO CN 402, TRENTO	CONDITION: Fair SIGNIFICANCE: Atlas and a two building shown	This building is story store on in an old photo	shown as a gr the 1931 Atlas in the 250th A	ocery on . This a	Fair 1906 Sanb appears to y Book as	be the the
RTMENT OF ENVIRGEN CN 402, TRENTO	CONDITION: Fair SIGNIFICANCE: Atlas and a two building shown Smallwood Store	This building is story store on in an old photo , now (1960) Joe	shown as a gr the 1931 Atlas in the 250th A 's Luncheonett	ocery on . This a nniversar e. If th	1906 Sanb appears to by Book as at is the	be the the case,
EPARTMENT OF ENVIR CN 402, TRENTO	CONDITION: Fair SIGNIFICANCE: Atlas and a two building shown Smallwood Store the original bu	This building is story store on in an old photo e, now (1960) Joe ilding was two b	shown as a gr the 1931 Atlas in the 250th A 's Luncheonett ays wide with	ocery on . This a nniversare. If the a porch a	Fair 1906 Sanb appears to Ty Book as at is the across the	be the the case,
r Department of Envir CN 402, TRENTO	CONDITION: Fair SIGNIFICANCE: Atlas and a two building shown Smallwood Store the original bu floor. The bui	This building is story store on in an old photo , now (1960) Joe	shown as a gr the 1931 Atlas in the 250th A 's Luncheonett ays wide with land that the	ocery on . This a	Fair 1906 Sanb appears to ry Book as at is the across the al Land	be the the case, first
SEY DEPARTMENT OF ENVIR CN 402, TRENTO	CONDITION: Fair SIGNIFICANCE: Atlas and a two building shown Smallwood Store the original bu floor. The bui Development Co.	This building is story store on in an old photo e, now (1960) Joe ilding was two building stands on purchased from	shown as a gr the 1931 Atlas in the 250th A 's Luncheonett ays wide with land that the the Mays Landi	ocery on . This a nniversare. If the a porch a Industriang Water	Fair 1906 Sanb appears to ry Book as nat is the across the al Land Company a	be the the case, first
JERSEY DEPARTMENT OF ENVIRGEN CN 402, TRENTO	CONDITION: Fair SIGNIFICANCE: Atlas and a two building shown Smallwood Store the original bu floor. The bui Development Co. REFERENCES:	This building is story store on in an old photo e, now (1960) Joe ilding was two building stands on purchased from	shown as a gr the 1931 Atlas in the 250th A 's Luncheonett ays wide with land that the the Mays Landi	ocery on . This a nniversare. If the a porch a Industriang Water	Fair 1906 Sanb appears to ry Book as nat is the across the al Land Company a	be the the case, first
EW JERSEY DEPARTMENT OF ENVIR CN 402, TRENTO	CONDITION: Fair SIGNIFICANCE: Atlas and a two building shown Smallwood Store the original bu floor. The bui Development Co.	This building is story store on in an old photo e, now (1960) Joe ilding was two building stands on purchased from	shown as a gr the 1931 Atlas in the 250th A 's Luncheonett ays wide with land that the the Mays Landi	ocery on . This a nniversare. If the a porch a Industriang Water	Fair 1906 Sanb appears to ry Book as nat is the across the al Land Company a	be the the case, first
NEW JERSEY DEPARTMENT OF ENVIRGON (CN 402, TRENTO)	CONDITION: Fair SIGNIFICANCE: Atlas and a two building shown Smallwood Store the original bu floor. The bui Development Co. REFERENCES: citations.	This building is story store on in an old photo e, now (1960) Joe ilding was two building stands on purchased from	shown as a gr the 1931 Atlas in the 250th A 's Luncheonett ays wide with land that the the Mays Landi	ocery on . This a nniversare. If the a porch a Industriang Water	Fair 1906 Sanb appears to ry Book as nat is the across the al Land Company a	be the the case, first
NEW JERSEY DEPARTMENT OF ENVIR CN 402, TRENTO	CONDITION: Fair SIGNIFICANCE: Atlas and a two building shown Smallwood Store the original bu floor. The bui Development Co. REFERENCES:	This building is story store on in an old photo e, now (1960) Joe ilding was two building stands on purchased from	shown as a gr the 1931 Atlas in the 250th A 's Luncheonett ays wide with land that the the Mays Landi	ocery on . This a nniversare. If the a porch a Industriang Water	Fair 1906 Sanb appears to ry Book as nat is the across the al Land Company a	be the the case, first
NEW JERSEY DEPARTMENT OF ENVIRGON 100 CN 402, TRENTO	CONDITION: Fair SIGNIFICANCE: Atlas and a two building shown Smallwood Store the original bu floor. The bui Development Co. REFERENCES: citations. NATIONAL REGISTER ELIGIBI	This building is story store on in an old photo e, now (1960) Joe ilding was two building stands on purchased from See general surve	shown as a gr the 1931 Atlas in the 250th A 's Luncheonett ays wide with land that the the Mays Landi ey Bibliograph	ocery on . This a nniversar e. If th a porch a Industria ng Water y for ful	Fair 1906 Sanb appears to ry Book as nat is the across the al Land Company a	be the the case, first
NEW JERSEY DEPARTMENT OF ENVIR CN 402, TRENTO	CONDITION: Fair SIGNIFICANCE: Atlas and a two building shown Smallwood Store the original bu floor. The bui Development Co. REFERENCES: citations. NATIONAL REGISTER ELIGIBI	This building is story store on in an old photo e, now (1960) Joe ilding was two building stands on purchased from See general survey.	shown as a grathe 1931 Atlas in the 250th A shown as a grand in the 250th A show with a show wide with land that the the Mays Landiey Bibliograph Bibliograph	ocery on This a nniversar e. If th a porch a Industria ng Water y for ful	Fair 1906 Sanb appears to y Book as at is the across the al Land Company a	be the the case, first
NEW JERSEY DEPARTMENT OF ENVIRGON 102, TRENTO	CONDITION: Fair SIGNIFICANCE: Atlas and a two building shown Smallwood Store the original bu floor. The bui Development Co. REFERENCES: citations. NATIONAL REGISTER ELIGIBI Meets NR Criteria as: Obj	This building is story store on in an old photo e, now (1960) Joe ilding was two building stands on purchased from See general survey that ILITY	shown as a grathe 1931 Atlassin the 250th As some standard with land that the the Mays Landiey Bibliograph Bibliograph Service Service Part of a District Nomination Filed - Da	ocery on . This a nniversar e. If th a porch a Industria ng Water y for ful	Fair 1906 Sanb appears to y Book as nat is the across the al Land Company a	be the the case, first
NEW JERSEY DEPARTMENT OF ENVIR CN 402, TRENTO	CONDITION: Fair SIGNIFICANCE: Atlas and a two building shown Smallwood Store the original bu floor. The bui Development Co. REFERENCES: citations. NATIONAL REGISTER ELIGIB Meets NR Criteria as: Obj Already Listed - Date SHPO Opinion - Date	This building is story store on in an old photo e, now (1960) Joe ilding was two building stands on purchased from See general survey that ILITY	shown as a grathe 1931 Atlas in the 250th A shown as a grant of a District of a Distri	ocery on . This a nniversar e. If th a porch a Industria ng Water y for ful	Fair 1906 Sanb appears to y Book as nat is the across the al Land Company a	be the the case, first
NEW JERSEY DEPARTMENT OI CN 402,	CONDITION: Fair SIGNIFICANCE: Atlas and a two building shown Smallwood Store the original bu floor. The bui Development Co. REFERENCES: citations. NATIONAL REGISTER ELIGIB Meets NR Criteria as: Obj Already Listed — Date SHPO Opinion — Date Does Not Meet NR Criteria	This building is story store on in an old photo e, now (1960) Joe ilding was two building stands on purchased from See general survey	shown as a grathe 1931 Atlassin the 250th As some standard with land that the the Mays Landiey Bibliograph Bibliograph Service Service Part of a District Nomination Filed - Da	ocery on . This a nniversar e. If th a porch a Industria ng Water y for ful	Fair 1906 Sanb appears to y Book as nat is the across the al Land Company a	be the the case, first
NEW JERSEY DEPARTMENT OF STATE CN 402, " CN 402, "	CONDITION: Fair SIGNIFICANCE: Atlas and a two building shown Smallwood Store the original bu floor. The bui Development Co. REFERENCES: citations. NATIONAL REGISTER ELIGIB Meets NR Criteria as: Obj Already Listed — Date SHPO Opinion — Date Does Not Meet NR Criteria RSEY DEPARTMENT OF ENVIRO	This building is story store on in an old photo e, now (1960) Joe ilding was two building stands on purchased from See general survey	shown as a grathe 1931 Atlass in the 250th A shown as a grath and the with land that the the Mays Landiey Bibliograph Bibliograph Nomination Filed - Da D.O.E Date	ocery on . This a nniversar e. If th a porch a Industria ng Water y for ful	Fair 1906 Sanb appears to y Book as at is the across the al Land Company a	be the the case, first
NEW JERSEY DEPARTMENT OF STATE CN 402, " CN 402, "	CONDITION: Fair SIGNIFICANCE: Atlas and a two building shown Smallwood Store the original bu floor. The bui Development Co. REFERENCES: citations. NATIONAL REGISTER ELIGIB Meets NR Criteria as: Obj Already Listed — Date SHPO Opinion — Date Does Not Meet NR Criteria	This building is story store on in an old photo e, now (1960) Joe ilding was two building stands on purchased from See general survey	shown as a grathe 1931 Atlassin the 250th As some standard with land that the the Mays Landiey Bibliograph Bibliograph Service Service Part of a District Nomination Filed - Da	ocery on This a nniversar e. If th a porch a Industria ng Water y for ful	Fair 1906 Sanb appears to y Book as at is the across the al Land Company a	be the the case, first

INVENTORY # 0112-198

NEG. FILE # 008-24

-185B

PHOTO

Mays Landing HD, Hamilton Township, Atlantic County, NJ

Significance for 34 E. Main St. continued: others in 1890 and sold to Walter J. Rice for \$250 in 1893. In 1903 a member of the Rice family sold the property to the Smallwoods for \$975. It appears to have been built near the turn of the century, and is one of the few early commercial buildings left on Main Street.

DPF-185B 5/84	PHOTO Mays Landing HD, Hamilton Towns	ship, INVENTORY NEG. FILE #	
	Atlantic County, NJ	DOROTHY; MAY	'S LANDING,
	·	QUAD	QUAD RT 332
		1/k	MAP B
	-	E LADE	
			MAIN ST ATLANTIC AV
ij		WEYMOUTH ROAD	MAP C MAP
L PROTECTION, OFFICE OF NEW JERSEY HERITAGE RSEY 08625 (609) 292 - 2028	_	ROAD RT 40	
/ HEF		MAF	
RSE			
EW JE	ADDRESS/DESCRIPTION:	gable roof with its end	l facing the street
I, OFFICE OF NI (609) 292 - 2028	tops this one story building. facade and few of its original	A low addition has been	placed on the
FICE (292)	racade and rew or its original	details remain.	
4, OF			
CT101 625			
OTEC Y 08			
L PR ERSE	·		
E E			
RONM ON, N	ORIGINAL USE: Commercial	CURRENT USE:	Commercial
ENVIRONME L PROTECTION SENTON, NEW JERSEY 08625	CONDITION: Fair	CURRENT USE: INTEGRITY:	Commercial Poor
F OF ENVIRONM 02, TRENTON, N	CONDITION: Fair SIGNIFICANCE: This building pr	INTEGRITY: obably dates from about	Poor 1890, but little
MENT OF ENVIRONM CN 402, TRENTON, N	CONDITION: Fair SIGNIFICANCE: This building proriginal fabric appears to remastore on 1906 Sanborn Atlas and	INTEGRITY: Tobably dates from about in. This is shown as a las a store on 1931 San	Poor 1890, but little n one story meat aborn Atlas. This
PARTMENT OF ENVIRONM CN 402, TRENTON, N	CONDITION: Fair SIGNIFICANCE: This building proriginal fabric appears to remastore on 1906 Sanborn Atlas and appears to be the building of win the old photograph of Smallw	INTEGRITY: Tobably dates from about in. This is shown as a las a store on 1931 San which a portion is shown	Poor 1890, but little none story meat aborn Atlas. This nat the far left
Y DEPARTMENT OF ENVIRONM CN 402, TRENTON, N	CONDITION: Fair SIGNIFICANCE: This building pr original fabric appears to rema store on 1906 Sanborn Atlas and appears to be the building of w	INTEGRITY: Tobably dates from about in. This is shown as a las a store on 1931 San which a portion is shown	Poor 1890, but little none story meat aborn Atlas. This nat the far left
ERSEY DEPARTMENT OF ENVIRONM CN 402, TRENTON, N	CONDITION: Fair SIGNIFICANCE: This building proriginal fabric appears to remastore on 1906 Sanborn Atlas and appears to be the building of win the old photograph of Smallw Book of May's Landing. REFERENCES:	INTEGRITY: cobably dates from about in. This is shown as a las a store on 1931 San which a portion is shown tood's Store in the 250th	Poor 1890, but little a one story meat aborn Atlas. This a at the far left th Anniversary
NEW JERSEY DEPARTMENT OF ENVIRONM CN 402, TRENTON, N	CONDITION: Fair SIGNIFICANCE: This building proriginal fabric appears to remastore on 1906 Sanborn Atlas and appears to be the building of win the old photograph of Smallw Book of May's Landing. REFERENCES:	INTEGRITY: Tobably dates from about in. This is shown as a las a store on 1931 San which a portion is shown	Poor 1890, but little a one story meat aborn Atlas. This a at the far left th Anniversary
NEW JERSEY DEPARTMENT OF ENVIRONME CN 402, TRENTON, NEV	CONDITION: Fair SIGNIFICANCE: This building proriginal fabric appears to remastore on 1906 Sanborn Atlas and appears to be the building of win the old photograph of Smallw Book of May's Landing. REFERENCES: See general surv	INTEGRITY: cobably dates from about in. This is shown as a las a store on 1931 San which a portion is shown tood's Store in the 250th	Poor 1890, but little a one story meat aborn Atlas. This a at the far left th Anniversary
NEW JERSEY DEPARTMENT OF ENVIRONM CN 402, TRENTON, N	CONDITION: Fair SIGNIFICANCE: This building proriginal fabric appears to remastore on 1906 Sanborn Atlas and appears to be the building of win the old photograph of Smallw Book of May's Landing. REFERENCES: See general survicitations.	INTEGRITY: Tobably dates from about in. This is shown as a las a store on 1931 San which a portion is shown tood's Store in the 250th rey Bibliography for full	Poor 1890, but little a one story meat aborn Atlas. This a at the far left th Anniversary
NEW JERSEY DEPARTMENT OF ENVIRONM CN 402, TRENTON, N	CONDITION: Fair SIGNIFICANCE: This building proriginal fabric appears to remastore on 1906 Sanborn Atlas and appears to be the building of win the old photograph of Smallw Book of May's Landing. REFERENCES: See general survicitations. NATIONAL REGISTER ELIGIBILITY Meets NR Criteria as: Object Site Structory	INTEGRITY: Tobably dates from about in. This is shown as a las a store on 1931 San which a portion is shown tood's Store in the 250th rey Bibliography for full ture Part of a District Nomination Filed - Date	Poor 1890, but little a one story meat aborn Atlas. This a at the far left th Anniversary
NEW JERSEY DEPARTMENT OF ENVIRONM CN 402, TRENTON, N	CONDITION: Fair SIGNIFICANCE: This building proriginal fabric appears to remastore on 1906 Sanborn Atlas and appears to be the building of win the old photograph of Smallw Book of May's Landing. REFERENCES: See general survicitations. NATIONAL REGISTER ELIGIBILITY Meets NR Criteria as: Object Site Structure of ShPO Opinion - Date	INTEGRITY: cobably dates from about in. This is shown as a las a store on 1931 Sandhich a portion is shown tood's Store in the 250th rey Bibliography for full ture Part of a District	Poor 1890, but little a one story meat aborn Atlas. This a at the far left th Anniversary
NEW JERSEY DEPARTMENT OF EN	CONDITION: Fair SIGNIFICANCE: This building proriginal fabric appears to remastore on 1906 Sanborn Atlas and appears to be the building of win the old photograph of Smallw Book of May's Landing. REFERENCES: See general survicitations. NATIONAL REGISTER ELIGIBILITY Meets NR Criteria as: Object Site Structory	INTEGRITY: Tobably dates from about in. This is shown as a las a store on 1931 San which a portion is shown tood's Store in the 250th rey Bibliography for full ture Part of a District Nomination Filed - Date	Poor 1890, but little a one story meat aborn Atlas. This a at the far left th Anniversary
NEW JERSEY DEPARTMENT OF EN CN 402, TRE	CONDITION: Fair SIGNIFICANCE: This building proriginal fabric appears to remastore on 1906 Sanborn Atlas and appears to be the building of win the old photograph of Smallw Book of May's Landing. REFERENCES: See general survicitations. NATIONAL REGISTER ELIGIBILITY Meets NR Criteria as: Object Site Structory Citation Structory Citation Structory Citation C	INTEGRITY: cobably dates from about in. This is shown as a last a store on 1931 Sandhich a portion is shown yood's Store in the 250th rey Bibliography for full ture Part of a District Nomination Filed - Date	Poor 1890, but little a one story meat aborn Atlas. This a at the far left th Anniversary

DPF-185B	РНОТО	INVENTORY	# 0112-	200	
5/84	Mays Landing HD, Hamilton Township, Atlantic County, NJ	NEG. FILE # MAP DORUTHY MAY:			
		Lety Lety	SE DE LE ST	MAP 'B'	
IERITAGE		WEYMOUTH ROAD	MAIN ST MADIC	ATLANTIC AVE	
ERSEY 1		MAP		TOTAL NO.	
E L PROTECTION, OFFICE OF NEW JERSEY HERITAGE Ew JERSEY 08625 (609) 292 - 2028	ADDRESS/DESCRIPTION: 26-28 Main Street. This two story commercial building has a low pitch gable roof with its end to the street. A new storefront across the facade has show windows and a central entrance. This is N.E Hand and Son Hardware. The facade is five bays wide and has a porch with shed roof and wooden balustrade across the second floor. German siding covers the exerior of the sides, and there are wooden shingles in the gable end.				
VIRONME NTON, NEW	ORIGINAL USE: Industrial CURREN CONDITION: Excellent INTEGR	T USE:	Commercia Good	al	
NEW JERSEY DEPARTMENT OF ENVIRONME CN 402, TRENTON, NE	SIGNIFICANCE: This building shows as Ramony 1906 Sanborn Atlas; it shows as 2 stores on th Anniversary Book for Mays Landing under indus September 27, 1902, James Shea leased the fac Street to manufacture toweling. The business years. Today the building exemplifies the mi Main Street near the turn of the century.	ne 1931 At stries, me story of A s continu	las. The ntions the .M. Bonis ed for se	250th at on on Main veral	
VEW JERSE	REFERENCES 250th Anniversary book; South Jersey Mag	gazine Fal	1, 1982.		
_	NATIONAL REGISTER ELIGIBILITY				
	☑ Meets NR Criteria as: ☐ Object ☐ Site ☐ Structure ☑ Part of a Distr				
	☐ Already Listed — Date ☐ Nomination Filed — D				
	SHPO Opinion — Date D.O.E. — Date		•		

W JERSEY DEPARTMENT OF ENVIRONMENTAL PROTECTION OFFICE OF NEW JERSEY HERITAGE

Does Not Meet NR Criteria

SURVEY HAMILTON TOWNSHIP 0112

LISTING SURVEY FORM

DATE __1/87

5/84	PHOTO Mays Landing HD, Hamilton	INVENTORY # 0112-201 NEG. FILE # 008-27			
	Atlantic County, NJ	DOROTHY I MAYS LANDING QUAD QUAD			
	•	RT 33	2		
		MAP	,B,		
		EL 1 151			
		MAIN ST ATLA	NTIC AV		
ம		WEYMOUTH THE MAPE	MAP		
PROTECTION, OFFICE OF NEW JERSEY HERITAGE SEY 08625 (609) 292 - 2028		RT 40	<i>[</i> .		
HER	•	MAP D	E 1		
RSEY			Î		
w JE	ADDRESS/DESCRIPTION:		· 		
F NE 2028	2 W. Main St. This is now a one story stuccoed building with a flat roof and three entrances which has recently been renovated				
(609) 292 - 2028	for a restaurant and offic	ce.			
OFF1 (09) 2					
10N, 5 (6	•				
rect 0862	,				
PRO SEY					
L					
N Z					
IRONME ITON, NE	ORIGINAL USE: Commercial	CURRENT USE: Commercial			
ENVIRONME L PROTECTIC TRENTON, NEW JERSEY 08625	CONDITION: Good SIGNIFICANCE:	INTEGRITY: Commercial			
ut of Environme 402, trenton, ne	CONDITION: Good SIGNIFICANCE: These are to intersection of Main and Total	INTEGRITY: Poor the remains of the buildings at the Paylor as shown on the 1906 Sanborn Atlas			
TMENT OF ENVIRONME CN 402, TRENTON, NE	CONDITION: Good SIGNIFICANCE: These are to intersection of Main and To be the Post Office, general	INTEGRITY: The remains of the buildings at the Paylor as shown on the 1906 Sanborn Atlas at the Paylor and bakery. There were several may be a several may be	ore		
EPARTMENT OF ENVIRONME CN 402, TRENTON, NE	CONDITION: Good SIGNIFICANCE: These are to intersection of Main and To be the Post Office, general buildings which were demoletated only the present buildings with the present buildings which were demoletated only the present buildings which we	INTEGRITY: The remains of the buildings at the Caylor as shown on the 1906 Sanborn Atlas at the Caylor as shown on the 1906 Sanborn Atlas at the Caylor as shown on the 1906 Sanborn Atlas at the Caylor as shown on the 1906 Sanborn Atlas at the Caylor as shown on the 1906 Sanborn Atlas at the Caylor at the 1906 Sanborn Atlas at the 1906 Sanborn At	ore so ey		
SY DEPARTMENT OF ENVIRONME CN 402, TRENTON, NE	CONDITION: Good SIGNIFICANCE: These are to intersection of Main and To be the Post Office, general buildings which were demolithat only the present buildings were stores. This appears	INTEGRITY: Che remains of the buildings at the Caylor as shown on the 1906 Sanborn Atlas of the Saylor and bakery. There were several maked for the widening of Cape May Avenue	ore so ey tory		
ERSEY DEPARTMENT OF ENVIRONME CN 402, TRENTON, NE	CONDITION: Good SIGNIFICANCE: These are to intersection of Main and To be the Post Office, general buildings which were demole that only the present buildings were stores. This appears Opera House of which there REFERENCES: See general	INTEGRITY: The remains of the buildings at the Paylor as shown on the 1906 Sanborn Atlas all store and bakery. There were several maished for the widening of Cape May Avenue dings were left on the 1931 Atlas when the to have been the site of the old three states.	ore so ey tory		
NEW JERSEY DEPARTMENT OF ENVIRONME CN 402, TRENTON, NE	CONDITION: Good SIGNIFICANCE: These are to intersection of Main and To be the Post Office, general buildings which were demolithed that only the present buildings were stores. This appears Opera House of which there	INTEGRITY: Che remains of the buildings at the Caylor as shown on the 1906 Sanborn Atlas of the Saylor as Shown on the 1906 Sanborn Atlas of Saylor and bakery. There were several maked for the widening of Cape May Avenue dings were left on the 1931 Atlas when the to have been the site of the old three sits a photo in the 250th Anniversary Book	ore so ey tory		
NEW JERSEY DEPARTMENT OF ENVIRONME CN 402, TRENTON, NE	CONDITION: Good SIGNIFICANCE: These are to intersection of Main and To be the Post Office, general buildings which were demole that only the present buildings were stores. This appears Opera House of which there REFERENCES: See general	INTEGRITY: Che remains of the buildings at the Caylor as shown on the 1906 Sanborn Atlas of the Saylor as Shown on the 1906 Sanborn Atlas of Saylor and bakery. There were several maked for the widening of Cape May Avenue dings were left on the 1931 Atlas when the to have been the site of the old three sits a photo in the 250th Anniversary Book	ore so ey tory		
NEW JERSEY DEPARTMENT OF ENVIRONME CN 402, TRENTON, NE	CONDITION: Good SIGNIFICANCE: These are to intersection of Main and To be the Post Office, general buildings which were demole that only the present buildings which were stores. This appears Opera House of which there REFERENCES: See general citations.	the remains of the buildings at the Caylor as shown on the 1906 Sanborn Atlas I store and bakery. There were several maished for the widening of Cape May Avenue dings were left on the 1931 Atlas when the to have been the site of the old three sits a photo in the 250th Anniversary Book survey Bibliography for full	ore so ey tory		
NEW JERSEY DEPARTMENT OF ENVIRONME CN 402, TRENTON, NE	SIGNIFICANCE: These are to intersection of Main and To be the Post Office, general buildings which were demole that only the present buildings which were stores. This appears Opera House of which there REFERENCES: REFERENCES: See general citations. NATIONAL REGISTER ELIGIBILITY	INTEGRITY: Che remains of the buildings at the Caylor as shown on the 1906 Sanborn Atlas I store and bakery. There were several makes is shed for the widening of Cape May Avenue dings were left on the 1931 Atlas when the to have been the site of the old three sits a photo in the 250th Anniversary Book survey Bibliography for full Structure Part of a District Nomination Filed - Date	ore so ey tory		
NEW JERSEY DEPARTMENT OF ENVIRONME CN 402, TRENTON, NE	CONDITION: Good SIGNIFICANCE: These are to intersection of Main and To be the Post Office, general buildings which were demole that only the present buildings which were stores. This appears Opera House of which there REFERENCES: REFERENCES: See general citations. NATIONAL REGISTER ELIGIBILITY Meets NR Criteria as: Object Site Already Listed - Date SHPO Opinion - Date	INTEGRITY: Che remains of the buildings at the Caylor as shown on the 1906 Sanborn Atlas I store and bakery. There were several maished for the widening of Cape May Avenue dings were left on the 1931 Atlas when the to have been the site of the old three sits a photo in the 250th Anniversary Book survey Bibliography for full Structure Part of a District Nomination Filed - Date	ore so ey tory		
NEW JERSEY DEPARTMENT OF EN	SIGNIFICANCE: These are to intersection of Main and To be the Post Office, general buildings which were demole that only the present buildings which were stores. This appears Opera House of which there REFERENCES: See general citations. NATIONAL REGISTER ELIGIBILITY Meets NR Criteria as: Object Site SHPO Opinion - Date Does Not Meet NR Criteria	INTEGRITY: Che remains of the buildings at the Caylor as shown on the 1906 Sanborn Atlas I store and bakery. There were several maished for the widening of Cape May Avenue dings were left on the 1931 Atlas when the to have been the site of the old three sits a photo in the 250th Anniversary Book survey Bibliography for full Structure Part of a District Normination Filed - Date D.O.E Date	ore so ey tory		
NEW JERSEY DEPARTMENT OF EN CN 402, TRE	CONDITION: Good SIGNIFICANCE: These are to intersection of Main and To be the Post Office, general buildings which were demole that only the present buildings which were stores. This appears Opera House of which there REFERENCES: REFERENCES: See general citations. NATIONAL REGISTER ELIGIBILITY Meets NR Criteria as: Object Site Already Listed - Date SHPO Opinion - Date	INTEGRITY: Che remains of the buildings at the Caylor as shown on the 1906 Sanborn Atlas I store and bakery. There were several maished for the widening of Cape May Avenue dings were left on the 1931 Atlas when the to have been the site of the old three sits a photo in the 250th Anniversary Book survey Bibliography for full Structure Part of a District Normination Filed - Date D.O.E Date	ore so ey tory		

DPF-1858 5/84	PHOTO Mays Landing HD, Hamilton Townshi	INVENTOR NEG FILE	XY# 0112-202 # 008-28
	Atlantic County, NJ	MAP	AYS LANDING ,
	·	QUAD	QUAD RT 332
		1/4	MAP B
		1	137 87 8
	-	C. I. A. E.	
		1	MAIN ST ATLANTIC AV
35		WEYMOUTH ROAD	MAP
L PROTECTION, OFFICE OF NEW JERSEY HERITAGE RSEY 08625 (609) 292 · 2028		RT 40	ET AO THE STATE OF
HER			Po
tSEY			***
/ JER	ADDRESS/DESCRIPTION:		*
NEW	2 E. Main St. The with gable roof has been covered	original two and a h	alf story house
I, OFFICE OF NI (609) 292 - 2028	original details remain. There i	s now a brick additi	on on the front
FFICI) 29;	which is a drug store. Part of t 1890 and the front section from a	his building probabl bout 1930.	y dates from about
0, O (60s	·		
7T10 625			
OTEC			
L PR(
<u>भ</u>			
NME , NE			
VIRONME L PROTECTIC NTON, NEW JERSEY 08625	ORIGINAL USE: Res/comm CONDITION: Excellent	CURRENT USE: INTEGRITY:	Res/comm
NEW JERSEY DEPARTMENT OF ENVIRONME CN 402, TRENTON, NE	SIGNIFICANCE:	•	Poor
T OF	A building on this restaurant on the 1906 Sanborn At	site seems to be a las. The later one	clothing store and storv addition
MEN CN 4	shows on the 1931 Atlas. This ge altered by the Route 40 bridge.	neral area of town w	as considerably
ART	altered by the Route 40 bildge.		
DEP			
SEY	REFERENCES: See general survey	Bibliography for fu	11
v Jef	citations.	Bibliography for lu	T T
NEV			
	NATIONAL REGISTER ELIGIBILITY		
	☐ Meets NR Criteria as: ☐ Object ☐ Site ☐ Structure	Part of a District	•
		Iomination Filed – Date	
		O.E Date	
	I IDII MAR NAT MART RIU Critaria		
	Does Not Meet NR Criteria		
	ERSEY DEPARTMENT OF ENVIRONMENTAL PROTECTION OF NEW JERSEY HERITAGE	SURVEY_HAMILTON TO	VNSHIP 0112
OFFICE	RSEY DEPARTMENT OF ENVIRONMENTAL PROTECTION	SURVEY HAMILTON TOU	

DPF-185B 5/84	PHOTO Mays Landing HD, Hamilton Townshi	INVENTORY # 0112-203 NEG. FILE # 008-29
	Atlantic County, NJ	DOROTHY I MAYS LANDING,
		QUAD QUAD RT 332
		A MAP B
	-	1 1 1 1 1 1 1 1 1 1 1 1 1 1 1 1 1 1 1
		MAIN ST ATLANTIC AVE
ய		MAPA MAPA
ITAG		ROAD RT 40
HER		MAP D
PROTECTION, OFFICE OF NEW JERSEY HERITAGE SEY 08625 (609) 292 - 2028		
EW JE	ADDRESS/DESCRIPTION: 4 and 6 East Main.	This brick one story building has an
OF NI 2028	irregular shape and apparently was	s at one time longer than it is now. Segmental brick arches over some
I, OFFICE OF NI (609) 292 - 2028	openings indicate a pre 20th centu	ury date. The facade is entirely new block on the rear shows where a portion
4, OF (609)	of the original building has been	
CT101 625		
toter iy 08		
L PROTECTIC		
±		
VIRONME NTON, NEW	ORIGINAL USE: Commercial	CURRENT USE: Commercial
	CONDITION: Good SIGNIFICANCE:	INTEGRITY: Poor
F OF 102, T	The building shown Atlas appears to be different one	on this site in the 1906 Sanborn because it is a two story grocery
MEN' CN 4	store. A one story building with	a longer section at the rear is a g picture house on the 1931 Sanborn
PART	Atlas.	
NEW JERSEY DEPARTMENT OF EN CN 402, TRE	I	
JERS	REFERENCES: See general survey	Bibliography for full
NEW	citations.	
	NATIONAL REGISTER ELIGIBILITY	
	☐ Meets NR Criteria as: ☐ Object ☐ Site ☐ Structure	
	☐ Meets NR Criteria as: ☐ Object ☐ Site ☐ Structure ☐ Already Listed — Date ☐ No.	
	☐ Meets NR Criteria as: ☐ Object ☐ Site ☐ Structure ☐ Already Listed — Date ☐ No	mination Filed - Date
	☐ Meets NR Criteria as: ☐ Object ☐ Site ☐ Structure ☐ Already Listed — Date ☐ No. ☐ SHPO Opinion — Date ☐ D.C.	mination Filed - Date

	Mays Landing HD, Hamilton Townsh	10,	# 008-30
	Atlantic County, NJ	DORDTHY : M	AYS LANDING,
	·	1	QUAD RT 332
		14	MP'B
		1 CA	ST & NAP B
		EL.	1,25
		\^E	a R
			MAIN STLANTIC AV
Ë		WEYMOUTH ROAD	MAP
I AG			
ER.	•	RT 40	E L
		M	AP D
RSE			
, JEI	ADDRESS/DESCRIPTION:	V	7
IEW 8	ADDRESS/DESCRIPTION: 10 & 12 E. Main. A	Atlantic County Board	d of Elections.
)F N 202	This one story bulding has a tota	ally new facade. Son	me parts of the
, OFFICE OF NI (609) 292 - 2028	exterior indicate that they may be here in 1931.	be remnants of the bu	lilding which stood
FFI(
<u> </u>			
30 S	,		
— 7			
<u>ට</u> %			
OTEC Y 086			
L PROTEC RSEY 086			
L PROTECTION, OFFICE OF NEW JERSEY HERITAGE JERSEY 08625 (609) 292 - 2028			
_ ਤਿੰ			
_ ਤਿੰ	OPICINAL USE: Uncertain	CURRENT USE:	Covernment
_ ਤਿੰ	ORIGINAL USE: Uncertain CONDITION: Good	CURRENT USE: INTEGRITY:	Government Poor
_ ਤਿੰ	CONDITION: Good - SIGNIFICANCE:	INTEGRITY:	Poor
F ENVIRONME TRENTON, NEW JE	CONDITION: Good - SIGNIFICANCE: A large building s	INTEGRITY: shows on the 1931 Sar	Poor nborn Atlas. A
F ENVIRONME TRENTON, NEW JE	CONDITION: Good SIGNIFICANCE: A large building s different building, probably the	INTEGRITY: shows on the 1931 Same Temperance Hotel wa	Poor nborn Atlas. A as here on the 1906
F ENVIRONME TRENTON, NEW JE	CONDITION: Good - SIGNIFICANCE: A large building s	INTEGRITY: shows on the 1931 Same Temperance Hotel wa	Poor nborn Atlas. A as here on the 1906
F ENVIRONME TRENTON, NEW JE	CONDITION: Good SIGNIFICANCE: A large building s different building, probably the Sanborn Atlas. This building doe	INTEGRITY: shows on the 1931 Same Temperance Hotel wa	Poor nborn Atlas. A as here on the 1906
F ENVIRONME TRENTON, NEW JE	CONDITION: Good SIGNIFICANCE: A large building s different building, probably the Sanborn Atlas. This building doe	INTEGRITY: shows on the 1931 Same Temperance Hotel wa	Poor nborn Atlas. A as here on the 1906
F ENVIRONME TRENTON, NEW JE	CONDITION: Good SIGNIFICANCE: A large building s different building, probably the Sanborn Atlas. This building doe aspect of Main Street.	INTEGRITY: shows on the 1931 Same Temperance Hotel was not contribute to	Poor aborn Atlas. A as here on the 1906 the historical
F ENVIRONME TRENTON, NEW JE	CONDITION: Good SIGNIFICANCE: A large building some different building, probably the Sanborn Atlas. This building does aspect of Main Street. REFERENCES: See general survey	INTEGRITY: shows on the 1931 Same Temperance Hotel wa	Poor aborn Atlas. A as here on the 1906 the historical
F ENVIRONME TRENTON, NEW JE	CONDITION: Good SIGNIFICANCE: A large building s different building, probably the Sanborn Atlas. This building doe aspect of Main Street.	INTEGRITY: shows on the 1931 Same Temperance Hotel was not contribute to	Poor aborn Atlas. A as here on the 1906 the historical
FRENTON, NEW JE	CONDITION: Good SIGNIFICANCE: A large building some different building, probably the Sanborn Atlas. This building does aspect of Main Street. REFERENCES: See general survey citations.	INTEGRITY: shows on the 1931 Same Temperance Hotel was not contribute to	Poor aborn Atlas. A as here on the 1906 the historical
F ENVIRONME TRENTON, NEW JE	CONDITION: Good SIGNIFICANCE: A large building some different building, probably the Sanborn Atlas. This building does aspect of Main Street. REFERENCES: See general survey	INTEGRITY: shows on the 1931 Same Temperance Hotel was not contribute to	Poor aborn Atlas. A as here on the 1906 the historical
F ENVIRONME TRENTON, NEW JE	CONDITION: Good SIGNIFICANCE: A large building some different building, probably the Sanborn Atlas. This building does aspect of Main Street. REFERENCES: Citations. NATIONAL REGISTER ELIGIBILITY	INTEGRITY: shows on the 1931 Same Temperance Hotel was not contribute to	Poor aborn Atlas. A as here on the 1906 the historical
F ENVIRONME TRENTON, NEW JE	SIGNIFICANCE: A large building so different building, probably the Sanborn Atlas. This building does aspect of Main Street. REFERENCES: See general survey citations. NATIONAL REGISTER ELIGIBILITY Meets NR Criteria as: Object Site Structure	INTEGRITY: shows on the 1931 Sare Temperance Hotel was not contribute to Bibliography for full	Poor aborn Atlas. A as here on the 1906 the historical
F ENVIRONME TRENTON, NEW JE	SIGNIFICANCE: A large building so different building, probably the Sanborn Atlas. This building does aspect of Main Street. REFERENCES: See general survey citations. NATIONAL REGISTER ELIGIBILITY Meets NR Criteria as: Object Site Structure Already Listed - Date	INTEGRITY: shows on the 1931 Sare Temperance Hotel was not contribute to Bibliography for full and the second se	Poor aborn Atlas. A as here on the 1906 the historical
F ENVIRONME TRENTON, NEW JE	SIGNIFICANCE: A large building so different building, probably the Sanborn Atlas. This building does aspect of Main Street. REFERENCES: See general survey citations. NATIONAL REGISTER ELIGIBILITY Meets NR Criteria as: Object Site Structure Already Listed - Date SHPO Opinion - Date	INTEGRITY: shows on the 1931 Sare Temperance Hotel was not contribute to Bibliography for full	Poor aborn Atlas. A as here on the 1906 the historical
NEW JERSEY DEPARTMENT OF ENVIRONME CN 402, TRENTON, NEW JE	SIGNIFICANCE: A large building so different building, probably the Sanborn Atlas. This building does aspect of Main Street. REFERENCES: See general survey citations. NATIONAL REGISTER ELIGIBILITY Meets NR Criteria as: Object Site Structure Already Listed — Date	INTEGRITY: shows on the 1931 Sare Temperance Hotel was not contribute to Bibliography for full and the second se	Poor aborn Atlas. A as here on the 1906 the historical
NEW JERSEY DEPARTMENT OF ENVIRONME CN 402, TRENTON, NEW JE	SIGNIFICANCE: A large building so different building, probably the Sanborn Atlas. This building does aspect of Main Street. REFERENCES: See general survey citations. NATIONAL REGISTER ELIGIBILITY Meets NR Criteria as: Object Site Structure Already Listed — Date SHPO Opinion — Date Does Not Meet NR Criteria RSEY DEPARTMENT OF ENVIRONMENTAL PROTECTION	INTEGRITY: shows on the 1931 Sare Temperance Hotel was not contribute to Bibliography for full and the second se	Poor aborn Atlas. A as here on the 1906 the historical
NEW JERSEY DEPARTMENT OF ENVIRONME 13 ≈ • CN 402, TRENTON, NEW JE 13 E	SIGNIFICANCE: A large building so different building, probably the Sanborn Atlas. This building does aspect of Main Street. REFERENCES: See general survey citations. NATIONAL REGISTER ELIGIBILITY Meets NR Criteria as: Object Site Structure Already Listed — Date	INTEGRITY: shows on the 1931 Sare Temperance Hotel was not contribute to Bibliography for full bibliography	Poor aborn Atlas. A as here on the 1906 the historical

INVENTORY # 0112-204

NEG. FILE # 008-30

DPF-185B 5/84

DPF-185B 5/84	PHOTO Mays Landing HD, Hamilton Towns	hip. NI	IVENTORY # EG. FILE # 0		205
	Atlantic County, NJ	ook G	DHY MAYS LA	NDING ,	—RT 352 MAP "B"
ERSEY HERITAGE		WEY! ROA RT 4	MOUTH AP D	MAIN ST	ATLANTIC AVI
VIRONME L PROTECTION, OFFICE OF NEW JERSEY HERITAGE NTON, NEW JERSEY 08625 (609) 292 - 2028	ADDRESS/DESCRIPTION: 14-16 E. Main St large four square type of build Today it has an entirely new br on the west side. The east side the 1931 Atlas.	ick facade althou	and hip	roofed clapboar	dormers
		CURRENT U INTEGRITY Lding here in 190	7: P		 et
NEW JERSEY DEPARTMENT OF EN CN 402, TRE	was much wider; in 1931 a located here. The new face character of the building. REFERENCES: See general survey citations.		altered		
NEW J	NATIONAL REGISTER ELIGIBILITY Meets NR Criteria as: Object Site Struct Already Listed — Date			· · · · · · · · · · · · · · · · · · ·	
	RSEY DEPARTMENT OF ENVIRONMENTAL PROTECTION OF NEW JERSEY HERITAGE	SURVEY_HAMILT	ON TOWNS	 HIP 0112	
IISTING	C SLIBVEY FORM	DATE 1/87			

DPF-1858 5/84	PHOTO Mays Landing HD, Hamilton Township		008-32
	Atlantic County, NJ	DORDHY! MAYS L	IAD
		The state of the s	ST E MAP B'
	-	EL PARTIE	MAIN ST
39		WEYMOUTH ROAD	MAIN ST ATLANTIC AVE
HERITA	•	RT 40 MAP 'O	
JERSEY			****
L PROTECTION, OFFICE OF NEW JERSEY HERITAGE JERSEY 08625 (609) 292 - 2028	ADDRESS/DESCRIPTION: 18 E. Main St. Thi Revival style was built for a bank has a glazed terra cotta cornice w in the central bay has a glazed te gabled pediment. The brick is whi side. On the east side six over s them are enclosed with metal shutt	ith modillion brackets rra cotta frontispiece te on the facade and y ix metal windows with	pay wide facade s, and the door e entrance with yellow on the
VIRONME I NTON, NEW JEI	ORIGINAL USE: Bank	TIMEODITES.	Commercial
F ENV TREN	SIGNIFICANCE:		Good
NEW JERSEY DEPARTMENT OF ENC CN 402, TREI	On the 1931 Sanborn S&L (Savings and Loan) Bank. This helps to retain the character of t in Mays Landing in an earlier time	he small commercial as	century bank rea that existed
NEW JERSEY	REFERENCES: See general survey citations.	Bibliography for full	
_	NATIONAL REGISTER ELIGIBILITY		
	☑ Meets NR Criteria as: ☐ Object ☐ Site ☐ Structure		
	Already Listed - Date Nor	nination Filed — Date D.E. — Date	
	☐ SHPO Opinion — Date ☐ D.C	.b Detc	
	RSEY DEPARTMENT OF ENVIRONMENTAL PROTECTION OF NEW JERSEY HERITAGE	SURVEY HAMILTON TOWNS	HIP 0112

DPF-185B 5/84	PHOTO Mays Landing HD, Hamilton Township,	INVENTORY # 0112-207 NEG. FILE # 008-33
	Atlantic County, NJ	DORDTHY! MAYS LANDING QUAD QUAD
		RT 352 RT 352 RT 352
	-	MAIN ST ATLANTIC AVE
AGE		MEYMOUTH THE MAPA
EY HERIT		MAP D
JERSI	ADDRESS/DESCRIPTION:	
L PROTECTION, OFFICE OF NEW JERSEY HERITAGE RSEY 08625 (609) 292 · 2028	24 E. Main St. Danie has a low hip roof and a three bay The main roof and the porch roof bofacade is three bays wide and the wasash where they are visible. The market sash where they are visible.	th have dentilled cornices. The
IVIRONME L PROTECTIC ENTON, NEW JERSEY 08625		
VIRO	ORIGINAL USE: Residence CONDITION: Fair	CURRENT USE: Vacant INTEGRITY: Fair
F EN TRE	SIGNIFICANCE:	tion gathered by the Hamilton
NEW JERSEY DEPARTMENT OF EN CN 402, TRE	Township Historical Commission for a Nomination, Captain Daniel Frazier house stands in 1850 and built the lacaptain and owner of the two masted in Mays Landing in 1846. (See cont.	ourchased the land on which the house one year later. Frazier was schooner "Napoleon", built for him
NEW JERSEY	REFERENCES: National Register Nor Gasko in December, 1981; See ga full citations.	mination prepared by Norman eneral survey Bibliography for
	NATIONAL REGISTER ELIGIBILITY	
	Meets NR Criteria as: Object Site Structure	
		nation Filed — Date
		Date
	☐ Does Not Meet NR Criteria	
	RSEY DEPARTMENT OF ENVIRONMENTAL PROTECTION OF NEW JERSEY HERITAGE	SURVEY HAMILTON TOWNSHIP 0112
		1/87

Mays Landing HD, Hamilton Township, Atlantic County, NJ

Inventory #207 Continued: He was also a merchant in Mays Landing and owned an interest in a number of other vessels including the "Mary P. Hudson," the "William Wallace," "Marietta Steelman", and the "Rockwell". The 1860 census lists Daniel Frazier as a merchant with a net worth of \$5000. Ten years earlier his occupation is listed as a seaman. The 1870 census lists Louise Frazier, who appears to have the resident of the house after Daniel Frazier's death. After Frazier and his wife died, the Baker family owned the house, and eventually Charles Pomelear inherited it in 1928. This shows as a two story dwelling with a porch across the facade on both the 1906 and 1931 Sanborn Atlases.

rnutu	
Mays Landing HD,	Hamilton Township,
Atlantic County,	NJ

Residence

Good

INVENTORY # 0112	-208
NEG. FILE # 008-34 DOROTHY: MAYS LANDING, QUAD 1 QUAD	
	RT 332
TATE OF THE STATE	MAP "B"
TAIN ST AND ST A	B RT
A	ATLANTIC AVE
WEYMOUTH THE MAPE	E.
RT 40	S 6
MAP "D"	72
	E.

Commercial

ADDRESS/DESCRIPTION:

ORIGINAL USE:

CONDITION:

LISTING SURVEY FORM

34 East Main. This house probably dates from the 1920s and is in the four square style. It is two and a half stories high with a hip roof and hip roofed dormers on three sides. The facade is four bays wide and formstone covers the exterior. Plain Doric columns support the hip roof of the porch that crosses the facade and curves around to the east side. A wooden balustrade connects the columns. Curving brackets trim both the main and the porch roof cornices. This is now the law office of Stanford and Bruce.

CURRENT USE:

INTEGRITY:

	SIGNIFICANCE:
RTMENT OF CN 402, 1	This is not the same house shown on this lot on the 1906 Sanborn Atlas. The 1931 Sanborn Atlas shows this house as a 2 1/2 story dwelling with a porch across the facade.
NEW JERSEY DEPARTMENT OF EN CN 402, TRE	REFERENCES: See general survey Bibliography for full citations. NATIONAL REGISTER ELIGIBILITY
	■ Meets NR Criteria as: □ Object □ Site □ Structure ■ Part of a District
	☐ Already Listed - Date ☐ Nomination Filed - Date
	☐ SHPO Opinion — Date ☐ D.O.E. — Date
	Does Not Meet NR Criteria
	ERSEY DEPARTMENT OF ENVIRONMENTAL PROTECTION E OF NEW JERSEY HERITAGE SURVEY HAMILTON TOWNSHIP 0112

DATE __1/87

DPF-185B 5/84	PHOTO Mays Landing HD. Hamilton Township	INVENTORY # 0112-209 NEG. FILE # 008-35
	Mays Landing HD, Hamilton Township Atlantic County, NJ	DOROTHY I MAYS LANDING QUAD RT 332 MAP B MAIN ST ATLANTIC AVI MAP MAP MAP MAP MAP MAP MAP
JERSEY	ADDRESS/DESCRIPTION.	
L PROTECTION, OFFICE OF NEW JERSEY HERITAGE JERSEY 08625 (609) 292 - 2028	low pitch gable roof with its end in wide and has two over two double had in the west bay appears to have one with sawn detail trim the roof corrections.	s long narrow one story building has facing the street. It is three bays ang sash windows. The main entrance be had a transom above it. Brackets nice. White aluminum siding covers he story addition on the west side of
VIRONME NTON, NEW	ORIGINAL USE: Office CONDITION: Good	CURRENT USE: Residence INTEGRITY: Fair
NEW JERSEY DEPARTMENT OF EN CN 402, TREI	SIGNIFICANCE: The land on which the by Henry English to William Moore. clearly shown as such on a survey of Harbor City Railroad. Moore appared It is significant for its associated prominent families and for its important to the land of the land of the land land land of the land land land land land land land land	nis building stands was sold in 1872 It became Moore's law ofice and is showing the Mays Landing to Egg ently built it shortly after 1872. It is shown as a one story
2	NATIONAL REGISTER ELIGIBILITY	
		Part of a District aination Filed — Date E. — Date
	RSEY DEPARTMENT OF ENVIRONMENTAL PROTECTION OF NEW JERSEY HERITAGE	SURVEY HAMILTON TOWNSHIP 0112
		DATE 1/87

DPF-185B	РНОТО	INVENTORY # 0112-210
5/84	Mays Landing HD, Hamilton Township,	NEG. FILE # 008-36
	Atlantic County, NJ	DORUTHY! MAYS LANDING, QUAD, QUAD
	·	RT 332
		MAP'B'
	-	Ety. 1257
		MAIN ST ATLANTIC AVE
63		MAPA MAPA
AG		ROAD CO
SRIT		RT40
H A		MAP D'
RSE		
<i>₩</i> JE	ADDRESS/DESCRIPTION:	7
NE 128	106 E. Main St. The and a half story building has a square	
3 OF	gable roof. The facade is five bay:	s wide with the main entrance in the
I, OFFICE OF NI (609) 292 - 2028	central bay. There is a one story process of the supported by plain columns. Original columns.	porch across the facade. Its roof is
, OF (609)	building is now covered with stucco	. All windows and shutters are
NOT S	replacements and it retains almost a library is attached to the building	none of its original detail. The new
TEC1	italary to decidency to the barraing	J teat.
PROTECTION, OFFICE OF NEW JERSEY HERITAGE SEY 08625 (609) 292 - 2028		
L PROTECTIC		
*		
N X	ODICINAL MOD	CURRENT LICE.
VIRONME NTON, NEW	ORIGINAL USE: Hotel CONDITION: Excellent	CURRENT USE: Library INTEGRITY: Fair
FRE	SIGNIFICANCE:	
T OF	The Samuel Richards I listed in the National Register of I	Hotel or the American Hotel is
CN 4	Samuel Richards, it is significant	for its historic association with
RT	the development of Mays Landing. Windows building, probably did the actual control of the contro	onstruction. Richards, who was from
EP/	Philadelphia, had extensive investme	ents in the iron furnaces in
EY I	Weymouth, Batsto, and Pleasant Mills Landing. The construction date and	
ERS	REFERENCES: National Register Nor and Josephine Di Stefano Kapus. The	mination for Samuel Richards Hotel
NEW JERSEY DEPARTMENT OF ENVIRONME CN 402, TRENTON, NE	general survey Bibliography for full	
Z	NATIONAL REGISTER ELIGIBILITY	
	•	
	☐ Meets NR Criteria as: ☐ Object ☐ Site ☐ Structure ☐	
		nation Filed — Date
	☐ Does Not Meet NR Criteria	. – <i>V</i> 800
I	RSEY DEPARTMENT OF ENVIRONMENTAL PROTECTION	
	SOF NEW JERSEY HERITAGE	SURVEY HAMILTON TOWNSHIP 0112

DATE __1/87

OFFICE OF NEW JERSEY HERITAGE

Mays Landing HD, Hamilton Township, Atlantic County, NJ

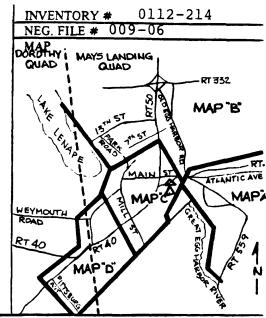
Cont. significance for 210:make it obvious that the hotel expected most of its business to develop from its proximity to the county court established in Mays Landing in 1837. One of the several prominent local citizens who owned the hotel at one time was John E. Champion. The hotel continued to be a popular and busy place for many years but had deteriorated into more of a boarding house than a hotel by the post World War II period. Atlantic County purchased the building in 1978 and it has now been incorporated as a part of the new county library. This is shown on both the 1906 and 1931 Sanborn Atlases as having a porch across the facade and the west side.

ADDRESS/DESCRIPTION: Behind 44 East Main St. This small one story building a rectangular shape and has a low pitch gable roof the ridgeline of which is parallel with Farragut Street. The entrance is in the cente of the narrow end. White wooden clapboards cover the exterior and the long side which is three bays wide. The windows are two over two downing sash and some still have their panelled shutters ORIGINAL USE: Residence CURRENT USE: Residence CONDITION: Fair INTEGRITY: Good		PHOTO Mays Landing HD Hamilton Mays Landing		TORY # 0112-211 ILE # 009-03
ADDRESS/DESCRIPTION: Behind 44 East Main St. This small one story building a rectangular shape and has a low pitch gable roof the ridgeline of which is parallel with Farragut Street. The entrance is in the center of the narrow end. White wooden clapboards cover the exterior and the long side which is three bays wide. The windows are two over two down hung sash and some still have their panelled shutters ORIGINAL USE: Residence CURRENT USE: Residence CONDITION: Fair INTEGRITY: Good		Atlantic County, NJ	DOROTHY	
ADDRESS/DESCRIPTION: a rectangular shape and has a low pitch gable roof the ridgeline of which is parallel with Farragut Street. The entrance is in the center of the narrow end. White wooden clapboards cover the exterior and the long side which is three bays wide. The windows are two over two down hung sash and some still have their panelled shutters ORIGINAL USE: Residence CURRENT USE: Residence CONDITION: Fair INTEGRITY: Good	-		QUAD	I CAUD
ADDRESS/DESCRIPTION: Behind 44 East Main St. This small one story building a rectangular shape and has a low pitch gable roof the ridgeline of which is parallel with Farragut Street. The entrance is in the center of the narrow end. White wooden clapboards cover the exterior and the long side which is three bays wide. The windows are two over two down hung sash and some still have their panelled shutters ORIGINAL USE: Residence CURRENT USE: Residence CONDITION: Fair INTEGRITY: Good			1/4	ET BE MAP B
ADDRESS/DESCRIPTION: Behind 44 East Main St. This small one story building a rectangular shape and has a low pitch gable roof the ridgeline of which is parallel with Farragut Street. The entrance is in the center of the narrow end. White wooden clapboards cover the exterior and the long side which is three bays wide. The windows are two over two down hung sash and some still have their panelled shutters ORIGINAL USE: Residence CURRENT USE: Residence CONDITION: Fair INTEGRITY: Good		-	16	13.77.51
ADDRESS/DESCRIPTION: Behind 44 East Main St. This small one story building a rectangular shape and has a low pitch gable roof the ridgeline of which is parallel with Farragut Street. The entrance is in the center of the narrow end. White wooden clapboards cover the exterior and the long side which is three bays wide. The windows are two over two down hung sash and some still have their panelled shutters ORIGINAL USE: Residence CURRENT USE: Residence CONDITION: Fair INTEGRITY: Good				MAIN ST ATLANTIC AVE
ORIGINAL USE: Residence CURRENT USE: Residence CONDITION: Fair INTEGRITY: Good	ti i		WEVMOUR	3 MAPA
ORIGINAL USE: Residence CURRENT USE: Residence CONDITION: Fair INTEGRITY: Good	ITAG			
ORIGINAL USE: Residence CURRENT USE: Residence CONDITION: Fair INTEGRITY: Good	HER	•		MAP O
ORIGINAL USE: Residence CURRENT USE: Residence CONDITION: Fair INTEGRITY: Good	RSEY			
ORIGINAL USE: Residence CURRENT USE: Residence CONDITION: Fair INTEGRITY: Good	SW JE	ADDRESS/DESCRIPTION: Behind 44 East Mar	in St This small	one story building is
ORIGINAL USE: Residence CURRENT USE: Residence CONDITION: Fair INTEGRITY: Good	OF NE 2028	a rectangular shape and has a low	v pitch gable roof	the ridgeline of
ORIGINAL USE: Residence CURRENT USE: Residence CONDITION: Fair INTEGRITY: Good	FICE (292 -	of the narrow end. White wooden	clapboards cover	the exterior and the
ORIGINAL USE: Residence CURRENT USE: Residence CONDITION: Fair INTEGRITY: Good	4, OF	hung sash and some still have the	eir panelled shutte	ers
ORIGINAL USE: Residence CURRENT USE: Residence CONDITION: Fair INTEGRITY: Good	CTIOP 625			
ORIGINAL USE: Residence CURRENT USE: Residence CONDITION: Fair INTEGRITY: Good	ROTE			
ORIGINAL USE: Residence CURRENT USE: Residence CONDITION: Fair INTEGRITY: Good	_ <u>च</u>			
ORIGINAL USE: Residence CURRENT USE: Residence INTEGRITY: Good SIGNIFICANCE: This small building directly behind Moore's office is good original condition. It was built later than the office building and was a printing office with hand operated machinery by the turn of the century. It is significant as an early commercial building. REFERENCES: Right of Way map for West Jersey RR, Sanborn Atlas; Se general survey Bibliography for full citations.	ME NEV			
SIGNIFICANCE: This small building directly behind Moore's office is good original condition. It was built later than the office building and was a printing office with hand operated machinery by the turn of the century. It is significant as an early commercial building. REFERENCES: Right of Way map for West Jersey RR, Sanborn Atlas; Se general survey Bibliography for full citations.	N Z		• • • • • • • • • • • • • • • • • • • •	Residence
good original condition. It was built later than the office building and was a printing office with hand operated machinery by the turn of the century. It is significant as an early commercial building. REFERENCES: Right of Way map for West Jersey RR, Sanborn Atlas; Se general survey Bibliography for full citations.	VIR	CONDITION. Part	INTEGRITY:	Good
the century. It is significant as an early commercial building. REFERENCES: Right of Way map for West Jersey RR, Sanborn Atlas; Se general survey Bibliography for full citations.	F ENVIR	SIGNIFICANCE: This small building	ng directly behind	Moore's office is in
REFERENCES: Right of Way map for West Jersey RR, Sanborn Atlas; Se general survey Bibliography for full citations.	ENT OF ENVIR	SIGNIFICANCE: This small buildir good original condition. It was	ng directly behind built later than t	Moore's office is in the office building
REFERENCES: Right of Way map for West Jersey RR, Sanborn Atlas; Se general survey Bibliography for full citations.	NRTMENT OF ENVIR	SIGNIFICANCE: This small buildingood original condition. It was and was a printing office with ha	ng directly behind built later than t and operated machin	Moore's office is in the office building nery by the turn of
general survey Bibliography for full citations.	DEPARTMENT OF ENVIRGENTO CN 402, TRENTO	SIGNIFICANCE: This small buildingood original condition. It was and was a printing office with ha	ng directly behind built later than t and operated machin	Moore's office is in the office building nery by the turn of
	RSEY DEPARTMENT OF ENVIR CN 402, TRENTO	This small building good original condition. It was and was a printing office with hathe century. It is significant a	ng directly behind built later than than the same of the same and commerces an early commerces are west Jersey RR.	Moore's office is in the office building nery by the turn of the title building.
NATIONAL REGISTER ELIGIBILITY	IEW JERSEY DEPARTMENT OF ENVIRGENTO CN 402, TRENTO	This small building good original condition. It was and was a printing office with hathe century. It is significant a	ng directly behind built later than than the same of the same and commerces an early commerces are west Jersey RR.	Moore's office is in the office building nery by the turn of the title building.
☑ Meets NR Criteria as: ☐ Object ☐ Site ☐ Structure ☑ Part of a District	NEW JERSEY DEPARTMENT OF EN CN 402, TRI	This small building odd original condition. It was and was a printing office with hathe century. It is significant a section of the century is significant and the century. References: REFERENCES: Right of Way map for general survey Bibliography for for the century of the century of the century is small building.	ng directly behind built later than than the same of the same and commerces an early commerces are west Jersey RR.	Moore's office is in the office building nery by the turn of the title building.
Already Listed - Date Nomination Filed - Date	NEW JERSEY DEPARTMENT OF EN CN 402, TRI	This small building good original condition. It was and was a printing office with hat the century. It is significant a series of the century of the century. References: REFERENCES: Right of Way map for general survey Bibliography for for the century of the c	ng directly behind built later than the and operated machines an early commerced with the second sec	Moore's office is in the office building hery by the turn of tial building. Sanborn Atlas; See
	NEW JERSEY DEPARTMENT OF EN CN 402, TRI	This small building good original condition. It was and was a printing office with hathe century. It is significant a significant a series of the century is significant a series. REFERENCES: Right of Way map for general survey Bibliography for for series as: Deject Site Structure Already Listed - Date	ng directly behind built later than the and operated machines an early commerced with the second sec	Moore's office is in the office building hery by the turn of tial building. Sanborn Atlas; See
N JERSEY DEPARTMENT OF ENVIRONMENTAL PROTECTION WANTE TON TOWNSHIP 0112	NEW JERSEY DEPARTMENT OF EN CN 402, TRI	This small building good original condition. It was and was a printing office with hat the century. It is significant a significant a general survey Bibliography for for Mational Register Eligibility Meets NR Criteria as: Object Site Structure Already Listed - Date	ng directly behind built later than the and operated machines an early commerced with the second sec	Moore's office is in the office building hery by the turn of tial building. Sanborn Atlas; See
OFFICE OF NEW JERSEY HERITAGE SURVEY HAMILTON TOWNSHIP 0112 LISTING SURVEY FORM DATE 1/87	NEW JERSEY DEPARTMENT OF EN CN 402, TRI	This small building good original condition. It was and was a printing office with hat the century. It is significant a significant a series of the century. It is significant a general survey Bibliography for formational register eligibility Meets NR Criteria as: Object Site Structure Already Listed - Date ShPO Opinion - Date ShPO Opinion - Date Service S	ng directly behind built later than the and operated machines an early commerced or West Jersey RR and citations. Part of a District Nomination Filed - Date	Moore's office is in the office building hery by the turn of tial building. Sanborn Atlas; See

DPF-185B 5/84	РНОТО	INVENTO	
3/64	Mays Landing HD, Hamilton Townsh Atlantic County, NJ		# 009-04
	Actancie County, No	QUAD I	AYS LANDING QUAD
		1/4	MAP B
			,
		E NA	
			MAIN ST ATLANTIC AVE
			MAP C MAP
35		WEYMOUTH ROAD	
IŢĀ		RT 40	
IER			
.¥ .¥		M Salam	AP D
RSE			
v JE	ADDRESS/DESCRIPTION:	/	
PROTECTION, OFFICE OF NEW JERSEY HERITAGE SEY 08625 (609) 292 - 2028	IIU E. Main St. T	here is now a one st	tory commercial
, OFFICE OF NI (609) 292 - 2028	addition on the front of this two been entirely encased with alumin	um siding and retain	uilding. It has
ICE 292	original detail.		
)FF 09)			
S. 3			
:TIO			
TEC 086			
PRO SEY			
L PROTECTIC			
3			
nvironme Enton, new			
Z Z Z	ORIGINAL USE: Residence	CURRENT USE:	Residence
EN	CONDITION: Good	INTEGRITY:	Poor
NEW JERSEY DEPARTMENT OF EI CN 402, TRI	SIGNIFICANCE: This is shown as a	2 story store on th	ne 1906 Sanborn
₹ C 402	Atlas and as a two story dwelling	on the 1931 Sanborn	n Atlas.
CN	A photograph of 1918 shows the bu facade and an enclosed staircase		
RT	side of the porch. It appears to		
EP/	little of its original fabric.		
ı Y			
RSE	REFERENCES: The Proud American	, maps as noted, See	e general survey
v JE	Bibliography for full citations.	· ·	
NEV			
	NATIONAL REGISTER ELIGIBILITY		
	☐ Meets NR Criteria as: ☐ Object ☐ Site ☐ Structure	Part of a District	•
	<u> </u>	omination Filed — Date	
		O.E Date	
	☐ Does Not Meet NR Criteria	.V.J Dait	
	ERSEY DEPARTMENT OF ENVIRONMENTAL PROTECTION E OF NEW JERSEY HERITAGE	SURVEY HAMILTON TO	WNSHIP 0112
J			
	G SURVEY FORM	DATE1/87	

DPF-185B 5/84	PHOTO	INVENTO	RY# 0112-213 E# 009-05
	Mays Landing HD, Hamilton Townsh Atlantic County, NJ	MAP	MAYS LANDING,
	·	QUAD	QUAD RT 332
		1611	
		1/2	MAP B
	-	right,	1,75T
			MAIN ST ATEANTIC AVE
			MAPA MAPA
A GE		WEYMOUTH ROAD	
RIT		RT 40	F 40 F
E		M	AP O'N
RSE			
L PROTECTION, OFFICE OF NEW JERSEY HERITAGE RSEY 08625 (609) 292 - 2028	ADDRESS/DESCRIPTION:		7
; NE 028	Second Empire style has a concav	This two and a halm e mansard roof finis	f story house in the hed with fishscale
I, OFFICE OF NI (609) 292 - 2028	shingles. The facade is three b	ays wide and the ext	erior is now covered
FFIC) 29	with aluminum siding and T-lll. on the first floor. Chamfered p		
<u>5</u> 8	porch across the facade.		•
T101	•		
TEC 086			
L PROTECTIC			
य			
ME NEW			
VVIRONME ENTON, NEW	ORIGINAL USE: Residence	CURRENT USE:	Residence
	CONDITION: Good	INTEGRITY:	Fair
NEW JERSEY DEPARTMENT OF EN CN 402, TRI		e has undergone alte	
NT (to date from about 1870-1880. In this position on the 1870s maps,		
C	Mays Landing historian, has iden	tified as that of Cap	otain Lardner
PAR	Clark. This appears on both the story dwelling with porch across		rn Atlases as a two
Y DE	The second secon		
RSE	REFERENCES: See general surve	y Bibliography for f	ull citations.
W JE	-		
N.			
	NATIONAL REGISTER ELIGIBILITY		
	Meets NR Criteria as: Object Site Structur	e Part of a District	•
		Nomination Filed — Date	
		D.O.E Date	
	□ Does Not Meet NR Criteria		
	RSEY DEPARTMENT OF ENVIRONMENTAL PROTECTION E OF NEW JERSEY HERITAGE	SURVEY HAMILTON TO	WNSHIP 0112
		3 /0=	
I ICTINA	G SURVEY FORM	DATE1/87	}

Mays Landing HD,	Hamilton Township,
Atlantic County,	NJ .



ADDRESS/DESCRIPTION: 120 East Main. Green aluminum siding covers the exterior of this house with some Queen Anne elements. Gable pediments face the Some windows are two over two double hung sash and street and the side. some windows have the upper sash surrounded by small colored panes. facade is three bays wide and the main entrance is within a one story The first floor windows are full porch across the facade and side. length and the main entrance is a pair of double doors in the west bay. Chamfered posts connected by a stick style balustrade support the porch roof.

ORIGINAL	USE:	
CONDITION	T:	Good

Residence

CURRENT USE: INTEGRITY:

Residence Fair to good

SIGNIFICANCE:

The 1870s atlases do not show a house on this site and it seems to date from about 1890. Notes of Kenneth Scull show this to have been the residence of Captain Daniel Vaughn. Vaughn was listed in the 1880 census as a 33 year old sea captain. The house is shown as a dwelling on the 1906 Sanborn Atlas with porch like that of today.

REFERENCES: Notes of Kenneth Scull, 1880 census; See general survey Bibliography for full citations.

NATIONAL REGISTER ELIGIBILITY

Meets NR Criteria as: Object Site U	Structure Part of a District
Already Listed - Date	☐ Nomination Filed — Date
SHPO Opinion - Date	□ D.O.E Date

Does Not Meet NR Criteria

W JERSEY DEPARTMENT OF ENVIRONMENTAL PROTECTION

OFFICE OF NEW JERSEY HERITAGE

SURVEY HAMILTON TOWNSHIP 0112

LISTING SURVEY FORM

DATE __1/87

PF-185B	РНОТО	IN	/ENTORY # 0112-215
184	Mays Landing HD, Hamilton Townsh		G. FILE # 009-07
	Atlantic County, NJ	DOKA QU	
		1	MAP B
	-		MAIN ST ATLANTIC AV
GE	·	WEYM	MAP C C
L PROTECTION, OFFICE OF NEW JERSEY HERITAGE JERSEY 08625 (609) 292 - 2028		RTAL	
JER			¥ .
E OF NEW 2 - 2028	ADDRESS/DESCRIPTION: 200 East Main St. with flared eaves. It has a ceme	This one story ent block founda	house has a gable roof tion.
, OFFIC (609) 29			
SCT10N 8625 (
PROTE			
VIRONN NTON, N	ORIGINAL USE: Residence CONDITION: Fair	CURRENT US	
EN EN	SIGNIFICANCE:		this site is the
TMENT OF CN 402, 1	A one story dwelling 1931 Sanborn atlas, but this may		on this site in the ling.
/ DEPAR			
NEW JERSEY DEPARTMENT OF ENVIRONME CN 402, TRENTON, NEW	REFERENCES: See general survey	y Bibliography f	or full citations.
_	NATIONAL REGISTER ELIGIBILITY		
	☐ Meets NR Criteria as: ☐ Object ☐ Site ☐ Structure	Part of a District	•
	• •	Nomination Filed - Date	····
		D.O.E Date	
	☑ Does Not Meet NR Criteria		
	RSEY DEPARTMENT OF ENVIRONMENTAL PROTECTION OF NEW JERSEY HERITAGE	SURVEY HAMILTO	N TOWNSHIP 0112
LISTING	G SURVEY FORM	DATE1/87	
		<i>2011 </i>	~

OPF-185B	РНОТО	INVENTO	ORY # 0112-216 E # 009-09
	Mays Landing HD, Hamilton Townshi Atlantic County, NJ		MAYS LANDING
	•	QUAD	QUAD RT 332
		14	MAP B
		1	18 T ST W B
		140	
			MAIN ST ATLANTIC AV
AGE		WEYMOUTH ROAD	
L PROTECTION, OFFICE OF NEW JERSEY HERITAGE RSEY 08625 (609) 292 - 2028		RT 40	Jan Ao
Y HE			MP'D'
ERSE			
EW J	ADDRESS/DESCRIPTION: 202 East Main St. A	hip roof with hip	roofed dormer tops
OF NE - 2028	this two and a half story four squ from the 1920s. The facade is thre	are style house wh	ich probably dates
ICE C	in the central bay. The windows a	re one over one do	uble hung sash.
i, OFFICE (609) 292	There was originally a porch acros now covers the exterior.	s the facade. Whi	te aluminum siding
S ON.	·		
L PROTECTIC			
PROJ			
<u> </u>			
AE NE¥			
AVIRONME ENTON, NEW	ORIGINAL USE: Residence	CURRENT USE:	Residence
F ENVI	CONDITION: Good SIGNIFICANCE:	INTEGRITY:	Fair
NEW JERSEY DEPARTMENT OF EN CN 402, TRE	This house appears story dwelling with a porch across		
MENT OF CN 402,	scory awerring with a porch across	che front and par	c or the case state.
IRTM (
DEP/	•		
SEY	REFERENCES: See general survey	Ribliography for f	ull ditations
JER	REFERENCES: See general survey	bibliography for f	uli citations.
NEW			
	NATIONAL REGISTER ELIGIBILITY		
	☑ Meets NR Criteria as: ☐ Object ☐ Site ☐ Structure	Part of a District	•
	Already Listed - Date No		
		O.E Date	
	Does Not Meet NR Criteria		· · · · · · · · · · · · · · · · · · ·
	RSEY DEPARTMENT OF ENVIRONMENTAL PROTECTION OF NEW JERSEY HERITAGE	SURVEY HAMILTON TO	OWNSHIP 0112
LISTING	G SURVEY FORM	DATE	
		· 	

DPF-185B 5/84	PHOTO Mays Landing HD, Hamilton Townshi		
	Atlantic County, NJ	DORDTHY! MAY	LANDING
		14	RT 352
			MAP B
		LA A	No.
			MAIN ST ATLANTIC AVE
rage		WEYMOUTH ROAD	The second second
HERL		RT 40 MAP	
L PROTECTION, OFFICE OF NEW JERSEY HERITAGE RSEY 08625 (609) 292 - 2028			
W JEI	ADDRESS/DESCRIPTION: Fast Main St. Block	749, lot 8. Today	Birch's
OF NE 2028	Communications occupies this one which is one story high with a part	story cement block com	mmercial building
I, OFFICE OF NI (609) 292 - 2028	vehicle entrances and a show windo	ow.	
N, O, (609)			
ECTIC 8625			
L PROTECTIC			
ä			
VIRONME NTON, NEW			
VIRC	ORIGINAL USE: Garage CONDITION: Good	CURRENT USE: INTEGRITY:	Commercial Good
NEW JERSEY DEPARTMENT OF ENVIRONME CN 402, TRENTON, NEV		garage with gas pump	s on the 1931
AENT CN 40	Sanborn Atlas.		
PART			
Y DE			
ERSE	REFERENCES: See general survey	Bibliography for ful	l citations.
NEW			
	NATIONAL REGISTER ELIGIBILITY		
	☑ Meets NR Criteria as: ☐ Object ☐ Site ☐ Structure		•
		omination Filed — Date O.E. — Date	
	☐ SHPO Opinion — Date ☐ D. ☐ Does Not Meet NR Criteria	U.E Date	
 <i>N</i> JE	RSEY DEPARTMENT OF ENVIRONMENTAL PROTECTION		
	OF NEW JERSEY HERITAGE	SURVEY HAMILTON TOWN	ISHIP 0112
I ICTINI	C CUDITEV FARM	DATE 1/87	

PF-185B /84	PHOTO Mays Landing HD, Hamilton Townshi	P, INVENTO	RY # 0112-218 E # 009-10
	Atlantic County, NJ	DOROTHY;	MAYS LANDING,
		QUAD	QUAD RT 352
		1/4 kg	MAP B
		1	13.77.51
		7	TANK ST
		1	MAIN ST ATLANTIC AV
AGE		ROND	
IERTI		RT 40	TO SEE AS
ЕУН			NP D
JERS		N. A.	
NEW	ADDRESS/DESCRIPTION: 222 East Main St. building with hip roof. The facat	This is a one story	y rectngular
L PROTECTION, OFFICE OF NEW JERSEY HERITAGE RSEY 08625 (609) 292 - 2028	six over one and white wooden clar	pboards cover the ex	xterior.
I, OFFICE (609) 292			
2 8			
CT10			
L PROTECTION LERSEY 08625			
L PI ERSE			
NO. N. N.	ORIGINAL USE: Store	CURRENT USE:	Residence
NVIR	CONDITION: Good	INTEGRITY:	Good
NEW JERSEY DEPARTMENT OF ENVIRONME CN 402, TRENTON, NEW	SIGNIFICANCE: This is shown as a	one story store on	the 1931 Sanborn
ENT N 40	Atlas. It probably dates from jus made into a dwelling.	st prior to that day	te, and has been
RTM			
DEPA	•		
SEY	REFERENCES: See general survey	Bibliography for fu	ill ditations
v Jer	REPERENCES.	bibliography for it	all citations.
NEV			
****	NATIONAL REGISTER ELIGIBILITY		
	Meets NR Criteria as: □ Object □ Site □ Structure		•
	_	omination Filed — Date O.E. — Date	
the day wearings	Does Not Meet NR Criteria	O.D Detc	
	RSEY DEPARTMENT OF ENVIRONMENTAL PROTECTION	SURVEY HAMILTON TO	OWNSHIP 0112
	OF NEW JERSEY HERITAGE	DATE	
LISTIN	G SURVEY FORM	DATE	

DPF-185B 5/84

DPF-1858 5/84	PHOTO Mays Landing HD, Hamilton Township	INVENTOR NEG. FILE	RY # 0112-219 # 009-11
	Atlantic County, NJ	MAP DOROTHY! M	AYS LANDING ,
	·	None	QUAD RT 352
	· ·	1 / Fr	MAP B
		Sily 1	
		1	MAIN AT ATEANTIC AVE
Ē		WEYMOUTH	MAPA MAPA
ITAG	_	ROAD RT 40	
/ HER			AP 0" N
L PROTECTION, OFFICE OF NEW JERSEY HERITAGE RSEY 08625 (609) 292 - 2028		To the state of th	
ew je	ADDRESS/DESCRIPTION: 9 Park, A gable roo	of with its end fac	ing the street tops
JF NE 2028	this two and a half story cottage. exterior and the windows are two or	White wooden clap	boards cover the
TCE (frames which have molded lintels.	A small Gothic win	dow is in the gable
I, OFFICE OF NI (609) 292 - 2028	pediment. A one story porch with posts with stick brackets crosses	shed roor supported the facade.	by chamiered
T10N			
OTEC Y 086			
L PR			
VIRONME L PROTECTIC NTON, NEW 1 ERSEY 08625			
ONW.	ORIGINAL USE: Residence	CURRENT USE:	Residence
NVIR ENTC	CONDITION: Good	INTEGRITY:	Excellent
dent of en CN 402, trei	SIGNIFICANCE: This good example of	f a two story stick	style cottage
ENT N 40	stands next to the Methodist parson was built near the turn of the cent	tury and is shown i	n its present size
ARTM C	with a porch on the 1906 Sanborn Ar Place was called Grove Street.	tlas. On that map	the present Park
DEP.			
RSEY	REFERENCES:		
NEW JERSEY DEPARTMENT OF ENVIRONME CN 402, TRENTON, NE	See general survey	Bibliography for fu	ll citations.
Ä	NATIONAL REGISTER ELIGIBILITY		
	Meets NR Criteria as: □ Object □ Site □ Structure	M Barris of a Printwice	
	Already Listed — Date Non		
		.E Date	
1	☐ Does Not Meet NR Criteria		
	RSEY DEPARTMENT OF ENVIRONMENTAL PROTECTION OF NEW JERSEY HERITAGE	SURVEY HAMILTON TO	WNSHIP 0112
LICTING	G SURVEY FORM	DATE1/87	

DPF-1858 5/84	PHOTO Mays Landing HD, Hamilton Townshi	P, INVENT	ORY # 0112-220 LE # 009-12	
	Atlantic County, NJ	MAP		
		QUAD	CAUD	
		14	RT 332	
		1 To	MAP B	
		1/4	1251	
		\ \alpha_{\text{q}}	RT RT	
		·	MAIN ATLANTIC AVE	
9		WEYMOUTH ROAD	MAP'S MAP	
TAC				
ER	•	RT 40	E A	
EY F			MAP D	
RSI				
¥ JE	ADDRESS/DESCRIPTION:			
L PROTECTION, OFFICE OF NEW JERSEY HERITAGE RSEY 08625 (609) 292 - 2028	parallel to the street tops this	ch gable root wit. Tectangular house	n its ridge line With a three bay wid	
I, OFFICE OF NI (609) 292 - 2028	facade. The roof is of raised sea	am tin and two into	erior end chimneys	
FIC:	project through the ridgeline. So The windows are two over two doub	mall brackets trim	the roof cornice.	
9 6	in the central bay. At an earlies	date there was a	smaller porch acros	
NOI S	the facade, but today a porch with doric columns crosses the full fac	n a hip roof suppor	rted on heavy plain	
ECT 3862	exterior. This house appears to o	date from the third	d quarter of the	
ROT SY (nineteenth century.			
L PI				
*				
AE SE				
VIRONME L PROTECTIC NTON, NEW JERSEY 08625	ORIGINAL USE: Residence	CURRENT USE:	Residence	
S S S S S S S S S S S S S S S S S S S	CONDITION: Good SIGNIFICANCE:	INTEGRITY:	Good	
OF E	Park Place, or Grov	ve Street, as it wa	as originally	
N 1	called, did not exist when this house was built. The Methodist parsonage stood in an open area, part of which later became the park			
TW C	beside the court house buildings.	The street on whi	ich it stands was	
PAR	not created until the park was devo	reloped. According	g to a brief history	
DE	mentioned in the trustees minutes	of July 30, 1872	as being under	
SEY	construction. (see cont. sheet)		-	
<u> </u>	DEFEDENCES. Mothodist shursh hi			
JE	REFERENCES: Methodist church hi general survey Bibliography for fu	story, maps, see ill citations.	narrative and	
VEW JE	REFERENCES: Methodist church hi general survey Bibliography for fu	story, maps, see in the second	narrative and	
NEW JERSEY DEPARTMENT OF EN CN 402, TRE	REFERENCES: Methodist church hi general survey Bibliography for fu	story, maps, see in the second	narrative and	
NEW JE	general survey Bibliography for fu	ill citations.	narrative and	
NEW JE	general survey Bibliography for functional REGISTER ELIGIBILITY Meets NR Criteria as: Object Site Structure	Part of a District		
NEW JE	general survey Bibliography for functional REGISTER ELIGIBILITY Meets NR Criteria as: Object Site Structure Already Listed - Date No	Part of a District		
NEW JE	general survey Bibliography for functional REGISTER ELIGIBILITY Meets NR Criteria as: Object Site Structure Already Listed - Date No	Ill citations. ☑ Part of a District mination Filed — Date		
	general survey Bibliography for fu	Part of a District mination Filed - Date D.E Date		
, JE	general survey Bibliography for fu NATIONAL REGISTER ELIGIBILITY Meets NR Criteria as: □ Object □ Site □ Structure □ Already Listed - Date □ □ No □ SHPO Opinion - Date □ □ D. □ Does Not Meet NR Criteria	Ill citations. ☑ Part of a District mination Filed — Date		

Mays Landing HD, Hamilton Township, Atlantic County, NJ

Significance for 220 Continued: According to the trustees minutes it was completed in 1874 at a cost of \$2195. The 1870 census lists John Hutchinson as the Methodist minister at that time, and presumably he was the first occupant of the house. This shows as a two story dwelling with small porch on the 1906 Sanborn Atlas and it has the present porch on the 1931 Sanborn Atlas.

PF-1858	РНОТО		INVENTORY		
/84	Mays Landing HD, Hamilton Town Atlantic County, NJ	ship,	NEG. FILE #	009-14	
	meranere country, No	C	MAP WROTHY I MAYS	LANDING LUAD	
				1	332
			14	8/8/	P.B.
			The North	IN ST E	FB
			ELA .	1. 1. 1. 1. 1. 1. 1. 1. 1. 1. 1. 1. 1. 1	
			PE		RI
			1	MAINST	TLANTIC AVE
tes			EYMOUTH	MAPE"	MAP?
V GI			ROAD		
RIT		E	740	10	\$
H			MAP	I)	A A
SEY				8	X ï
ERS					
L PROTECTION, OFFICE OF NEW JERSEY HERITAGE RSEY 08625 (609) 292 - 2028	ADDRESS/DESCRIPTION:	t A him woof	سنما ما خود	was 6 a 3 a	
% NE	20 West Second S tops this bungaloid cottage. Li				
90 S	exterior and there is an open p	orch with plain	Doric co	lumns at th	e
11CE	northwest corner.	_			
99					
S. S.					
TIC					
98 E					
EY					
L PROTECTION LERSEY 08625					
\$					
N K					
ENVIRONME RENTON, NEW	ORIGINAL USE: Residence	CURRENT		Residence	
<u> </u>	CONDITION: Excellent	INTEGRI	TY:	Fair	
E R	SIGNIFICANCE:	one shows desail		- 1021 Camb	
NEW JERSEY DEPARTMENT OF EI CN 402, TR	This shows as a Atlas and is one of many typica	one story dwell bungaloid cot	ing on th	ie 1931 Sand the survev	orn area.
EN-	notes and to one of many express	a bangarora coc	cages in	one burvey	arca.
TI C					
PAR		,			
DE					
EY					
ER	REFERENCESeneral survey Bibliography	for full citat	ions.		
Ž					
	NATIONAL REGISTER ELIGIBILITY				
	☑ Meets NR Criteria as: ☐ Object ☐ Site ☐ Struc	eture	•	•	
		Nomination Filed — Date			
		D.O.E Date			
, ,	☐ Does Not Meet NR Criteria				
	RSEY DEPARTMENT OF ENVIRONMENTAL PROTECTION	SURVEY HAMI	T.TON TOWN	SHTP 0112	
OFFICE	OF NEW JERSEY HERITAGE	SURVEY THAMI	TION TOWN	OHIE VIIA	
LISTIN	G SURVEY FORM	DATE1/87			

DATE -1/87

LISTING SURVEY FORM

•

ORIGINAL USE:

CONDITION:

OFFICE OF NEW JERSEY HERITAGE

LISTING SURVEY FORM

Residence

Good

РНОТО			INVENTORY #	0112-224
Mays Landing HD, Atlantic County,	Hamilton Tow NJ	nship,	MAP DOROTHY MAYS LANDI QUAD QUAD	NG
			MEYMOUTH THE	MAP B' ATLANTIC AVE MAP'S ATLANTIC AVE MAP'A
•			MAP D	SS-SS-SS-SS-SS-SS-SS-SS-SS-SS-SS-SS-SS-
ADDRESS/DESCRIPTION:	1 Cocond Ct	Mhia tua and a	half stares	obbono bon
gable roof with i edges. The facad double hung sash Gothic window is	ts end facing le is two bays with wood fra	wide and most ames which have	exposed rafter windows are t molded lintel	ends trim the wo over two s. A small

CURRENT USE: INTEGRITY:

SURVEY HAMILTON TOWNSHIP 0112

DATE __1/87

Residence

Good

SIGNIFICANCE:		
stick style	This house, a typical two story cottage with Gothic and elements, probably dates from the 1890s. This is the house that is shown on the 1908 map on which this	ì
	econd Street is Willow Lane. It is shown as a two story h porch across the facade, like today, on the 1906 and 193	}]
REFERENCES:	See general survey Bibliography for full citations.	
NATIONAL REGISTER	IGIBILITY	
,	IGIBILITY ☐ Object: ☐ Site ☐ Structure ☑ Part of a District	
✓ Meets NR Criteria as:		
Meets NR Criteria as: ☐ Already Listed — Date	Object Site Structure Part of a District	

DPF-185B 5/84	PHOTO Mays Landing HD, Hamilton Townshi Atlantic County, NJ	NEG. FILE	# 0112-228 # 009-20
		LAKE LEWAD	RT 352 MAP 'B'
RITAGE		WEYMOUTH ROAD RT 40	MAPE MAPA
EW JERSEY HE	ADDRESS/DESCRIPTION: 319 Second St. Thi	Series .	ory house is
, OFFICE OF NE (609) 292 - 2028	covered with asphalt siding. The entrance is within a now enclosed line of the gable roof is parallel	facade is two bays sun porch on the fa	wide and the main
L PROTECTION, OFFICE OF NEW JERSEY HERITAGE JERSEY 08625 (609) 292 - 2028			
VIRONME NTON, NEW	ORIGINAL USE: Residence CONDITION: Good	CURRENT USE: INTEGRITY:	Residence Poor
NEW JERSEY DEPARTMENT OF EN CN 402, TRE	SIGNIFICANCE: This house was at o an open porch across the front as atlases and maps. It appears to d of many houses in this residential	shown on the 1906, ate from about 1890	1908, and 1931
IEW JERSEY D	REFERENCES: See general survey	Bibliography for fu	ll citations.
Z	NATIONAL REGISTER ELIGIBILITY		
	☑ Meets NR Criteria as: ☐ Object ☐ Site ☐ Structure		
	□ Already Listed - Date □ Non □ SHPO Opinion - Date □ D.0	nination Filed — Date D.E. — Date	
	☐ Does Not Meet NR Criteria		
	RSEY DEPARTMENT OF ENVIRONMENTAL PROTECTION OF NEW JERSEY HERITAGE	SURVEY HAMILTON TOW	WNSHIP 0112
	G SURVEY FORM	DATE	

N JERSEY DEPARTMENT OF ENVIRONMENTAL PROTECTION OFFICE OF NEW JERSEY HERITAGE

SURVEY HAMILTON TOWNSHIP 0112

SHPO Opinion - Date __

Does Not Meet NR Criteria

DATE $_{1/87}$

☐ D.O.E. - Date____

PF-185B /84	РНОТО	INVENTO	
/ 04	Mays Landing HD, Hamilton Townsh Atlantic County, NJ	MAP	# 009-22 & 25
		QUAD	QUAD RT 932
		1/4/2	MAP B
		16	131 57 8
	-	Ty A	
			MAIN ST ATLANTIC AVE
35		WEYMOUTH ROAD	MAP C MAP
ITAC		RT40	10 3
HER			WP-D
L PROTECTION, OFFICE OF NEW JERSEY HERITAGE RSEY 08625 (609) 292 · 2028			
/ JER	ADDRESS/DESCRIPTION:		\$
NEW 28	311 Second St. Th	ne gable roof of thi	
3 OF NE	house has its ridgeline parallel the exterior and the windows are	two over two double	hung sash. This
I, OFFICE (609) 292	house is in excellent original contral bay of the facade. Chamí		
7, OF	the shed roof of the one story po		
F10N			
rec 086,			
PRO SEY			
L PROTECTIC			
\$			
IVIRONME ENTON, NEW	ORIGINAL USE: Residence	CURRENT USE:	Residence
VIR	CONDITION: Fair	INTEGRITY:	Excellent
F EN	SIGNIFICANCE: Probably several h	· nouses in this resid	ential district
VT 0 402,	originally looked like this one w	which retains its st	ick style trim and
CN	wood siding and two over two wind condition and is a good example of		
PART	near the turn of the century and on the 1906 and 1931 atlases.		
DE	on the 1906 and 1931 attases.		
SEY	REFERENCES: maps as noted. See	e general survey Bib	liography for full
NEW JERSEY DEPARTMENT OF ENVIRONME CN 402, TRENTON, NE	citations.	general survey bib	riography for full
NE			
	NATIONAL REGISTER ELIGIBILITY		
	Meets NR Criteria as: Object Site Structure	Part of a District	•
	☐ Already Listed — Date ☐ N	Nomination Filed — Date	
	SHPO Opinion - Date).O.E Date	
	☐ Does Not Meet NR Criteria		
N JE	RSEY DEPARTMENT OF ENVIRONMENTAL PROTECTION		• •
	OF NEW JERSEY HERITAGE	SURVEY HAMILTON TO	WNSHIP 0112

DPF-185B 5/84

DPF-1858 5/84	РНОТО	INVENTOR'	y # 0112-232 ≠ 009-24
	Mays Landing HD, Hamilton Townshi Atlantic County, NJ	P, MAPHY MA	/5 LANDING ,
		duno 1	QUAD RT 352
		1 to	MAP B'
İ		Tr. Land	
		-	MAIN ST ATLANTIC AVE
GE		WEYMOUTH ROAD	MAPA MAPA
PROTECTION, OFFICE OF NEW JERSEY HERITAGE SEY 08625 (609) 292 - 2028	-	RT 40	
ЕУ НЕ		MA	N September 1
JERSI		A STATE OF THE STA	
NEW 28		low asbestos siding open coof is a gable with i	
E OF	parallel to the street and it has The facade is only one bay wide as	a large cross gable	facing the street.
, OFFICE OF NI (609) 292 - 2028	Sawn trim fills the gable pediment	s. Heavy turned pos	sts support the hip
ON, C 5 (60	roof of the porch that crosses the the windows appear to be replacement		the side. Most of
L PROTECTIC	·		
PRO			
- ₹			
VIRONME NTON, NEW	- 11	CURRENCE MCE.	
	ORIGINAL USE: Residence CONDITION: Good -	CURRENT USE: INTEGRITY:	Residence Fair
AENT OF ENC CN 402, TREI		lling appears on both	
ENT CN 40	1931 Sanborn Atlases with a porch It retains its porch trim, lacy ba	argeboard, and Gothic	window, all
ARTIV	elements to add to the nineteenth area.	century character of	this residential
NEW JERSEY DEPARTMENT OF EN CN 402, TRE			
ERSE	REFERENCES: See general survey	Bibliography for ful	l citations.
JEW J			
2	NATIONAL REGISTER ELIGIBILITY		
	☑ Meets NR Criteria as: ☐ Object ☐ Site ☐ Structure	☑ Part of a District	
		omination Filed — Date	
	☐ SHPO Opinion — Date ☐ D. ☐ Does Not Meet NR Criteria	O.E Date	-
	RSEY DEPARTMENT OF ENVIRONMENTAL PROTECTION	SURVEY HAMILTON TOW	NSHIP 0112
OFFICE	E OF NEW JERSEY HERITAGE	SURVEI	
i suma .	G SURVEY FORM	DATE	

DPF-185B 5/84	PHOTO Mays Landing HD, Hamilt		NVENTORY # 0112-233 IEG. FILE # 010-01
	Atlantic County, NJ	od	IAP ROTHY! MAYS LANDING,
	•		RVAD QUAD RT 332
			MAP B
		_	Fig. 198
			MAIN ST ATLANTIC AVE
g		WE	MAP C MAP
L PROTECTION, OFFICE OF NEW JERSEY HERITAGE RSEY 08625 (609) 292 - 2028		RT	
ЕУ НЕ		·	MAP O
IERSI			
VEW J	ADDRESS/DESCRIPTION: North s	ide of Second Street, Bl	ock 757, Lot 8. This on
: OF 1	the street. The eaves s	lope out gradually from	ts ridgeline parallel to either side of the gable
I, OFFICE OF NI (609) 292 - 2028	and are trimmed with exe exterior and the side f	posed rafter ends. Whit acing the street is thre	e wood shingles cover the bays wide.
N, O, (609)			-
CT10 3625	•		
ROTE SY 08			
L PI ÆRSF			
JE			
JE	ORIGINAL USE: Residence		
VIRONME NTON, NEW JE	CONDITION: Good	CURRENT INTEGRIT	
VIRONME NTON, NEW JE	CONDITION: Good SIGNIFICANCE: There are two	INTEGRIT , two story houses on th	Y: Good is site here on both the
VIRONME NTON, NEW JE	CONDITION: Good SIGNIFICANCE: There are two 1906 and 1931 Sanborn Adhad belonged to the Hand	INTEGRIT two story houses on the clases. Those houses we thorn estate and was div	Y: Good is site here on both the re built on land which ided into building lots
VIRONME NTON, NEW JE	CONDITION: Good SIGNIFICANCE: There are two 1906 and 1931 Sanborn Adhad belonged to the Hand	INTEGRIT , two story houses on th clases. Those houses we thorn estate and was div ouse was built after 193	Y: Good is site here on both the re built on land which ided into building lots
VIRONME NTON, NEW JE	CONDITION: Good SIGNIFICANCE: There are two 1906 and 1931 Sanborn Athad belonged to the Handin 1894. The present he	INTEGRIT , two story houses on th clases. Those houses we thorn estate and was div ouse was built after 193	Y: Good is site here on both the re built on land which ided into building lots
VIRONME NTON, NEW JE	CONDITION: Good SIGNIFICANCE: There are two 1906 and 1931 Sanborn Athad belonged to the Handin 1894. The present he houses are no longer state. REFERENCES: 1894 map	INTEGRIT , two story houses on the clases. Those houses we chorn estate and was divouse was built after 193 anding. of building lots at Sec	is site here on both the re built on land which ided into building lots l, and the earlier
VIRONME NTON, NEW JE	CONDITION: Good SIGNIFICANCE: There are two 1906 and 1931 Sanborn Athad belonged to the Handin 1894. The present he houses are no longer state. REFERENCES: 1894 map	INTEGRIT , two story houses on th clases. Those houses we thorn estate and was div buse was built after 193 anding.	is site here on both the re built on land which ided into building lots l, and the earlier
JE	CONDITION: Good SIGNIFICANCE: There are two 1906 and 1931 Sanborn Athad belonged to the Handin 1894. The present he houses are no longer state. REFERENCES: 1894 map	INTEGRIT , two story houses on the clases. Those houses we chorn estate and was divouse was built after 193 anding. of building lots at Sec	is site here on both the re built on land which ided into building lots l, and the earlier
VIRONME NTON, NEW JE	CONDITION: Good SIGNIFICANCE: There are two 1906 and 1931 Sanborn As had belonged to the Hand in 1894. The present he houses are no longer state of the state of	INTEGRIT , two story houses on the clases. Those houses we shorn estate and was divouse was built after 193 anding. of building lots at Secal survey Bibliography f	is site here on both the re built on land which ided into building lots l, and the earlier ond and Hanthorn or full citations.
VIRONME NTON, NEW JE	CONDITION: Good SIGNIFICANCE: There are two 1906 and 1931 Sanborn As had belonged to the Hand in 1894. The present he houses are no longer statement of the st	INTEGRIT two story houses on the clases. Those houses we shorn estate and was dividuse was built after 193 anding. of building lots at Secal survey Bibliography f	is site here on both the re built on land which ided into building lots l, and the earlier ond and Hanthorn or full citations.
VIRONME NTON, NEW JE	CONDITION: Good SIGNIFICANCE: There are two 1906 and 1931 Sanborn As had belonged to the Hand in 1894. The present he houses are no longer stated. REFERENCES: 1894 map Streets. See general NATIONAL REGISTER ELIGIBILITY Meets NR Criteria as: Object Site Already Listed — Date	INTEGRIT two story houses on the lases. Those houses we shorn estate and was divouse was built after 193 anding. of building lots at Secal survey Bibliography for a Structure Part of a District Normination Filed - Date	is site here on both the re built on land which ided into building lots l, and the earlier ond and Hanthorn or full citations.
VIRONME NTON, NEW JE	CONDITION: Good SIGNIFICANCE: There are two 1906 and 1931 Sanborn As had belonged to the Hand in 1894. The present he houses are no longer stated as: 1894 map Streets. See general NATIONAL REGISTER ELIGIBILITY Meets NR Criteria as: Object Site Already Listed - Date	INTEGRIT two story houses on the lases. Those houses we shorn estate and was divouse was built after 193 anding. of building lots at Secal survey Bibliography for a Structure Part of a District Normination Filed - Date	is site here on both the re built on land which ided into building lots l, and the earlier ond and Hanthorn or full citations.
NEW JERSEY DEPARTMENT OF ENVIRONME CN 402, TRENTON, NEW JE EL CN 402, TRENTON, NEW JE EL EL EL EL EL EL EL EL EL	CONDITION: Good SIGNIFICANCE: There are two 1906 and 1931 Sanborn As had belonged to the Hand in 1894. The present he houses are no longer stated. REFERENCES: 1894 map Streets. See general NATIONAL REGISTER ELIGIBILITY Meets NR Criteria as: Object Site Already Listed — Date	INTEGRIT Two story houses on the clases. Those houses we shorn estate and was dividual was built after 193 anding. of building lots at Secal survey Bibliography for Structure Part of a District Normination Filed - Date D.O.E Date	is site here on both the re built on land which ided into building lots l, and the earlier ond and Hanthorn or full citations.

ADDRESS/DESCRIPTION: 15 W. 2nd Street. This is presently the building inspector's office for the Township of Hamilton. This public building is two and a half stories high and has a gable roof with its end facing the street. The facade is three bays wide and the main entrance is in the central bay beneath a plain gable roofed hood. All the windows are two over two double hung wooden sash. The first floor windows are set in pairs on either side of the entrance. On the second floor there is triple window in the central bay with a single window on either side. Two small Gothic windows surrounded by square shingles fill the pediments. White wooden clapboards cover the exterior of the first two floors. ORIGINAL USE: Fire Dept CURRENT USE: Public CONDITION: Good SIGNIFICANCE: This was originally the headquarters of the Hope Fire Company which formed in 1895. The 1906 Sanborn Atlas shows this as the fire department on the first floor and a school on the second floor. The 1931 Sanborn Atlas shows it as the American Legion Hall. I thas continually served as a public building and is in good original condition despite some alterations. It is a significant building in the history of Mays Landing. REFERENCES: Atlases as noted; See general survey Bibliography for full citations. NATIONAL REGISTER ELIGIBILITY DEMets NR Criteria as: Object Size Structure Deart of a Destrict Older Not Meet NR Criteria Contract of the Not Kenteria Contraction of the Not Kenteria Contraction of the Not Kenteria Contraction of the Not Kenteria Contraction of Contract	58	PHOTO		INVENTORY		234
ADDRESS/DESCRIPTION: 15 W. 2nd Street. This is presently the building inspector's office for the Township of Hamilton. This public building is two and a half stories high and has a gable roof with its end facing the street. The facade is three bays wide and the main entrance is in the central bay beneath a plain gable roofed hood. All the windows are two over two double hung wooden sash. The first floor windows are set in pairs on either side of the entrance. On the second floor there is triple window in the central bay with a single window on either side. Two small Gothic windows surrounded by square shingles fill the pediments. White wooden clapboards cover the exterior of the first two floors. ORIGINAL USE: Fire Dept CURRENT USE: Public CONDITION: Good SIGNIFICANCE: This was originally the headquarters of the Hope Fire Company which formed in 1895. The 1906 Sanborn Atlas shows this as the fire department on the first floor and a school on the second floor. The 1931 Sanborn Atlas shows it as the American Legion Hall. It has continually served as a public building and is in good original condition despite some alterations. It is a significant building in the history of Mays Landing. REFERENCES: Atlases as noted; See general survey Bibliography for full citations. NATIONAL REGISTER ELIGIBILITY Meters NR Criteria st: Object Site Structure Part of a District Oldrady Listed - Date Show Opinion - Date Opinion - Date	Å	Mays Landing HD, Hamilton Townsh	ip,			
inspector's office for the Township of Hamilton. This public building is two and a half stories high and has a gable roof with its end facing the street. The facade is three bays wide and the main entrance is in the central bay beneath a plain gable roofed hood. All the windows are two over two double hung wooden sash. The first floor windows are set in pairs on either side of the entrance. On the second floor there is triple window in the central bay with a single window on either side. Two small Gothic windows surrounded by square shingles fill the pediments. White wooden clapboards cover the exterior of the first two floors. ORIGINAL USE: Fire Dept CURRENT USE: Public CONDITION: Good INTEGRITY: Good SIGNIFICANCE: This was originally the headquarters of the Hope Fire Company which formed in 1895. The 1906 Sanborn Atlas shows this as the fire department on the first floor and a school on the second floor. The 1931 Sanborn Atlas shows it as the American Legion Hall. It has continually served as a public building and is in good original condition despite some alterations. It is a significant building in the history of Mays Landing. REFERENCES: Atlases as noted; See general survey Bibliography for full citations. NATIONAL REGISTER ELIGIBILITY Description of Date Structure Depart of a District Already Listed - Date Structure Departs of Dock - Date Once Date		Attairere Country, No		WEYMOUTH ROAD	MAN 37	MAP "B"
inspector's office for the Township of Hamilton. This public building is two and a half stories high and has a gable roof with its end facing the street. The facade is three bays wide and the main entrance is in the central bay beneath a plain gable roofed hood. All the windows are two over two double hung wooden sash. The first floor windows are set in pairs on either side of the entrance. On the second floor there is triple window in the central bay with a single window on either side. Two small Gothic windows surrounded by square shingles fill the pediments. White wooden clapboards cover the exterior of the first two floors. ORIGINAL USE: Fire Dept CURRENT USE: Public CONDITION: Good INTEGRITY: Good SIGNIFICANCE: This was originally the headquarters of the Hope Fire Company which formed in 1895. The 1906 Sanborn Atlas shows this as the fire department on the first floor and a school on the second floor. The 1931 Sanborn Atlas shows it as the American Legion Hall. It has continually served as a public building and is in good original condition despite some alterations. It is a significant building in the history of Mays Landing. REFERENCES: Atlases as noted; See general survey Bibliography for full citations. NATIONAL REGISTER ELIGIBILITY Description of Date Structure Depart of a District Already Listed - Date Structure Departs of Dock - Date Once Date						*
CONDITION: Good INTEGRITY: Good SIGNIFICANCE: This was originally the headquarters of the Hope Fire Company which formed in 1895. The 1906 Sanborn Atlas shows this as the fire department on the first floor and a school on the second floor. The 1931 Sanborn Atlas shows it as the American Legion Hall. It has continually served as a public building and is in good original condition despite some alterations. It is a significant building in the history of Mays Landing. REFERENCES: Atlases as noted; See general survey Bibliography for full citations. NATIONAL REGISTER ELIGIBILITY Meets NR Criteria as: Object Site Structure Part of a District Already Listed - Date Normination Filed - Date SHPO Opinion - Date D.O.E Date		inspector's office for the Townsh is two and a half stories high an the street. The facade is three the central bay beneath a plain g two over two double hung wooden s in pairs on either side of the en triple window in the central bay Two small Gothic windows surround pediments. White wooden clapboar	ip of Hamiltod has a gable bays wide and able roofed ash. The fitrance. On with a single ed by square	on. This e roof with the main hood. All rst floor the second window of shingles	public b th its en n entranc l the win windows d floor t on either fill the	uilding d facing e is in dows are are set here is a
This was originally the headquarters of the Hope Fire Company which formed in 1895. The 1906 Sanborn Atlas shows this as the fire department on the first floor and a school on the second floor. The 1931 Sanborn Atlas shows it as the American Legion Hall. It has continually served as a public building and is in good original condition despite some alterations. It is a significant building in the history of Mays Landing. REFERENCES: Atlases as noted; See general survey Bibliography for full citations. NATIONAL REGISTER ELIGIBILITY Meets NR Criteria as: Object Site Structure Part of a District Already Listed - Date Normination Filed - Date SHPO Opinion - Date D.O.E Date						
NATIONAL REGISTER ELIGIBILITY Meets NR Criteria as: Object Site Structure Part of a District Already Listed - Date Nomination Filed - Date SHPO Opinion - Date D.O.E Date		This was originally the which formed in 1895. The 1906 Sa department on the first floor and 1931 Sanborn Atlas shows it as the continually served as a public bu condition despite some alteration the history of Mays Landing.	nborn Atlas a school on e American Le ilding and is s. It is a	shows this the secon egion Hall s in good significan	s as the nd floor. l. It h original nt buildi	fire The as ng in
Meets NR Criteria as: Object Site Structure Part of a District Already Listed - Date Nomination Filed - Date SHPO Opinion - Date D.O.E Date		for full citations.	see general	survey Bi	ollograpn	Y
□ Already Listed − Date □ Nomination Filed − Date □ SHPO Opinion − Date □ D.O.E. − Date		NATIONAL REGISTER ELIGIBILITY				· · · · · · · · · · · · · · · · · · ·
□ Already Listed - Date □ Nomination Filed - Date □ SHPO Opinion - Date □ D.O.E Date		Meets NR Criteria as: Ohiact Sita Structure	2 Part of a Distric	ıt	•	
SHPO Opinion - Date D.O.E Date	11	- · · · · · · · · · · · · · · · · · · ·				
	- 11					
	Ħ	_				
	CE C	OF NEW JERSEY HERITAGE	SURVEY HAMI	LTON TOWN	ISHIP UIL	<u> </u>

DATE __1/87

PF-185B /84	PHOTO Mays Landing HD, Hamilton Townshi Atlantic County, NJ	P, NE	VENTORY #	0112- 010-03	-235
	Actancie Councy, No	Qu	HIY MAYS I	ANDING WAD STATE OF THE STATE O	MAP "B"
ERSEY HERITAGE	·	ROAL RT 4	1 3	MAP'C'	MAPA ASSTALLANTICAVE
L PROTECTION, OFFICE OF NEW JERSEY HERITAGE JERSEY 08625 (609) 292 - 2028	ADDRESS/DESCRIPTION: 11 E. Second St. W exterior of this two and a half st ridgeline of the roof is parallel bays wide. Most of the windows re double hung wooden sash. The main across the facade which has now be wing extends to the rear and featu side of the house.	ory, gable roc to the street tain their ori entrance is w en enclosed wi	fed hou and the ginal trithin a	se. The facade wo over one sto	is three two ry porch
avironme enton, new	ORIGINAL USE: Residence CONDITION: Excellent	CURRENT U	•	Residence	e
NEW JERSEY DEPARTMENT OF EN CN 402, TRE	SIGNIFICANCE: This building and its nearly stood on what were the outskirts is shown on the 1906,1908, and 1931 is an addition to the original house.	s of the villa Latlases and	re as la	ato ac 10	910 T+
vew Jersey	REFERENCES: See general survey I citations.	Bibliography f	or full		
2	NATIONAL REGISTER ELIGIBILITY				
	☑ Meets NR Criteria as: ☐ Object ☐ Site ☐ Structure	Part of a District	•		
		mination Filed — Date			
	☐ SHPO Opinion — Date ☐ D.O ☐ Does Not Meet NR Criteria	.E. – Date			
	RSEY DEPARTMENT OF ENVIRONMENTAL PROTECTION OF NEW JERSEY HERITAGE	SURVEY HAMILTO	ON TOWNS	SHIP 0112	
I ISTINA	C CIDVEY FORM	DATE 1/87			

DPF-185B 5/84

DPF-185B 5/84	PHOTO Mays Landing HD, Hamilton Townshi Atlantic County, NJ	INVENTORY NEG. FILE #	010-04
		DOROTHY MAY	CUAC
	-	LA RELLEGIES	RT 352 MAP 'B'
AGE		WEYMOUTH ROAD	MARY ST ATLANTIC AVE
ERSEY HERIT		RT 40 MAF	10 1 1 1 1 1 1 1 1 1 1 1 1 1 1 1 1 1 1
VIRONME L PROTECTION, OFFICE OF NEW JERSEY HERITAGE NTON, NEW JERSEY 08625 (609) 292 - 2028	ADDRESS/DESCRIPTION: 15 E. Second St. T shape and probably was built at door. The ridgeline of its gable exterior is covered with white asb bays wide with the main entrance i two over two double hung sash surr lintels. Sidelights flank the mai across three bays of the facade ha the center. Heavy turned posts wi roof and a sawn balustrade connect	roof is parallel to estos siding. The f n the central bay. ounded by wooden fran entrance door. As a hip roof with sm th open scrolled bra	as the house next the street and the acade is three The windows are mes with molded one story porch all cross gable i
	ORIGINAL USE: Residence CONDITION: Good	CURRENT USE: INTEGRITY:	Residence
NEW JERSEY DEPARTMENT OF EN CN 402, TRE	Deed records indicate th by Mary Ellen and William Taylor. 1950s, which may account for its r porch. It is an excellent example adorned many houses in Mays Landin shape on both the 1906 and 1931 Sa	It remained in the etaining its origina of the fancy woodwog. The house appears	ailt in about 1890 family until the oldecorative ork that once
NEW JERSE	REFERENCES: See general survey citations.	Bibliography for ful	1
_	NATIONAL REGISTER ELIGIBILITY		
	Meets NR Criteria as: ☐ Object ☐ Site ☐ Structure ☐ Already Listed — Date ☐ Nor		•
	SHPO Opinion - Date D.O	E. – Date	
	Does Not Meet NR Criteria RSEY DEPARTMENT OF ENVIRONMENTAL PROTECTION	SURVEY_HAMILTON TOW	MCHID 0112
	E OF NEW JERSEY HERITAGE G SURVEY FORM	DATE 1/87	

DPF-185B 5/84	PHOTO Mays Landing HD, Hamilton Township	INVENTORY # 0112-274 NEG. FILE # 011-06
	Atlantic County, NJ	DORDTHY! MAYS LANDING,
		QUAD QUAD RT 332
		MAP'B
		The state of the s
		MAIN ST ATLANTIC A
GE		WEYMOUTH MAP'C" MAF
RITA	·	RT 40
EY HI		MAP D
JERS	ADDRESS DESCRIPTION.	
; NEW	ADDRESS/DESCRIPTION: On the east side of Hanthorn St. n Second Block 757 - Lot 4 This is a	lear two and a half story house, possibl
CE OF	dating from about 1860, with a gab	ole roof. The ridgeline is parallel arge cornice returns. The house is
I, OFFICE OF NI (609) 292 - 2028	three bays wide with the main entr	ance in the central bay. The window in sash. Light cream colored asbesto
T10N	siding covers the exterior. A por with cross gable. Steps, posts an	ch across the facade has a shed roof
VIRONME L PROTECTION, OFFICE OF NEW JERSEY HERITAGE NTON, NEW JERSEY 08625 (609) 292 - 2028	<u> </u>	
L PR		
ME NEV.		
VIRONME NTON, NE	ORIGINAL USE: Residence CONDITION: Excellent	CURRENT USE: Residence INTEGRITY: Fair
ENV	SIGNIFICANCE:	
IT OF 402, 1	and it may be the housse shown as	te from shortly after the Civil War the residence of Humphrey on the
CN	1870s maps. This house is shown a	as a two story dwelling on both the ne blend of Colonial and Georgian
EPAR	architectural features makes this in this residential neighborhood.	appear older than many other houses
NEW JERSEY DEPARTMENT OF EN CN 402, TRE		
JERS	REFERENCES: See general survey citations.	Bibliography for full
NEW		
	NATIONAL REGISTER ELIGIBILITY	
	Meets NR Criteria as: □ Object □ Site □ Structure	
	☐ Already Listed — Date ☐ Non ☐ SHPO Opinion — Date ☐ D.O.	mination riled - Date
	Does Not Meet NR Criteria	
	RSEY DEPARTMENT OF ENVIRONMENTAL PROTECTION OF NEW JERSEY HERITAGE	SURVEY HAMILTON TOWNSHIP 0112
	G SURVEY FORM	DATE1/87

DPF-1858 5/84	PHOTO	INVENTORY # 0112-275 NEG. FILE # 011-07
	Mays Landing HD, Hamilton Township, Atlantic County, NJ	DOROTHY! MAYS LANDING, QUAD, QUAD
		RT 352 MAP B'
	-	MAIN ST ATENNTIC AVE
AGE		MAPE MAPE
SY HERIT		MAP O
JERSE	A DDD ESC/DESCRIPTION.	
L PROTECTION, OFFICE OF NEW JERSEY HERITAGE RSEY 08625 (609) 292 - 2028	ADDRESS/DESCRIPTION: Hanthorn Street.Block gable roof with large cornice returns two over two and six over six double family house with two main entrance of and the house is two bays deep. Tan exterior. A narrow two bay wide porc covers the two entrance doors.	hung wood sash. This is a two loors. The facade is two bays wide asbestos siding covers the
VIRONME L PROTECTIO Inton, New Jersey 08625	Residence ORIGINAL USE: Fair CONDITION:	Residence CURRENT USE: Fair INTEGRITY:
RTMENT OF ENV CN 402, TRE		date from shortly after the Civil 1870s maps as belonging to the 70 family house on the 1906 Sanborn
NEW JERSEY DEPARTMENT OF EN CN 402, TRE	REFERENCES: See general survey Bib	oliography for full
2	NATIONAL REGISTER ELIGIBILITY	
	☑ Meets NR Criteria as: ☐ Object ☐ Site ☐ Structure ☑	
	☐ Already Listed — Date ☐ Nominate ☐ SHPO Opinion — Date ☐ D.O.E. —	non rued — Date
	☐ Does Not Meet NR Criteria	
	RSEY DEPARTMENT OF ENVIRONMENTAL PROTECTION OF NEW JERSEY HERITAGE SU	RVEY_HAMILTON TOWNSHIP 0112
I ICTINA	C CIDVEY FORM	ATE 1/87

DPF-1858 5/84	РНОТО	INVENTOR	
	Mays Landing HD, Hamilton Township, Atlantic County, NJ	MAP DOROTHY! M	# 011-08 AYS LANDING QUAD RT = 52
		The state of the s	MAP'B'
	-	NAPE	MAIN ST ATLANTIC AVE
EY HERITAGE	-	RT 40	MAP C CALL OF A N
JERS		N. S.	
L PROTECTION, OFFICE OF NEW JERSEY HERITAGE JERSEY 08625 (609) 292 - 2028	ADDRESS/DESCRIPTION: 202 Hanthorn St. This T is stories high with steep pitch gable roof, the intersection of the ell which contain posts with stick style brackets and balus the porch. The windows are two over two wooden window frames have molded lintels, much of the paint has worn away cover the brick foundation.	. There is a ns the main e strade suppor double hung . Wooden cla	screened porch at ntrance. Chamfere t the hip roof of wood sash and the pboards from which
/IRONME	Residence	RRENT USE:	Residence
NEW JERSEY DEPARTMENT OF ENVIRONME CN 402, TRENTON, NEW	SIGNIFICANCE: This house stands on land Hanthorn estate on the 1870s maps. This of William Bacon and later John Beckett, several building lots. Deed records indi and 2 of that Beckett's map, and was buil house once belonged to Harry Ingersoll. The dwelling with same shape as today on both Atlases. The ell-shaped floor plan is ty REFERENCES ry wooden houses in the area. See general survey Bibliog citations.	that was a p plot came in who in 1894 icate that it It shortly af This is shown the 1906 an Opical of man	to the ownership divided it into stands on lots leter 1894. The as a two story d 1931 Sanborn by late nineteenth
Ž	NATIONAL REGISTER ELIGIBILITY		
	•	· District	
	 ✓ Meets NR Criteria as: ☐ Object ☐ Site ☐ Structure ✓ Part of ☐ Already Listed — Date ☐ Nomination File 		•
	SHPO Opinion - Date D.O.E Date_		
	☐ Does Not Meet NR Criteria	-	

W JERSEY DEPARTMENT OF ENVIRONMENTAL PROTECTION OFFICE OF NEW JERSEY HERITAGE

SURVEY HAMILTON TOWNSHIP 0112

LISTING SURVEY FORM

DPF-185B 5/84	PHOTO		NTORY # 0112-277
3/64	Mays Landing HD, Hamilton Townsh: Atlantic County, NJ	NEG.	CALLO
		The	MAP 'B'
HERITAGE		WEYMOUROAD RT 40	MAIN ST ATLANTICAN MAPE MAP
L PROTECTION, OFFICE OF NEW JERSEY HERITAGE RSEY 08625 (609) 292 - 2028	ADDRESS/DESCRIPTION: 214 Hanthorn. This with ridgeline facing the street. main entrance is within an enclos are two over two double hung sash The original exterior is hidden b siding.	The facade is ed porch across . This probably	ep pitch gable roof three bays wide and the the facade. The window dates from about 1880
7 JE			
AVIRONME ENTON, NEW	ORIGINAL USE: Residence CONDITION: Good	CURRENT USE INTEGRITY:	E: Residence Fair
NEW JERSEY DEPARTMENT OF EN CN 402, TRE	SIGNIFICANCE: This is shown as a and 1931 Sanborn Atlases. Much of probably resembled many wooden he clapboards, and a front porch with and decorative millwork. REFERENCES: See general survey citations.	of the original a cuses of the same h a roof support	period: wooden ed by open brackets
1	NATIONAL REGISTER ELIGIBILITY		
		☐ Part of a District Omination Filed — Date O.E. — Date	
. JF	ERSEY DEPARTMENT OF ENVIRONMENTAL PROTECTION		
	OF NEW JERSEY HERITAGE		TOWNSHIP 0112
LISTIN	G SURVEY FORM	DATE1/87	

DPF-1858	РНОТО	<u>INVENTORY # 0112-278</u>	
5/84	Mays Landing HD, Hamilton Townshi Atlantic County, NJ	P, NEG. FILE # 011-10	
	retailed County, No	DOROTHY : MAYS LANDING , QUAD , QUAD	
		RT 352	
		MAP'E	\$
	-	The state of the s	
	·	MAIN ST ATLANT	IC AV
_		MAPE N	MP
PROTECTION, OFFICE OF NEW JERSEY HERITAGE SEY 08625 (609) 292 - 2028		ROAD I	
ERIT	·	RT40	\$ A
.Υ H		MAP O	
ERSE			ł
If WE	ADDRESS/DESCRIPTION: 214 Hanthorn, A ste	eep pitch gable roof with cross gab	169
F NF 2028	on the facade and side tops this t	two and a half story vernacular Got	hic
CE 0 92 - :	windows appear to be replacements.	v covers the exterior and most of the covers the exterior and most of the covers wide and	he d
I, OFFICE OF NI (609) 292 - 2028	the entrance is in the north bay.		
)N, C			
CTIC 3625			
Y OX			
. PR			
* * *			
Z, NE	,		
NEW JERSEY DEPARTMENT OF ENVIRONME PROTECTIC CN 402, TRENTON, NEW JERSEY 08625	ORIGINAL USE: Residence CONDITION: Good	CURRENT USE: Residence INTEGRITY: Fair to Poor	
'EN	SIGNIFICANCE: Although the original exterior is		
T OF	this house illustrates perfectly t	the floor plan and roof line symmetr	ry
C S	of the vernacular Gothic house. It Ramsey on the 1870s maps. It is s	may be the house shown as that of shown as a two story dwelling with	W.
ART	front porch on the 1906 and 1931 S	anborn Atlases.	
DEP			
SEY	REFERENCES: See general survey	Bibliography for full	
/JER	citations.	21211091upn, 101 Luii	
NEW			
	NATIONAL REGISTER ELIGIBILITY		
	Meets NR Criteria as: Object Site Structure	☑ Part of a District	
	☐ Already Listed — Date ☐ Nor	mination Filed — Date	
		D.E Date	
	Does Not Meet NR Criteria		
	RSEY DEPARTMENT OF ENVIRONMENTAL PROTECTION OF NEW JERSEY HERITAGE	SURVEY HAMILTON TOWNSHIP 0112	
	G SURVEY FORM	DATE	
LISTING	U SUR VEI FURM		

/84	Mayor Tanding UD Hamilton W.		NEG. FILE # ()11 11	···
	Mays Landing HD, Hamilton To Atlantic County, NJ	ownsnip,	MAP		
			DOROTHY I MAYS LA		
			_	_	- RT 332
			14	शिश्वी ।	MAP "B"
			The North	5T E BY '	AMIL D
			(1) SE	7,57	
			Ab A		-
			1	MAIN ST	ATLANTIC AV
			1	MPC A	MAP
39			WEYMOUTH ROAD		
TA				[4]	
ERI	•		RT40		§ 6 4
H			MAP D	•	E PE
SE					4 4
L PROTECTION, OFFICE OF NEW JERSEY HERITAGE RSEY 08625 (609) 292 · 2028					EX.
(W.	ADDRESS/DESCRIPTION:	A cable reef with	h ita ridaa	line new	-11-1 +
NE S8	the street tops this two and	A gable roof wit			
OF NE - 2028		ee bays wide and			
I, OFFICE (609) 292		e two over two do			
FF1	asbestos siding covers the e				
0,0	panels in the upper half. A			facade i	s now
5	screened. The gable roof ha	s neavy cornice i	returns.		
TECTIC 08625	•				
r o					
PR					
L PRO' JERSEY					
Ž Z					
ON ON	ORIGINAL USE: Residence	CURREN	•	Residence	
ENVIRONME FRENTON, NEW	CONDITION: Good -	INTEGR	ITY: F	air	
TRI	SIGNIFICANCE:		b 1	001 0	
MENT OF CN 402, '	Atlas. This house is one of	a 2 story dwelli			
NS 4	area. The deed record indicate				
₹ D	from Stephen Colwell in 1866				
AR	that time by William Rumsey				
回	sailor and in the 1880 censu	s as a laborer.	He lived wi	th his w	ife
Ιλί					
RSE	REFERENCES: See general s	urvey Bibliograph	y for full		
JE.	citations.		•		
NEW JERSEY DEPARTMENT OF CN 402, 1					
~	NATIONAL REGISTER ELIGIBILITY				
	•	,			
		Structure Part of a Distri	iet ·		
	☑ Meets NR Criteria as: ☐ Object ☐ Site ☐ S				
	☐ Already Listed — Date	☐ Nomination Filed — De			
		Nomination Filed – De	nte		
	Already Listed - Date	Nomination Filed – De	nte		
 <i>W</i> JE	☐ Already Listed — Date	☐ Nomination Filed — Da ☐ D.O.E. — Date	ate		
	☐ Already Listed — Date ☐ SHPO Opinion — Date ☐ Does Not Meet NR Criteria	☐ Nomination Filed — Da ☐ D.O.E. — Date	ILTON TOWNS		

INVENTORY #

РНОТО

DPF-185B 5/84 Mays Landing HD, Hamilton Township, Atlantic County, NJ

Continuation of Significance for #279: Silvia, several children, and a boarder. The house contributes to the architectural and historical significance of this neighborhood. The main part of the house is only one room deep, but the width projects a larger image.

DPF-185B	РНОТО	INVENTORY # 0112-280
5/84	Mays Landing HD, Hamilton Townshi	NEC FILE " OLL 12
VIRONME L PROTECTION, OFFICE OF NEW JERSEY HERITAGE NTON, NEW JERSEY 08625 (609) 292 - 2028	exterior of this two and a half st	nite aluminum siding covers the cory dwelling and its porch across the sed. There is a cross gable in the of. The windows are replacements and eft.
VIRONME NTON, NEV	ORIGINAL USE: Residence CONDITION: Excellent	CURRENT USE: Residence INTEGRITY: Poor
NEW JERSEY DEPARTMENT OF EN CN 402, TREI	SIGNIFICANCE: The prominent cross Gothic character to this house. is probably the house of Austin or what some old deeds refer to as "Harbor City". This is shown as a on the 1931 Sanborn Atlas.	s gable in the central bay gives a It appears to date from the 1870s and In the 1870s maps. It is located on The road from Hanthorn's store to Egg Two story dwelling with a front porch Bibliography for full
2	NATIONAL REGISTER ELIGIBILITY	
	Meets NR Criteria as: ☐ Object ☐ Site ☐ Structure ☐ Already Listed — Date ☐ Nor ☐ SHPO Opinion — Date ☐ D.C ☐ Does Not Meet NR Criteria	
	RSEY DEPARTMENT OF ENVIRONMENTAL PROTECTION OF NEW JERSEY HERITAGE	SURVEY HAMILTON TOWNSHIP 0112
I JOTINA	C CIDVEY FORM	DATE 1/87

	<u>/ENTORY # 0112-281</u> G. FILE # 011-12
Atlantic County, NJ	P THY! MAYS! ANDING .
Gan	AD QUAD RT 352
\ \\\\\\	MAP'B'
-	1 1 1 1 1 1 1 1 1 1 1 1 1 1 1 1 1 1 1
	MAIN ST ATLANTIC AVE
	3 MAPE MAP
WEYM	
HERT 4C	MAP'O'
Z Z Z Z Z Z Z Z Z Z Z Z Z Z Z Z Z Z Z	
ADDRESS/DESCRIPTION: 212 Hanthown St. Wan achartag	ding course the section
of this one and a half story house with a gable	roof. The windows are
of this one and a half story house with a gable one over one double hung sash and the main entra porch which has now been enclosed.	nce is within the front
OFFI	
SS SS SS SS SS SS SS SS SS SS SS SS SS	
- 5 월 세	
15.0	
ADDRESS/DESCRIPTION: 312 Hanthorn St. Tan asbestos si of this one and a half story house with a gable one over one double hung sash and the main entra porch which has now been enclosed.	
	F: Pogidonge
	Poor ling on the 1931
	ling on the 1931 of a typical house of
	ling on the 1931 of a typical house of
ORIGINAL USE: Residence CURRENT US CONDITION: Good INTEGRITY: SIGNIFICANCE: This is shown as a one story dwel Sanborn Atlas. This is a much altered example the early to mid twentieth century. REFERENCES: See general survey Bibliography for citations.	ling on the 1931 of a typical house of
ORIGINAL USE: Residence CURRENT USE INTEGRITY: SIGNIFICANCE: This is a much altered example the early to mid twentieth century. REFERENCES: See general survey Bibliography for citations. NATIONAL REGISTER ELIGIBILITY	ling on the 1931 of a typical house of
ORIGINAL USE: Residence CURRENT USE CONDITION: Good INTEGRITY: SIGNIFICANCE: This is shown as a one story dwell sanborn Atlas. This is a much altered example the early to mid twentieth century. REFERENCES: See general survey Bibliography for citations. NATIONAL REGISTER ELIGIBILITY Meets NR Criteria as: Object Site Structure Part of a District	ling on the 1931 of a typical house of or full
ORIGINAL USE: Residence CURRENT USE INTEGRITY: SIGNIFICANCE: This is a much altered example the early to mid twentieth century. REFERENCES: See general survey Bibliography for citations. NATIONAL REGISTER ELIGIBILITY	ling on the 1931 of a typical house of or full
ORIGINAL USE: Residence CURRENT USE CONDITION: Good INTEGRITY: SIGNIFICANCE: This is shown as a one story dwell sanborn Atlas. This is a much altered example the early to mid twentieth century. REFERENCES: See general survey Bibliography for citations. NATIONAL REGISTER ELIGIBILITY Meets NR Criteria as: Object Site Structure Part of a District Already Listed - Date Normination Filed - Date	ling on the 1931 of a typical house of or full
ORIGINAL USE: Residence CURRENT USE CONDITION: Good INTEGRITY: SIGNIFICANCE: This is shown as a one story dwel Sanborn Atlas. This is a much altered example the early to mid twentieth century. REFERENCES: See general survey Bibliography for citations. NATIONAL REGISTER ELIGIBILITY Meets NR Criteria as: Object Site Structure Part of a District ShPO Opinion - Date Normanation Filed - Date Does Not Meet NR Criteria	ling on the 1931 of a typical house of or full

PF-185B	РНОТО		INVENTORY #	0112-	282
.	Mays Landing HD, Hamilton Townsh Atlantic County, NJ	nip,	NEG. FILE # 0 MAP DOROTHY I MAYS LA		
	- ·	\	QUAD QUI		RT 332
			1611 -	8	MAP "B"
			13.75	T & R	WAL B
	- -		The state of the s		
			1)	MAIN ST	ATLANTIC AVE
Ξ.			MEYMOUTH	MAPC	MAP
TAG			ROAD RT40		e z
HERI	•	Ĭ	MAP D	y	£ 1
SEY!					Se All
JER					
L PROTECTION, OFFICE OF NEW JERSEY HERITAGE RSEY 08625 (609) 292 - 2028	ADDRESS/DESCRIPTION: 316 Hanthorn. Lig				
OF NE - 2028	exterior of this ell shaped two a pitch gable roof and the end which	and a half sto ch faces the s	ory house. Street is t	It has wo bavs	a steep wide.
I, OFFICE (609) 292	The windows are two over two doubt closed. A porch across the front	ole hung sash	and some w	indows 1	nave been
1, OF (609)	chamfered posts and scrolled brace	ckets. The ma	in entranc	e appear	rs to be
T10N 25	through a multi-paned wooden and	glass door ur	nder the fr	ont por	ch.
L PROTECTION LERSEY 08625					
PRO					
. H					
NE					
avironme Enton, new	ORIGINAL USE: Residence	CURRENT	11	esidence)
	CONDITION: Good - SIGNIFICANCE:	INTEGRI	II: G	00d	
OF 1	This house probabl				
N AC	be the Polelier House shown on the remaining under the cornice of	ne porch illus	strates the	fine	
TATA	workmanship of late nineteenth ce as a two story dwelling on the 19			This is	shown
DEPA	as a she seem, and as a she as	,,,,,,,,,,,,,,,,,,,,,,,,,,,,,,,,,,,,,,,			
SEY					
JER	REFERENCES: See general survey citations.	y Bibliography	for full		
NEW JERSEY DEPARTMENT OF EN CN 402, TRI	•				
	NATIONAL REGISTER ELIGIBILITY				
	☑ Meets NR Criteria as: ☐ Object ☐ Site ☐ Structure	e 🖾 Part of a Distric	t ·		
		Nomination Filed — Dat			
	SHPO Opinion - Date	D.O.E Date			
1	□ Does Not Meet NR Criteria				
	RSEY DEPARTMENT OF ENVIRONMENTAL PROTECTION OF NEW JERSEY HERITAGE	SURVEY HAMI	LTON TOWNS	HIP 0112	
	G SURVEY FORM	DATE1/87			

DPF-185B 5/84

DPF-185B 5/84	PHOTO Mays Landing HD, Hamilton Townsh Atlantic County, NJ	ip, NEG.	NTORY # 0112-283 FILE # 011-15
		DARPH	
	-	J'Age	MAP B'
			MAIN ST ATLANTIC AVE
Y HERITAGE	-	RT 40	MAP D'
ERSE			
L PROTECTION, OFFICE OF NEW JERSEY HERITAGE JERSEY 08625 (609) 292 - 2028	ADDRESS/DESCRIPTION: 402 Hanthorn. Lig exterior of this bungaloid cottag end facing the street and the por is formed by a smaller gabled sec The windows are six over one doub column on a square brick pier sup a wooden balustrade.	re. The main roof ch at the southwe tion that project le hung wooden sa	is a gable with its est corner of the houses from the facade. sh. A square wooden
VIRONME NTON, NEW	ORIGINAL USE: Residence CONDITION: Excellent	CURRENT USE INTEGRITY:	: Residence Good
	SIGNIFICANCE:		1931 Sanborn Atlas.
NEW JERSEY DEPARTMENT OF EN CN 402, TRE	REFERENCES: See general survey citations.	Bibliography for	full
2	NATIONAL REGISTER ELIGIBILITY		
		formination Filed — Date	
	☐ SHPO Opinion — Date ☐ D ☐ Does Not Meet NR Criteria	.O.E Date	
	RSEY DEPARTMENT OF ENVIRONMENTAL PROTECTION OF NEW JERSEY HERITAGE	SURVEY HAMILTON	TOWNSHIP 0112
	G SURVEY FORM		
• • • • • • • • • • • • • • •	·		

.

DPF-185B 5/84	РНОТО	INVENTORY # 0112-284
5/6-	Mays Landing HD, Hamilton Townshi Atlantic County, NJ	P, NEG. FILE # 011-16 MAP DOROTHY I MAYS LANDING,
	·	QUAD QUAD RT 332
	·	MAP B
		MAIN ST ATLANTIC AVE
ម្ព		WEYMOUTH THE MAP'C MAP
ITAG		RT 40
HER	•	MAP O
SEY		
/ JER	ADDRESS/DESCRIPTION:	*
NEW	406 Hanthorn. This about 1880 and is now covered with	ell shaped house probably dates from
E OF 2 - 20	steep pitch gable roof and the end	l facing the street is three bays wide
. PROTECTION, OFFICE OF NEW JERSEY HERITAGE RSEY 08625 (609) 292 - 2028	in the south bay. The foundation	e hung sash and the main entrance is is brick.
N, O		
CT10 1625		
OTE Y 08		
VIRONME L PROTECTIC NTON, NEW JERSEY 08625		
B ¥		
VIRONME NTON, NE	ODICINAL USE.	CURRENT USE: Residence
VIR	ORIGINAL USE: Residence CONDITION: Excellent	CURRENT USE: Residence INTEGRITY: Fair to poor
F EN	SIGNIFICANCE: This house has a floor r	lan with a slight ell, quite common
NT 0	of late nineteenth century houses	in South Jersey. The facade is
CN	two story dwelling on the 1931 San	esidential area. This is shown as a born Atlas.
EPAR		
IZ Y		
ERSE	REFERENCES: See general survey	Bibliography for full
NEW JERSEY DEPARTMENT OF EN CN 402, TRE	citations.	
Z	NATIONAL REGISTER ELIGIBILITY	
1	Meets NR Criteria as: ☐ Object ☐ Site ☐ Structure	N Part of a District
		mination Filed — Date
	_	D.E Date
	☐ Does Not Meet NR Criteria	
	RSEY DEPARTMENT OF ENVIRONMENTAL PROTECTION OF NEW JERSEY HERITAGE	SURVEY HAMILTON TOWNSHIP 0112
J L		
I ICTIM	G SURVEY FORM	DATE1/87

DPF-1858 5/84	РНОТО	INVENTORY # 0112-285	
3/64	Mays Landing HD, Hamilton Township Atlantic County, NJ	DEG. FILE # 011-17	
	· · · · · · · · · · · · · · · · · · ·	QUAD QUAD RT 332	
		MAP B	•
		137.31	
		MAIN ST ATLANTIC	- RT
		MAPE" M	MP
TAGE		ROAD THE TOTAL T	
HERI		MAP O	? 1
L PROTECTION, OFFICE OF NEW JERSEY HERITAGE RSEY 08625 (609) 292 - 2028			1
W JER	ADDRESS/DESCRIPTION:	*	
F NE.	317 Hanthorn. Thi	s two and a half story cottage has street. The windows are mostly tw	a 70
ICE 0		nd the main entrance is in the sout	
I, OFFICE OF NI (609) 292 - 2028	exterior and a one story porch cro has a shed roof but posts and other	sses the facade and side. The porc	:h
rion, 25 ((· · · · · · · · · · · · · · · · · · ·	z czemento uże żepłucemento.	
7TEC1 0862			
L PRC RSEY			
A JE			
VIRONME L PROTECTIC NTON, NEW JERSEY 08625	227777 1107	CURRENT LICE.	
	ORIGINAL USE: Residence CONDITION: Excellent	CURRENT USE: Residence INTEGRITY: Fair	
OF EN.	SIGNIFICANCE: This house, like ma	ny others on the neighborhing stree	ts
ENT (N 400)		eteenth century. This is shown as	
RTM	-		
DEPA	·		
SEY	REFERENCES: See general survey	Bibliography for full	
NEW JERSEY DEPARTMENT OF EN CN 402, TRE	citations.	bibliography for full	
Ä	NATIONAL REGISTER ELIGIBILITY		
	Meets NR Criteria as: □ Object □ Site □ Structure	X Part of a Dietrict	
	☐ Already Listed — Date ☐ Non		
	SHPO Opinion - Date D.O.	P.E Date	
	Does Not Meet NR Criteria		
	RSEY DEPARTMENT OF ENVIRONMENTAL PROTECTION OF NEW JERSEY HERITAGE	SURVEY HAMILTON TOWNSHIP 0112	
I ISTIN	G SURVEY FORM	DATE1/87	

DPF-1858 5/84	PHOTO Mays Landing HD, Hamilton Townshi Atlantic County, NJ	INVENTOR NEG. FILE MAP DORTHY: MA	#_011-18
		GUAD MA	RT 352 MAP 'B' RT.
L PROTECTION, OFFICE OF NEW JERSEY HERITAGE RSEY 08625 (609) 292 - 2028		RT 40	MAIN ST ATLANTIC AVE MAPA READ P.D. N
/ JEI	ADDRESS/DESCRIPTION:		
I, OFFICE OF NEW (609) 292 - 2028	of this two and a half story cotte the street, accented by returns. six double hung sash. A hip roof by plain columns crosses the faca-	Most of the winded porch with its ro	gable roof faces ows are six over of supported mostly
VIRONME L PROTECTION, NTON, NEW , ERSEY 08625 (6	•		
L			
AE EF			
VIRONME Inton, ne	ORIGINAL USE: Residence CONDITION: Good	CURRENT USE: INTEGRITY:	Residence Good
NEW JERSEY DEPARTMENT OF EN CN 402, TREI	SIGNIFICANCE: This is shown as a Sanborn Atlas. With its original perpendicular to the street, this century cottage style which was so Jersey.	house epitomizes the	eline e late nineteenth
VEW JERSEY I	REFERENCES: See general survey citations.	Bibliography for fu	11
_	NATIONAL REGISTER ELIGIBILITY		
	Meets NR Criteria as: ☐ Object ☐ Site ☐ Structure	☑ Part of a District	
	Already Listed - Date No.		
		O.E Date	
	☐ Does Not Meet NR Criteria		
V			
	RSEY DEPARTMENT OF ENVIRONMENTAL PROTECTION OF NEW JERSEY HERITAGE	SURVEY HAMILTON TOW	VNSHIP 0112

Atlantic County, NJ Mays Landing HD, Hamilton Township, Atlantic County, NJ DOROTHY: MAYS LANDING GUAD RT 33 MAP	DPF-185B	PHOTO	INVENTORY #011 10
ADDRESS/DESCRIPTION: 301 Hanthorn. This T shaped house is two and a half stories high and the facade is three bays wide. A cross gable containing a small window with a Gothic arch breaks the line of the gable roof. Chamfered posts support the hip roof of the porch which crosses the facade. There are now two entrance doors on the facade indicating that this is a two family house. ORIGINAL USE: Residence CURRENT USE: Residence indicating that this is shown as a two story dwelling on the 1931 Sanborn Atlas. Dedspite its modern alterations, this house is a greatly sample of a variation on the vernacular Gothic house of the late nineteenth century. REFERENCES: See general survey Bibliography for full CHANGE CITATIONAL REGISTER ELIGIBILITY	5/84		P, NEG. FILE #
ADDRESS/DESCRIPTION: 301 Hanthorn. This T shaped house is two and a half stories high and the facade is three bays wide. A cross gable containing a small window with a Gothic arch breaks the line of the gable roof. Chamfered posts support the hip roof of the porch which crosses the facade. There are now two entrance doors on the facade indicating that this is a two family house. ORIGINAL USE: Residence CURRENT USE: Residence Fair Sanborn Atlas. Dedspite its modern alterations, this house is a greample of a variation on the vernacular Gothic house of the late nineteenth century. REFERENCES: See general survey Bibliography for full NATIONAL REGISTER ELIGIBILITY		Actancie County, No	
ADDRESS/DESCRIPTION: 301 Hanthorn. This T shaped house is two and a half stories high and the facade is three bays wide. A cross gable containing a small window with a Gothic arch breaks the line of the gable roof. Chamfered posts support the hip roof of the porch which crosses the facade. There are now two entrance doors on the facade indicating that this is a two family house. SIGNIFICANCE: This is shown as a two story dwelling on the 1931 Sanborn Atlas. Dedspite its modern alterations, this house is a great story. REFERENCES: See general survey Bibliography for full citations. NATIONAL REGISTER ELIGIBILITY			RT 352
ADDRESS/DESCRIPTION: 301 Hanthorn. This T shaped house is two and a half stories hish and the facade is three bays wide. A cross gable containing a small window with a Gothic arch breaks the line of the gable roof. Chamfered posts support the hip roof of the porch which crosses the facade. There are now two entrance doors on the facade indicating that this is a two family house. ORIGINAL USE: Residence CURRENT USE: Residence CONDITION: Good INTEGRITY: Fair SIGNIFICANCE: This is shown as a two story dwelling on the 1931 Sanborn Atlas. Dedspite its modern alterations, this house is a grexample of a variation on the vernacular Gothic house of the late nineteenth century. REFERENCES: See general survey Bibliography for full citations. NATIONAL REGISTER ELICIBILITY			MAP B.
ADDRESS/DESCRIPTION: 301 Hanthorn. This T shaped house is two and a half stories hish and the facade is three bays wide. A cross gable containing a small window with a Gothic arch breaks the line of the gable roof. Chamfered posts support the hip roof of the porch which crosses the facade. There are now two entrance doors on the facade indicating that this is a two family house. ORIGINAL USE: Residence CURRENT USE: Residence CONDITION: Good INTEGRITY: Fair SIGNIFICANCE: This is shown as a two story dwelling on the 1931 Sanborn Atlas. Dedspite its modern alterations, this house is a grexample of a variation on the vernacular Gothic house of the late nineteenth century. REFERENCES: See general survey Bibliography for full citations. NATIONAL REGISTER ELICIBILITY			(1) (1) (1) (1) (1) (1) (1) (1) (1) (1)
ADDRESS/DESCRIPTION: 301 Hanthorn. This T shaped house is two and a half stories hish and the facade is three bays wide. A cross gable containing a small window with a Gothic arch breaks the line of the gable roof. Chamfered posts support the hip roof of the porch which crosses the facade. There are now two entrance doors on the facade indicating that this is a two family house. ORIGINAL USE: Residence CURRENT USE: Residence CONDITION: Good INTEGRITY: Fair SIGNIFICANCE: This is shown as a two story dwelling on the 1931 Sanborn Atlas. Dedspite its modern alterations, this house is a grexample of a variation on the vernacular Gothic house of the late nineteenth century. REFERENCES: See general survey Bibliography for full citations. NATIONAL REGISTER ELICIBILITY			MAIN ST ATLANTIC AV
ADDRESS/DESCRIPTION: 301 Hanthorn. This T shaped house is two and a half stories high and the facade is three bays wide. A cross gable containing a small window with a Gothic arch breaks the line of the gable roof. Chamfered posts support the hip roof of the porch which crosses the facade. There are now two entrance doors on the facade indicating that this is a two family house. ORIGINAL USE: Residence CURRENT USE: Residence CONDITION: Good INTEGRITY: Fair SIGNIFICANCE: This is shown as a two story dwelling on the 1931 Sanborn Atlas. Dedspite its modern alterations, this house is a great example of a variation on the vernacular Gothic house of the late nineteenth century. REFERENCES: See general survey Bibliography for full citations. NATIONAL REGISTER ELIGIBILITY			
ORIGINAL USE: Residence CURRENT USE: Residence Fair ORIGINAL USE: Residence CURRENT USE: Residence Fair SIGNIFICANCE: This is shown as a two story dwelling on the 1931 Sanborn Atlas. Dedspite its modern alterations, this house is a great example of a variation on the vernacular Gothic house of the late nineteenth century. REFERENCES: See general survey Bibliography for full citations. NATIONAL REGISTER ELIGIBILITY	AGE		ROAD THE TOTAL T
ORIGINAL USE: Residence CURRENT USE: Residence Fair ORIGINAL USE: Residence CURRENT USE: Residence Fair SIGNIFICANCE: This is shown as a two story dwelling on the 1931 Sanborn Atlas. Dedspite its modern alterations, this house is a great example of a variation on the vernacular Gothic house of the late nineteenth century. REFERENCES: See general survey Bibliography for full citations. NATIONAL REGISTER ELIGIBILITY	RIT		RT40
ORIGINAL USE: Residence CURRENT USE: Residence Fair ORIGINAL USE: Residence CURRENT USE: Residence Fair SIGNIFICANCE: This is shown as a two story dwelling on the 1931 Sanborn Atlas. Dedspite its modern alterations, this house is a great example of a variation on the vernacular Gothic house of the late nineteenth century. REFERENCES: See general survey Bibliography for full citations. NATIONAL REGISTER ELIGIBILITY	Y HE		MAP D
ORIGINAL USE: Residence CURRENT USE: Residence Fair ORIGINAL USE: Residence CURRENT USE: Residence Fair SIGNIFICANCE: This is shown as a two story dwelling on the 1931 Sanborn Atlas. Dedspite its modern alterations, this house is a great example of a variation on the vernacular Gothic house of the late nineteenth century. REFERENCES: See general survey Bibliography for full citations. NATIONAL REGISTER ELIGIBILITY	RSE		
ORIGINAL USE: Residence CURRENT USE: Residence Fair ORIGINAL USE: Residence CURRENT USE: Residence Fair SIGNIFICANCE: This is shown as a two story dwelling on the 1931 Sanborn Atlas. Dedspite its modern alterations, this house is a great example of a variation on the vernacular Gothic house of the late nineteenth century. REFERENCES: See general survey Bibliography for full citations. NATIONAL REGISTER ELIGIBILITY	W JE	ADDRESS/DESCRIPTION: 301 Hanthorn, This	T shaped house is two and a half
ORIGINAL USE: Residence CURRENT USE: Residence Fair ORIGINAL USE: Residence CURRENT USE: Residence Fair SIGNIFICANCE: This is shown as a two story dwelling on the 1931 Sanborn Atlas. Dedspite its modern alterations, this house is a great example of a variation on the vernacular Gothic house of the late nineteenth century. REFERENCES: See general survey Bibliography for full citations. NATIONAL REGISTER ELIGIBILITY	F NE 028	storiog high and the facade is th	ree bays wide. A cross gable
ORIGINAL USE: Residence CURRENT USE: Residence Fair ORIGINAL USE: Residence CURRENT USE: Residence Fair SIGNIFICANCE: This is shown as a two story dwelling on the 1931 Sanborn Atlas. Dedspite its modern alterations, this house is a great example of a variation on the vernacular Gothic house of the late nineteenth century. REFERENCES: See general survey Bibliography for full citations. NATIONAL REGISTER ELIGIBILITY	E 0	and a roof Chamfered posts SUDDO	ort the hip roof of the porch which
ORIGINAL USE: Residence CURRENT USE: Residence Fair ORIGINAL USE: Residence CURRENT USE: Residence Fair SIGNIFICANCE: This is shown as a two story dwelling on the 1931 Sanborn Atlas. Dedspite its modern alterations, this house is a great example of a variation on the vernacular Gothic house of the late nineteenth century. REFERENCES: See general survey Bibliography for full citations. NATIONAL REGISTER ELIGIBILITY	IFFIC 9) 29	crosses the facade. There are no	w two entrance doors on the lacade
ORIGINAL USE: Residence CURRENT USE: Residence Fair ORIGINAL USE: Residence CURRENT USE: Residence Fair SIGNIFICANCE: This is shown as a two story dwelling on the 1931 Sanborn Atlas. Dedspite its modern alterations, this house is a great example of a variation on the vernacular Gothic house of the late nineteenth century. REFERENCES: See general survey Bibliography for full citations. NATIONAL REGISTER ELIGIBILITY	S S	indicating that this is a two lam	irry nouse.
ORIGINAL USE: Residence CURRENT USE: Residence Fair ORIGINAL USE: Residence CURRENT USE: Residence Fair SIGNIFICANCE: This is shown as a two story dwelling on the 1931 Sanborn Atlas. Dedspite its modern alterations, this house is a great example of a variation on the vernacular Gothic house of the late nineteenth century. REFERENCES: See general survey Bibliography for full citations. NATIONAL REGISTER ELIGIBILITY	CT10 625		
ORIGINAL USE: Residence CURRENT USE: Residence Fair ORIGINAL USE: Residence CURRENT USE: Residence Fair SIGNIFICANCE: This is shown as a two story dwelling on the 1931 Sanborn Atlas. Dedspite its modern alterations, this house is a great example of a variation on the vernacular Gothic house of the late nineteenth century. REFERENCES: See general survey Bibliography for full citations. NATIONAL REGISTER ELIGIBILITY	OTE		
SIGNIFICANCE: This is shown as a two story dwelling on the 1931 Sanborn Atlas. Dedspite its modern alterations, this house is a general survey an ineteenth century. REFERENCES: See general survey Bibliography for full citations. NATIONAL REGISTER ELIGIBILITY	L PR RSE		
SIGNIFICANCE: This is shown as a two story dwelling on the 1931 Sanborn Atlas. Dedspite its modern alterations, this house is a general survey an ineteenth century. REFERENCES: See general survey Bibliography for full citations. NATIONAL REGISTER ELIGIBILITY	य इ		
SIGNIFICANCE: This is shown as a two story dwelling on the 1931 Sanborn Atlas. Dedspite its modern alterations, this house is a general survey an ineteenth century. REFERENCES: See general survey Bibliography for full citations. NATIONAL REGISTER ELIGIBILITY	NAE.		- 17
SIGNIFICANCE: This is shown as a two story dwelling on the 1931 Sanborn Atlas. Dedspite its modern alterations, this house is a general survey an ineteenth century. REFERENCES: See general survey Bibliography for full citations. NATIONAL REGISTER ELIGIBILITY	IRO TON	OKIGIAME OBS.	CURRENT USE.
NATIONAL REGISTER ELIGIBILITY	ENV		
NATIONAL REGISTER ELIGIBILITY	r of 02, 1	Camborn Atlas Dedanite its mode	ern alterations, this house is a good
NATIONAL REGISTER ELIGIBILITY	MEN CN 4	example of a variation on the ver	rnacular Gothic house of the late
NATIONAL REGISTER ELIGIBILITY	ART	nineceench century.	
NATIONAL REGISTER ELIGIBILITY	DEP.	·	
NATIONAL REGISTER ELIGIBILITY	SEY	prepara Soe general survey	Bibliography for full
NATIONAL REGISTER ELIGIBILITY	JER		
	NEW		
☐ Meets NR Criteria as: ☐ Object ☐ Site ☐ Structure ☐ Part of a District		NATIONAL REGISTER ELIGIBILITY	
		☑ Meets NR Criteria as: ☐ Object ☐ Site ☐ Structure	☑ Part of a District
☐ Already Listed - Date ☐ Nomination Filed - Date		·	
SHPO Opinion - Date D.O.E Date		☐ SHPO Opinion — Date ☐ D.C	D.E Date
Does Not Meet NR Criteria	-	Does Not Meet NR Criteria	
II ITD ATTI DED AD			
TO THE PROPERTY OF THE PROPERT		RSEY DEPARTMENT OF ENVIRONMENTAL PROTECTION	SURVEY HAMILTON TOWNSHIP 0112
TOWN TO WIND TO MAKE T		RSEY DEPARTMENT OF ENVIRONMENTAL PROTECTION	CONTRACT TO MOUNCUID 0112
OFFICE OF NEW JERSEY HERITAGE LISTING SURVEY FORM W JERSEY DEPARTMENT OF ENVIRONMENTAL PROTECTION SURVEY HAMILTON TOWNSHIP 0112 DATE 1/87		RSEY DEPARTMENT OF ENVIRONMENTAL PROTECTION	

DPF-185B	РНОТО	INVENTORY	
5/84	Mays Landing HD, Hamilton Township, Atlantic County, NJ	NEG. FILE # DORDHY! MAY QUAD	
	-	TAKE SEEL	RT 352 MAP 'B'
Ħ		WEYMOUTH ROAD	MAIN ST ATLANTIC AVE
EY HERITAG		ROAD RT 40	N N
ERS			
L PROTECTION, OFFICE OF NEW JERSEY HERITAGE ** JERSEY 08625 (609) 292 - 2028	ADDRESS/DESCRIPTION: 233 Hanthorn. White a exterior of this two and a half storwindows are replacements. A small of gable roof. Very little original definitions of the story little original definitions.	ry two bay wide hou cross gable breaks	ise and most of the the edge of the
VIRONME 'NTON, NEW	ORIGINAL USE: Residence CONDITION: Good	CURRENT USE: INTEGRITY:	Residence Poor
NEW JERSEY DEPARTMENT OF EN CN 402, TRE	SIGNIFICANCE: The slight cross gable in builder planned to incorporate Gothic were probably many more such details dwelling shows on the 1931 Sanborn 1890s.	c elements in this originally. This	house. There two story
VEW JERSEY L	REFERENCES: See general survey Bi	ibliography for ful	1
_	NATIONAL REGISTER ELIGIBILITY		
	☑ Meets NR Criteria as: ☐ Object ☐ Site ☐ Structure ☐	☑ Part of a District	
		nation Filed — Date	
	SHPO Opinion - Date D.O.E	Date	-

SURVEY HAMILTON TOWNSHIP 0112

DATE __1/87

☐ Does Not Meet NR Criteria

OFFICE OF NEW JERSEY HERITAGE

LISTING SURVEY FORM

W JERSEY DEPARTMENT OF ENVIRONMENTAL PROTECTION

DPF-1858 5/84	PHOTO Mays Landing HD, Hamilton Township	INVENTORY # 0112-289 NEG. FILE # 011-21
	Atlantic County, NJ	DOROTHY! MAYS LANDING, QUAD QUAD
		RT 352 RT 352 MAP B RT 352
UTAGE		WEYMOUTH THAP'S ATLANTIC AVE
JERSEY HEI		MAP O
L PROTECTION, OFFICE OF NEW JERSEY HERITAGE RSEY 08625 (609) 292 - 2028	roof with rolled eaves. It has a story high. Yellow stucco covers roofed one story addition on the f	stucco cottage has a gable and hipped rectangular shape and is only one the exterior and there is a flat acade. This probably dates from the floor plan resembles that of a small
ਤਾ *		
VIRONME NTON, NE	ORIGINAL USE: Residence CONDITION: Good	CURRENT USE: Residence INTEGRITY: Good
NEW JERSEY DEPARTMENT OF EN CN 402, TREI		one story dwelling on the 1931 e Acorn Terrace development as shown es Belonging to Jas. J. Brogan.
NEW JERSEY D	REFERENCES: See general survey citations.	Bibliography for full
_	NATIONAL REGISTER ELIGIBILITY	
		Part of a District mination Filed — Date December 2. E. — Date
	RSEY DEPARTMENT OF ENVIRONMENTAL PROTECTION OF NEW JERSEY HERITAGE	SURVEY HAMILTON TOWNSHIP 0112
	G SURVEY FORM	DATE1/87

LISTING SURVEY FORM

DPF-1858	РНОТО	INVENTORY # 0112-291
5/84	Mays Landing HD, Hamilton Township Atlantic County, NJ	NEG. FILE # 011-24 MAP DOROTHY: MAYS LANDING QUAD QUAD
		MAP "B"
ITAGE		MAIN ST ATLANTIC AV MAP C' MAP ROAD RT 40
JERSEY HERI		MAP O
VIRONME L PROTECTION, OFFICE OF NEW JERSEY HERITAGE NTON, NEW JERSEY 08625 (609) 292 - 2028	dates from the late 1920s and has a dormer on the front. There is also The facade is three bays wide and t	o a pent roof above the first floor. The main entrance with an arched ay. Most of the windows are six over are is a screened porch at the
VIRONME NTON, NEW J	ORIGINAL USE: Residence CONDITION: Excellent	CURRENT USE: Residence INTEGRITY: Good
NEW JERSEY DEPARTMENT OF ENVIRONME CN 402, TRENTON, NE	SIGNIFICANCE: This is shown as a t Sanborn Atlas. This house exhibits characteristics and is a period rep	production of early Dutch colonial Acorn Terrace development as shown on
NEW JERSE	REFERENCES: See general survey E citations.	Bibliography for full
	NATIONAL REGISTER ELIGIBILITY	
		☐ Part of a District ination Filed — Date E. — Date
	Does Not Meet NR Criteria	2 2017 <u></u>
	RSEY DEPARTMENT OF ENVIRONMENTAL PROTECTION OF NEW JERSEY HERITAGE	SURVEY HAMILTON TOWNSHIP 0112
LISTING	G SURVEY FORM	DATE1/87

DPF-18 5/84	15B

L PROTECTION, OFFICE OF NEW JERSEY HERITAGE

CN 402, TRENTON, NEW JERSEY 08625 (609) 292 - 2028

NEW JERSEY DEPARTMENT OF ENVIRONME

PHOTO

Mays Landing HD, Hamilton Township,
Atlantic County, NJ

	INVENTO	RY#	0112	-292	
	NEG. FIL	E# 0]	1-24		
D	MAP OROTHY! QUAD	Mays Lani Quad	DING,	RT 952	
	GARA LELAS	137" 57	STA PTSO		
	ELAS			8	RT.
"	EYMOUTH		MAPC	Ser.	MAPA
R	7 40	MP D	Y	A EGG HARPO	\$5.4 N

ADDRESS/DESCRIPTION:

108 Acorn. A steep pitch gable roof tops this one and a half story bungalow which is larger than many houses of this style. Blue wood clapboards with red trim covers the exterior. The gable end faces the street and is trimmed with knee braces. The facade is five bays wide and most of the windows are six over one double hung wooden sash. The door is in the north bay. The roof has plain bargeboards and there is a screened porch on the north end and a green house on the south end. This does not appear on the 1931 Atlas and probably dates from about 1935.

ORIGINAL USE:	
CONDITION:	

Residence Excellent CURRENT USE: INTEGRITY:

Residence Excellent

SIGNIFICANCE:

This does not show on the 1931 Sanborn Atlas. This house combines bungalow and stick style architecture. It is a large example of its type. It is a part of the Acorn Terrace development as shown on a map of 1926 showing Villa Sites Belonging to Jas. J. Brogan.

REFERENCES:

See general survey Bibliography for full

citations.

NATIONA	L REGISTER	ELIGIBILITY
---------	------------	-------------

Meets NR Criteria as:	Object	☐ Site	☐ Structure	Part of a District	•
☐ Already Listed - Date			☐ Norm	nination Filed — Date	
☐ SHPO Opinion — Date			□ D.O.	E Date	•

Does Not Meet NR Criteria

W JERSEY DEPARTMENT OF ENVIRONMENTAL PROTECTION

OFFICE OF NEW JERSEY HERITAGE

SURVEY HAMILTON TOWNSHIP 0112

LISTING SURVEY FORM

РНОТО	INVENTORY # 0112-238A
Mays Landing HD, Hamilton Township, Atlantic County, NJ	NEG. FILE # 12-13 DORDHY: MAYS LANDING QUAD RT 352
	WAD B.
	MAIN ST ATLANTIC AVE
	RT 40 MAP D' N
ADDRESS/DESCRIPTION: 119 West Third St. This to appears to date from the mid to late nine three bays wide and the ridgeline of its street. The windows are two over two double across the facade and one side has a hip is supported by heavy turned posts. Light the exterior.	teenth century. The facade is gable roof is parallel to the ble hung wooden sash. A porch roof of raised seam tin which
	RRENT USE: Residence FEGRITY: Fair
SIGNIFICANCE: Though the original siding of the house the existence of early windows and pretain historic integrity. This house is is typical of many in this residential are the late nineteenth century and is shown a shape it has today.	porch elements help it to n a simple gable roofed style ea. It probably dates from
REFERENCES: See general survey Bibliogr	raphy for full citations.
NATIONAL REGISTER ELIGIBILITY	
Meets NR Criteria as: ☐ Object ☐ Site ☐ Structure ☑ Part of a	a District
	d — Date
☐ Does Not Meet NR Criteria	

W JERSEY DEPARTMENT OF ENVIRONMENTAL PROTECTION OFFICE OF NEW JERSEY HERITAGE

SURVEY HAMILTON TOWNSHIP 0112

LISTING SURVEY FORM

ADDRESS/DESCRIPTION:

111 Third St. White asbestos siding covers the exterior of this two and a half story two bay wide gable roofed house. It has a plaque on the front saying it is the Kears House c. 1845. The facade is two bays wide and the main entrance in the west bay has a three light transom above it. Chamfered posts with sawn brackets support the hip roof of the one story porch across the facade. The porch is screened and has a sawn stick style balustrade.

ORIGINAL USE: CONDITION:

Residence

Good

CURRENT USE: INTEGRITY:

Residence

Good

SIGNIFICANCE:

L PROTECTION, OFFICE OF NEW JERSEY HERITAGE

CN 402, TRENTON, NEW JERSEY 08625 (609) 292 - 2028

NEW JERSEY DEPARTMENT OF ENVIRONME

This is shown on the 1931 Sanborn Atlas. The date plaque on this house says that it was built in 1845 and the 1870s maps show the T. Keers house in this location in the 1870s. Thomas Keers is listed in the 1880 census as a house carpenter. The porch is a fine example of the Victorian trim which appears in this neighborhood.

REFERENCES:

See general survey Bibliography for full citations.

NATIONAL REGISTER ELIGIBILITY Meets NR Criteria as: Object

⊠ Meets NR Criteria as:	Object Site
Already Listed - Date	

Structure Part of a District

.

☐ Nomination Filed — Date _____

SHPO Opinion - Date

D.O.E. - Date____

Does Not Meet NR Criteria

W JERSEY DEPARTMENT OF ENVIRONMENTAL PROTECTION OFFICE OF NEW JERSEY HERITAGE

SURVEY HAMILTON TOWNSHIP 0112

LISTING SURVEY FORM

W JERSEY DEPARTMENT OF ENVIRONMENTAL PROTECTION OFFICE OF NEW JERSEY HERITAGE

SURVEY HAMILTON TOWNSHIP 0112

DATE __1/87 LISTING SURVEY FORM

PF-185B i/84	PHOTO Mays Landing HD, Hamilton Townsh	in I	NVENTORY #	0112- 2-17	305
	Atlantic County, NJ	od	ROTHY I MAYS LAN	iding ,	
	·	1	AUD QUA		— RT 332
			14 S	RTS0	MAP "B"
	-		Ety But	1"5"	_
			(1)	MAIN ST	ATLANTIC AVE
(a)			3	MPC	MAP
[AG		Ro	YMOUTH AD		2
ERI	·	RT		Y	\$ 4
3Y H			MAP D		E N
ERSE			A Transfer of the State of the		Aug
If W	ADDRESS/DESCRIPTION: 125 Oak St. (Oa	k was formarly	Manlo Ct) mbic l	in
F NE	the Gothic style is two and a ha	lf stories high	in an el:	l shape.	. The
CE 0	gable roofs have large cornice r pointed arched tops in their ped	eturns and cont	ain Gothic	c window	vs with
) FFI(is two bays wide and the main en	trance is in th	e rear le	of the	e ell.
S 8	The windows are two over two dou which have moulded lintels. Whi	ble hung wooder te asbestos sid	sash with	n wooder s the ex	n frames
CT10 625	A one story porch has a hip roof	supported by h	eavy turne	ed posts	The
OTE Y 08	porch cornice is trimmed with sc pendants. Lacy sawn brackets a	rolled brackets t the top of th	e porch po	L have osts ext	end to
PR RSE	form shallow arches between the east side is trimmed with applie	posts. A one s	tory bay	window o	on the
न र	moulding.	d paners, sawn	crim and i	beaded	
NE					
NEW JERSEY DEPARTMENT OF ENVIRONME L PROTECTION, OFFICE OF NEW JERSEY HERITAGE CN 402, TRENTON, NEW JERSEY 08625 (609) 292 · 2028	ORIGINAL USE: Residence CONDITION: Excellent	CURRENT INTEGRIT		esidence kcellent	
EN FRE	SIGNIFICANCE:				
T OF 102,	The fact that this house has ret elements of its era makes a it a	very distingui	shed examp	ole of i	its type
MEN CN 4	in this neighborhood. It is sho wrap around porch on both the 19	wn as a two sto	ry ell-sha	aped hou	se with
ART	wrap around porch on both the 19	oo and 1931 aci	ases.		
DEP		•			
SEY	DEPENDING CO. TO TO THE PROPERTY OF THE PROPER	. piblicaanaka	£ £		
JER	REFERENCES: See general surve	y Bibliography	for rull (citation	ıs.
NEW					
	NATIONAL REGISTER ELIGIBILITY				
	☑ Meets NR Criteria as: ☐ Object ☐ Site ☐ Structur	e Z Part of a District			
	Already Listed - Date				
	SHPO Opinion - Date	D.O.E Date			
	□ Does Not Meet NR Criteria				
	RSEY DEPARTMENT OF ENVIRONMENTAL PROTECTION OF NEW JERSEY HERITAGE	SURVEY HAMIL	ON TOWNSH	IP 0112	
		DATE1/87			

Does Not Meet NR Criteria

OFFICE OF NEW JERSEY HERITAGE

LISTING SURVEY FORM

W JERSEY DEPARTMENT OF ENVIRONMENTAL PROTECTION

PHOTO Mays Landing HD, Hamilton Township, Atlantic County, NJ	INVENTORY # 0112-306 NEG. FILE # 12-18 MAP DOROTHY I MAYS LANDING QUAD RT =32 MAP 'B' MAP' D' M
half stories high. A steep gable roof is brother facade. The cross gable and the gable end with pointed arches topped by small drip mount bays wide and the entrance in the central bay glass in the upper half and a spindle and saw windows are two over two double hung sash sow with moulded lintels. Slender plain Doric confiance of a one story porch across the facade. Turn handrail connecting the porch posts. Light the exterior. The trim is blue and red.	oken by a cross gable on ods contain gothic windows lds. The facade is five y contains a door with wn screen door. The urrounded by wood frames olumns support the hip roof ned balusters form a

Residence CURRENT USE: ORIGINAL USE: Residence Excellent CONDITION: Excellent INTEGRITY: SIGNIFICANCE: This is shown on both 1906 and 1931 Sanborn Atlases and deed records indicate that it was built by Joseph Cain shortly after the Civil War on land that he had purchased from Shepherd Hudson. is probably the Joseph Cain who was listed as a farmer in the 1860 census. The house is in good original condition and helps to tell the early history of this neighborhood. Census; See general survey Bibliography for full REFERENCES: citations. NATIONAL REGISTER ELIGIBILITY Part of a District Meets NR Criteria as: Object Site ☐ Structure Already Listed - Date ___ ☐ Nomination Filed — Date ___ D.O.E. - Date_ SHPO Opinion - Date _

SURVEY HAMILTON TOWNSHIP 0112

DATE $_{1/87}$

INVENTORY #

0112 - 307

DPF-185B

PHOTO

INVENTORY #

PHOTO

DPF-185B

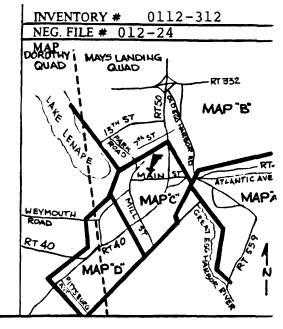
OPF-185B	PHOTO	INVENTORY # 0112-309
3/ 04	Mays Landing HD, Hamilton Township Atlantic County, NJ	NEG. FILE # 012-21
		DOROTHY I MAYS LANDING QUAD QUAD
		RT 332
		MAP'B'
		(2) 13 1 1 1 1 1 1 1 1 1 1 1 1 1 1 1 1 1 1
		The state of the s
		MAIN ST ATLANTIC AVE
9		WEYMOUTH THAP'C' MAP
L PROTECTION, OFFICE OF NEW JERSEY HERITAGE JERSEY 08625 (609) 292 - 2028		
HER	·	MAP O
EY	·	
JERS		
EW]	ADDRESS/DESCRIPTION:	able roofs top this ell shaped house
F N 2028	which has a facade that is a narro	w two bays wide. A porch across the
CE 0 92 - :	facade has a roof supported by cha	mfered posts and a sawn balustrade.
FFI(9) 29	The cornice of the porch is trimme asbestos siding covers the exterio	d with small brackets. White r.
o, 8	,	
T10 25	•	
rec 086	·	
PRO		
ERS		
N Z		
NEW JERSEY DEPARTMENT OF ENVIRONME CN 402, TRENTON, NEW	ORIGINAL USE: Residence	CURRENT USE: INTEGRITY: Residence
FRE	SIGNIFICANCE:	TRIEGRITI. Cood
r OF 02, 1	This house appears to da	te from earlier than 1906, and yet it
EN Y	two story dwelling with porch. The	It is shown on the 1931 atlas as a e porch trim is another good example
RTIN	of Victorian wood work.	good on an an and an and an and an and an and an an and an and an an and an an an and an an an and an an an an
EPA	,	
ιχ D		
RSE	REFERENCES: Maps as noted: See	general survey Bibliography for full
W JE	citations.	general survey storrography for full
Z		
	NATIONAL REGISTER ELIGIBILITY	
	Meets NR Criteria as: Object Site Structure	☑ Part of a District
	Already Listed - Date Nor	
	SHPO Opinion - Date D.0	D.E Date
	☐ Does Not Meet NR Criteria	
	RSEY DEPARTMENT OF ENVIRONMENTAL PROTECTION OF NEW JERSEY HERITAGE	SURVEY HAMILTON TOWNSHIP 0112
LISTING	G SURVEY FORM	DATE1/87

DPF-185B 5/84	PHOTO Mays Landing HD, Hamilton Tow	nshin	INVENTORY NEG. FILE #		-310
	Atlantic County, NJ	inship,	MAP MAY	E LANDING QUAD	
	·	1			—RT 332
			The state of the s	ST E ST	WAP "B"
		-	ELA.	1, 1, 1, 1, 1, 1, 1, 1, 1, 1, 1, 1, 1, 1	
			4	MAIN ST	ATLANTIC AVE
4 GE		-	NEYMOUTH ROAD	MAP'C'	MAP
ERIT,	·	<u> </u>	T40	A0 34	\$ 4
SEY H			MAP	ס	Par N
/ JER	ADDRESS/DESCRIPTION:				
F NEW 028		. A gable roof two and a half s			ng the
CE 01	asbestos siding covers the ext over two double hung sash. A	erior, and most	of the w	indows ar	e two
OFFI 609) 2	is now enclosed. The wood tri				
TION, 25 (·				
OTEC'	·				
L PR					
IE IEV 1					
IVIRONME L PROTECTION, OFFICE OF NEW JERSEY HERITAGE. Inton, New Jersey 08625 (609) 292 - 2028	ORIGINAL USE: Residence	CURRENT		Residenc	e
ENVI	CONDITION: Excellent SIGNIFICANCE:	INTEGRI	TY:	Good	
T OF 102, T	This house appears t appear as a two story dwelling				
TMEN	1931 Sanborn Atlases. Its sty neighborhood and it retains it	le is similar to	many ho	use in th	e
EPAR	It is shown on both the 1906 a			-	
EY D					
NEW JERSEY DEPARTMENT OF EN CN 402, TRE	REFERENCES: Maps as noted; citations.	See general surv	ey Bibli	ography f	or full
NEV					
	NATIONAL REGISTER ELIGIBILITY	RETI			
	Meets NR Criteria as: ☐ Object ☐ Site ☐ Stree Already Listed — Date			•	
		□ D.O.E Date			
	☐ Does Not Meet NR Criteria				
	RSEY DEPARTMENT OF ENVIRONMENTAL PROTECTION OF NEW JERSEY HERITAGE	SURVEY HAMI	LTON TOWN	SHIP 011	2
	G SURVEY FORM	DATE1/87			

DATE __1/87

LISTING SURVEY FORM

U					
	Mays	Landing	HD,	Hamilton	Township,
	Δ±lar	ntic Cour	1 + 37	N.T	<u>-</u> ·



ADDRESS/DESCRIPTION:

The steep pitch gable roof which 112 Hudson Street. tops this house has its gable end to the street and contains a pointed arched Gothic window in its pediment. Yellow aluminium siding now covers the exerior. The facade is two bays wide and the one story porch has been enclosed.

ORIGINAL USE: CONDITION: Good

Residence

CURRENT USE: INTEGRITY:

Residence

Poor

SIGNIFICANCE:

This house is one in a row of four which were probably alike originally, and are all shown as two story dwellings with front porches on the 1906 and 1931 Sanborn atlases. They appear to date from around The 1870s maps indicate that Hudson Street the turn of the century. was much wider then than it was by 1900.

REFERENCES:

Maps as noted; See general survey Bibliography for full

citations.

N.	A I	I	OI	NA.	L	Œ	G	S	IER	E.	u	G	IB	Ш	T	Y

Meets NR Criteria as:	Object Site	☐ Structure	Part of a District	
Already Listed - Date		☐ Non	nination Filed - Date	
SHPO Opinion - Date		. □ D.O	.E Date	

☐ Does Not Meet NR Criteria

N JERSEY DEPARTMENT OF ENVIRONMENTAL PROTECTION

OFFICE OF NEW JERSEY HERITAGE

SURVEY HAMILTON TOWNSHIP 0112

LISTING SURVEY FORM

DPF-185B 5/84	РНОТО	INVENTORY # 0112-313 NEG. FILE # 012-25
RSEY HERITAGE	Mays Landing HD, Hamilton Township Atlantic County, NJ	DOROTHY I MAYS LANDING QUAD RT 332 MAP B MEYMOUTH RT 40 MAP D MAP
VIRONME JPROTECTION, OFFICE OF NEW JERSEY HERITAGE NTON, NEW JERSEY 08625 (609) 292 - 2028	this row, has a gable roof with it clapboards cover the exterior and	most of the windows are two over two the small Gothic window in the gable cick style brackets and balustrade
VIRONME NTON, NEV	ORIGINAL USE: Residence CONDITION: Excellent	CURRENT USE: Residence INTEGRITY: Excellent
NEW JERSEY DEPARTMENT OF EN CN 402, TREI	This house is one in a poriginally, and are all shown as to on the 1906 and 1931 Sanborn atlast the turn of the century. The 1870 was much wider then than it was by	row of four which were probably alike two story dwellings with front porchesses. They appear to date from around is maps indicate that Hudson Street y 1900.
2	NATIONAL REGISTER ELIGIBILITY Meets NR Criteria as: Object Site Structure Already Listed - Date Nor SHPO Opinion - Date D.0	
	☐ Does Not Meet NR Criteria	
	RSEY DEPARTMENT OF ENVIRONMENTAL PROTECTION OF NEW JERSEY HERITAGE	SURVEY HAMILTON TOWNSHIP 0112
	G SURVEY FORM	DATE 1/87

CONDITION:

SIGNIFICANCE:

REFERENCES:

citations.

☐ SHPO Opinion — Date ____ ☐ Does Not Meet NR Criteria

OFFICE OF NEW JERSEY HERITAGE

LISTING SURVEY FORM

NATIONAL REGISTER ELIGIBILITY

Already Listed - Date _____

Meets NR Criteria as: ☐ Object ☐ Site

N JERSEY DEPARTMENT OF ENVIRONMENTAL PROTECTION

Good

was much wider then than it was by 1900.

РНОТО	INVENTORY # 0112-314
Mays Landing HD, Hamilton Townsh Atlantic County, NJ	NEG. FILE # 012-26 DATHY I MAYS LANDING QUAD RT 352 MAP B RT 40 MEYMOUTH ROAD RT 40 MAP D M
exterior. The end of the steep contains a small Gothic window w facade is two bays wide and the wooden sash. Chamfered posts wi	ith pointed arch in its pediment. The windows are two over two double hung th stick style brackets support the across the facade. The main entrance
ORIGINAL USE: Residence	CURRENT USE: Residence

INTEGRITY:

Maps as noted; See general survey Bibliography for full

SURVEY HAMILTON TOWNSHIP 0112

This house is one in a row of four which were probably alike

originally, and are all shown as two story dwellings with front porches on the 1906 and 1931 Sanborn atlases. They appear to date from around the turn of the century. The 1870s maps indicate that Hudson Street

Structure Part of a District

□ D.O.E. - Date___

☐ Nomination Filed — Date ___

ORIGINAL USE: CONDITION:

Residence Excellent

CURRENT USE: INTEGRITY:

Residence

Fair

SIGNIFICANCE:

This is shown on both 1906 and 1931 Sanborn atlases. addition at the ell is shown on the 1931 atlas. This two and a half story ell shaped house probably dates from about 1890.

REFERENCES:

See general survey Bibliography for full citations.

NATIONAL REGISTER ELIGIBILITY				
Meets NR Criteria as: ☐ Object ☐ Site	Structure Part of a District	•		
☐ Already Listed – Date	☐ Nomination Filed — Date			
SHPO Opinion - Date	_ D.O.E Date			
Does Not Meet NP Criteria				

N JERSEY DEPARTMENT OF ENVIRONMENTAL PROTECTION

OFFICE OF NEW JERSEY HERITAGE

SURVEY HAMILTON TOWNSHIP 0112

LISTING SURVEY FORM

/84	Mays Landing HD, Hamilton Townsh	ip.	NEG. FILE #	012-28	<u> </u>
	Atlantic County, NJ		DOROTHY I MAYS	LANDING,	
	·			CALL	RT 332
			16/1	28	
			1/4	ST & B	MAP "B"
			(6)	3 7 51	
	-		APE		87
		ł	4)	MAIN ST	ATLANTIC AVE
				3 MAPC	MAP
VGE		-	ROAD		
IT/		Į.	2740	10 3	
HEH			MAP		1
EY					To the second
RS			No. of the State o		T. C.
₩	ADDRESS/DESCRIPTION:			- · · · · · · · · · · · · · · · · · · ·	
NE 28	l6 Hudson Street. street tops this two and a half s				
OF - 20	porch across the facade is now en	closed. The	wide nous windows an	re two ov	er two
ICE 292	double hung sash and the main ent	rance is in	the south	bay.	
) (60					
2, 3					
F10	·				
,EC,	·				
27 (
RSF					
36.					
E E					
NO N	ORIGINAL USE: Residence	CURRENT	iicr•	Dogi dona	_
ENVIRONME CROTECTION, OFFICE OF NEW JERSEY HERITAGE RENTON, NEW JERSEY 08625 (609) 292 - 2028	CONDITION: Good	INTEGRI		Residenc Fair	е
	SIGNIFICANCE:	•			
NEW JERSEY DEPARTMENT OF CN 402, T	This house probably dat				
MENT OI CN 402,	style to the others in this row o Gothic and Italianate elements in	a manner tyr	es. All l	incorpora Their tim	te e. These
M S	houses are all shown as two story	dwellings or	the 1906	and 193	1
AR	Sanborn Atlases.	_			
	·				
E					
SS:	REFERENCES: See general survey	Bibliography	for full	l citatio	ns.
V JE					
NE					
	NATIONAL REGISTER ELIGIBILITY				
	March ND Criteria are Chicas City City	Man of a District	•		
	✓ Meets NR Criteria as: ☐ Object ☐ Site ☐ Structure				
		omination Filed — Date			
		O.E Date	<u> </u>		
	☐ Does Not Meet NR Criteria				
	RSEY DEPARTMENT OF ENVIRONMENTAL PROTECTION	SURVEY HAMI	עמטה עטעיי	SHIP 0112	<u>!</u>
OFFICE	E OF NEW JERSEY HERITAGE				
LISTIN	G SURVEY FORM	DATE $-1/87$			

DPF-1858 5/84

PHOTO

INVENTORY # 0112-316 NEG. FILE # 012-28

DPF-185B 5/84	РНОТО	INVENTORY # 0112-317
3/04	Mays Landing HD, Hamilton Townshi Atlantic County, NJ	I MAP
	Actancie County, No	QUAD I QUAD
		RT 332
		MAP'B'
		E 1251
		72. 33. 73.
		MAIN ST ATLANTIC AVE
35		WEYMOUTH THE MAP
ITA(RT 40
HER	•	MAP D
EY		
ERS		
PROTECTION, OFFICE OF NEW JERSEY HERITAGE RSEY 08625 (609) 292 · 2028	ADDRESS/DESCRIPTION: 14 Hudson Street.	This ell shaped two and a half story
I, OFFICE OF NI (609) 292 - 2028	house is similar to its neighbors	and dates from about 1890. It has a
ICE (diment facing the street contains an sare two over two double hung sash.
) FF	White asbestos siding covers the	exterior. A one story porch crosses
0, N (6, 0	the facade and part of one side. chamfered posts with open brackets	s. A sawn balustrade connects the
CTI(porch posts.	
OTE Y 08		
. PR RSE		
A JË		
NVIRONME PROTECTIC ENTON, NEW JERSEY 08625		
TON	ORIGINAL USE: Residence	CURRENT USE: Residence
	CONDITION: Good - SIGNIFICANCE:	INTEGRITY: Good
OF 1 2, TI	This house probably date	es from about 1890 and is similar in
ENT N 40	style to the others in this row of Gothic and Italianate elements in	f three houses. All incorporate a manner typical of their time. These
C	houses are all shown as two story	dwellings on the 1906 and 1931
NEW JERSEY DEPARTMENT OF EN CN 402, TRI	Sanborn Atlases. This one has part	ticularly nice porch trim.
Q X:		
RSE		general Survey bibliography for full
If M	citations.	
Ž	NATIONAL PROJECTOR PLACENCE TO	
į	NATIONAL REGISTER ELIGIBILITY	
	Meets NR Criteria as: Object Site Structure	
		omination Filed - Date
		O.E Date
	Does Not Meet NR Criteria	
	RSEY DEPARTMENT OF ENVIRONMENTAL PROTECTION OF NEW JERSEY HERITAGE	SURVEY HAMILTON TOWNSHIP 0112
LISTING	G SURVEY FORM	DATE1/87
	· - · · · · · · · · · · · · · ·	

/84	Mays Landing HD, Hamilton Townshi	P, NEG. FILE # 012-30
	Atlantic County, NJ	DOROTHY I MAYS LANDING , QUAD , QUAD
		RT 352
		MAP'B'
	·	E 755
		72 × 33 × 31 × 31
		MAIN ST ATLANTIC AV
AGE		WEYMOUTH ROAD
RIT		RT 40
Y HE		MAP O
L PROTECTION, OFFICE OF NEW JERSEY HERITAGE RSEY 08625 (609) 292 - 2028		
W JE	ADDRESS/DESCRIPTION: 12 Hudson Street	This house like its neighbor is a two
OF NE - 2028	and a half story ell shaped house	. The end of its gable roof faces the
CE 0	street and contains a small Gothi bays wide and aluminium siding. m	c window. The street facade is two ostly in white, covers the exterior.
I, OFFICE (609) 292	Part of the one story porch that	originally crossed the facade and part
N. (5)	of the side has been enclosed. O supported by chamfered posts with	stick style balustrade between them.
CTIC 3625		
OTE Y 08		
L PROTECTIC		
NME, 'NE		
/IRO	ORIGINAL USE: Residence CONDITION: Good	CURRENT USE: Residence INTEGRITY: Fair
OF ENVIRONME P., TRENTON, NEW	SIGNIFICANCE:	
T OF 102, 1	style to the others in this row o	es from about 1890 and is similar in finith three houses. All incorporate
MEN CN 4	Gothic and Italianate elements in houses are all shown as two story	a manner typical of their time. These
ART	Sanborn Atlases.	awerrings on the 1900 and 1991
NEW JERSEY DEPARTMENT OI CN 402,		
SEY	REFERENCES: See general survey	Bibliography for full citations.
/ JER	REPERENCES. See general survey	bibliography for full citations.
NEW		
	NATIONAL REGISTER ELIGIBILITY	
	☑ Meets NR Criteria as: ☐ Object ☐ Site ☐ Structure	🖾 Part of a District
	•	omination Filed — Date
	• • • • • • • • • • • • • • • • • • • •	O.E Date
, ,]	Does Not Meet NR Criteria	
	ERSEY DEPARTMENT OF ENVIRONMENTAL PROTECTION E OF NEW JERSEY HERITAGE	SURVEY HAMILTON TOWNSHIP 0112
J		

DATE __1/87

0112-318

PHOTO

LISTING SURVEY FORM

DPF-185B 5/84

DPF 5/84	85B

PHOTO Mays Landing HD, Hamilton Township, Atlantic County, NJ

INVENT		0112	-319
NEG. FII	E# 01	2-31	
DOROTHY! QUAD	DHAJ EYAM DAUQ	HNG	
1 to	137" ST	ST ST ST ST ST ST ST ST ST ST ST ST ST S	RT 332 MAP "B"
TAKE LEKA		AIN ST	RT.
WEYMOUTH ROAD		мРс	MAPA
RT 40	MAP D		\$ 4 2 -
St. St.			T THE

ADDRESS/DESCRIPTION:

17 Abbott St. This two and a half story rectangular shaped house has a steep gable roof with cross gables on the side. gable end facing the street and the cross gable contain arch topped windows with drip moulds. The other windows are two over two double hung sash surrounded by wooden frames with moulded lintels. colored wood clapboards cover the exterior and there is a one story porch across the facade which has replacement posts. The main entrance is in the south bay of the facade.

ORIGINAL USE:	
CONDITION:	

Residence

Excellent

CURRENT USE: INTEGRITY:

Residence

SIGNIFICANCE:

Abbott Street was opened in about 1891 and this house dates from shortly after that time. It is a very good example of a medium sized house of the late nineteenth century, and is also typical of the original condition of many houses in this neighborhood. This is shown on both the 1906 and 1931 Sanborn atlases as a two story dwelling with porch on the front.

REFERENCES	٠.

See General Survey Bibliography for Full Citations.

NATIONAL REGISTER ELIGIBILITY

Meets NR Criteria as:	☐ Object ☐ Site	☐ Structure	Part of a District	•
Already Listed - Date		Nor	mination Filed — Date	
SHPO Opinion - Date		D.O).E Date	

Does Not Meet NR Criteria

W JERSEY DEPARTMENT OF ENVIRONMENTAL PROTECTION OFFICE OF NEW JERSEY HERITAGE

SURVEY HAMILTON TOWNSHIP 0112

DATE $_{1/87}$

LISTING SURVEY FORM

L PROTECTION, OFFICE OF NEW JERSEY HERITAGE (609) 292 - 2028 CN 402, TRENTON, NEW JERSEY 08625 **NEW JERSEY DEPARTMENT OF ENVIRONME**

DPF-185B	РНОТО	INVENTORY	0112-320
5/84	Mays Landing HD, Hamilton Township, Atlantic County, NJ	NEG. FILE # MAP DOROTHY MAYS QUAD G	LANDING LUAD RT = 32
	-	LA ARTHUR STATE OF THE STATE OF	WAD .R.
TAGE		WEYMOUTH ROAD	MAIN ST ATLANTIC AVE
JERSEY HERI		RT 40	
L PROTECTION, OFFICE OF NEW JERSEY HERITAGE JERSEY 08625 (609) 292 - 2028	ADDRESS/DESCRIPTION: 21 Abbott St This hous neighbor and is two and a half stories. The gable roof has a cross gable on the arch topped windows with drip moulds. double hung sash surrounded by wood fra front pediment contains sawn work and plintel tops the moulded lintels on the one story porch across the facade has a scrolled brackets. Pink asbestos siding trim is in plum and blue.	high with a two side and the permose with moulded bendant and a screen second story from spindle frieze	bay wide facade. ediments contain e two over two d lintels. The colled sawn ont windows. A and open
VIRONME NTON, NEW		CURRENT USE: INTEGRITY:	Residence Fair
NEW JERSEY DEPARTMENT OF EN	SIGNIFICANCE: Like the house next door, thi Abbott Street was opened in 1891. It a with front porch on both the 1906 and I current renovations were done through t program in about 1983.	appears as a two 1931 Sanborn atla	story dwelling ases. The
NEW JERSEY I	REFERENCES: Ref: Atlantic Co. Recor Survey Bibliography for Full Citations.	ed, Nov. 15, 198	4; See General
	NATIONAL REGISTER ELIGIBILITY		
	•	of a District Filed — Date te	•

W JERSEY DEPARTMENT OF ENVIRONMENTAL PROTECTION OFFICE OF NEW JERSEY HERITAGE

SURVEY HAMILTON TOWNSHIP 0112

LISTING SURVEY FORM

Does Not Meet NR Criteria

DATE __1/87

DPF-185B 5/84	РНОТО		2-335
5/64	Mays Landing HD, Hamilton Townshi Atlantic County, NJ	P, NEG. FILE # 012-11 OROTHY! MAYS LANDING QUAD QUAD	हा न 52
		LA ST ST ST ST ST ST ST ST ST ST ST ST ST	MAP B
		MAIN ST MAP'C	ATLANTIC AVE
HERITAGE		RT 40 RAD	CAL OF EGG 14
V JERSEY	ADDRESS/DESCRIPTION:		
L PROTECTION, OFFICE OF NEW JERSEY HERITAGE RSEY 08625 (609) 292 - 2028	304 Mill St. This with gable roof. Its ridge line roofed dormer projects on both sibalustrade between square columns windows are three over one double wide and the main entrance is in	des. A recessed porch has a supporting the roof. Most of hung sash. The facade is tw	d a shed wooden of the
VIRONME LPROTECTION NTON, NEW JERSEY 08625			
VIRONME NTON, NEW	ORIGINAL USE: Residence CONDITION: Excellent	CURRENT USE: Resider INTEGRITY: Good	nce
MENT OF EN CN 402, TREI	SIGNIFICANCE:	l of many built in the 1920s,	, both in
NEW JERSEY DEPARTMENT OF ENVIRONME CN 402, TRENTON, NE	REFERENCES: See general survey	Bibliography for full citati	ions.
NEW JEH			
	NATIONAL REGISTER ELIGIBILITY		
	☑ Meets NR Criteria as: ☐ Object ☐ Site ☐ Structure		
		O.E Date	
	☐ SHPO Opinion — Date ☐ D. ☐ Does Not Meet NR Criteria	V.S Valu	
	RSEY DEPARTMENT OF ENVIRONMENTAL PROTECTION OF NEW JERSEY HERITAGE	SURVEY HAMILTON TOWNSHIP 01	12
LISTING	SURVEY FORM	DATE 1/87	

DPF-185B 5/84	РНОТО	INVENTORY # 0112-33 NEG. FILE # 013-12	6
	Mays Landing HD, Hamilton Townsh Atlantic County, NJ	DORDTHY MAYS LANDING	
			7 352 AP "B"
	•	AIN ST	RT ATTIC AVE
AGE		MEYMOUTH THE MAP'S"	MAP
RSEY HERIT		MAP D'	F 1
PROTECTION, OFFICE OF NEW JERSEY HERITAGE SEY 08625 (609) 292 - 2028	this rectangular shaped house is four bays wide and white alumini windows are two over two double one bay and is topped with a sma	e ridge line of the gable roof that a parallel to the street. The factors are siding covers the exterior. The hung sash and the main entrance is all rectangular transom. A two bays	ade is he s in
VIRONMEPROTECTION, 0 NTON, NEWLERSEY_08625 (60	porch has a shed roof.		
IME NEW JER			
	ORIGINAL USE: Residence CONDITION: Good	CURRENT USE: Residence INTEGRITY: Fair	
RTMENT OF EN CN 402, TREI	SIGNIFICANCE: This was originally a Sanborn atlases of 1906 and 1931 of the century.	two family house as shown on the . The house dates from near the	turn
NEW JERSEY DEPARTMENT OF EN CN 402, TRE	REFERENCES: See general surve	ey Bibliography for full citations	•
Z	NATIONAL REGISTER ELIGIBILITY		
	Meets NR Criteria as: Object Site Structur		
	•	Nomination Filed — Date D.O.E. — Date	
	Does Not Meet NR Criteria		
	RSEY DEPARTMENT OF ENVIRONMENTAL PROTECTION OF NEW JERSEY HERITAGE	SURVEY HAMILTON TOWNSHIP 0112	
	G SURVEY FORM	DATE1/87	

DPF-185B 5/84	PHOTO Mays Landing HD, Hamilton Townsh	ip, INVENTO	# 013-13
	Atlantic County, NJ	DORDHY! N	LAYS LANDING QUAD RT 352
	-	To the letter of	MAP B
3E		WEYMOUTU	MAIN ST ATLANTIC AVI
PROTECTION, OFFICE OF NEW JERSEY HERITAGE SEY 08625 (609) 292 - 2028		ROAD RT 40	AP D'
F NEW JERS 2028	gable roof with its ridge line pa		t. The facade is
I, OFFICE OF NI (609) 292 - 2028	three bays wide and white wood cl the windows are replacements and double hung sash. A shed roofed	some are probably s	ix over six wood
OTECTION, 7 08625 (•		
r JER			
VVIRONM ENTON, N	ORIGINAL USE: Residence CONDITION: Good	CURRENT USE: INTEGRITY:	Residence Good
RTMENT OF EN CN 402, TREI	SIGNIFICANCE: This house appears to describe as a two story dwelling with porce and is a typical example this neighborhood near the end of	ch across the facade Le of the fairly sim	on the 1906 and ple houses built in
NEW JERSEY DEPARTMENT OF ENVIRONME CN 402, TRENTON, NE	REFERENCES: See general survey	y Bibliography for f	ull citations.
Z	NATIONAL REGISTER ELIGIBILITY		
	✓ Meets NR Criteria as: ☐ Object ☐ Site ☐ Structure		•
		Nomination Filed — Date	
į), O.E Date	
. <u>.</u> 1	Does Not Meet NR Criteria		
	RSEY DEPARTMENT OF ENVIRONMENTAL PROTECTION OF NEW JERSEY HERITAGE	SURVEY HAMILTON TO	WNSHIP 0112
I ICTINI	G SURVEY FORM	DATE1/87	

DPF-185B 5/84	PHOTO	INVENTORY # 0112-338
	Mays Landing HD, Hamilton Township Atlantic County, NJ	DORDTHY I MAYS LANDING,
		QUAD QUAD RT 352
		MAP B
		MAIN ST ATLANTIC AN
ш		MEYMOUTH S MAP'C" MAF
ITAG		ROAD C
HER	•	MAP O
PROTECTION, OFFICE OF NEW JERSEY HERITAGE SEY 08625 (609) 292 · 2028		
W JEI	ADDRESS/DESCRIPTION:	
OF NEV	320 Mill St. Whit cover the exterior of this bungal	te wood clapboards and wood shingle
E OF	1920s. It has a steep pitch gabl	Le roof with knee braces and a gable The facade is three bays wide and the
, OFFICE (609) 292	main entrance is in the central b	pay within a recessed porch. Square
ON, O	columns support the front edge of	the porch roof.
ECTI 8625		
_ 0		
ROJEY		
PROT		
¥ JER		
¥ JER	Residence ORIGINAL USE: Excellent	Residence CURRENT USE: Excellent
NVIRONME ENTON, NEW JER	ORIGINAL USE: Excellent CONDITION:	CURRENT USE: Excellent INTEGRITY:
NVIRONME ENTON, NEW JER	ORIGINAL USE: Excellent CONDITION: SIGNIFICANCE: This is shown as a one	CURRENT USE: Excellent
NVIRONME ENTON, NEW JER	ORIGINAL USE: Excellent CONDITION: SIGNIFICANCE: This is shown as a one atlas. It is a very good example	CURRENT USE: Excellent INTEGRITY: story dwelling on the 1931 Sanborn
NVIRONME ENTON, NEW JER	ORIGINAL USE: Excellent CONDITION: SIGNIFICANCE: This is shown as a one atlas. It is a very good example	CURRENT USE: Excellent INTEGRITY: story dwelling on the 1931 Sanborn
NVIRONME ENTON, NEW JER	ORIGINAL USE: Excellent CONDITION: SIGNIFICANCE: This is shown as a one atlas. It is a very good example or early 1930s.	CURRENT USE: Excellent INTEGRITY: story dwelling on the 1931 Sanborn of a bungalow built in the late 1920s
NVIRONME ENTON, NEW JER	ORIGINAL USE: Excellent CONDITION: SIGNIFICANCE: This is shown as a one atlas. It is a very good example or early 1930s.	CURRENT USE: Excellent INTEGRITY: story dwelling on the 1931 Sanborn
NVIRONME ENTON, NEW JER	ORIGINAL USE: Excellent CONDITION: SIGNIFICANCE: This is shown as a one atlas. It is a very good example or early 1930s. See general survey	CURRENT USE: Excellent INTEGRITY: story dwelling on the 1931 Sanborn of a bungalow built in the late 1920s
¥ JER	ORIGINAL USE: Excellent CONDITION: SIGNIFICANCE: This is shown as a one atlas. It is a very good example or early 1930s. See general survey	CURRENT USE: Excellent INTEGRITY: story dwelling on the 1931 Sanborn of a bungalow built in the late 1920s
NVIRONME ENTON, NEW JER	ORIGINAL USE: Excellent CONDITION: SIGNIFICANCE: This is shown as a one atlas. It is a very good example or early 1930s. See general survey REFERENCES: NATIONAL REGISTER ELIGIBILITY	CURRENT USE: Excellent INTEGRITY: story dwelling on the 1931 Sanborn of a bungalow built in the late 1920s. Bibliography for full citations.
NVIRONME ENTON, NEW JER	ORIGINAL USE: Excellent CONDITION: SIGNIFICANCE: This is shown as a one atlas. It is a very good example or early 1930s. See general survey REFERENCES: NATIONAL REGISTER ELIGIBILITY Meets NR Criteria as: Object Site Structure	CURRENT USE: Excellent INTEGRITY: story dwelling on the 1931 Sanborn of a bungalow built in the late 1920s. Bibliography for full citations.
NVIRONME ENTON, NEW JER	ORIGINAL USE: Excellent CONDITION: SIGNIFICANCE: This is shown as a one atlas. It is a very good example or early 1930s. See general survey REFERENCES: NATIONAL REGISTER ELIGIBILITY Meets NR Criteria as: Object Site Structure Already Listed - Date	CURRENT USE: Excellent INTEGRITY: story dwelling on the 1931 Sanborn of a bungalow built in the late 1920s Bibliography for full citations.
NEW JERSEY DEPARTMENT OF ENVIRONME CN 402, TRENTON, NEW JER	ORIGINAL USE: Excellent CONDITION: SIGNIFICANCE: This is shown as a one atlas. It is a very good example or early 1930s. See general survey REFERENCES: NATIONAL REGISTER ELIGIBILITY Meets NR Criteria as: Object Site Structure Already Listed - Date SHPO Opinion - Date Does Not Meet NR Criteria	CURRENT USE: Excellent INTEGRITY: story dwelling on the 1931 Sanborn of a bungalow built in the late 1920s. Bibliography for full citations.
NEW JERSEY DEPARTMENT OF ENVIRONME CN 402, TRENTON, NEW JER	ORIGINAL USE: Excellent CONDITION: SIGNIFICANCE: This is shown as a one atlas. It is a very good example or early 1930s. See general survey REFERENCES: NATIONAL REGISTER ELIGIBILITY Meets NR Criteria as: Object Site Structure Already Listed - Date	CURRENT USE: Excellent INTEGRITY: story dwelling on the 1931 Sanborn of a bungalow built in the late 1920s. Bibliography for full citations.

DPF-185B 5/84

DPF-1858 5/84	РНОТО		INVENTORY	
3/64	Mays Landing HD Atlantic County	, Hamilton Township,	NEG. FILE #	'S LANDING ,
		,	QUAD	QUAD RT 332
) Ex	MAP'B'
		-	ELA	
				MAIN ST ATLANTIC AVE
e E			WEYMOUTH ROAD	MAP'S SELLEN
RITA			RT 40	
EY HE			MAF	O'O'
L PROTECTION, OFFICE OF NEW JERSEY HERITAGE RSEY 08625 (609) 292 - 2028	A DDRESS (DESCRIPTION)		No.	THE STATE OF THE S
: NEW	ADDRESS/DESCRIPTION: angle of Mill	326 Mill St. This two	o and a half story	house at the
CE OF 92 - 20	to the street.	The facade is three within a one story po	bays wide and the	main entrance is
I, OFFICE OF NI (609) 292 - 2028	is supported be sawn balustrad	by heavy turned columns	with open bracket	s and there is a
110N, 25 ((
OTEC'		•		
L PR				
VIRONME L PROTECTIC NTON, NEW JERSEY 08625				
RONM ON, N	ORIGINAL USE:	Residence	CURRENT USE:	Residence
ENVI	SIGNIFICANCE:	ellent	INTEGRITY:	Excellent
T OF 402, T	This the 1931 atlas	s house is shown on the s with a porch. It appe	ears to date from	about 1880, but
TMEN	Victorian colo	be many new materials ors of cream, blue and	red. This is show	n on both the
NEW JERSEY DEPARTMENT OF ENVIRONME CN 402, TRENTON, NEI		Sanborn atlases and micon the 1870s maps.	ght be the house s	hown near this
SEY D		.		
v JER	REFERENCES:	See general survey Bil	ollography for ful	1 citations.
NE.				

NATIONAL REGISTER ELIGIBILITY	
Meets NR Criteria as: Object Site	☐ Structure
Already Listed - Date	☐ Nomination Filed — Date
SHPO Opinion - Date	□ D.O.E Date
☐ Does Not Meet NR Criteria	

W JERSEY DEPARTMENT OF ENVIRONMENTAL PROTECTION OFFICE OF NEW JERSEY HERITAGE

SURVEY HAMILTON TOWNSHIP 0112

LISTING SURVEY FORM

DATE __1/87

DPF-1858 5/84	PHOTO Mays Landing HD, Hamilton Township	INVENTORY # 0112-340 NEG. FILE # 012-16
	Atlantic County, NJ	DORUTHY I MAYS LANDING QUAD QUAD RT 352
	-	THE THE THE THE THE THE THE THE THE THE
CE		MEYMOUTH THAP'S MAP'S MA
ERSEY HERITA		RT 40 MAP D
PROTECTION, OFFICE OF NEW JERSEY HERITAGE SEY 08625 (609) 292 - 2028	rear has a gable roof with ridge asphalt siding covers the exteri the windows on the second floor	is two story house with a wing at the line parallel to the street. Green for. The facade is three bays wide and are six over one double hung sash. The pofed one story porch which is partially
PROTECTION JERSEY 08625		
VIRONME NTON, NEW	ORIGINAL USE: Residence CONDITION: Good -	CURRENT USE: Residence INTEGRITY: Fair
NEW JERSEY DEPARTMENT OF ENVIRONME PROTECTION CN 402, TRENTON, NEW JERSEY 08625	with a porch on the 1931 Sanborn	porch on the 1906 Sanborn atlas and atlas, indicating that it was built may also be one of the houses shown on
EW JERSEY DI	REFERENCES: See general surve	ey Bibliography for full citations.
Z	NATIONAL REGISTER ELIGIBILITY	
	Meets NR Criteria as: ☐ Object ☐ Site ☐ Structur	
	•	Nomination Filed - Date D.O.E Date
	☐ Does Not Meet NR Criteria	2.V.J DEIV
	RSEY DEPARTMENT OF ENVIRONMENTAL PROTECTION OF NEW JERSEY HERITAGE	SURVEY HAMILTON TOWNSHIP 0112
I ISTINO	G SURVEY FORM	DATE1/87

☐ D.O.E. - Date____

DATE __1/87

SURVEY HAMILTON TOWNSHIP 0112

☐ SHPO Opinion — Date _____
☐ Does Not Meet NR Criteria

OFFICE OF NEW JERSEY HERITAGE

LISTING SURVEY FORM

W JERSEY DEPARTMENT OF ENVIRONMENTAL PROTECTION

DPF-185B 5/84	РНОТО	INVENTORY # 0112-342
5/64	Mays Landing HD, Hamilton Township, Atlantic County, NJ	NEG. FILE # 013-18 MAP DORDHY! MAYS LANDING QUAD QUAD
		RT 332 MAP 'B'
ERITAGE		WEYMOUTH THAP'C" MAP
JERSEY HI	ADDRESS (DESCRIPTION)	MAP D
PROTECTION, OFFICE OF NEW JERSEY HERITAGE SEY 08625 (609) 292 - 2028	ADDRESS/DESCRIPTION: half stories high and three bays with its ridge line parallel to the street line on the facade. The windows are sash and light tan asbestos siding dark red.	vernacular Gothic house is two and a ide. The main roof is a gable with eet. A cross gable breaks the roof re six over six double hung wooden covers the exterior. The trim is
VIRONME	ORIGINAL USE: Residence CONDITION: Good	CURRENT USE: Residence INTEGRITY: Fair
NEW JERSEY DEPARTMENT OF EN CN 402, TREI	with a porch on the facade (now mis This may be the house shown in appr	porch on the 1906 Sanborn Atlas and ssing) on the 1931 Sanborn atlas. roximately this position on the 1870s an alteration to the original house.
NEW JERSEY DEI	REFERENCES: See general survey H	Bibliography for full citations.
2	NATIONAL REGISTER ELIGIBILITY	
	•	Part of a District mination Filed — Date DE. — Date
Ī	☐ Does Not Meet NR Criteria	
	RSEY DEPARTMENT OF ENVIRONMENTAL PROTECTION OF NEW JERSEY HERITAGE	SURVEY HAMILTON TOWNSHIP 0112
LISTING	G SURVEY FORM	DATE

DPF-185B	РНОТО	INVENTORY	/# 0112-343
1TAGE	Mays Landing HD, Hamilton Township, Atlantic County, NJ	NEC EUE	013-19
ERSEY HEF		MA	O N
VIRONMEPROTECTION, OFFICE OF NEW JERSEY HERITAGE NTON, NEW JERSEY 08625 (609) 292 - 2028	ADDRESS/DESCRIPTION: 411 Mill St. This and is a rectangular shape. It a the century. White aluminium sid windows are replacements. A one has a frieze composed of square s facade is two bays wide.	ing covers the exteri story porch across th	near the turn of or and the ne facade and side
VIRONME NTON, NEW	ORIGINAL USE: Residence CONDITION: Excellent	CURRENT USE: INTEGRITY:	Residence Good
NEW JERSEY DEPARTMENT OF EN CN 402, TREI	Deed records indicate to the turn of the century. The 190 a boat house at the river bank, a shown on this site on the 1931 mandouse no longer exists. The 1870 road, bridge and riverbank have to this house is typical of many in noteworthy, and the house is a lagrange of the state 8 map shows a house of the configuration of the configuration of the present of the same of the configuration of t	on this site with of the house house. The boat here, but the me. The shape of trim is Street bridge.	
	NATIONAL REGISTER ELIGIBILITY		
	☑ Meets NR Criteria as: ☐ Object ☐ Site ☐ Structure		
		omination Filed — Date	
	☐ SHPO Opinion — Date ☐ D	.O.E Date	-

W JERSEY DEPARTMENT OF ENVIRONMENTAL PROTECTION OFFICE OF NEW JERSEY HERITAGE

Does Not Meet NR Criteria

SURVEY HAMILTON TOWNSHIP 0112

LISTING SURVEY FORM

	Mays Landing HD, Hamilton Township		FILE # 013-20
	Atlantic County, NJ	DOROTHY	April Dispersed
		QUAD	RT 332
		74 1	MAP B
		1/6	ST E ST WAS
	-		E 1 1 1 1
			THE REPORT OF TH
			TAIN ST ATLANTIC AVE
9	·	WEYMOUT	
TAC		ROAD	
ERI		RT 40	
PROTECTION, OFFICE OF NEW JERSEY HERITAGE JERSEY 08625 (609) 292 - 2028			MAP O N
RSE			
v JE	ADDRESS/DESCRIPTION:		
% EV	Masonic Lodge. T	his two story buil	ding appears to have
OF NE - 2028	been built in Greek Revival style	e, but that may ha	ve been an alteration
CE (for the Masonic Lodge. Blue wood are wood pilasters on the facade	sningles cover t which is three ba	ne exterior and there
FF1	a low pitch gable with its end to	oward the street.	, s wree. The root is
0,8			
F10P			
EC.]	•		
201 3Y (
RSE			
(<u>73</u> 11			
1.			
	ORIGINAL USE: Store	CURRENT USE	: Magania Hall
	ORIGINAL USE: Store CONDITION: Good	CURRENT USE INTEGRITY:	: Masonic Hall Fair
ENVIRONME RENTON, NEW	CONDITION: Good SIGNIFICANCE:	INTEGRITY:	Fair
ENVIRONME RENTON, NEW	CONDITION: Good SIGNIFICANCE: The building, which was	INTEGRITY: s the company stor	Fair e of the cotton mill
ENVIRONME RENTON, NEW	CONDITION: Good SIGNIFICANCE: The building, which was across the street, dates from principle.	INTEGRITY: s the company stor for to the 1880s.	e of the cotton mill One local source
ENVIRONME RENTON, NEW	CONDITION: Good SIGNIFICANCE: The building, which was across the street, dates from prisays that it was moved from across a store in that location. Accord	INTEGRITY: s the company stor for to the 1880s. ss the street, and ling to the 150th	e of the cotton mill One local source the 1870s maps show Anniversary book, the
ENVIRONME RENTON, NEW	CONDITION: Good SIGNIFICANCE: The building, which was across the street, dates from prisays that it was moved from across a store in that location. Accord Well's Cornet Band of Mays Landin	INTEGRITY: s the company stor for to the 1880s. ss the street, and ling to the 150th ag formed in 1888	e of the cotton mill One local source the 1870s maps show Anniversary book, the and had its
ENVIRONME RENTON, NEW	CONDITION: Good SIGNIFICANCE: The building, which was across the street, dates from prisays that it was moved from across a store in that location. Accord	INTEGRITY: s the company stor for to the 1880s. ss the street, and ling to the 150th ag formed in 1888	e of the cotton mill One local source the 1870s maps show Anniversary book, the and had its
ENVIRONME RENTON, NEW	CONDITION: Good SIGNIFICANCE: The building, which was across the street, dates from prisays that it was moved from across a store in that location. Accord Well's Cornet Band of Mays Landin headquarters in the second floor Continuation Sheet -	INTEGRITY: s the company stor for to the 1880s. ss the street, and ling to the 150th ng formed in 1888 of the building.	Fair e of the cotton mill One local source the 1870s maps show Anniversary book, the and had its The band gave - To
ENVIRONME RENTON, NEW	CONDITION: Good SIGNIFICANCE: The building, which was across the street, dates from prisays that it was moved from across a store in that location. Accord Well's Cornet Band of Mays Landin headquarters in the second floor Continuation Sheet - REFERENCES: 250th Anniversary	INTEGRITY: s the company stor for to the 1880s. s the street, and ling to the 150th ng formed in 1888 of the building. Book, maps as not	Fair e of the cotton mill One local source the 1870s maps show Anniversary book, the and had its The band gave - To
ENVIRONME RENTON, NEW	CONDITION: Good SIGNIFICANCE: The building, which was across the street, dates from prisays that it was moved from across a store in that location. Accord Well's Cornet Band of Mays Landin headquarters in the second floor Continuation Sheet -	INTEGRITY: s the company stor for to the 1880s. s the street, and ling to the 150th ng formed in 1888 of the building. Book, maps as not	Fair e of the cotton mill One local source the 1870s maps show Anniversary book, the and had its The band gave - To
FENVIRONME TRENTON, NEW	SIGNIFICANCE: The building, which was across the street, dates from prisays that it was moved from across a store in that location. Accord Well's Cornet Band of Mays Landin headquarters in the second floor Continuation Sheet - REFERENCES: 250th Anniversary survey Bibliography for full citaters.	INTEGRITY: s the company stor for to the 1880s. s the street, and ling to the 150th ng formed in 1888 of the building. Book, maps as not	Fair e of the cotton mill One local source the 1870s maps show Anniversary book, the and had its The band gave - To
ENVIRONME RENTON, NEW	CONDITION: Good SIGNIFICANCE: The building, which was across the street, dates from prisays that it was moved from across a store in that location. Accord Well's Cornet Band of Mays Landin headquarters in the second floor Continuation Sheet - REFERENCES: 250th Anniversary	INTEGRITY: s the company stor for to the 1880s. s the street, and ling to the 150th ng formed in 1888 of the building. Book, maps as not	Fair e of the cotton mill One local source the 1870s maps show Anniversary book, the and had its The band gave - To
ENVIRONME RENTON, NEW	SIGNIFICANCE: The building, which was across the street, dates from prisays that it was moved from across a store in that location. Accord Well's Cornet Band of Mays Landin headquarters in the second floor Continuation Sheet - REFERENCES: 250th Anniversary survey Bibliography for full cital	INTEGRITY: s the company stor for to the 1880s. ss the street, and ling to the 150th ng formed in 1888 of the building. Book, maps as not	Fair e of the cotton mill One local source the 1870s maps show Anniversary book, the and had its The band gave - To
ENVIRONME RENTON, NEW	SIGNIFICANCE: The building, which was across the street, dates from prisays that it was moved from across a store in that location. Accord Well's Cornet Band of Mays Landin headquarters in the second floor Continuation Sheet - REFERENCES: 250th Anniversary survey Bibliography for full cital NATIONAL REGISTER ELIGIBILITY Meets NR Criteria as: Object Site Structure	INTEGRITY: s the company stor for to the 1880s. ss the street, and ling to the 150th ng formed in 1888 of the building. Book, maps as not ations.	e of the cotton mill One local source the 1870s maps show Anniversary book, the and had its The band gave - To ed; See general
ENVIRONME RENTON, NEW	SIGNIFICANCE: The building, which was across the street, dates from prisays that it was moved from across a store in that location. Accord Well's Cornet Band of Mays Landin headquarters in the second floor Continuation Sheet - REFERENCES: Survey Bibliography for full citated Mays Landing Survey Bibliography for full citated Mays Landing Survey Bibliography for full citated Mational Register Eligibility Meets NR Criteria as: Object Site Structure Already Listed - Date	INTEGRITY: s the company stor for to the 1880s. s the street, and ling to the 150th ng formed in 1888 of the building. Book, maps as not ations. Part of a District Nomination Filed - Date	Fair e of the cotton mill One local source the 1870s maps show Anniversary book, the and had its The band gave - To ed; See general
ENVIRONME RENTON, NEW	SIGNIFICANCE: The building, which was across the street, dates from prisays that it was moved from across a store in that location. Accord Well's Cornet Band of Mays Landin headquarters in the second floor Continuation Sheet - REFERENCES: 250th Anniversary survey Bibliography for full citated. NATIONAL REGISTER ELIGIBILITY Meets NR Criteria as: Object Site Structure Already Listed - Date SHPO Opinion - Date	INTEGRITY: s the company stor for to the 1880s. ss the street, and ling to the 150th ng formed in 1888 of the building. Book, maps as not ations.	Fair e of the cotton mill One local source the 1870s maps show Anniversary book, the and had its The band gave - To ed; See general
NEW JERSEY DEPARTMENT OF ENVIRONME CN 402, TRENTON, NEW	SIGNIFICANCE: The building, which was across the street, dates from prisays that it was moved from across a store in that location. Accord Well's Cornet Band of Mays Landin headquarters in the second floor Continuation Sheet - REFERENCES: 250th Anniversary survey Bibliography for full cital NATIONAL REGISTER ELIGIBILITY Meets NR Criteria as: Object Site Structure Already Listed - Date SHPO Opinion - Date Does Not Meet NR Criteria	INTEGRITY: s the company stor for to the 1880s. s the street, and ling to the 150th ng formed in 1888 of the building. Book, maps as not ations. Part of a District Nomination Filed - Date	Fair e of the cotton mill One local source the 1870s maps show Anniversary book, the and had its The band gave - To ed; See general
NEW JERSEY DEPARTMENT OF ENVIRONME	SIGNIFICANCE: The building, which was across the street, dates from prisays that it was moved from across a store in that location. Accord Well's Cornet Band of Mays Landin headquarters in the second floor Continuation Sheet - REFERENCES: 250th Anniversary survey Bibliography for full citated. NATIONAL REGISTER ELIGIBILITY Meets NR Criteria as: Object Site Structure Already Listed - Date SHPO Opinion - Date	INTEGRITY: s the company stor for to the 1880s. s the street, and ling to the 150th ng formed in 1888 of the building. Book, maps as not ations. Part of a District Nomination Filed - Date	Fair e of the cotton mill One local source the 1870s maps show Anniversary book, the and had its The band gave - To ed; See general

INVENTORY # 0112-344 NEG. FILE # 013-20

Mays Landing HD, Hamilton Township, Atlantic County, NJ

Continuation of Significance for #344: concerts from the balcony of the building. It is presently the Masonic Hall. This appears as a two story store with porch across the facade on both the 1906 and 1931 Sanborn atlases.

OPF-185B	РНОТО	INVI	ENTORY # 0112-345
,,,,,	Mays Landing HD, Hamilton Townsh Atlantic County, NJ	ip,	FILE # 013-21
	•		RT 332
		\\\\\\\\\\\\\\\\\\\\\\\\\\\\\\\\\\\\\\	MP'B'
			MAIN ST ATLANTIC AV
AGE		WEYMON ROAD	MAP C C MAP
ЕУ НЕКІТ	•	RT 40	MAP D
JERS			
PROTECTION, OFFICE OF NEW JERSEY HERITAGE SEY 08625 (609) 292 - 2028	ADDRESS/DESCRIPTION: 506-508 Mill St has a gable roof with its ridge facade is five bays wide and the across the facade. The windows This appears to date from the covers the exterior.	e line parallel to nere is a one story s are six over six	porch with shed roof double hung sash.
T10N, 25 (
PROTECTION PRESEY 08625	·		
PRERSE			
*			
VVIRONME ENTON, NEW	ORIGINAL USE: Residence CONDITION: Good	CURRENT USI	E: Res/Comm.
	SIGNIFICANCE:		
NEW JERSEY DEPARTMENT OF EN CN 402, TRI	This building was for Landing Water Power Company, as had a store in one half and a clike that of most properties of and the construction date is used as a house on this site owned.	nd since the turn of the ling in the other than the cotton mill incertain. The 1870	of the century it has er. The deed record, s difficult to follow s maps show that there
ew Jersey De	the town's richest citizens. Mays Landing, it is difficult	Since Iszard owned to know where his o	many properties in
Z	NATIONAL REGISTER ELIGIBILITY		
	Meets NR Criteria as: Object Site Struc	ture Part of a District	
		Nomination Filed — Date	
	☐ SHPO Opinion — Date	D.O.E Date	
	RSEY DEPARTMENT OF ENVIRONMENTAL PROTECTION OF NEW JERSEY HERITAGE	SURVEY HAMILTON	N TOWNSHIP 0112
	G SURVEY FORM	DATE1/87	

DPF-185B 5/84

DPF-185B 5/84	PHOTO	INVENTORY # 0112-346 NEG. FILE # 013-22
	Mays Landing HD, Hamilton Township, Atlantic County, NJ	DOROTHY! MAYS LANDING, QUAD QUAD
		RT 332
		TE MAP B'
		FE TO THE REAL PROPERTY OF THE PARTY OF THE
		MAD ST ATEANTIC AVE
AGE		WEYMOUTH THE MAP'C" MAP
ERIT	<u>.</u>	RT 40
SEY H		MAP O
v jer	ADDRESS/DESCRIPTION:	
F NEV 2028	510-512 Mill St. A front and side largely obscures the	large addition on the first floor e original facade of this building.
I, OFFICE OF NI (609) 292 - 2028	street and was four bays wide. The	with the ridgeline parallel to the e portion of the old building which
ł, OFF (609)	is visible is covered with red asb	estos slaing.
PROTECTION, OFFICE OF NEW JERSEY HERITAGE SEY 08625 (609) 292 - 2028		
ROTE EY 08		
_ P		
AME NE		
VIRONMEPROTECTIC NTON, NEW 1ERSEY 08625	ORIGINAL USE: Residence CONDITION: Good	CURRENT USE: Commercial INTEGRITY: Poor
	SIGNIFICANCE: This is shown as a pair of dwellin	gs with porch across the facade on
ENT C	as belonging to the R.D. Wood Co (ases. This may be the building shown the cotton mill, or Mays Landing
ARTM C	Water Power Company, then across t	he street) on the 1870s maps.
r DEP	·	
ERSE	REFERENCES: See general survey	Bibliography for full citations.
NEW JERSEY DEPARTMENT OF EN CN 402, TRE		
	NATIONAL REGISTER ELIGIBILITY	
	Meets NR Criteria as: □ Object □ Site □ Structure	
	•	mination Filed — DateE. — Date
	☐ Does Not Meet NR Criteria	
	RSEY DEPARTMENT OF ENVIRONMENTAL PROTECTION OF NEW JERSEY HERITAGE	SURVEY HAMILTON TOWNSHIP 0112
I ISTINO	G SURVEY FORM	DATE1/87

DATE __1/87

LISTING SURVEY FORM

INVENTORY #

0112 - 348

PHOTO

DPF-185B

DATE __1/87

LISTING SURVEY FORM

Mays Landing HD, Hamilton Township, Atlantic County, NJ

Continuation of significance for 349: worth. At that time, according to the 1870s maps, he lived in this house with his wife Ann. According to one source this was the home of members of the Rape family as late as the 1920s when two elderly people lived here. At that time the house still did not have indoor plumbing. Shortly after that Louis Gardet, a World War I French flying ace purchased the property. Gardet married a local Mays Landing woman and they restored the building and added stucco to the exterior. At this point it was called the Lafayette Inn. This is shown as a two story store without a front porch on the 1931 Sanborn atlas.

DPF-1858	РНОТО	INVENTO	
5/84	Mays Landing HD, Hamilton Township Atlantic County, NJ	NEG. FIL	E # 013-21 MAYS LANDING QUAD
	·	GOAD	RT 332
	-	Letter Letter	MAP B'
			MAIN ST ATLANTIC AVE
ERITAGE	-	WEYMOUTH ROAD RT 40	MAP C CI
ERSEY H			MP O
PROTECTION, OFFICE OF NEW JERSEY HERITAGE SEY 08625 (609) 292 - 2028	ADDRESS/DESCRIPTION: Block 736 - lot l was originally a two and a half s obscured by new addition at side	- Mays Landing Liquistory house. Most of and commercial alte	of the house is now
ECTION, OFF 18625 (609)	•		
PROTI SEY 0			
, JER			
IVIRONMEPROTECTIC ENTON, NEW JERSEY 08625	ORIGINAL USE: Residence CONDITION: Good	CURRENT USE: INTEGRITY:	Commercial Poor
AENT OF EN CN 402, TRE	SIGNIFICANCE: This house, accord	ling to local source	s was built at the
CN 40	World War II industrial town of E site.	Selcoville and later	moved to this
EPARTMENT CN 40		Selcoville and later	moved to this
IEW JERSEY DEPARTMENT CN 40	site.	Selcoville and later	moved to this
NEW JERSEY DEPARTMENT OF EN CN 402, TRE	REFERENCES: Maps, See general	Selcoville and later	moved to this
NEW JERSEY DEPARTMENT CN 40	REFERENCES: Maps, See general citations. NATIONAL REGISTER ELIGIBILITY Meets NR Criteria as: Object Site Structure	Selcoville and later survey Bibliography	moved to this
NEW JERSEY DEPARTMENT CN 40	REFERENCES: Maps, See general citations. NATIONAL REGISTER ELIGIBILITY Meets NR Criteria as: Object Site Structure Already Listed - Date	selcoville and later survey Bibliography Part of a District Commination Filed - Date	moved to this for full
NEW JERSEY DEPARTMENT CN 40	REFERENCES: Maps, See general citations. NATIONAL REGISTER ELIGIBILITY Meets NR Criteria as: Object Site Structure Already Listed — Date	survey Bibliography	moved to this for full
NEW JERSEY DEPARTN	REFERENCES: Maps, See general citations. NATIONAL REGISTER ELIGIBILITY Meets NR Criteria as: Object Site Structure Already Listed — Date	survey Bibliography Part of a District Commination Filed - Date	for full
NEW JERSEY DEPARTA	REFERENCES: Maps, See general citations. NATIONAL REGISTER ELIGIBILITY Meets NR Criteria as: Object Site Structure Already Listed — Date	selcoville and later survey Bibliography Part of a District Commination Filed - Date	for full

DPF-1858	РНОТО	INVENTORY # 0112-	351
5/84	Mays Landing HD, Hamilton Township, Atlantic County, NJ	NEG. FILE # 013-27 MAP DORDTHY MAYS LANDING QUAD QUAD	
			RT 332
	_	THE TOTAL TO	MAP "B"
		MAIN ST	ATLANTIC AV
SEY HERITAGE		MEYMOUTH ROAD RT 40 MAP 'D'	S EGO HANDON
JER		N. S.	
PROTECTION, OFFICE OF NEW JERSEY HERITAGE SEY 08625 (609) 292 - 2028	ADDRESS/DESCRIPTION: Block 736 - lot 20 story house has a gable roof with covered with grey asphalt siding. the entrance is in the central bay hood. Most of the windows are six pairs or triples.	The facade is three bays wide beneath a gable roofed brack	It is e and eted
W JER			
VIRONME NTON, NE	ORIGINAL USE: Uncertain CONDITION: Good	CURRENT USE: Res/Comm INTEGRITY: Fair	•
NEW JERSEY DEPARTMENT OF EN CN 402, TRE	SIGNIFICANCE: Although it might appear this building is a very recent add	to be older, local sources salition to the street.	ay that
NEW JERSEY DI	REFERENCES: Maps, See general scitations.	survey Bibliography for full	
_	NATIONAL REGISTER ELIGIBILITY		
	☐ Meets NR Criteria as: ☐ Object ☐ Site ☐ Structure	☐ Part of a District	
		mination Filed — Date	
	SHPO Opinion - Date D.0	D.E Date	
	☑ Does Not Meet NR Criteria		
	RSEY DEPARTMENT OF ENVIRONMENTAL PROTECTION OF NEW JERSEY HERITAGE	SURVEY HAMILTON TOWNSHIP 0112	
LISTING	SURVEY FORM	DATE1/87	

OPF-185B 5/84	PHOTO Mays Landing HD, Hamilton Township	INVENTOR NEG EU E	RY # 0112-352 5 # 013-28
	Atlantic County, NJ		DHICHAL EYAL
		LA TELL	RT 352 MAP "B"
			MAIN STO ATENTIC AVE
SEY HERITAGE		RT 40	AP O
V JER	ADDRESS/DESCRIPTION:		*
_ PROTECTION, OFFICE OF NEW JERSEY HERITAGE JERSEY 08625 (609) 292 - 2028	Block 736 lot 19 - clapboards cover the exterior of appears to date from about 1890. street and is ell shaped with a t windows are two over two double h the facade and one side and has s	It has a gable roof two bay facade on the nung sash. A one sto	story house which with one end to street. The ory porch crosses
IVIRONME PRO INTON, NEW JERSEN	ORIGINAL USE: Residence CONDITION: Fair	CURRENT USE: INTEGRITY:	Residence Good
	SIGNIFICANCE: This ell shaped house i Landing and throughout South Jers features, and probably dates from	s similar to many ot ey. It retains many	thers in Mays
NEW JERSEY DEPARTMENT OF EN CN 402, TRE	REFERENCES: Maps, See general citations.	survey Bibliography	of full
_	NATIONAL REGISTER ELIGIBILITY		
	Meets NR Criteria as: Object Site Structure	Part of a District	
		Nomination Filed — Date	
		0.O.E Date	
	☐ Does Not Meet NR Criteria		
	RSEY DEPARTMENT OF ENVIRONMENTAL PROTECTION OF NEW JERSEY HERITAGE	SURVEY HAMILTON TO	WNSHIP 0112

DATE __1/87

LISTING SURVEY FORM

DPF-185B 5/84	PHOTO	INVENTORY # 0112-353
5/64	Mays Landing HD, Hamilton Township Atlantic County, NJ	QUAD QUAD
	-	MAD .B.
CE		MAIN ST ATLANTIC AV
ERSEY HERITA		MAP o
PROTECTION, OFFICE OF NEW JERSEY HERITAGE SEY 08625 (609) 292 - 2028	Estellville Rd. on the 1931 Atlas cottage with gerkinhead roof. When and the windows are six over one	St Here Mill St. becomes This is a one story ell shaped ite wood clapboards cover the exterior double hung sash. The end of the ell le and the door is below a gable roofed
IVIRONME PROTECTIO		
😤		
IVIRONME ENTON, NEW	ORIGINAL USE: Residence CONDITION: Excellent	CURRENT USE: Residence INTEGRITY: Excellent
PARTMENT OF ENVIRONME CN 402, TRENTON, NEW	CONDITION: Excellent SIGNIFICANCE: This is a very good exa this type of small house appears	INTECRITY. Residence
NEW JERSEY DEPARTMENT OF ENVIRONME CN 402, TRENTON, NEW	CONDITION: Excellent SIGNIFICANCE: This is a very good exathis type of small house appears this one is evidence of the devel in the early twentieth century.	mple of a 1925-1930 cottage. Although frequently throughout the survey area.
NEW JERSEY DEPARTMENT OF ENVIRONME CN 402, TRENTON, NEW	CONDITION: Excellent SIGNIFICANCE: This is a very good exathis type of small house appears this one is evidence of the devel in the early twentieth century. REFERENCES: Maps, See general	INTEGRITY: Residence Excellent mple of a 1925-1930 cottage. Although frequently throughout the survey area, opment that occurred along Mill Street
NEW JERSEY DEPARTMENT OF ENVIRONME CN 402, TRENTON, NEW	SIGNIFICANCE: This is a very good exathis type of small house appears this one is evidence of the devel in the early twentieth century. REFERENCES: Citations. Maps, See general citations. NATIONAL REGISTER ELIGIBILITY Meets NR Criteria as: Object: Site Structure Already Listed - Date D	INTEGRITY: Excellent mple of a 1925-1930 cottage. Although frequently throughout the survey area, opment that occurred along Mill Street survey Bibliography for full
NEW JERSEY DEPARTMENT OF EN	SIGNIFICANCE: This is a very good exathis type of small house appears this one is evidence of the devel in the early twentieth century. REFERENCES: Citations. Maps, See general citations. NATIONAL REGISTER ELIGIBILITY Meets NR Criteria as: Object: Site Structure Already Listed - Date D SHPO Opinion - Date D Does Not Meet NR Criteria	INTEGRITY: Excellent mple of a 1925-1930 cottage. Although frequently throughout the survey area, opment that occurred along Mill Street survey Bibliography for full Part of a District formination Filed - Date
NEW JERSEY DEPARTMENT OF EN CN 402, TRE	SIGNIFICANCE: This is a very good exathis type of small house appears this one is evidence of the devel in the early twentieth century. REFERENCES: Citations. Maps, See general citations. NATIONAL REGISTER ELIGIBILITY Meets NR Criteria as: Object: Site Structure Already Listed - Date D	INTEGRITY: Excellent mple of a 1925-1930 cottage. Although frequently throughout the survey area, opment that occurred along Mill Street survey Bibliography for full Part of a District formination Filed - Date

DPF-1858 5/84	РНОТО		ENTORY # 01	12-354
., .	Mays Landing HD, Hamilton Township, Atlantic County, NJ	ORAF QUA	HY I MAYS LANDING	
	-	144	13.11 ST LE	RI 332
36		WEYMO ROAD	MAIN MAIN	ST ATLANTIC AVE
ERSEY HERITA(RT 40	MAP TO	SES TO THE OWN THE SES OF THE SES
_PROTECTION, OFFICE OF NEW JERSEY HERITAGE JERSEY 08625 (609) 292 - 2028	ADDRESS/DESCRIPTION: 937 Mill St. This stories high with a gambrel roof front and rear. The facade is thre within a one bay wide entrance por columns support the gabled pediment floor of the exterior is covered with the first floor exterior is formstone.	rom which shed to bays wide and ch in the central to f the entran with light green	dormers project the main ereal bay. Place porch.	ject on both ntrance is ain Doric The upper
IVIRONME ENTON, NEW	ORIGINAL USE: Residence CONDITION: Excellent	CURRENT US INTEGRITY:	E: Reside Excell	
NEW JERSEY DEPARTMENT OF EN CN 402, TRI	SIGNIFICANCE: According to local source during World War I and was moved to Sanborn 1931 atlas. The Dutch Colconstruction of "period" houses du	o this side. T onial style was	his house is very popula	on the
NEW JERSEY L	REFERENCES: See general survey citations.	Bibliography fo	r full	
_	NATIONAL REGISTER ELIGIBILITY			
	☑ Meets NR Criteria as: ☐ Object ☐ Site ☐ Structure			
	☐ Already Listed — Date ☐ No☐ SHPO Opinion — Date ☐ D.C	mination Filed — Date		-
A	☐ Does Not Meet NR Criteria	/.b. — Date	atem (AATT cominaterment)	
	RSEY DEPARTMENT OF ENVIRONMENTAL PROTECTION OF NEW JERSEY HERITAGE	SURVEY HAMILTO	N TOWNSHIP 0	112
I ISTIN	C SLIDVEY FORM	DATE 1/87		

DPF-1858 5/84	PHOTO	INVENTORY # 0112-355
3/6-	Mays Landing HD, Hamilton Township, Atlantic County, NJ	DORBTHY! MAYS LANDING,
	·	CAUD DAUD
		MAP B
	-	1 1 1 1 1 1 1 1 1 1 1 1 1 1 1 1 1 1 1
		MAIN ST ATLANTIC AVE
CE		WEYMOUTH THAP'S MAP'S
ERITA	·	RT40
EY H		MAP O N
JERS	A DDR ESS (DESCRIPTION)	
: NEW		is Dutch Colonial Revival house is two from which shed dormers project on both
CE OF 92 - 20	front and rear. The facade is thr	ee bays wide and the main entrnce is rch in the central bay. Plain Doric
OFFI 509) 2	dolumns support the gabled pedime	nt of the entrance porch. The upper with red wood shingle and the first
TION, 25 (floor exterior is formstone.	men ica wood chengic and the little
L PROTECTION, OFFICE OF NEW JERSEY HERITAGE JERSEY 08625 (609) 292 - 2028	·	
PR(ERSE)	·	
EV 1		
Z -		
5 E	ORIGINAL USE: Residence	CURRENT USE: Residence
ENVIRONME FRENTON, NEW	ORIGINAL USE: Residence CONDITION: Excellent SIGNIFICANCE:	CURRENT USE: Residence INTEGRITY: Excellent
NT OF ENVIRO 402, TRENTON	CONDITION: Excellent SIGNIFICANCE: According to local sour Belcoville during World War I and	INTEGRITY: Excellent ces this house was built at nearby later moved to this site. This house
TMENT OF ENVIRO CN 402, TRENTON	CONDITION: Excellent SIGNIFICANCE: According to local source Belcoville during World War I and appears as a two story dwelling of another "period" house constructed	INTEGRITY: Excellent ces this house was built at nearby later moved to this site. This house n the 1930 Sanborn Atlas. This is d in the early twentieth century in
DEPARTMENT OF ENVIRO CN 402, TRENTON	CONDITION: Excellent SIGNIFICANCE: According to local source Belcoville during World War I and appears as a two story dwelling of	INTEGRITY: Excellent ces this house was built at nearby later moved to this site. This house n the 1930 Sanborn Atlas. This is d in the early twentieth century in
SEY DEPARTMENT OF ENVIRO CN 402, TRENTON	CONDITION: Excellent SIGNIFICANCE: According to local sour Belcoville during World War I and appears as a two story dwelling o another "period" house constructed the Dutch Colonial Revival style.	INTEGRITY: Excellent ces this house was built at nearby later moved to this site. This house n the 1930 Sanborn Atlas. This is d in the early twentieth century in
W JERSEY DEPARTMENT OF ENVIRO CN 402, TRENTON	CONDITION: Excellent SIGNIFICANCE: According to local sour Belcoville during World War I and appears as a two story dwelling o another "period" house constructed the Dutch Colonial Revival style.	INTEGRITY: Excellent ces this house was built at nearby later moved to this site. This house n the 1930 Sanborn Atlas. This is d in the early twentieth century in
NEW JERSEY DEPARTMENT OF ENVIRO CN 402, TRENTON	CONDITION: Excellent SIGNIFICANCE: According to local sour Belcoville during World War I and appears as a two story dwelling of another "period" house constructed the Dutch Colonial Revival style. REFERENCES: See general survey citations.	INTEGRITY: Excellent ces this house was built at nearby later moved to this site. This house n the 1930 Sanborn Atlas. This is d in the early twentieth century in
NEW JERSEY DEPARTMENT OF ENVIRO CN 402, TRENTON	CONDITION: Excellent SIGNIFICANCE: According to local sour Belcoville during World War I and appears as a two story dwelling o another "period" house constructed the Dutch Colonial Revival style. REFERENCES: See general survey citations. NATIONAL REGISTER ELIGIBILITY	INTEGRITY: Excellent ces this house was built at nearby later moved to this site. This house in the 1930 Sanborn Atlas. This is d in the early twentieth century in Bibliography for full
NEW JERSEY DEPARTMENT OF ENVIRO CN 402, TRENTON	SIGNIFICANCE: According to local sour Belcoville during World War I and appears as a two story dwelling o another "period" house constructed the Dutch Colonial Revival style. REFERENCES: See general survey citations. NATIONAL REGISTER ELIGIBILITY Meets NR Criteria as: Object Site Structure	INTEGRITY: Excellent ces this house was built at nearby later moved to this site. This house in the 1930 Sanborn Atlas. This is d in the early twentieth century in Bibliography for full
NEW JERSEY DEPARTMENT OF ENVIRO CN 402, TRENTON	CONDITION: Excellent SIGNIFICANCE: According to local sour Belcoville during World War I and appears as a two story dwelling o another "period" house constructed the Dutch Colonial Revival style. REFERENCES: See general survey citations. NATIONAL REGISTER ELIGIBILITY Meets NR Criteria as: Object Site Structure Already Listed - Date N	INTEGRITY: Excellent ces this house was built at nearby later moved to this site. This house in the 1930 Sanborn Atlas. This is d in the early twentieth century in Bibliography for full
NEW JERSEY DEPARTMENT OF EN CN 402, TRI	CONDITION: Excellent SIGNIFICANCE: According to local sour Belcoville during World War I and appears as a two story dwelling o another "period" house constructed the Dutch Colonial Revival style. REFERENCES: See general survey citations. NATIONAL REGISTER ELIGIBILITY Meets NR Criteria as: Object Site Structure Already Listed - Date No	INTEGRITY: Excellent ces this house was built at nearby later moved to this site. This house in the 1930 Sanborn Atlas. This is is doing the early twentieth century in Bibliography for full Part of a District commination Filed - Date
NEW JERSEY DEPARTMENT OF EN CN 402, TRI	CONDITION: Excellent SIGNIFICANCE: According to local sour Belcoville during World War I and appears as a two story dwelling of another "period" house constructed the Dutch Colonial Revival style. REFERENCES: See general survey citations. NATIONAL REGISTER ELIGIBILITY Meets NR Criteria as: Object Site Structure Already Listed - Date NO DOES Not Meet NR Criteria	INTEGRITY: Excellent ces this house was built at nearby later moved to this site. This house in the 1930 Sanborn Atlas. This is doing in the early twentieth century in Bibliography for full Part of a District commination Filed - Date

/ 04	Mays Landing HD, Hamilton Townshi	NEG. FILE # 014 03
	Atlantic County, NJ	DOROTHY! MAYS LANDING
	·	QUAD QUAD
!		RT 332
		MAP B
		TE ST E ST MAD B
	_	(E) 1 23 1 25 1
	-	\\\\\\\\\\\\\\\\\\\\\\\\\\\\\\\\\\\\\\
		MAIN ST ATLANTIC AVE
<u>ы</u>		MAPA MAPA
AG		ROAD
ZT.		RT 40
HE		MAP O
3X		MAP
RSE		
画	A DDD FGG/DFGGD TOWN	(V)
E	ADDRESS/DESCRIPTION: 927 Mill Rd Ti	nis Dutch Colonial Revival house is two
Z 87	stories high with a gambrel roof	from which shed dormers project on both
0.2	front and rear. The facade is the	ree bays wide and the main entrance is
10E	dolumns support the gabled media	porch in the central bay. Plain Doric
FF.	dolumns support the gabled pedin	ment of the entrance porch. The upper is with dark green wood shingle and the
<u>,</u> 8	first floor exterior is formstor	e with dark green wood shingle and the
PROTECTION, OFFICE OF NEW JERSEY HERITAGE SEY 08625 (609) 292 - 2028		
CT 362	·	
OS		
EY EY		
2 2		
- 	1	
ਜ਼ ₁		
IE VEV JE		
N, NEW JE	Residence	gyppyw ygr. Pogidongo
IRONME TON, NEW JE	ORIGINAL USE: Residence	CURRENT USE: Residence
NVIRONME ENTON, NEW JE	CONDITION: Excellent	CURRENT USE: Residence INTEGRITY: Excellent
F ENVIRONME JPROTECTIC TRENTON, NEW JERSEY 08625	CONDITION: Excellent SIGNIFICANCE: According to local sou	INTEGRITY: Excellent arces this house was built at nearby
r of Environme 02, trenton, new je	CONDITION: Excellent SIGNIFICANCE: According to local sou Belcoville during World War I ar	INTEGRITY: Excellent arces this house was built at nearby ad later moved to this site. This house
ENT OF ENVIRONME N 402, TRENTON, NEW JE	CONDITION: Excellent SIGNIFICANCE: According to local sou Belcoville during World War I ar appears to be on the 1931 Sanbor	INTEGRITY: Excellent arces this house was built at nearby ad later moved to this site. This house an atlas as a two story dwelling. It is
TMENT OF ENVIRONME CN 402, TRENTON, NEW JE	CONDITION: Excellent SIGNIFICANCE: According to local sou Belcoville during World War I ar appears to be on the 1931 Sanbor almost identical to the other tw	INTEGRITY: Excellent arces this house was built at nearby ad later moved to this site. This house
ARTMENT OF ENVIRONME CN 402, TRENTON, NEW JE	CONDITION: Excellent SIGNIFICANCE: According to local sou Belcoville during World War I ar appears to be on the 1931 Sanbor	INTEGRITY: Excellent arces this house was built at nearby ad later moved to this site. This house an atlas as a two story dwelling. It is
DEPARTMENT OF ENVIRONME CN 402, TRENTON, NEW JE	CONDITION: Excellent SIGNIFICANCE: According to local sou Belcoville during World War I ar appears to be on the 1931 Sanbor almost identical to the other tw	INTEGRITY: Excellent arces this house was built at nearby ad later moved to this site. This house an atlas as a two story dwelling. It is
Y DEPARTMENT OF ENVIRONME CN 402, TRENTON, NEW JE	CONDITION: Excellent SIGNIFICANCE: According to local sou Belcoville during World War I ar appears to be on the 1931 Sanbor almost identical to the other tw houses.	INTEGRITY: Excellent arces this house was built at nearby ad later moved to this site. This house an atlas as a two story dwelling. It is
RSEY DEPARTMENT OF ENVIRONME CN 402, TRENTON, NEW JE	CONDITION: Excellent SIGNIFICANCE: According to local sou Belcoville during World War I ar appears to be on the 1931 Sanbor almost identical to the other tw houses.	INTEGRITY: Excellent arces this house was built at nearby ad later moved to this site. This house an atlas as a two story dwelling. It is
JERSEY DEPARTMENT OF ENVIRONME CN 402, TRENTON, NEW JE	CONDITION: Excellent SIGNIFICANCE: According to local sou Belcoville during World War I ar appears to be on the 1931 Sanbor almost identical to the other tw houses.	INTEGRITY: Excellent arces this house was built at nearby ad later moved to this site. This house an atlas as a two story dwelling. It is no "period" Dutch Colonial Revival
EW JERSEY DEPARTMENT OF ENVIRONME CN 402, TRENTON, NEW JE	CONDITION: Excellent SIGNIFICANCE: According to local sou Belcoville during World War I ar appears to be on the 1931 Sanbor almost identical to the other tw houses.	INTEGRITY: Excellent arces this house was built at nearby ad later moved to this site. This house a atlas as a two story dwelling. It is no "period" Dutch Colonial Revival
NEW JERSEY DEPARTMENT OF ENVIRONME CN 402, TRENTON, NEW JE	CONDITION: SIGNIFICANCE: According to local sou Belcoville during World War I ar appears to be on the 1931 Sanbor almost identical to the other two houses. REFERENCES: See general survey citations.	INTEGRITY: Excellent arces this house was built at nearby ad later moved to this site. This house an atlas as a two story dwelling. It is no "period" Dutch Colonial Revival
NEW JERSEY DEPARTMENT OF ENVIRONME CN 402, TRENTON, NEW JE	CONDITION: Excellent SIGNIFICANCE: According to local sou Belcoville during World War I ar appears to be on the 1931 Sanbor almost identical to the other tw houses.	INTEGRITY: Excellent arces this house was built at nearby ad later moved to this site. This house an atlas as a two story dwelling. It is no "period" Dutch Colonial Revival
NEW JERSEY DEPARTMENT OF ENVIRONME CN 402, TRENTON, NEW JE	CONDITION: SIGNIFICANCE: According to local sou Belcoville during World War I ar appears to be on the 1931 Sanbor almost identical to the other two houses. REFERENCES: See general survey citations. NATIONAL REGISTER ELIGIBILITY	INTEGRITY: Excellent arces this house was built at nearby and later moved to this site. This house in atlas as a two story dwelling. It is no "period" Dutch Colonial Revival by Bibliography for full
NEW JERSEY DEPARTMENT OF ENVIRONME CN 402, TRENTON, NEW JE	CONDITION: SIGNIFICANCE: According to local sou Belcoville during World War I ar appears to be on the 1931 Sanbor almost identical to the other two houses. REFERENCES: See general survey Citations. NATIONAL REGISTER ELIGIBILITY Meets NR Criteria as: Object	INTEGRITY: Excellent arces this house was built at nearby and later moved to this site. This house in atlas as a two story dwelling. It is no "period" Dutch Colonial Revival By Bibliography for full The Part of a District
NEW JERSEY DEPARTMENT OF ENVIRONME CN 402, TRENTON, NEW JE	CONDITION: SIGNIFICANCE: According to local sou Belcoville during World War I ar appears to be on the 1931 Sanbor almost identical to the other two houses. REFERENCES: See general survey citations. NATIONAL REGISTER ELIGIBILITY Meets NR Criteria as: Object Site Structure Already Listed - Date	INTEGRITY: Excellent arces this house was built at nearby and later moved to this site. This house in atlas as a two story dwelling. It is no "period" Dutch Colonial Revival By Bibliography for full Part of a District Nomination Filed - Date
NEW JERSEY DEPARTMENT OF ENVIRONME CN 402, TRENTON, NEW JE	CONDITION: SIGNIFICANCE: According to local sour Belcoville during World War I are appears to be on the 1931 Sanbord almost identical to the other two houses. REFERENCES: See general survey Citations. NATIONAL REGISTER ELIGIBILITY Meets NR Criteria as: Object Site Structure Already Listed - Date SHPO Opinion - Date	INTEGRITY: Excellent arces this house was built at nearby and later moved to this site. This house in atlas as a two story dwelling. It is no "period" Dutch Colonial Revival By Bibliography for full The Part of a District
NEW JERSEY DEPARTMENT O CN 402,	CONDITION: SIGNIFICANCE: According to local sour Belcoville during World War I are appears to be on the 1931 Sanbord almost identical to the other two houses. REFERENCES: See general survey Citations. NATIONAL REGISTER ELIGIBILITY Meets NR Criteria as: Object Site Structure Already Listed - Date Object Ship Ship Opinion - Date Object Objec	INTEGRITY: Excellent arces this house was built at nearby and later moved to this site. This house in atlas as a two story dwelling. It is no "period" Dutch Colonial Revival By Bibliography for full Part of a District Nomination Filed - Date
NEW JERSEY DEPARTMENT O ➤ CN 402,	CONDITION: SIGNIFICANCE: According to local sour Belcoville during World War I are appears to be on the 1931 Sanbord almost identical to the other two houses. REFERENCES: See general survey Citations. NATIONAL REGISTER ELIGIBILITY Meets NR Criteria as: Object Site Structure Already Listed - Date SHPO Opinion - Date Does Not Meet NR Criteria RSEY DEPARTMENT OF ENVIRONMENTAL PROTECTION	INTEGRITY: Excellent arces this house was built at nearby and later moved to this site. This house in atlas as a two story dwelling. It is no "period" Dutch Colonial Revival by Bibliography for full are Part of a District Nomination Filed - Date D.O.E Date
NEW JERSEY DEPARTMENT O ➤ CN 402,	CONDITION: SIGNIFICANCE: According to local sour Belcoville during World War I are appears to be on the 1931 Sanbord almost identical to the other two houses. REFERENCES: See general survey Citations. NATIONAL REGISTER ELIGIBILITY Meets NR Criteria as: Object Site Structure Already Listed - Date Object Ship Ship Opinion - Date Object Objec	INTEGRITY: Excellent arces this house was built at nearby and later moved to this site. This house in atlas as a two story dwelling. It is no "period" Dutch Colonial Revival By Bibliography for full Part of a District Nomination Filed - Date

DPF-185B 5/84 **PHOTO**

0112-356

DPF-185B	РНОТО	INVENTORY # 0112-357
5/84	Mays Landing HD, Hamilton Township, Atlantic County, NJ	NEG. FILE # U14-U4 MAP DOROTHY I MAYS LANDING.
		DOROTHY I MAYS LANDING OALD OALD RT 352
		MAP B
		MAIN ST ATLANTIC AVE
(2)		MAP C MAP
LAGI		ROAD PARTY OF THE PROPERTY OF
_ PROTECTION, OFFICE OF NEW JERSEY HERITAGE • ERSEY 08625 (609) 292 - 2028	•	RT 40 RT AO
EY H		MAP D
ERS		
EW J		ood clapboards cover the exterior of
OF N 2028	this T-shaped two story house with has two over two windows and gable	Gothic architectural influence. It roofs with the end at the bottom of
ICE (the T facing the street. The edge	s of the wing facing the street are
OFF (909)		ss the front and sides of the front heavy turned posts with open brackets
S	·	
ECT 0862		
ROT EY (
ERS		
VIRONME NTON, NEW	ORIGINAL USE: Residence	CURRENT USE: Residence
WIR	CONDITION: Good	INTEGRITY: Excellent
FEP, TRI		te from about 1880. This house is
NT C	shown on the 1931 Sanborn atlas in today. The open bracket millwork,	approximately the same plan as the Gothic window, and the gable
CP		identify the period in which this
PAR	nouse was built.	
Y DI		
ERSE	REFERENCES: See general survey citations.	Bibliography for full
NEW JERSEY DEPARTMENT OF EN CN 402, TREI	citations.	
Ž	NATIONAL REGISTER ELIGIBILITY	
	•	52n . 6 m
	Meets NR Criteria as: ☐ Object ☐ Site ☐ Structure ☐ Already Listed — Date ☐ Nor	nination Filed — Date
		D.E. — Date
	Does Not Meet NR Criteria	
	RSEY DEPARTMENT OF ENVIRONMENTAL PROTECTION	SURVEY HAMILTON TOWNSHIP 0112
OFFICE	OF NEW JERSEY HERITAGE	
		DATE1/87

DPF-1858 5/84	РНОТО	INVENTORY # 0112-35	8
3/0-1	Mays Landing HD, Hamilton Township, Atlantic County, NJ	DORDTHY! MAYS LANDING.	
		QUAD QUAD	T 332
		TE E E E	AP "B"
		Ety. 1 55	
			ATLANTIC AVE
A GE		WEYMOUTH THE ROAD	MAP
PROTECTION, OFFICE OF NEW JERSEY HERITAGE SEY 08625 (609) 292 - 2028		RT40 PA	() A
ERSEY			
EW JE	ADDRESS/DESCRIPTION: 911 Mill St. This	two and a half story house is t	hree
4, OFFICE OF NI (609) 292 - 2028	<pre>bays wide and has two over two wi parallel to the street and is bro</pre>	ndows. Its gable roof has a rid ken by a cross gable on the fron	geline t.
FFICE 9) 292	Light yellow asbestos siding cove the front has a hip roof.	rs the exterior. A one story po	rch on
0N, 0			
recti 08625			
PROT			
'A JEF			
VIRONMEPROTECTIC NTON, NEW JERSEY 08625	ORIGINAL USE: Residence	CURRENT USE: Residence	
NVIR ENTO	CONDITION: Good	INTEGRITY: Residence	
. OF E	SIGNIFICANCE: This house appears to deappears on the 1931 Sanborn Atlas	ate from about 1880-1890. This	
MEN1 CN 4	are a Gothic influence in the des		gabie
PART			
EY DE			
NEW JERSEY DEPARTMENT OF EN CN 402, TRE	REFERENCES: See general survey citations.	Bibliography for full	
Z	NATIONAL REGISTER ELIGIBILITY		
	☑ Meets NR Criteria as: ☐ Object ☐ Site ☐ Structure	⊠ Part of a District	
	Already Listed - Date No		
	☐ SHPO Opinion — Date ☐ D. ☐ Does Not Meet NR Criteria	O.E Date	
	RSEY DEPARTMENT OF ENVIRONMENTAL PROTECTION OF NEW JERSEY HERITAGE	SURVEY HAMILTON TOWNSHIP 0112	
OLLICE	OF IND WIERDET REMITAGE	Y	

DPF-185B	РНОТО	INVENTORY	
5/84	Mays Landing HD, Hamilton Township Atlantic County, NJ	NEG. FILE # DOROTHY; MAY QUAD	S LANDING QUAD
		LA FEE	MAP B
/ HERITAGE		WEYMOUTH ROAD RT 40	MAIN ST TATLANTIC AVE
NEW JERSEN 128	ADDRESS/DESCRIPTION: 903 Mill St The this two and a half story gable in	ere is a cross gable of	on the front of se. White
PROTECTION, OFFICE OF NEW JERSEY HERITAGE SEY 08625 (609) 292 · 2028	aluminum siding covers the exteri windows but some two over two dou Swquare posts on brick piers supp the front. The main entrance doc	or and there are many able hung wooden sash oort a hip roofed one	y replacement windows remain. story porch acros
PROTECTIORSEY 08625			
VIRONME JPROTECTIC NTON, NEW JERSEY 08625	ORIGINAL USE: Residence CONDITION: Excellent	CURRENT USE: INTEGRITY:	Residence Fair
NEW JERSEY DEPARTMENT OF ENV CN 402, TREN	SIGNIFICANCE: This house is shown on influence is evident in the skywa small Gothic window in the attic	rd movement of the cr	as. The Gothic
NEW JERSEY	REFERENCES: See general survey citations.	Bibliography for ful	.1
_	NATIONAL REGISTER ELIGIBILITY		
	☐ SHPO Opinion — Date ☐ D	Part of a District Commination Filed — Date	
,] <i>N</i> JE	Does Not Meet NR Criteria CRSEY DEPARTMENT OF ENVIRONMENTAL PROTECTION		
OFFICE	E OF NEW JERSEY HERITAGE	SURVEY HAMILTON TOW	NSHIP 0112
I ICTINA	C CLIDVEY FORM	DATE 1/87	

DPF-1858 5/84	РНОТО	INVENTO	
0 , 0 .	Mays Landing HD, Hamilton Township, Atlantic County, NJ	MAP	E# 014-07 MAYS LANDING
	·	QUAD	QUAD RT 352
		136 11	
		1 Park	MAP B
	-	EN A	1751
			MAIN ST ATLANTIC AV
			MAP C MAP
AGE		ROAD	
ERIT	-	RT 40	E A
у н			MAP D
ERSE			
PROTECTION, OFFICE OF NEW JERSEY HERITAGE SEY 08625 (609) 292 - 2028	ADDRESS/DESCRIPTION:	le reef with annual	
, OFFICE OF NI (609) 292 - 2028	823 Mill St. A gab end to the street, tops this two a	nd a half storv ho	use with two over
CE (two double hung wooden sash window balustrade crosses the two bay wid	S. A hip roofed r	orch with sawn
OFF!	roof forms a hood above the entran	ce. Grey asbestos	siding covers the
S. S	exterior.		
3CTI 8625			
Y O			
, PR			
. A.			
N. Z.			
NVIRONME LPROTECTIC ENTON, NEW JERSEY 08625	ORIGINAL USE: Residence CONDITION: Good	CURRENT USE: INTEGRITY:	Residence Good
EN TRE	SIGNIFICANCE:		
AENT OF EN CN 402, TRE	This is shown as a two so Atlas. This is a common design from	om the late ninete	enth and early
MEN CN,	twentieth centuries, utilizing a sarchitectural detail of that era.	imple, yet efficie	nt design and basic
NEW JERSEY DEPARTMENT OF EN CN 402, TRI	architectural detail of that era.		
Dep	•		
SEY	REFERENCES: See general survey i		
/ JER	REFERENCES: See general survey I citations.	Bibliography for f	ull
NEW			
	NATIONAL REGISTER ELIGIBILITY		
	Meets NR Criteria as: □ Object □ Site □ Structure	☑ Part of a District	•
	Already Listed - Date Nor	mination Filed — Date	
	• • • • • • • • • • • • • • • • • • • •).E Date	
	Does Not Meet NR Criteria		
	RSEY DEPARTMENT OF ENVIRONMENTAL PROTECTION OF NEW JERSEY HERITAGE	SURVEY HAMILTON T	OWNSHIP 0112
	G SURVEY FORM	DATE 1/87	
-WI 1 11/1		valu — —	

	Mays Landing HD, Hamilton Township	NEG. FILE # 014-08
	Atlantic County, NJ	DORTHY! MAYS LANDING
	· ·	QUAD QUAD
		RT 332
		36
		TE MAP B
		1 1 1 1
	•	
		A R
		MAIN ST ATLANTIC AVE
		MAP
95		WEYMOUTH
¥		ROAD TO
R		RT40 PETAO E
HE		MAP'O
يخ		
RSI		
JE I		
≥	ADDRESS/DESCRIPTION:	aig two and a half story house has a
Z 8	gable roof with its ridge line pa	nis two and a half story house has a arallel to the street. The house is
OF 20	two bases wide and its two over t	two windows have moulded lintels. A
)2.		the facade and part of the south side.
FI(Grey asphalt or asbestos siding of	
9 6	Gley asphalt of aspestos staring t	overs the exterior.
PROTECTION, OFFICE OF NEW JERSEY HERITAGE SEY 08625 (609) 292 - 2028		
FT0	•	
EC. 86.	·	
TC 0		
PR		
1. SR:		
7		
E		
Σ Z		
20	ORIGINAL USE: Residence	CURRENT USE: Residence
Environme Renton, ne	CONDITION: Good -	INTEGRITY: Good
F ENVIRONME CROTECTIC TRENTON, NEW JERSEY 08625	SIGNIFICANCE:	•
	This house is shown on	the 1931 Sanborn Atlas. The simple
F &	architrave trim above the windows	and the gable returns of the roof
 _ "		
三 ス		ch has lost much of its integrity with
TMENT OI CN 402,	highlight this simple house, which the addition of the asphalt siding	
ARTME CN		
EPARTME CN		
Y DEPARTMEI CN		
SEY DEPARTME	the addition of the asphalt sidir	ng.
ERSEY DEPARTME CN	the addition of the asphalt sidir REFERENCES: See general survey	
W JERSEY DEPARTME CN	the addition of the asphalt sidir	ng.
NEW JERSEY DEPARTME CN	the addition of the asphalt sidir REFERENCES: See general survey	ng.
NEW JERSEY DEPARTMENT O	the addition of the asphalt sidir REFERENCES: See general survey citations.	ng.
NEW JERSEY DEPARTME CN	the addition of the asphalt sidir REFERENCES: See general survey	ng.
NEW JERSEY DEPARTME CN	REFERENCES: See general survey citations. NATIONAL REGISTER ELIGIBILITY	g Bibliography for full
NEW JERSEY DEPARTME CN	REFERENCES: See general survey citations. NATIONAL REGISTER ELIGIBILITY Meets NR Criteria as: Object Site Structure	Bibliography for full Part of a District
NEW JERSEY DEPARTME CN	REFERENCES: See general survey citations. NATIONAL REGISTER ELIGIBILITY Meets NR Criteria as: Object Site Structure	g Bibliography for full
NEW JERSEY DEPARTME CN	REFERENCES: See general survey citations. NATIONAL REGISTER ELIGIBILITY Meets NR Criteria as: Object Site Structure Already Listed - Date	Bibliography for full Part of a District
NEW JERSEY DEPARTME CN	REFERENCES: See general survey citations. NATIONAL REGISTER ELIGIBILITY Meets NR Criteria as: Object Site Structure Already Listed - Date	Bibliography for full Part of a District Nomination Filed — Date
NEW JERSEY DEPART	REFERENCES: See general survey citations. NATIONAL REGISTER ELIGIBILITY Meets NR Criteria as: Object Site Structure Already Listed - Date	Bibliography for full Part of a District Nomination Filed — Date
NEW JERSEY DEPART	REFERENCES: See general survey citations. NATIONAL REGISTER ELIGIBILITY Meets NR Criteria as: Object Site Structure Already Listed — Date	Bibliography for full Part of a District Nomination Filed — Date
NEW JERSEY DEPART	REFERENCES: See general survey citations. NATIONAL REGISTER ELIGIBILITY Meets NR Criteria as: Object Site Structure Already Listed - Date	Bibliography for full Part of a District Nomination Filed — Date

INVENTORY #

NEG. FILE # 014-08

0112-361

PHOTO

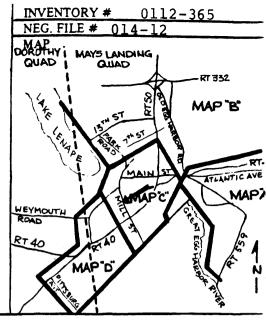
DPF-185B 5/84

DPF-185B 5/84	PHOTO	1.19	<u>'ENTORY #</u> G. FILE # 014	0112-362
9 ,0 ·	Mays Landing HD, Hamilton Township Atlantic County, NJ	DORD	P THY! MAYS! AND	
	•	Qu	AD QUAD	RT 352
		\\	£ 5T	MAP B
	•		E 13.00 1	51
			AND NOTE OF THE PARTY OF THE PA	MAIN ST ATLANTIC AVE
•				MAPX MAPX
TAG		ROAD		See The second s
HERI	•	RT 40	MAP D	
PROTECTION, OFFICE OF NEW JERSEY HERITAGE SEY 08625 (609) 292 - 2028				
W JEI	ADDRESS/DESCRIPTION:	two and a half	Story of	1 about
)F NE 2028	house, which is primarily stick a	style architectu	re, appea	ers to date
I, OFFICE OF NI (609) 292 - 2028	from about 1890. The end of the bay wide facade. Most of the wind	dows are new.	Bright blu	ie asbestos
, OFF (609)	siding covers the exterior. The wood design with a pendant filling	ng the gable pea	k. Heavy	turned posts
TiON 25 (support the roof of the one story porch has a cross gable with stice	ck brackets and	he facade a pendant,	and side. The and heavy
OTEC Y 086	turned posts supporting its roof	•		
VIRONME LPROTECTIC NTON, NEW JERSEY 08625				
E V				
VIRONME NTON, NE	ORIGINAL USE: Residence	CURRENT US	SE: Res	sidence
ENVII	CONDITION: Excellent SIGNIFICANCE:	INTEGRITY	Goo	d
OF 1	This house is shown as	a two story dwe	lling on t	he 1931
	Sanborn Atlas. The stick style h			
MENT OF EN CN 402, TRE	Sanborn Atlas. The stick style including the Gothic pointed-arch vernacular Victorian house.	nere combines wi	th Gothic	elements,
PARTMENT CN 40	including the Gothic pointed-arch	nere combines wi	th Gothic	elements,
EY DEPARTMENT CN 40	including the Gothic pointed-arch	nere combines wi	th Gothic	elements,
JERSEY DEPARTMENT CN 40	including the Gothic pointed-arch	nere combines windows, to pro	th Gothic oduce an e	elements,
NEW JERSEY DEPARTMENT OF EN CN 402, TRE	including the Gothic pointed-arch vernacular Victorian house. REFERENCES: See general survey	nere combines windows, to pro	th Gothic oduce an e	elements,
NEW JERSEY DEPARTMENT CN 40	including the Gothic pointed-arch vernacular Victorian house. REFERENCES: See general survey	nere combines windows, to pro	th Gothic oduce an e	elements,
NEW JERSEY DEPARTMENT CN 40	including the Gothic pointed-arch vernacular Victorian house. REFERENCES: See general survey citations. NATIONAL REGISTER ELIGIBILITY Meets NR Criteria as: Object Site Structure	nere combines windows, to property Bibliography for Marting Part of a District	th Gothic oduce an e	elements,
NEW JERSEY DEPARTMENT CN 40	including the Gothic pointed-arch vernacular Victorian house. REFERENCES: See general survey citations. NATIONAL REGISTER ELIGIBILITY Meets NR Criteria as: Object Site Structure Already Listed - Date	nere combines windows, to property Bibliography for Marting Part of a District	th Gothic oduce an e	elements,
NEW JERSEY DEPARTMENT CN 40	including the Gothic pointed-arch vernacular Victorian house. REFERENCES: See general survey citations. NATIONAL REGISTER ELIGIBILITY Meets NR Criteria as: Object Site Structure Already Listed - Date	nere combines wind windows, to property Bibliography for Part of a District Nomination Filed - Date	th Gothic oduce an e	elements,
, , , , , , , , , , , , , , , , , , ,	including the Gothic pointed-arch vernacular Victorian house. REFERENCES: See general survey citations. NATIONAL REGISTER ELIGIBILITY Meets NR Criteria as: Object Site Structure Already Listed - Date	nere combines wind windows, to property Bibliography for Part of a District Nomination Filed - Date	th Gothic oduce an e	elements, eclectic

DPF-1858 5/84	РНОТО	INVENTORY # 0112-363
3,04	Mays Landing HD, Hamilton Township, Atlantic County, NJ	NEG. FILE # U14-10 MAP DOROTHY MAYS LANDING QUAD QUAD RT = 52
		MAP B'
	·	MAIN ST ATLANTIC AVE
RITAGE		WEYMOUTH ROAD THE THE THE THE THE THE THE THE THE THE
ERSEY HE		MAP D
L PROTECTION, OFFICE OF NEW JERSEY HERITAGE RSEY 08625 (609) 292 - 2028	stick style, has an irregular ell 1890. There are windows with poin Many of the windows are replacemen	a one story porch with shed roof,
VIRONME LPROTECTIC NTON, NEW JERSEY 08625	ORIGINAL USE: Residence CONDITION: Excellent	CURRENT USE: Residence INTEGRITY: Good
NEW JERSEY DEPARTMENT OF EN CN 402, TRE	Joseph and Alice Sutton in the 189	nat this house was probably built for 00s. The 1931 Sanborn Atlas shows with porch. It still retains much
IEW JERSEY DE	REFERENCES: Deed records, maps Bibliography for full citation	as noted, See general survey
Z	NATIONAL REGISTER ELIGIBILITY	
	Meets NR Criteria as: Object Site Structure	
	☐ Already Listed — Date ☐ No	
	☐ SHPO Opinion — Date ☐ D.C ☐ Does Not Meet NR Criteria	D.E Date
	RSEY DEPARTMENT OF ENVIRONMENTAL PROTECTION OF NEW JERSEY HERITAGE	SURVEY HAMILTON TOWNSHIP 0112
	G SURVEY FORM	DATE1/87

DPF-1858 5/84	РНОТО	INVENTORY # 0112-364
3 , 3 .	Mays Landing HD, Hamilton Township, Atlantic County, NJ	NEG. FILE # 014-10 MAP DOROTHY I MAYS LANDING,
	· Actancie County, No	QUAD QUAD RT 332
		1 ()
		MAP B
	-	The state of the s
:		MAIN ST ATLANTIC AVE
ம		MAPA MAPA
L PROTECTION, OFFICE OF NEW JERSEY HERITAGE RSEY 08625 (609) 292 - 2028		ROAD
IERI	·	RT 40
EY		MAP D
JERS		
VEW.	ADDRESS/DESCRIPTION: 803 Mill - This lar	ge two and a half story house has
OF 1	Georgian proportions and many Georgian	
I, OFFICE OF NI (609) 292 - 2028	of the gable roof is parallel to t	the street and two gable roofed dormers
, OFI	project from it. The house is the double hung sash windows. A one b	see bays wide and has six over one pay wide gable roofed entrance porch in
NOI:	the central bay contains the main	entrance door which has sidelights. ers the exterior and the trim is blue.
TEC1 0862	There is a one story porch at the	end wall.
L PROTECTIC		
3		
ME NE¥		
VIRONME 'NTON, NEW	ORIGINAL USE: Residence	CURRENT USE: Residence
SENT	CONDITION: Excellent SIGNIFICANCE:	INTEGRITY: Fair
AENT OF EN CN 402, TRE	A local source says that	this house was built in nearby
ENT IN 40	Belcoville during World War I and Landing Water Power Company. This	later moved to this site by the Mays house is shown as a two story
RTM	dwelling with the same shape as it	has today on the 1931 Sanborn atlas.
EPA	originally built as a Period repro	
EY I		
JERS	REFERENCES: See general survey citations.	Bibliography for full
NEW JERSEY DEPARTMENT OF ENVIRONME CN 402, TRENTON, NE	CICACIONS.	
1	NATIONAL REGISTER ELIGIBILITY	
	☑ Meets NR Criteria as: ☐ Object ☐ Site ☐ Structure	⊠ Part of a District
	☐ Already Listed — Date ☐ No	
		D.E Date
	Does Not Meet NR Criteria	
- · -		
	RSEY DEPARTMENT OF ENVIRONMENTAL PROTECTION OF NEW JERSEY HERITAGE	SURVEY HAMILTON TOWNSHIP 0112

Mays Landing HD, Hamilton Township, Atlantic County, NJ



ADDRESS/DESCRIPTION:

School- Red wood clapboards cover the exterior of this one room school which dates from the first years of the twentieth century. The end of the gable roof faces the street above a three bay wide facade. There are two entrance doors on the street side and a pointed arch window in the gable peak. The side of the building is four bays wide, and each bay contains long multi-light double hung sash

windows. The foundation is uncoursed, dressed fieldstone.

ORIGINAL USE: School
CONDITION: Excellent

SIGNIFICANCE:

This is significant as one of the few one room schoolhouses that is still in regular use as a school. It was built in the early twentieth century.

REFERENCES: See general survey Bibliography for full citations.

NATIONAL REGISTER ELIGIBILITY

Meets NR Criteria as: Object Site Structure Part of a District

Already Listed - Date Nomination Filed - Date

Does Not Meet NR Criteria

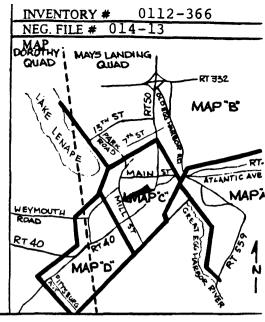
W JERSEY DEPARTMENT OF ENVIRONMENTAL PROTECTION OFFICE OF NEW JERSEY HERITAGE

SURVEY HAMILTON TOWNSHIP 0112

LISTING SURVEY FORM

DATE __1/87

Mays Landing HD,	Hamilton	Township,
Atlantic County,	NJ	



ADDRESS/DESCRIPTION:

701 Mill St. - This two and a half story ell shaped house has a gable roof. The section facing the street is two bays wide and contains an arch topped window in the gable peak. Grey asbestos covers the exterior of the two lower floors and there are white clapboards on the top level. The windows are two over two double hung wooden sash. There is a two story bay window on south side. A porch across the facade has a hip roof supported by heavy turned posts with open scrolled brackets and connected by a wood balustrade. The main entrance gives access to the rear leg of the ell.

ORIGINAL USE: CONDITION:	Good	Residence			ENT USE: GRITY:	Residend Good	e
SIGNIFICANCE:	This	house appea	rs to date	from al	out 1890	. It is	shown or
the 1931 S		rn Atlas. T					
noteworthy	y bler	nd of Eastla	ke millwork	k, Ital:	ianate br	ackets, and	Gothi
lines, wit	th its	s styeeply p	oitched gab]	le roof	•	·	

REFERENCES: See general survey Bibliography for full citations.

NATIONAL REGISTER ELIGIBILITY			
Meets NR Criteria as: ☐ Object ☐ Site ☐	Structure		
Already Listed - Date	☐ Nomination Filed — Date		
☐ SHPO Opinion — Date	□ D.O.E Date		
Does Not Meet NR Criteria			

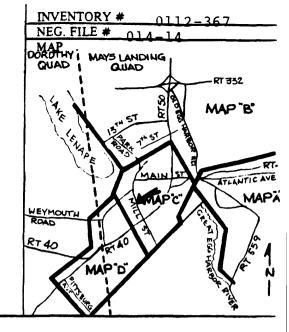
N JERSEY DEPARTMENT OF ENVIRONMENTAL PROTECTION OFFICE OF NEW JERSEY HERITAGE

SURVEY HAMILTON TOWNSHIP 0112

LISTING SURVEY FORM

DATE __1/87

Mays Landing HD, Hamilton Township, Atlantic County, NJ



ADDRESS/DESCRIPTION:

647 Mill St. - A gable roof tops this two and a half story ell shaped house which has some stick style brackets. facing the street is two bays wide and has a pointed, arched window in its gable peak. The windows are two over two double hung wooden sash and olive green asphalt siding covers the exterior. A one story porch across the facade has a cross gable over the entrance. The Main entrance door gives access to the rear leg of the ell.

ORIGINAL	USE:	
CONDITION	1:	4

Residence

CURRENT USE: INTEGRITY:

Residence

SIGNIFICANCE:

This house probably dates from about 1890. The 1931 Sanborn Atlas shows this as a two story dwelling. This is another variation on the Gothic influence in architecture, which reached its peak in the late nineteenth century.

REFERENCES:

See general survey Bibliography for full

citations.

Good

N	A'	LIC	NC	IAL	RE	GIS'	TER	ELI	GIBIL	ITY	,
---	----	-----	----	-----	----	------	-----	-----	-------	------------	---

Meets NR Criteria as:	Object Site	Structure	Part of a District	
Already Listed - Date		_ □ Nor	mination Filed - Date _	

□ D.O.E. - Date____ ☐ SHPO Opinion — Date _

Does Not Meet NR Criteria

N JERSEY DEPARTMENT OF ENVIRONMENTAL PROTECTION

OFFICE OF NEW JERSEY HERITAGE

SURVEY HAMILTON TOWNSHIP 0112

LISTING SURVEY FORM

DPF-185B 5/84	PHOTO Mays Landing HD, Hamilton Township,	INVENTORY NEG. FILE #	014-15	368
	Atlantic County, NJ	DOROTHY! MAY	5 LANDING QUAD	— RT 332
		Take Lety	ST ST ST ST ST ST ST ST ST ST ST ST ST S	MAP "B"
			MAIN ST	ATLANTIC AVE
HERITAGE		RT 40		Se A
ERSEY		No.		SOF ATEL
NEW J	ADDRESS/DESCRIPTION: 643 Mill St. This Two and a			
I, OFFICE OF NI (609) 292 - 2028	gable roofs appears to date from about 1880. is three bays wide. Scrolled brackets trim are two over two double hung wooden sash. A	the corni	ce and the porch act	e window coss the
ON, OFF (609)	facade has a wooden balustrade and a hip roof posts with lacy brackets. Scrolled brackets and white wooden clapboards cover the exterior	trim the		
L PROTECTION, OFFICE OF NEW JERSEY HERITAGE NJERSEY 08625 (609) 292 - 2028				
VIRONME NTON, NEW	ORIGINAL USE: Residence CURREN CONDITION: Excellent INTEGR	T USE:	Residence Excellent	
NEW JERSEY DEPARTMENT OF ENVIRONME CN 402, TRENTON, NE	SIGNIFICANCE: This house appears on the 1931 Sand the double hung windows, the scrolled bracket influence are a blend of styles in this late	s, and th	e Gothic	
Y DEPAR				
JEW JERSE	REFERENCES: See general survey Bibliograph citations.	y for ful	1	
2	NATIONAL REGISTER ELIGIBILITY			
	Meets NR Criteria as: Object Site Structure Part of a Distr	ict		
	☐ Already Listed — Date ☐ Nomination Filed — Date			
	SHPO Opinion - Date D.O.E Date		-	
1	□ Does Not Meet NR Criteria			
	RSEY DEPARTMENT OF ENVIRONMENTAL PROTECTION OF NEW JERSEY HERITAGE SURVEY HAM	ILTON TOW	NSHIP 0112	

DATE __1/87

	Mays Landing HD, Hamilton Township		EG. FILE # 014	
	Atlantic County, NJ	100	ROTHY I MAYS LANDIN	1G .
			CALLO I CALK	1
				RT 352
			1 5T	MAP B
			135" 57	
			1/2 1/2	
			1/2	RT
		j	يلام المراج	ATLANTIC AVE
			3 M	APC MAP
GE		WE RO	MOUTH F	9
Ŧ		RT		7
ER	·		To the second of	§ 15 A
Y H			MAP D	F Ve. N
SE				4
ER				
*	ADDRESS/DESCRIPTION:	to aluminium	idina	- 41
N 82	of this two and a half story ell	shaped house	The end of	s the exterio
OF - 20	roof facing the street is two bay	shaped house. Vs wide, and th	e entrance	is into the
CE 92	rear leg of the ell. The flat ro	of of the pord	h across the	e facade has
FFI 3) 2	new iron supports.	Post		
<u>o</u> 8				
<u>N</u>				
CT 625				
E 8				
E &				
L.P.				
L PROTECTION, OFFICE OF NEW JERSEY HERITAGE JERSEY 08625 (609) 292 - 2028				
	ORIGINAL USE: Residence	CURRENT		idence
	CONDITION: Good	CURRENT INTEGRIT		
	CONDITION: Good - SIGNIFICANCE:	INTEGRIT	Y: Fai	
F ENVIRONME TRENTON, NEW	CONDITION: Good SIGNIFICANCE: This is shown as a two	INTEGRIT story dwelling	Y: Fai	
F ENVIRONME TRENTON, NEW	CONDITION: Good - SIGNIFICANCE:	INTEGRIT story dwelling	Y: Fai	
F ENVIRONME TRENTON, NEW	CONDITION: Good SIGNIFICANCE: This is shown as a two	INTEGRIT story dwelling	Y: Fai	
F ENVIRONME TRENTON, NEW	CONDITION: Good SIGNIFICANCE: This is shown as a two	INTEGRIT story dwelling	Y: Fai	
F ENVIRONME TRENTON, NEW	CONDITION: Good SIGNIFICANCE: This is shown as a two	INTEGRIT story dwelling	Y: Fai	
F ENVIRONME TRENTON, NEW	CONDITION: Good SIGNIFICANCE: This is shown as a two	INTEGRIT story dwelling	Y: Fai	
F ENVIRONME TRENTON, NEW	CONDITION: Good SIGNIFICANCE: This is shown as a two atlas, and probably dates from ab	INTEGRIT story dwelling out 1890.	Y: Fai	
F ENVIRONME TRENTON, NEW	CONDITION: Good SIGNIFICANCE: This is shown as a two atlas, and probably dates from at a state of the state	INTEGRIT story dwelling out 1890.	Y: Fai	
F ENVIRONME TRENTON, NEW	CONDITION: Good SIGNIFICANCE: This is shown as a two atlas, and probably dates from ab	INTEGRIT story dwelling out 1890.	Y: Fai	
	CONDITION: Good SIGNIFICANCE: This is shown as a two atlas, and probably dates from at a state of the state	INTEGRIT story dwelling out 1890.	Y: Fai	
F ENVIRONME TRENTON, NEW	CONDITION: Good SIGNIFICANCE: This is shown as a two atlas, and probably dates from at a state of the state	INTEGRIT story dwelling out 1890.	Y: Fai	
F ENVIRONME TRENTON, NEW	CONDITION: Good SIGNIFICANCE: This is shown as a two atlas, and probably dates from at a state of the control	story dwelling	Y: Fai	
F ENVIRONME TRENTON, NEW	SIGNIFICANCE: This is shown as a two atlas, and probably dates from about the control of the co	story dwelling out 1890. Bibliography	on the 193	l Sanborn
F ENVIRONME TRENTON, NEW	SIGNIFICANCE: This is shown as a two atlas, and probably dates from about the control of the co	story dwelling	on the 193	l Sanborn
F ENVIRONME TRENTON, NEW	SIGNIFICANCE: This is shown as a two atlas, and probably dates from an atlas, and probably dates from an atlas. REFERENCES: See general survey citations. NATIONAL REGISTER ELIGIBILITY Meets NR Criteria as: Object Site Structure Already Listed - Date	story dwelling out 1890. Bibliography	on the 1931	l Sanborn
F ENVIRONME TRENTON, NEW	CONDITION: Good SIGNIFICANCE: This is shown as a two atlas, and probably dates from about the control of the c	INTEGRIT story dwelling out 1890. Bibliography Part of a District Commination Filed - Date	on the 1931	l Sanborn
NEW JERSEY DEPARTMENT OF ENVIRONME CN 402, TRENTON, NEW	SIGNIFICANCE: This is shown as a two atlas, and probably dates from about the content of the co	INTEGRIT story dwelling out 1890. Bibliography Part of a District Commination Filed - Date	on the 1931	l Sanborn
NEW JERSEY DEPARTMENT OF ENVIRONME	SIGNIFICANCE: This is shown as a two atlas, and probably dates from about the structure of	story dwelling out 1890. Bibliography Part of a District formination Filed - Date	on the 1931	l Sanborn
NEW JERSEY DEPARTMENT OF ENVIRONME	SIGNIFICANCE: This is shown as a two atlas, and probably dates from about the content of the co	INTEGRIT story dwelling out 1890. Bibliography Part of a District Commination Filed - Date	on the 1931	l Sanborn

INVENTORY # 0112-369 NEG. FILE # 014-16

DPF-1858 PHOTO

DPF-1858 5/84	PHOTO Mays Landing HD, Hamilton Township,	INVENTORY # 0112-370 NEG. FILE # 014-17
	Atlantic County, NJ	DOROTHY I MAYS LANDING .
	·	QUAD QUAD RT 332
		MAP B
		The street of th
	-	Ta Richard
		MAIN ST ATLANTIC AVE
GE	·	WEYMOUTH ROAD MAP
RITA		RT 40
/ HE		MAP D
PROTECTION, OFFICE OF NEW JERSEY HERITAGE SEY 08625 (609) 292 - 2028		
W JE	ADDRESS/DESCRIPTION:	7
F NE	on its exterior. Two interior end	large house has white asbestos siding chimneys pierce the ridgeline of the
I, OFFICE OF NI (609) 292 - 2028		ning a pointed arched window breaks the three bays wide and two rooms deep,
OFF!	with the main entrance door in the	e central bay. The windows are two The main block has almost Georgian
5 (6,	proportions, but has undergone sev	veral alterations. A porch with flat
ECT 0862	roof crosses the facade and is made	de up of mostly new materials.
PRO1		
LI		
K K K E K E K		
IVIRONMEPROTECTIC ENTON, NEW JERSEY 08625	ORIGINAL USE: Residence	CURRENT USE: Residence
	CONDITION: Good - SIGNIFICANCE:	INTEGRITY: Fair to Poor
AENT OF EN CN 402, TRE	The 1931 shows this is a	a two story dwelling with a one story be the house shown on the 1870s maps
MEN1 CN 4	as the house across from C. Rape.	se the house shown on the 1070s maps
NEW JERSEY DEPARTMENT OF EN CN 402, TRI		
DEP	·	
RSEY	REFERENCES: See general survey	Bibliography for full
w JEI	citations.	Dibliography for fair
Z E		
	NATIONAL REGISTER ELIGIBILITY	
	☑ Meets NR Criteria as: ☐ Object ☐ Site ☐ Structure	
		mination Filed — Date D.E. — Date
	Does Not Meet NR Criteria	
	RSEY DEPARTMENT OF ENVIRONMENTAL PROTECTION OF NEW JERSEY HERITAGE	SURVEY HAMILTON TOWNSHIP 0112
	OF NEW JERSET HERITAGE	DATE1/87
	G SURVEY FORM	DATE 1/0/

, 0	Mays Landing HD, Hamilton Township	,	NEG. FILE #		
	Atlantic County, NJ	,	DORDTHY! MAYS	LANDING	— RT 332
i			18 A	ST SS	MAP "B"
	-		ELD		
				MAIN ST	ATLANTIC AVE
TAGE			ROAD I		A CALL OF THE PARTY OF THE PART
L PROTECTION, OFFICE OF NEW JERSEY HERITAGE RSEY 08625 (609) 292 · 2028	•		RT 40 MAP	55	1
JERSE	A DDD ESC (DESCRIPTION)				TAIL I
OF NEW - 2028	ADDRESS/DESCRIPTION: 621 Mill St Th wing has a gable roof with its r	idge line para	allel to	the stree	t. A
1CE 0	steep cross gable with pointed a facade. There are scrolled brac	kets on the re	oof corni	ce. The	house is
N, OFFICE (609) 292	five bays wide and has two over story porch is now enclosed with to be in the central bay. Light	windows and	the main	entrance	
ECT10	the exterior.	3-01 01 miles		J J L W L 11.9	001010
SEY (
EW JEI					
F ENVIRONME L PROTECTION TRENTON, NEW JERSEY 08625	ORIGINAL USE: Residence	CURRENT		Residenc	e
KEN	CONDITION: Good - SIGNIFICANCE:	INTEGRI	TY:	Fair	
NEW JERSEY DEPARTMENT OF E CN 402, TR	Since this house does it apparently dates from after the 1906 and 1931 Sanborn atlase the facade. This house is a very architecture.	hat time. T] s as a two sto	his house ory dwell:	appears ing with	on both porch on
NEW JERSEY I	REFERENCES: See general survey citations.	y Bibliography	y for ful	1	
~	NATIONAL REGISTER ELIGIBILITY				
	☑ Meets NR Criteria as: ☐ Object ☐ Site ☐ Structur	e Part of a Distric	t	•	
		Nomination Filed — Dat			
		D.O.E Date			
	□ Does Not Meet NR Criteria				
	RSEY DEPARTMENT OF ENVIRONMENTAL PROTECTION OF NEW JERSEY HERITAGE	SURVEY HAMI	LTON TOWN	SHIP 0112	
LISTING	G SURVEY FORM	DATE1/87			

0112-371

INVENTORY #

PHOTO

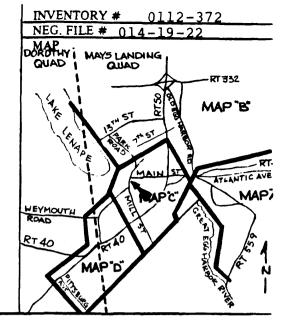
DPF-185B 5/84

Mays Landing HD,	Hamilton	Township,
Atlantic County.		

Mill

Excellent

W JERSEY DEPARTMENT OF ENVIRONMENTAL PROTECTION



Industrial

Good

ADDRESS/DESCRIPTION:

ORIGINAL USE:

CONDITION:

OFFICE OF NEW JERSEY HERITAGE

LISTING SURVEY FORM

- Mill - This is now the Wheaton Industries complex. Originally George Wood & Sons cotton mill. The oldest building appears to be the three story rectangualr one with square tower. It is in the center of the present complex and on the river. The exterior is brick laid in plain bond with tie bolts showing. The windows have been closed with wood or metal. Nearer Mill Street is a one story brick industrial building with a low pitch gable roof. The gable end facing the street is nine bays wide, and the sides are also nine bays long. There are segemental brick arches above the openings which have been closed with wood or metal. Brick dentils and corbels line the roof and eaves. There is a small two bay (see continuation sheet)

CURRENT USE:

SURVEY HAMILTON TOWNSHIP 0112

1/87

DATE __

INTEGRITY:

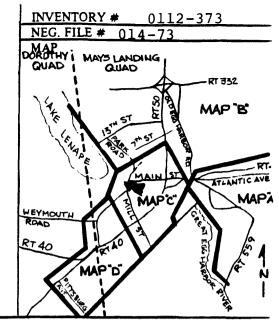
SIGNIFICANCE:
The mill is shown on the 1870s maps as R.D.Wood and Sons Cotton mill, a single building composed of two rectangular blocks. A number of smaller buildings, some of them dwellings, were on the land which is today occupied by Wheaton Industries. One of those buildings was the Union Hotel which stood well into the twentieth century at the northwest corner of Mill Street and Old Harding Highway. In the 1870s a mill race entered the south side of the mill building which stood between the Great Egg Harbor River and the present Old Harding Highway. REFERENCES: 1870s Maps, Sanborn Atlas 1906, 1931, 250th Anniversary book. See general survey Bibliography for full citations.
NATIONAL REGISTER ELIGIBILITY
Meets NR Criteria as: Object Site Structure Part of a District
☐ Already Listed — Date ☐ Nomination Filed — Date
☐ SHPO Opinion - Date ☐ D.O.E Date
Does Not Meet NR Criteria

(Continued from inventory #372) section at the intersection of this building with the old mill building. This low building is also brick laid in common bond. There is also a much newer brick one story wing. Behind these older buildings and at an angle to oldest building there is a three story Commercial style, five bay wide building. It has steel frame windows. Its projecting central pavillion has a parapet and contains the main entrance to the building. This building is brick combined with what appears to be concrete painted blue. Old maps give clear evidence of the various uses of most of these buildings. Some portions of the buildings may date to the 1860s when the mill was started. Many others date from nearer the turn of the century, and the Commercial style building dates from before 1931. There have been many alterations. One notable one is the removal of a clerestory on the one story building which has its gable end facing the street.

(Continued from Significance of #372)

Sanborn Atlases of 1906 and 1931 clearly show the size and composition of the buildings at those times when it had become the Mays Landing Water Power Company, and still operated as a cotton mill. The mills were started in 1867 by George Wood and sons. The mill owners built houses, a coal yard, a company store, and the other fixtures generally associated with a mill village. The power house starting converting water into electricity, apparently as a change from directly using the water power to operate the mill. Many of the houses which the mill eventually owned were moved into this area from Belcoville. Mill housing was not only in the immediate vicinity of the mill, but extended through Mays Landing on the opposite side of the Egg Harbor River. The plant operated even throughout the depression, but finally closed in 1949. The following year the Wheaton Glass Company, now evolved into Wheaton Industries, purchased the building.

PHOTO Mays Landing HD, Hamilton Township, Atlantic County, NJ



ADDRESS/DESCRIPTION:

411 Mill St. - This two and a half story house has a gable roof with its ridge line parallel to the street. Two interior end chimneys project through the ridge line. The house is three bays wide, and has two over two windows. A one story porch has a hip roof The main entrance door in the center bay supported by square columns. has a rectangular transom. The exterior siding is grey wood clapboards on the first floor, a combination of fishscale and square shingle on the second floor, and shingles with a wavy design above the second floor.

ORIGINAL USE: CONDITION:

Residence

CURRENT USE: INTEGRITY:

Residence Excellent

Excellent

SIGNIFICANCE:

This could be the house shown on the 1870s maps as that of a The house also appears on the 1931 Sanborn Atlas as a two Mrs. Frazer. story dwelling with a porch across the front. This house has not been altered significantly since its construction in the late nineteenth century.

REFERENCES:

Maps as noted; See general survey Bibliography for full citations.

NATIONAL REGISTER ELIGIBILITY

Meets NR Criteria as: Object	t Site Stn	ecture Part of a Distric	·
Already Listed - Date		☐ Nomination Filed — Dat	e
SHPO Opinion - Date		□ D.O.E Date	

Does Not Meet NR Criteria

W JERSEY DEPARTMENT OF ENVIRONMENTAL PROTECTION OFFICE OF NEW JERSEY HERITAGE

SURVEY HAMILTON TOWNSHIP 0112

LISTING SURVEY FORM

OPF-1858 5/84	PHOTO Mays Landing HD, Hamilton Township,	INVENTOR NEG. FILE	
	Atlantic County, NJ	MAP .	YS LANDING QUAD
	-	LAKE LEVAPE	MAP 'B'
(t)			MAIN ST ATEANTIC AN
/ HERITAGI		ROAD II	
JERSEY	ADDRESS DESCRIPTION	X. L.	* 7
L PROTECTION, OFFICE OF NEW JERSEY HERITAGE JERSEY 08625 (609) 292 - 2028	ADDRESS/DESCRIPTION: 345 Mill- This two shape and a porch across front bef porch and brick wing. It has a gapediment. Red wood shingles cover The upper cloors also have six over	ble roof with arched the exterior on the	ing added a new d windows in its e upper floors.
OTECTION, C Y 08625 (60			
*			
VIRONME NTON, NEW	ORIGINAL USE: Residence CONDITION: Excellent	CURRENT USE: INTEGRITY:	Residence Fair
ARTMENT OF EN CN 402, TRE	SIGNIFICANCE: This house appears on the two story dwelling with porch acro approximately the same spot as the maps.	ss the facade and s	ide. It is in
NEW JERSEY DEPARTMENT OF ENVIRONME CN 402, TRENTON, NE	REFERENCES: See general survey citations.	Bibliography for fu	11
_	NATIONAL REGISTER ELIGIBILITY		
	Meets NR Criteria as: □ Object □ Site □ Structure □		•
	☐ Already Listed — Date ☐ No. ☐ SHPO Opinion — Date ☐ D.O.	mination Filed — Date D.E. — Date	
	Does Not Meet NR Criteria	J.E Date	-
	RSEY DEPARTMENT OF ENVIRONMENTAL PROTECTION OF NEW JERSEY HERITAGE	SURVEY_HAMILTON TOW	NSHIP 0112
	G SURVEY FORM	DATE1/87	

DPF-185B 5/84

DPF-185B	РНОТО	INVENTORY # 0112-375
5/84	Mays Landing HD, Hamilton Township, Atlantic County, NJ	DORDHY! MAYS LANDING,
		RT 352
		WAD .R.
	•	The state of the s
æ		MAP & MAP
RITAG	<u>.</u>	ROAD TO AD AD AD AD AD AD AD AD AD AD AD AD AD
ву не		MAP D
/ JERS	ADDRESS/DESCRIPTION: 220 Mill St. mbig t	
0F NEV 2028	gable roof with its ridge line paral three bays wide and has two over two	
PROTECTION, OFFICE OF NEW JERSEY HERITAGE SEY 08625 (609) 292 - 2028	The hip roof of the porch across the columns connected with a wooden balu	facade is supported by square
ON, OF (609	covers its exterior.	
PROTECTION PRESENTING		
. PRO ersey		
*		
NEW JERSEY DEPARTMENT OF ENVIRONME CN 402, TRENTON, NEW	ORIGINAL USE: Residence CONDITION: Excellent	CURRENT USE: Residence INTEGRITY: Good
F EN TRE	SIGNIFICANCE: The house appears to date	from about 1880; This house is
IENT O	shown on both the 1906 and the 1931 the spot where the Ingram Ingram hou	
PARTM		
EY DEI		
/ JERS	REFERENCES: See general survey Bi citations.	bliography for full
NEV	NATIONAL REGISTER ELIGIBILITY	
	•	
	Meets NR Criteria as: ☐ Object ☐ Site ☐ Structure ☑ Already Listed — Date ☐ Nomina	Part of a District tion Filed — Date
		- Date
	☐ Does Not Meet NR Criteria	
	RSEY DEPARTMENT OF ENVIRONMENTAL PROTECTION OF NEW JERSEY HERITAGE	JRVEY HAMILTON TOWNSHIP 0112
I ICEDI		ATT 1/87

OPF-185B 5/84	PHOTO Mays Landing HD, Hamilton Township		NTORY # 0112-376 FILE # 014-26
	Atlantic County, NJ		YI MAYSLANDING.
		4	RT 332
) Lake	MAP B
			E 1 137 7 51
			WAR STATE OF THE PRINCIPLE OF THE PRINCI
			T MAP'C" MAP
GE		WEYMOU	
L PROTECTION, OFFICE OF NEW JERSEY HERITAGE RSEY 08625 (609) 292 - 2028		RT 40	1 1 1 1 1 1 1 1 1 1 1 1 1 1 1 1 1 1 1
HE			MAP O
SEY			
/ JE	ADDRESS/DESCRIPTION:	1/	\$
NEW	has gable roofs. The end facing	s two and a half s	story ell shaped house
OF NE	probably dates from about 1880	and is covered wit	th white wood
FICE (292	clapboards on the first two floor square shingles in the gable end		
1, OFFICE (609) 292	roof pediment. A broad porch on	the front and sid	de had a hip roof
NOI.	supported by fat Tuscan columns	on square brick p	lers.
TECTIC 08625	·		
RO1			
L PRO'			
*			
VVIRONME ENTON, NEW	ORIGINAL USE: Residence	CURRENT USE	. Paridana
VIR	ORIGINAL USE: Residence CONDITION: Excellent	INTEGRITY:	Residence Good
F EN TRE	SIGNIFICANCE: This is shown in its p	resent shape on he	oth the 1006 and 1031
(T 0)	Sanborn atlases. This ell-shaped	d floor plan combi	ned with Gothic and
CN	Greek Revival elements is common has retained most of its architecture.		scept that this house
ART	nas recurred most or res drenzee.	ocarar accurr.	
DEP		•	
SEY			6 11
JER	REFERENCES: See general survey citations.	y Bibliography for	: full
NEW JERSEY DEPARTMENT OF EN CN 402, TRI			
	NATIONAL REGISTER ELIGIBILITY		
	☑ Meets NR Criteria as: ☐ Object ☐ Site ☐ Structur	re Part of a District	•
		Nomination Filed - Date	
·	SHPO Opinion - Date	D.O.E Date	
_	☐ Does Not Meet NR Criteria		
	RSEY DEPARTMENT OF ENVIRONMENTAL PROTECTION	CIRVEY HAMILTON	TOWNSHIP 0112
OFFICE	OF NEW JERSEY HERITAGE	SURVEI	

DATE __1/87

PHOTO				
Mays	Landing 1	HD,	Hamilton	Township,
Atla:	ntic Coun	tv.	N.T	

INVENTORY #	0112-377
NEG. FILE # 01 MAP DOROTHY MAYS LANE	
I GUAD	RT 332
THE ST ST	MAP 'B'
1 1 1 1 1 1 1 1 1 1 1 1 1 1 1 1 1 1 1	.51
	TAIN ST ATLANTIC AVE
WEYMOUTH T	MAP'S MAP'
The state of	Set 1
RT 40	\$ 1
MAP 'D'	SE TANGE OF THE PROPERTY OF TH
The state of the s	

ADDRESS/DESCRIPTION:

331-329 Mill - This is a double house or pair of semidetached houses. Together the two houses are five bays wide. There
is white asbestos siding covering the exterior. A gable roof with its
ridgeline parallel to the street has a cross gable on the front. A one
story screened porch across the facade has a hip roof supported by heavy
turned posts with open brackets.

ORIGINAL USE: CONDITION:	Good	Residence	CURRENT USE: INTEGRITY:	Residence Fair
SIGNIFICANCE:	This	is shown as a singl	le family residence	on the 1906
	las a	as as a two family o	dwelling on the 1931	Sanborn Atlas.
		. Bing as shown on t	ent 323 Mill St. mig the 1870s maps.	nt be the

REFERENCES: See general survey Bibliography for full citations.

NATIONAL REGISTER ELIGIBILITY	
Meets NR Criteria as: Object Site	☐ Structure
Already Listed - Date	☐ Nomination Filed — Date
SHPO Opinion - Date	
☐ Does Not Meet NR Criteria	

 \emph{N} JERSEY DEPARTMENT OF ENVIRONMENTAL PROTECTION OFFICE OF NEW JERSEY HERITAGE

SURVEY HAMILTON TOWNSHIP 0112

LISTING SURVEY FORM

DPF-185B 5/84	РНОТО	INVENT	TORY # 0112-378
5/64	Mays Landing HD, Hamilton Township, Atlantic County, NJ	MAP DOROTHY I QUAD	LE # U14-28 MAYS LANDING QUAD
	·	don	RT 332
		TAKE S	MAP B
		1	MAIN ST ATLANTIC AVE
ല		WEYMOUTU	MAP C MAP
HERITAG		ROAD RT 40	MAP D'
ERSEY			
L PROTECTION, OFFICE OF NEW JERSEY HERITAGE RSEY 08625 (609) 292 - 2028	ADDRESS/DESCRIPTION: 323 Mill St Thi gable roof with its ridge line par bays wide and is covered with dark has new windows and few original the roof of a first floor porch.	allel to the road red and white al	d. The house is five uminium siding. It
4, OFF (609)	the root of a first floor porch.		
SCT101 8625			
PROTE SEY 04			
L.I N.JERS			
VIRONME LPROTECTIC NTON, NEW JERSEY 08625	ORIGINAL USE: Residence CONDITION: Good	CURRENT USE: INTEGRITY:	Residence Fair
	SIGNIFICANCE: This house is shown on t	he 1906 Sanborn a	s having a short
TMENT O CN 402,	wing at the rear; the 1931 Atlas s the rear. Either this or 329-331 shown on the 1870s maps.	hows it having a	much longer wing at
EPAR			
NEW JERSEY DEPARTMENT OF EN CN 402, TRE	REFERENCES: See general survey citations.	Bibliography for	full
Z	NATIONAL REGISTER ELIGIBILITY		
	☑ Meets NR Criteria as: ☐ Object ☐ Site ☐ Structure		•
		mination Filed — Date	
	☐ SHPO Opinion — Date ☐ D.C).E Date	
	RSEY DEPARTMENT OF ENVIRONMENTAL PROTECTION OF NEW JERSEY HERITAGE	SURVEY HAMILTON	TOWNSHIP 0112
	G SURVEY FORM	DATE1/87	

DPF-1858 5/84	PHOTO Mays Landing HD, Hamilton Township		TTORY # 0112-379 FILE # 014-29
	Atlantic County, NJ	DORAFLY	
		QUAD	QUAD RT 332
		14	MAP B
		1	137 57 8
	-		WALL STATE
			MAPE" ATLANTIC AVE
NGE		WEYMOUT	
RIT/		RT 40	
3Y HE			MAP D'
ERSE			
EW J	ADDRESS/DESCRIPTION: 317-315 Mill St	This is a pair o	f semi detached houses
I, OFFICE OF NI (609) 292 - 2028	or a two family house. A gable	roof with its rid	ge line parallel to
ICE (the street has a cross gable containterior end chimneys project thro	ough the ridge li	ne. The house is four
OFF 509)	bays wide, has two over two double covered with white and brown asbe		
5 (c	are in the central bays. Chamfer	ed posts with scr	
rect 0862	the shed roof of the porch across	the racade.	
L PROTECTION, OFFICE OF NEW JERSEY HERITAGE JERSEY 08625 (609) 292 - 2028	,		
3			
IME NEW			
VIRONME NTON, NEW	ORIGINAL USE: Residence	CURRENT USE:	
ENV	CONDITION: Good SIGNIFICANCE:	•	Fair
AENT OF EN CN 402, TRE	This is shown as a two facade on both the 1906 and 1931		
MEN CN,	neighbor's might also be the Bing steep cross gable accents the Got		
PART	,		
Y DE			
ERSE	REFERENCES: See general survey	Bibliography for	full
NEW JERSEY DEPARTMENT OF ENVIRONME CN 402, TRENTON, NE	citations.		
2	NATIONAL REGISTER ELIGIBILITY		
	Meets NR Criteria as: Object Site Structure	Part of a District	•
		omination Filed — Date	
		O.E Date	
	☐ Does Not Meet NR Criteria		
	RSEY DEPARTMENT OF ENVIRONMENTAL PROTECTION OF NEW JERSEY HERITAGE	SURVEY HAMILTON	TOWNSHIP 0112
T TOTTO	C SUDVEY FORM	DATE 1/87	

PF-185B	PHOTO	INVENTO	RY # 0112-380
/84	Mays Landing HD, Hamilton Township		E# 014-30
	Atlantic County, NJ	MAP.	MAYS LANDING
		QUAD	DINDING CALLS
		1	RT 332
		18	E MAP B
		18	IN ST CE
			13 451
	·	131	
		\'^2	a RE
			MAIN ST ATLANTIC AVE
ப		WEYMOUTH	MAPA MAPA
Ş		ROAD	
Ē		RT 40	
2	•	140	EN A
Ξ			MP'O'
₹			3
S		143	
豆			*
≩	ADDRESS/DESCRIPTION:		
H 88		is ell shaped, two a	
OF NE - 2028	house probably dates from about		
0 \;	facing the street which is two ba		
92	the exterior, and the house has	new windows. The po	rch roof is
L PROTECTION, OFFICE OF NEW JERSEY HERITAGE RSEY 08625 (609) 292 - 2028	supported by plain doric columns	. A hand rail with	turned ballusters
ō §	supports the screen porch as well		
Ž, Ĉ	-		
71 22	•		
TECTIC 08625	·		
E o			
R 6			
SS			
L PRO'			
₩ X			
Ž ż	ORIGINAL MOD	CURRENT USE:	
₹2	ORIGINAL USE: Residence		Residence
ENVIRONME RENTON, NEW	CONDITION: Excellent	INTEGRITY:	Fair
	SIGNIFICANCE:	·	
OF 2, T	This house appears on		
NT O 402,	Aluminum siding covers many of the	ne original architec	tural detail.
S E			
ΣO			
2			
PA			
DE			
>			
SE	REFERENCES: See general surve	y Bibliography for f	11.7.1
	citations.	y Bibliography for r	ull
<u> </u>	citations.		
NEW JERSEY DEPARTMENT OF CN 402, T			
_			
	NATIONAL REGISTER ELIGIBILITY		
	Maria Day Day Day	. Pina contrata	
	Meets NR Criteria as: Object Site Structur		•
		Nomination Filed — Date	
	•	D.O.E Date	
	Does Not Meet NR Criteria		
u II			
7 7 1	RSEY DEPARTMENT OF ENVIRONMENTAL PROTECTION	SURVEY HAMILTON TO	

DPF-1858 5/84	PHOTO	\:ma_==	TORY # 0112-382 ILE # 014-31
	Mays Landing HD, Hamilton Townshi Atlantic County, NJ	DORDHY	MAYS LANDING QUAD
	·		RT 332
		TAKE)	MAP B
		(Ex	
			MAIN ST ATLANTIC AVE
<u> </u>		WEYMOUTH ROAD	MAP C C MAP
PROTECTION, OFFICE OF NEW JERSEY HERITAGE SEY 08625 (609) 292 · 2028	·	RT 40	
Y HE			MAP O'
ERSE			
VEW J	ADDRESS/DESCRIPTION: 626 - 628 Old Har	ding Hwy - This two	and a half story
, OFFICE OF NI (609) 292 - 2028	house has a gable roof with its bays wide and its shape is much		
FICE () 292	City. The windows are six over asbestos siding covers the exter	six double hung woo	oden sash and grey
<u>o</u> , 89	<pre>semi-detached houses or a two fa porch across the front has new p</pre>	mily house. A scre	eened shed roofed
3CTIC 8625	in the outer bays within the por		
PROTECTIO			
. JER	·		
ME NE¥			
VIRONME NTON, NEW	ORIGINAL USE: Residence CONDITION: Good	CURRENT USE: INTEGRITY:	Residence Fair
F EN,	SIGNIFICANCE: There were only three	houses here on the	
ENT C N 402	were four houses on the 1906 San here on the 1931 atlas. Today t	born atlas, and the	ere were eight houses
RTMI CI	houses were probably houses which the north side of the street in	h the mill operator	rs moved here from
DEPA	enlaring the mill.	in order to the	leave space for
NEW JERSEY DEPARTMENT OF EN CN 402, TREI	REFERENCES: See narrative and	general survey Bik	oliography for
ЕМ ЈЕ	full citations.	-	
Z	NATIONAL REGISTER ELIGIBILITY		
	Meets NR Criteria as: Object Site Structur	re	
	☐ Already Listed — Date		
		D.O.E Date	
	Does Not Meet NR Criteria		
	RSEY DEPARTMENT OF ENVIRONMENTAL PROTECTION OF NEW JERSEY HERITAGE	SURVEY HAMILTON	TOWNSHIP 0112

DATE __1/87

DPF-1858 5/84	РНОТО	INVENTO	
,,,,,	Mays Landing HD, Hamilton Township, Atlantic County, NJ	MAP .	# 014-32 WAYS LANDING QUAD
		14 to	MAP B'
	·	NA PE	MAIN ST ATLANTIC AVE
RITAGE		WEYMOUTH ROAD RT 40	MAP'S
ERSEY HE		M	AP D
L PROTECTION, OFFICE OF NEW JERSEY HERITAGE RSEY 08625 (609) 292 - 2028	has a gable roof with its ridge 1 three bays wide. The first floor wooden sash, and the second floor	windows are six ove windows are new. A	street. It is er six double hung A shed roof porch
10N, OFF 15 (609) 2	has new posts and the main entran	ce is not in the cer	ntral bay.
L PROTECTIC			
- H			
avironme Enton, new	ORIGINAL USE: Residence CONDITION: Good -	CURRENT USE: INTEGRITY:	Residence Fair
NEW JERSEY DEPARTMENT OF ENVIRONME CN 402, TRENTON, NE	There were only three howere four houses on the 1906 Sanbhere on the 1931 atlas. Today the to know whether these are the older this house was sold by the Mays L. Novasack family. There are many,	orn atlas, and there ere are two houses. er or newer ones. T anding Water Power (e were eight houses It is difficult The deed record on Company to the
IEW JERSEY	REFERENCES: See deed records, survey Bibliography for full		general
2	NATIONAL REGISTER ELIGIBILITY		
	☑ Meets NR Criteria as: ☐ Object: ☐ Site ☐ Structure	Part of a District	
		omination Filed — Date	
	SHPO Opinion — Date D	.O.E Date	
	☐ Does Not Meet NR Criteria		
	RSEY DEPARTMENT OF ENVIRONMENTAL PROTECTION OF NEW JERSEY HERITAGE	SURVEY HAMILTON TO	WNSHIP 0112
LISTING	G SURVEY FORM	DATE	

Mays Landing HD, Hamilton Township, Atlantic County, NJ

Continuation of Significance for #381: to the Company during the 1870s and later which include such properties as the homestead of Nicholas Rape and 700 acres. This house, like many others in the survey area was used by the mill to house employees, and an employee later purchased the house. The Water Company acquired their various properties from many people in Mays Landing, frequently the oldest families who still had large landholdings in the nineteenth century.

ADDRESS/DESCRIPTION: 700 Old Harding Hwy This rectangular two story has a hip roof with its narrow end facing the street two bay wide has new windows and the exterior is covered with light yellow alum siding. There is a new porch across the facade. ORIGINAL USE: Residence CURRENT USE: Residence	
ADDRESS/DESCRIPTION: 700 Old Harding Hwy This rectangular two story h has a hip roof with its narrow end facing the street two bay wide. has new windows and the exterior is covered with light yellow alum siding. There is a new porch across the facade.	
ADDRESS/DESCRIPTION: 700 Old Harding Hwy This rectangular two story h has a hip roof with its narrow end facing the street two bay wide. has new windows and the exterior is covered with light yellow alum siding. There is a new porch across the facade.	MP "B"
ADDRESS/DESCRIPTION: 700 Old Harding Hwy This rectangular two story h has a hip roof with its narrow end facing the street two bay wide. has new windows and the exterior is covered with light yellow alum siding. There is a new porch across the facade.	ATLANTIC AVE
	\ \ \ \ \ \ \ \ \ \ \ \ \ \ \ \ \ \ \
	It
CONDITION: Excellent INTEGRITY: Poor	
SIGNIFICANCE: This house probably dates from the early twentieth centure and is associatated with the cotton mill. It is in a style typical several in the survey area. REFERENCES: See general survey Bibliography for full citations.	
REFERENCES: See general survey Bibliography for full citations.	
NATIONAL REGISTER ELIGIBILITY	
☑ Meets NR Criteria as: ☐ Object ☐ Site ☐ Structure ☑ Part of a District	
☐ Already Listed — Date ☐ Nomination Filed — Date	
SHPO Opinion - Date D.O.E Date	
Does Not Meet NR Criteria	
# JERSEY DEPARTMENT OF ENVIRONMENTAL PROTECTION OFFICE OF NEW JERSEY HERITAGE SURVEY HAMILTON TOWNSHIP 0112	

LISTING SURVEY FORM

DPF-185B	РНОТО	INVENTOR	
5/84	Mays Landing HD, Hamilton Townshi Atlantic County, NJ	·P,	# 014-34 AYS LANDING QUAD
į			RT 352
	-	Teta letta	MAP B
			MAIN ST ATLANTIC AVE
NGE		WEYMOUTH ROAD	MAP'S MAP
EY HERITA		RT 40	IP O
JERS	ADDRESS/DESCRIPTION:		
L PROTECTION, OFFICE OF NEW JERSEY HERITAGE RSEY 08625 (609) 292 - 2028	this rectangular two bay wide hacross the facade is supported are new. White wooden clapboar	by square columns. Mos	the screened porch
ON, OF (609	<u>.</u>		
L PROTECTIC JERSEY 08625	•		
L PRO			
IVIRONME ENTON, NEW	ORIGINAL USE: Residence CONDITION: Good	CURRENT USE: INTEGRITY:	Residence Good
T OF EN 402, TRE	SIGNIFICANCE: This probably dates for probably identical to its neighbore.	rom about 1900 and orig	ginally was
RTMEN			
DEPA		•	
NEW JERSEY DEPARTMENT OF ENVIRONME CN 402, TRENTON, NEV	REFERENCES: See general surve citations.	ey Bibliography for ful	.1
Z	NATIONAL REGISTER ELIGIBILITY		h, h, h, h, h, h, h, h, h, h, h, h, h, h
	☑ Meets NR Criteria as: ☐ Object ☐ Site ☐ Struc		
		☐ Nomination Filed — Date ☐ D.O.E. — Date	
•	Does Not Meet NR Criteria		
	RSEY DEPARTMENT OF ENVIRONMENTAL PROTECTION OF NEW JERSEY HERITAGE	SURVEY HAMILTON TO	WNSHIP 0112
LISTING	G SURVEY FORM	DATE1/87	

DPF-185B 5/84	PHOTO Mays Landing HD, Hamilton Township	INVENTORY # 0112-385 NEG. FILE # 014-35
	Atlantic County, NJ	DOROTHY I MAYS LANDING,
	·	QUAD QUAD RT 352
		MAP'B'
	•	Explain 1757
		MAIN ST ATLANTICA
8		WEYMOUTH THE MAP'S" MA
RITAC	·	RT 40
Y HE		MAP D
ERSE		
EW J	ADDRESS/DESCRIPTION: 708-710 Old Harding	Hwy - This is actually a pair of sem
OF N - 202	detached houses or a two family hou	use. White wood clapboards cover the d house. It has a low hip main roof
I, OFFICE OF NI (609) 292 - 2028	and a hip roofed porch, now enclose original architectural detail is hi	ed with jalousies. Much of the
L PROTECTION, OFFICE OF NEW JERSEY HERITAGE RSEY 08625 (609) 292 · 2028	•	
ECTI(·	
L PROTECTIC		
3		
NME I, NEV		
avironme enton, new	ORIGINAL USE: Residence CONDITION: Good	CURRENT USE: Residence INTEGRITY: Good
	SIGNIFICANCE:	te from the early twentieth century
AENT OF EN CN 402, TRE	and was probably originally identic	cal to its neighbor.
RTM		
DEP/		
RSEY	REFERENCES: See general survey B	Bibliography for full
NEW JERSEY DEPARTMENT OF EN CN 402, TRI	citations.	
Z	NATIONAL REGISTER ELIGIBILITY	
	☑ Meets NR Criteria as: ☐ Object ☐ Site ☐ Structure	☑ Part of a District
		mination Filed — Date
	☐ SHPO Opinion — Date ☐ D.O ☐ Does Not Meet NR Criteria	D.E Date
	RSEY DEPARTMENT OF ENVIRONMENTAL PROTECTION	SURVEY_HAMILTON TOWNSHIP 0112
	OF NEW JERSEY HERITAGE	DATE 1/87
TI21 IMC	G SURVEY FORM	VAIC

DPF-185B	РНОТО	INVENTORY # 0112-386
5/84	Mays Landing HD, Hamilton Township Atlantic County, NJ	NEC FILE # 014-36
AE L PROTECTION, OFFICE OF NEW JERSEY HERITAGE NEW JERSEY 08625 (609) 292 - 2028	houses or a two family house with parallel to the street and white a	g Hwy. This is a pair of semi-detached gable roof. Its ridge line is asbestos siding covers the exterior. Ly enclosed and a porch crosses the
VIRONME NTON, NEW	ORIGINAL USE: Residence CONDITION: Fair	CURRENT USE: Residence INTEGRITY: Fair
NEW JERSEY DEPARTMENT OF ENV CN 402, TREN	SIGNIFICANCE: In the 1870s there were atlas shows four and the 1931 Sank were all associated with the cotto	four houses here. The 1906 Sanborn oorn atlas shows three. These houses
_	NATIONAL REGISTER ELIGIBILITY Meets NR Criteria as: Object Site Structure Already Listed — Date Nor SHPO Opinion — Date D.0	•
	ERSEY DEPARTMENT OF ENVIRONMENTAL PROTECTION E OF NEW JERSEY HERITAGE	SURVEY_HAMILTON TOWNSHIP 0112
	G SURVEY FORM	DATE1/87

DPF-185B 5/84	PHOTO Mays Landing HD, Hamilton Township, Atlantic County, NJ	INVENTOR NEG. FILE DOROTHY I M QUAD	# 0112-387 # 015-02 AYS LANDING QUAD RT =52 MAP "B"
IERSEY HERITAGE	·	WEYMOUTH ROAD RT 40	MAIN ST ATLANTIC AVE MAP C' MAP A AP D' MAP
L PROTECTION, OFFICE OF NEW JERSEY HERITAGE JERSEY 08625 (609) 292 - 2028	ADDRESS/DESCRIPTION: 607 West Jersey Ave houses or a two family house two and wide. Some of the windows are set i siding covers the exterior. A gable the street. There are exposed rafte roof and the porch roof on the first	a half stories hing pairs and olive roof has its rider ends under the	igh and four bays green asbestos ge line parallel to eaves of the gable
NEW JERSEY DEPARTMENT OF ENVIRONME CN 402, TRENTON, NEW J	ORIGINAL USE: Residence CONDITION: Good SIGNIFICANCE: This pair of houses is shown although this pair is rather small for it combines simple building material efficient two family home, construct mill workers.	or a pair of semi s with simple des ed for a late nine	detached houses, ign to provide an eteenth century
NEW JER	REFERENCES: See general survey Bicitations. NATIONAL REGISTER ELIGIBILITY Meets NR Criteria as: Object Site Structure		

W JERSEY DEPARTMENT OF ENVIRONMENTAL PROTECTION OFFICE OF NEW JERSEY HERITAGE

Already Listed - Date _____

SHPO Opinion - Date

Does Not Meet NR Criteria

SURVEY HAMILTON TOWNSHIP 0112

☐ Nomination Filed — Date _____

DATE __1/87

☐ D.O.E. - Date_____

DPF-185B	РНОТО	INVENTOR	
5/84	Mays Landing HD, Hamilton Township Atlantic County, NJ	NEG. FILE	SLANDING
		14	RT 332
		1 KNAPELL	MAIN ST ATLANTIC AVE
TAGE		WEYMOUTH ROAD	MAP'S CALLED
RSEY HERI	·	RT 40	
IEW JEI	ADDRESS/DESCRIPTION: 615-617 W. Jersey.	This two and a half	story pair of
L PROTECTION, OFFICE OF NEW JERSEY HERITAGE RSEY 08625 (609) 292 - 2028	semi-detached houses or two family the front, but one side has red we hung sash windows. A gable roof house to use on this four bay wide house	y house has white alu ood clapboards and si has its ridge line pa hip roof. Many new	minium siding on x over six double rallel to the
L PROTECTION LERSEY 08625			
3r ¥			
VIRONME 'NTON, NEW	ORIGINAL USE: Residence CONDITION: Excellent	CURRENT USE: INTEGRITY:	Residence
NEW JERSEY DEPARTMENT OF EN CN 402, TRE	SIGNIFICANCE: This, like many other ho the cotton mill for workers' housi		rhood was used by
Y DEPARTIV			
VEW JERSE	REFERENCES: See general survey citations.	Bibliography for ful	1
	NATIONAL REGISTER ELIGIBILITY		
	☑ Meets NR Criteria as: ☐ Object ☐ Site ☐ Structure		•
		omination Filed — Date O.E. — Date	
		· · · · · · · · · · · · · · · · · · ·	
į.	Does Not Meet NR Criteria		_
	Does Not Meet NR Criteria RSEY DEPARTMENT OF ENVIRONMENTAL PROTECTION OF NEW JERSEY HERITAGE	SURVEY HAMILTON TOW	

DPF-185B 5/84	PHOTO Mays Landing HD, Hamilton Township	INVENTOR	Y# 0112-389
3/04	Atlantic County, NJ	MAP DORDHY M	# 015-04
		QUAD	QUAD RT 332
		1/4	MAP B
		1	13" ST P
	-	NA PE	No. of the last of
		1	MAIN ST ATLANTIC AVE
NGE		WEYMOUTH ROAD	
L PROTECTION, OFFICE OF NEW JERSEY HERITAGE RSEY 08625 (609) 292 - 2028		RT 40	KAO 3
3Y HE		M	PO
ERSE			
EW J	ADDRESS/DESCRIPTION: 623-35 W. Jersey.	The last houses in	this group on West
OF N	Jersey Avenue are similar to the o semi-detached houses or a two fami	others. This is also ily house. The ridge	o a pair of e line of its gable
FICE 292	roof is parallel to the street. To a porch with hip roof supported by	The building is four	bays wide and has
I, OFFICE OF NI (609) 292 - 2028	asphalt paper covers the exterior.		blick pactern
TION 25			
OTEC			
L PROTECTIO			
- ≰			
VIRONME NTON, NEW			
VIRONME NTON, NE	ORIGINAL USE: Residence CONDITION: Fair	CURRENT USE: INTEGRITY:	Residence Fair
NEW JERSEY DEPARTMENT OF EN CN 402, TRE	SIGNIFICANCE: There were row houses or	this site according	to the 1931
NT C	Sanborn Atlas. Although the archi construction date of the late nine	tectural features in teenth of early twe	ndicate a
ZTME CP	The Sanborn Atlas information thus This, and the other houses on the	s indicates a later of	construction date.
EPAI	Belcoville.	block might also hav	been moved from
EY D	_		_
JERS	REFERENCES: See general survey citations.	Bibliography for ful	.1
NEW			
	NATIONAL REGISTER ELIGIBILITY		
	Meets NR Criteria as: Object Site Structure		·
	☐ Already Listed — Date ☐ N		
	☐ SHPO Opinion — Date ☐ D. ☐ Does Not Meet NR Criteria	.O.E Date	
1	LI Does not meet nik Chiena		
, . JE	ERSEY DEPARTMENT OF ENVIRONMENTAL PROTECTION		
		SURVEY HAMILTON TO	NNSHIP 0112

DPF-185B 5/84	PHOTO Mays Landing HD, Hamilton Townsh	in INVENTOR NEG. FILE	Y # 0112-390 # 015-05
	Atlantic County, NJ	DOROTHY! MA	NYS LANDING QUAD
		18 to	MAP B
	-	THE SE	
36		WEYMOUTH ROAD	MAP C ATLANTIC AVI
EY HERITAG		RT 40	P'D'
JERSI			
PROTECTION, OFFICE OF NEW JERSEY HERITAGE SEY 08625 (609) 292 - 2028	ADDRESS/DESCRIPTION: 909 Longwood Ave. the exterior of this two and a h roof faces the street, and it is hung wooden sash windows. There Fat Tuscan columns on brick pier the facade.	two bays wide with twis a one story additi	end of its gable to over two double on at the side.
VIRONME L'PROTECTION NTON, NEW JERSEY 08625	•		
VIRONME NTON, NEV	ORIGINAL USE: Residence CONDITION: Excellent	CURRENT USE: INTEGRITY:	Residence Good
ENT OF EN N 402, TRE	SIGNIFICANCE: This is shown as a two atlas. This house shows a combi		
C	architectural elements.		
SEY DEPARTM			
NEW JERSEY DEPARTM C	architectural elements. REFERENCES: See general surve citations.	y Bibliography for ful	
NEW JERSEY DEPARTMENT OF ENCOPENT	REFERENCES: See general surve	y Bibliography for ful	
NEW JERSEY DEPARTM C	REFERENCES: See general surve citations.		
NEW JERSEY DEPARTM C	REFERENCES: See general surve citations. NATIONAL REGISTER ELIGIBILITY Meets NR Criteria as: Object Site Struct	ure Part of a District Nomination Filed — Date	
NEW JERSEY DEPARTM C	REFERENCES: See general surve citations. NATIONAL REGISTER ELIGIBILITY Meets NR Criteria as: Object Site Struct Already Listed - Date	ure Part of a District	
	REFERENCES: See general surve citations. NATIONAL REGISTER ELIGIBILITY Meets NR Criteria as: Object Site Struct Already Listed - Date	ure Part of a District Nomination Filed — Date	
₩ JE	REFERENCES: See general surve citations. NATIONAL REGISTER ELIGIBILITY Meets NR Criteria as: Object Site Struct Already Listed - Date	ure Part of a District Nomination Filed — Date	

PF-185B	PHOTO Mayor Landing UD Hamilton Movembin	INVENTO	
,,,,	Mays Landing HD, Hamilton Township, Atlantic County, NJ		E # 015-06
		QUAD	QUAD RT 332
		161	26
		1	MAP B'
	-	Ergi	1.5° A
			MAIN ST ATLANTIC AVE
			MAP C MAP
AGE		WEYMOUTH ROAD	
L PROTECTION, OFFICE OF NEW JERSEY HERITAGE RSEY 08625 (609) 292 - 2028		RT 40	A STATE OF THE STA
HE		/N	WP'0
(SE)			* A
'JER	ADDRESS/DESCRIPTION:		<u> </u>
ZEW 88	905 Longwood Ave	This house is two	and a half stories
OF NE - 2028	high and has a pointed arch window street. It has two over two double	in the gable end t	hat faces the
ICE 292.	asbestos siding covering the exteri	or. A shed roofed	l porch on the front
I, OFFICE (609) 292	has new posts.		
Σ. Θ.			
CTI(
OTE 7 08			
PR			
NE NE			
VIRONME L PROTECTIC	ORIGINAL USE: Residence	CURRENT USE:	Residence
VIR	CONDITION: Good	INTEGRITY:	Fair
F EN TRE	SIGNIFICANCE: The 1931 Sanborn Atlas sh	ows this as a two	story dwolling
T O	with a porch across the facade. Go	thic architectural	elements on this
CN	house include the arched window in	the gable end and	the long two over
IRT	two double hung windows. The house of the century.	appears to date in	om near the turn
)EP/			
EY I			
ERS	REFERENCES: See general survey B	ibliography for fu	11
NEW JERSEY DEPARTMENT OF EN CN 402, TRE	citations.		
Z	NATIONAL REGISTER ELICIPIA INV		
:	NATIONAL REGISTER ELIGIBILITY		
	☑ Meets NR Criteria as: ☐ Object ☐ Site ☐ Structure		•
	Already Listed - Date Non		
	•	E. – Date	
	Does Not Meet NR Criteria		
	ERSEY DEPARTMENT OF ENVIRONMENTAL PROTECTION E OF NEW JERSEY HERITAGE	SURVEY HAMILTON TO	WNSHIP 0112
	G SURVEY FORM	DATE1/87	

DPF-185B 5/84

DPF-185B 5/84	РНОТО		VENTORY #		92
3/6 4	Mays Landing HD, Hamilton Township Atlantic County, NJ		EG. FILE # 015. AP OTHY! MAYS LAND!		
	retailed country, No	Q	UAD QUAD	ING	
			4	881	—RT 332
			to smst	SE SE	MAP B
	-		Est Total	51	
				AIN ST	ATLANTIC A
62)				MPC"	MAF
L PROTECTION, OFFICE OF NEW JERSEY HERITAGE RSEY 08625 (609) 292 - 2028			MOUTH	\ \ \ \ \ \ \ \ \ \ \ \ \ \ \ \ \ \ \	
ERIT		RT			
ЕУ Н			MAP D		Real Co.
ERSI			A STATE OF THE STA		ALLER
EW J	ADDRESS/DESCRIPTION: 901 Longwood Ave	This house is	two and a	half	stories
F NF 2028	high and has a pointed arch window	in the gable	end that fa	ices the	he
CE 0	street. It has two over two double aluminium siding covering the extern	e hung wooden	sash window	vs and	white
4, OFFICE OF NI (609) 292 - 2028	front has heavy turned posts with	lacy brackets	and a sawn	friez	e.
N, O (60					
CTIC 1625					
OTE Y 08					
L PR RSE					
₹					
NME , NE					
VIRONME L PROTECTIC NTON, NEw JERSEY 08625	ORIGINAL USE: Residence CONDITION: Excellent	CURRENT U		dence	
	SIGNIFICANCE:				
r OF 02, T	This house is shown on the dwelling with an auto repair shop	ne 1931 Sanbor in a separate	n atlas as	a two	story
AENT OF EN CN 402, TRE	The millwork displays excellent lat	te nineteenth	century cra	ftsme	
IRTA	The house probably dates from near	the turn of t	ne century.	•	
DEP/					
SEY					
JER	REFERENCES: See general survey I citations.	Bibliography f	or full		
NEW JERSEY DEPARTMENT OF EN CN 402, TRE					
	NATIONAL REGISTER ELIGIBILITY				
	☑ Meets NR Criteria as: ☐ Object ☐ Site ☐ Structure	Part of a District			
		mination Filed — Date _			
		O.E Date			
_	Does Not Meet NR Criteria				
	RSEY DEPARTMENT OF ENVIRONMENTAL PROTECTION	SURVEY HAMILT	ON TOWNSHIE	P 0112	
OFFICE	E OF NEW JERSEY HERITAGE				
LISTING	G SURVEY FORM	DATE1/87			···

DP (5/8	85B

NEW JERSEY DEPARTMENT OF ENVIRONME	L PROTECTION, OFFICE OF NEW JERSEY HERITAC
CN 402, TRENTON, NEW	CN 402, TRENTON, NEW JERSEY 08625 (609) 292 - 2028

Mays La	nding	HD,	Hamilton	Township,
Atlanti	c Coun	ity,	NJ	

INVENTO	RY # 011:	2-393
NEG. FILE	# 015-08	
DOROTHY; N	ANDING CAND	
15 to	ST ST ST	MAP "B"
TA TELLA OF	1351 MAIN	T ATLANTIC AVE
WEYMOUTH ROAD	MAP	MAPA
RT 40	Kri AO	SS S TO THE TOTAL PROPERTY OF THE TOTAL PROP
St. St.	X	TALL

ADDRESS/DESCRIPTION:

827 Longwood Ave. - This three bay wide, two and a half story house has a gable roof with its ridgeline parallel to the street and a steep cross gable in the center. Interior end chimneys project through the ridgeline. The windows are new, but they are surrounded by wood frames with heavy moulded lintels. Heavy turned posts support the hip roof of the porch across the facade which has a spindle frieze and wood balustrade. The entrance is in the central bay of this house which appears to date from about 1880 - 1890.

ORIGINAL	USE	:
CONDITION	V :	Good

Residence

CURRENT USE: INTEGRITY:

Residence Good

SIGNIFICANCE:

On the 1931 Sanborn atlas this is a two story dwelling with porch across the facade and a wing at the rear. The Gothic and Stick style elements, including Gothic-arched windows in the gable ends and the cross gable on the facade and open brackets on the porch are a typical combination on many houses in the survey area. This appears to be the oldest house on this street.

REFERENCES:

See general survey Bibliography for full

citations.

NA	TI	NC	A	L	RE	G	S	TEF	Ł	EL	IC	11	31	L	T	Y
					•											

Meets NR Criteria as:	Object Site	☐ Structure	Part of a District	•
☐ Already Listed — Date		☐ No	mination Filed — Date _	
☐ SHPO Opinion - Date		□ D .0	.E Date	

Does Not Meet NR Criteria

W JERSEY DEPARTMENT OF ENVIRONMENTAL PROTECTION OFFICE OF NEW JERSEY HERITAGE

SURVEY HAMILTON TOWNSHIP 0112

LISTING SURVEY FORM

DPF-1858	РНОТО	INVENTO	ORY # 0112-394
5/84	Mays Landing HD, Hamilton Township Atlantic County, NJ		E # 015-09 MAYS LANDING QUAD
	·		RT 352
		J. Fr.	MAP 'B'
	-	T. K. A.	The state of the s
cu .		WEVWO	MAIN ST ATLANTIC AV
HERITAG	-	ROAD RT 40	MAP D
RSEY			
L PROTECTION, OFFICE OF NEW JERSEY HERITAGE RSEY 08625 (609) 292 - 2028	ADDRESS/DESCRIPTION: 815 Longwood Ave the street tops this two and a hal two over two double hung wood sash shed roofed porch with new posts of siding covers the exterior.	f story, two bay w windows with some	ide house. It has replacements. A
ON, OF			
TECT: 0862			
L PRC ERSEY			
MEW L			
VIRONME L PROTECTIC NTON, NEW JERSEY 08625	ORIGINAL USE: Residence CONDITION: Excellent	CURRENT USE: INTEGRITY:	Residence Fair
aent of en CN 402, tre	SIGNIFICANCE: The 1931 Sanborn Atlas s with porch across the facade. Thi in the survey area, and throughout	s two story cotta	ge, typical of many
PARTME CN	near the turn of the century.	Actuality Councy	probably dates from
NEW JERSEY DEPARTMENT OF EN CN 402, TRE	REFERENCES: See general survey citations.	Bibliography for f	ull
_	NATIONAL REGISTER ELIGIBILITY		
	Meets NR Criteria as: Object Site Structure		•
	☐ Already Listed — Date ☐ No		
	☐ SHPO Opinion — Date ☐ D. ☐ Does Not Meet NR Criteria	O.E Date	
	RSEY DEPARTMENT OF ENVIRONMENTAL PROTECTION OF NEW JERSEY HERITAGE	SURVEY HAMILTON TO	OWNSHIP 0112
LISTING	G SURVEY FORM	DATE1/87	

DPF-185B 5/84	РНОТО	INVENTORY # 0112-395
5/64	Mays Landing HD, Hamilton Townshi	I MAP .
	Atlantic County, NJ	QUAD I QUAD
		RT 332
		MAP B
		(2) 137 7 51
		The state of the s
		MAIN ST ATLANTIC AVE
<u> </u>		WEYMOUTH MAP
TAG		ROAD
ER	·	RT 40
EY H		MAP D
PROTECTION, OFFICE OF NEW JERSEY HERITAGE SEY 08625 (609) 292 - 2028		
N.	ADDRESS/DESCRIPTION:	This are and a half story house is on
F NE :028	of twelve on this block that appe	This one and a half story house is on ear to have been identical when they
I, OFFICE OF NI (609) 292 - 2028	were constructed. Large shed roo	of dormers projects from the sides of a
FFIC 9) 29	gable roof which has its end fact wide and a one story shed roofed	ing the street. The facade is two bays porch crosses it. White asbestos
<u>5</u> 8	siding covers the exterior of thi	is one.
T107 25		
TEC 086	·	
PRO SEY		
L PROTECTIC		
*		
N. N.	ORIGINAL USE: Residence	CURRENT USE: Residence
VIRONME 'NTON, NEW	ORIGINAL USE: Residence CONDITION: Good	INTEGRITY: Fair
F EN TRE	SIGNIFICANCE:	931 Sanborn Atlas. According to a
AENT OF EN CN 402, TRE	local source, this one and a half	f story house, like the others on the
CN	block which are identical to it.	was moved from Belcoeville, where they
ART.	proprietors of the Cotton Mill.	They were moved to this site by the
DEP,	<u></u>	•
EY I		
ERS		See general survey Bibliography
NEW JERSEY DEPARTMENT OF ENVIRONME CN 402, TRENTON, NE	for full citations.	
Z	NATIONAL REGISTER ELIGIBILITY	
	•	NT - A TOLL
	Meets NR Criteria as: ☐ Object ☐ Site ☐ Structure	
	Already Listed – Date Dresses	D.O.E. – Date
	☐ SHPO Opinion — Date ☐ Does Not Meet NR Criteria	J.U.E Valc
	RSEY DEPARTMENT OF ENVIRONMENTAL PROTECTION OF NEW JERSEY HERITAGE	SURVEY HAMILTON TOWNSHIP 0112
LICTOR	SURVEY FORM	DATE1/87

DPF-185B 5/84	РНОТО	INVENTORY #	0112-396
3/64	Mays Landing HD, Hamilton Township, Atlantic County, NJ	NEG. FILE # 015. MAP DOROTHY I MAYS LANDII QUAD QUAD	NG
		LA LEW ST	WAP 'B'
RITAGE		WEYMOUTH ROAD RT 40	ATEANTIC AVE
IERSEY HEI		MAP D	
L PROTECTION, OFFICE OF NEW JERSEY HERITAGE JERSEY 08625 (609) 292 - 2028	ADDRESS/DESCRIPTION: 806 Longwood Ave This or one of twelve on this block that appear to were constructed. Large shed roof dormers gable roof which has its end facing the stander and a one story shed roofed porch, no yellow asbestos siding covers the exterior	o have been identi s project from the treet. The facade ow enclosed, cross	cal when they sides of a is two bays
AVIRONME Enton, New	" - TCDI GCIICE	RRENT USE: Resi TEGRITY: Fair	dence
NEW JERSEY DEPARTMENT OF EN CN 402, TREI	SIGNIFICANCE: This is shown on the 1931 Sanbor local source, this one and a half story he block which are identical to it, was moved were built during World War I. They were proprietors of the Cotton Mill.	rn Atlas. Accordouse, like the oth	ing to a ers on the . where they
NEW JERSEY	REFERENCES: See general survey Bibliogr citations.	caphy for full	
_	NATIONAL REGISTER ELIGIBILITY		
	☑ Meets NR Criteria as: ☐ Object ☐ Site ☐ Structure ☑ Part of	a District	
	i	ed - Date	
	☐ SHPO Opinion — Date ☐ D.O.E. — Date ☐ D.O.E. — Date		
] W JE	RSEY DEPARTMENT OF ENVIRONMENTAL PROTECTION	W1 N.T. Man	0112
OFFICE	E OF NEW JERSEY HERITAGE SURVEY	HAMILTON TOWNSHIP	0112

/84	Mays Landing HD, Hamilton Townshi	
	Atlantic County, NJ	DOROTHY I MAYS LANDING
		QUAD QUAD RT 352
		MAP B
		MAP B'
		The state of the s
		RT.
		MAIN ST ATEANTIC AVE
9		WEYMOUTH
TA(ROAD T
ERI	·	RT 40
ХН		MAP D'
RSE		
L PROTECTION, OFFICE OF NEW JERSEY HERITAGE RSEY 08625 (609) 292 - 2028	ADDRESS/DESCRIPTION:	
NEV 28	810 Longwood Ave.	- This one and a half story house is
OF NE - 2028	one of twelve on this block that were constructed. Large shed room	appear to have been identical when they f dormers project from the sides of a
1CE	gable roof which has its end faci	ng the street. The facade is two bays
(609) 292	wide and large Doric columns supp	ort the shed roof of a one story porch
S. S	It also has six over one double h	boards cover the exterior of this one.
7TIC 625		ang weeden saon wandows.
E &		
PRO SEY		
L PROTECTIC		
ω έ		
Z Z		
IRO TO	ORIGINAL USE: Residence	CURRENT USE: Residence INTEGRITY: Excellent
ENVIRONME FRENTON, NEW.	CONDITION: Good - SIGNIFICANCE:	INTEGRITY: Excellent
OF 2, T	This is shown on the 19	31 Sanborn Atlas. According to a
MENT 01 CN 402,		story house, like the others on the was moved from Belcoeville, where they
C	were built during World War I. T	hey were moved to this site by the
AR	proprietors of the Cotton Mill.	
DEF		
SEY		
ER	REFERENCES: See General Bibliography	y for Citations.
NEW JERSEY DEPARTMENT OF CN 402, T		
Z	NATIONAL REGISTER ELIGIBILITY	
	•	
	☑ Meets NR Criteria as: ☐ Object ☐ Site ☐ Structure	
		Nomination Filed — Date
		D.O.E Date
	☐ Does Not Meet NR Criteria	
	RSEY DEPARTMENT OF ENVIRONMENTAL PROTECTION OF NEW JERSEY HERITAGE	SURVEY HAMILTON TOWNSHIP 0112
	C STRVEY FORM	DATE 1/87

INVENTORY # 0112-397

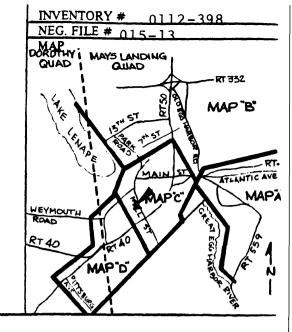
DPF-185B 5/84

PHOTO

L PROTECTION, OFFICE OF NEW JERSEY HERITAGE

CN 402, TRENTON, NEW JERSEY 08625 (609) 292 - 2028

NEW JERSEY DEPARTMENT OF ENVIRONME



ADDRESS/DESCRIPTION:

814 Longwood Ave. - This one and a half story house is one of twelve on this block that appear to have been identical when they were constructed. Large shed roof dormers projects from the sides of a gable roof which has its end facing the street. The facade is two bays wide and a one story shed roofed porch with plain Doric columns crosses it. Light green aluminium siding covers the exterior of this one, and it also has new windows.

ORIGINAL USE: CONDITION: Good

Residence

CURRENT USE: INTEGRITY:

Residence

Fair

SIGNIFICANCE:

This is shown on the 1931 Sanborn Atlas. According to a local source, this one and a half story house, like the others on the block which are identical to it, was moved from Belcoeville, where they were built during World War I. They were moved to this site by the proprietors of the Cotton Mill.

REFERENCES:

See general survey Bibliography for full

citations.

NATIONAL REGIS	TER EI	IGIBII	$\mathbf{I}\mathbf{T}\mathbf{Y}$
----------------	--------	---------------	----------------------------------

Meets NR Criteria as:	Object Site	☐ Structure	☐ Part of a District	
Already Listed - Date		☐ No:	mination Filed - Date	

SHPO Opinion - Date

D.O.E. - Date____

Does Not Meet NR Criteria

SURVEY HAMILTON TOWNSHIP 0112

LISTING SURVEY FORM

SURVEY HAMILTON TOWNSHIP 0112

DATE __1/87

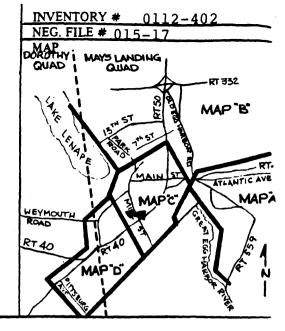
W JERSEY DEPARTMENT OF ENVIRONMENTAL PROTECTION

OFFICE OF NEW JERSEY HERITAGE

DPF-185B 5/84	РНОТО	INVENTORY # 0112-400
5/64	Mays Landing HD, Hamilton Township, Atlantic County, NJ	DOROTHY! MAYS LANDING
		MAP B'
VGE		MAIN ST ATLANTIC AV
ERSEY HERITA		RT 40 MAP TO
PROTECTION, OFFICE OF NEW JERSEY HERITAGE SEY 08625 (609) 292 - 2028	of twelve on this block that appear were constructed. Large shed roof	dormers projects from the sides of a the street. The facade is two bays orch crosses it. White asbestos
r JER		
VIRONN NTON, 1	ORIGINAL USE: Residence CONDITION: Good	CURRENT USE: Residence INTEGRITY: Fair
NEW JERSEY DEPARTMENT OF ENVIRONME CN 402, TRENTON, NE	SIGNIFICANCE: This is shown on the 1931 local source, this house was moved constructed during World War I.	Sanborn Atlas. According to a from Belcoeville, where it was
VEW JERSEY DI	REFERENCES: See general survey B citations.	ibliography for full
2	NATIONAL REGISTER ELIGIBILITY	
		Part of a District mination Filed — Date .E. — Date
	RSEY DEPARTMENT OF ENVIRONMENTAL PROTECTION	SURVEY HAMILTON TOWNSHIP 0112
	OF NEW JERSEY HERITAGE SURVEY FORM	DATE 1/87
		

DPF-185B 5/84	РНОТО	INVENTORY # 0112-401 NEG. FILE # 015-16
5/0-4	Mays Landing HD, Hamilton Township Atlantic County, NJ	DOROTHY I MAYS LANDING QUAD QUAD
		MAP B'
95		MAIN ST ATLANTIC AVE
ERSEY HERITAC		RT 40 MAP 0
L PROTECTION, OFFICE OF NEW JERSEY HERITAGE RSEY 08625 (609) 292 - 2028	one of twelve on this block that ap were constructed.Large shed roof do	the street. The facade is two bays orch, now enclosed, crosses it.
VIRONME LPROTECTION NTON, NEW JERSEY 08625		
VIRONME NTON, NEW	ORIGINAL USE: Residence CONDITION: Good	CURRENT USE: Residence INTEGRITY: Fair
NEW JERSEY DEPARTMENT OF EN CN 402, TRE	SIGNIFICANCE: This is shown on the 1931 the 1931 Sanborn Atlas. According moved from Belcoville, where it was The owners of the cotton mill moved	s constructed during World War I.
IEW JERSEY D	REFERENCES: See general survey le citations.	Bibliography for full
2	NATIONAL REGISTER ELIGIBILITY	
	☑ Meets NR Criteria as: ☐ Object ☐ Site ☐ Structure	Part of a District
	☐ Already Listed — Date ☐ No.	mination Filed — Date
		D.E Date
1	Does Not Meet NR Criteria	
	RSEY DEPARTMENT OF ENVIRONMENTAL PROTECTION OF NEW JERSEY HERITAGE	SURVEY HAMILTON TOWNSHIP 0112
LISTING	G SURVEY FORM	DATE1/87

РНОТО	
Mays Landing HD, Atlantic County,	Township,



ADDRESS/DESCRIPTION:

908 Longwood Ave. - This one and a half story house is one of twelve on this block that appear to have been identical when they were constructed - probably in the 1920s. Large shed roof dormers projects from the sides of a gable roof which has its end facing the street. The facade is two bays wide and a one story shed roofed screened porch crosses it. The windows are six over one double hung wooden sash. Light green asbestos siding covers the exterior of this one.

ORIGINAL	USE:	
CONDITION	1:	Good

Residence

CURRENT USE: INTEGRITY:

Residence

CONDITION: SIGNIFICANCE:

This is shown on the 1931 Sanborn Atlas. According to a local source, this one and a half story house, like the others on the block which are identical to it, was moved from Belcoeville, where they were built during World War I. They were moved to this site by the proprietors of the Cotton Mill.

REFERENCES:

See general survey Bibliography for full citations.

NATIONAL REGISTER ELIGIBILITY

☑ Meets NR Criteria as: ☐ Object ☐ Site	☐ Structure
Already Listed - Date	☐ Nomination Filed — Date
SHPO Opinion - Date	□ D.O.E. – Date

Does Not Meet NR Criteria

W JERSEY DEPARTMENT OF ENVIRONMENTAL PROTECTIONOFFICE OF NEW JERSEY HERITAGE

SURVEY HAMILTON TOWNSHIP 0112

LISTING SURVEY FORM

DPF-185B 5/84	РНОТО	INVENTO	
3/64	Mays Landing HD, Hamilton Townshi Atlantic County, NJ		E # 015-18 MAYS LANDING QUAD RT 352
	-	La Resident Control of the Control o	MAP 'B'
3Y HERITAGE	·	ROAD RT 40	MAIN ST ATLANTIC AVI
ERSE		No.	
L PROTECTION, OFFICE OF NEW JERSEY HERITAGE RSEY 08625 (609) 292 - 2028	ADDRESS/DESCRIPTION: 912 Longwood Ave. one of twelve on this block that were constructed. Large shed roo gable roof which has its end faci wide and a one story shed roofed covers the exterior of this one.	f dormers project fing the street. The	identical when they com the sides of a facade is two bays
VIRONME L PROTECTIOI NTON, NEW JERSEY 08625			
VIRONME 'NTON, NEV	ORIGINAL USE: Residence CONDITION: Good	CURRENT USE: INTEGRITY:	Residence Fair
NEW JERSEY DEPARTMENT OF ENVIRONME CN 402, TRENTON, NE	SIGNIFICANCE: This is shown on the 1933 local source, this one and a half block which are identical to it, were built during World War I. The proprietors of the Cotton Mill.	story house, like t was moved from Belco	the others on the peville, where they
NEW JERSEY	REFERENCES: See general survey citations.	Bibliography for fu	111
2	NATIONAL REGISTER ELIGIBILITY		
	Meets NR Criteria as: Object Site Structure	e Part of a District	
	_	Nomination Filed - Date	
	☐ SHPO Opinion — Date ☐ I ☐ Does Not Meet NR Criteria	D.O.E Date	
	RSEY DEPARTMENT OF ENVIRONMENTAL PROTECTION	UNITED TO	OWNGUID 0112
OFFICE	OF NEW JERSEY HERITAGE	SURVEY HAMILTON TO	DANGUTA ATTS
LISTING	C CITEVEY FORM	DATE 1/87	

1	Marra Tandina UD Hamilton Marra	ship	
	Mays Landing HD, Hamilton Towns Atlantic County, NJ	DORD	P THY! MAYS LANDING,
		Qu	AD QUAD RT 932
			MAP B
		,	
	•		The last of the second of the
			RI RI
			MAIN ST ATLANTIC AVE
ப		WEYM	MAP:
AG		ROAD	
RIT		RT 40	
HE			MAP O
EΥ		 	
RSI			
PROTECTION, OFFICE OF NEW JERSEY HERITAGE RSEY 08625 (609) 292 - 2028	ADDRESS/DESCRIPTION: 016 Target 2 Ave		
% KEV	are roudwood Ave	e This one and a	a half story house is
3F 1	one of twelve on this block that were constructed. Large shed n	coof dormers project	ets from the sides of a
E (gable roof which has its end fa	icing the street.	The facade is two bays
FIC (wide and a one story shed roofe	ed porch with new	metal posts crosses it.
909	Light blue and green asbestos s	siding covers the	exterior of this one.
N. C.	The windows are six over one do	ouble hung wooden	sash.
7TI 625	•		
DEC 086			
RO'EY			
P S			
1 🔀			
चि			
चि			
चि	and and and and and and and and and and	CURRENT II	cr. Pasidanca
चि	ORIGINAL USE: Residence	CURRENT US	
चि	CONDITION: Good	INTEGRITY	Fair
चि	CONDITION: Good SIGNIFICANCE: According to a local	INTEGRITY source, this one	Fair and a half story house,
चि	CONDITION: Good SIGNIFICANCE: According to a local like the others on the block when the block	INTEGRITY source, this one nich are identical	and a half story house, to it, was moved from
चि	CONDITION: Good SIGNIFICANCE: According to a local like the others on the block who belook where they were by	INTEGRITY source, this one nich are identical wilt during World	and a half story house, to it, was moved from War I. They were moved
चि	CONDITION: Good SIGNIFICANCE: According to a local like the others on the block wh Belcoeville, where they were by to this site by the proprietors	INTEGRITY source, this one nich are identical wilt during World	and a half story house, to it, was moved from War I. They were moved
चि	CONDITION: Good SIGNIFICANCE: According to a local like the others on the block who belook where they were by	INTEGRITY source, this one nich are identical wilt during World	and a half story house, to it, was moved from War I. They were moved
चि	CONDITION: Good SIGNIFICANCE: According to a local like the others on the block wh Belcoeville, where they were by to this site by the proprietors	INTEGRITY source, this one nich are identical wilt during World	and a half story house, to it, was moved from War I. They were moved
चि	CONDITION: Good SIGNIFICANCE: According to a local like the others on the block wh Belcoeville, where they were by to this site by the proprietors the 1931 Sanborn Atlas.	INTEGRITY source, this one nich are identical uilt during World s of the Cotton Mi	Fair and a half story house, to it, was moved from War I. They were moved ll. This is shown on
चि	CONDITION: Good SIGNIFICANCE: According to a local like the others on the block who Belcoeville, where they were but to this site by the proprietors the 1931 Sanborn Atlas. REFERENCES: See general surv	INTEGRITY source, this one nich are identical wilt during World	Fair and a half story house, to it, was moved from War I. They were moved ll. This is shown on
चि	CONDITION: Good SIGNIFICANCE: According to a local like the others on the block wh Belcoeville, where they were by to this site by the proprietors the 1931 Sanborn Atlas.	INTEGRITY source, this one nich are identical uilt during World s of the Cotton Mi	Fair and a half story house, to it, was moved from War I. They were moved ll. This is shown on
NEW JERSEY DEPARTMENT OF ENVIRONME CN 402, TRENTON, NEW JER	CONDITION: Good SIGNIFICANCE: According to a local like the others on the block who Belcoeville, where they were but to this site by the proprietors the 1931 Sanborn Atlas. REFERENCES: See general surv	INTEGRITY source, this one nich are identical uilt during World s of the Cotton Mi	Fair and a half story house, to it, was moved from War I. They were moved ll. This is shown on
चि	CONDITION: Good SIGNIFICANCE: According to a local like the others on the block who Belcoeville, where they were but to this site by the proprietors the 1931 Sanborn Atlas. REFERENCES: See general surv	INTEGRITY source, this one nich are identical uilt during World s of the Cotton Mi	Fair and a half story house, to it, was moved from War I. They were moved ll. This is shown on
चि	CONDITION: Good SIGNIFICANCE: According to a local like the others on the block who Belcoeville, where they were but to this site by the proprietors the 1931 Sanborn Atlas. REFERENCES: See general survicitations.	INTEGRITY source, this one nich are identical ailt during World s of the Cotton Mi	Fair and a half story house, to it, was moved from War I. They were moved ll. This is shown on
चि	CONDITION: Good SIGNIFICANCE: According to a local like the others on the block who Belcoeville, where they were but to this site by the proprietors the 1931 Sanborn Atlas. REFERENCES: See general survicitations. NATIONAL REGISTER ELIGIBILITY Meets NR Criteria as: Object Site Structure Site Site Structure Site Site Structure Site Site Structure Site Site Site Site Site Site Site Sit	INTEGRITY source, this one nich are identical ailt during World of the Cotton Mi wey Bibliography f	Tair and a half story house, to it, was moved from War I. They were moved ll. This is shown on or full
चि	CONDITION: Good SIGNIFICANCE: According to a local like the others on the block who Belcoeville, where they were be to this site by the proprietors the 1931 Sanborn Atlas. REFERENCES: Citations. NATIONAL REGISTER ELIGIBILITY Meets NR Criteria as: Object Site Structure Already Listed - Date	INTEGRITY source, this one hich are identical ailt during World sof the Cotton Mi vey Bibliography f cture Part of a District Nomination Filed - Date	Tair and a half story house, to it, was moved from War I. They were moved ll. This is shown on or full
चि	CONDITION: Good SIGNIFICANCE: According to a local like the others on the block where they were by the proprietors the 1931 Sanborn Atlas. REFERENCES: Citations. See general survicitations. NATIONAL REGISTER ELIGIBILITY Meets NR Criteria as: Object Site Structure SHPO Opinion - Date	INTEGRITY source, this one nich are identical ailt during World of the Cotton Mi wey Bibliography f	Tair and a half story house, to it, was moved from War I. They were moved ll. This is shown on or full
चि	CONDITION: Good SIGNIFICANCE: According to a local like the others on the block who Belcoeville, where they were be to this site by the proprietors the 1931 Sanborn Atlas. REFERENCES: Citations. NATIONAL REGISTER ELIGIBILITY Meets NR Criteria as: Object Site Structure Already Listed - Date	INTEGRITY source, this one hich are identical ailt during World sof the Cotton Mi vey Bibliography f cture Part of a District Nomination Filed - Date	Tair and a half story house, to it, was moved from War I. They were moved ll. This is shown on or full
NEW JERSEY DEPARTMENT OF ENVIRONME CN 402, TRENTON, NEW JEI EI EI EI EI EI EI EI EI EI	CONDITION: Good SIGNIFICANCE: According to a local like the others on the block who Belcoeville, where they were be to this site by the proprietors the 1931 Sanborn Atlas. REFERENCES: See general sure citations. NATIONAL REGISTER ELIGIBILITY Meets NR Criteria as: Object Site Structure SHPO Opinion — Date SHPO Opinion — Date RESEY DEPARTMENT OF ENVIRONMENTAL PROTECTION	source, this one nich are identical ailt during World of the Cotton Mi wey Bibliography for the Date Date Do.E Date	and a half story house, to it, was moved from War I. They were moved ll. This is shown on or full
NEW JERSEY DEPARTMENT OF ENVIRONME CN 402, TRENTON, NEW JEI EI EI EI EI EI EI EI EI EI	CONDITION: Good SIGNIFICANCE: According to a local like the others on the block where they were best to this site by the proprietors the 1931 Sanborn Atlas. REFERENCES: See general surrections. NATIONAL REGISTER ELIGIBILITY Meets NR Criteria as: Object Site Structure SHPO Opinion - Date Does Not Meet NR Criteria	source, this one nich are identical ailt during World of the Cotton Mi wey Bibliography for the Date Date Do.E Date	and a half story house, to it, was moved from War I. They were moved ll. This is shown on or full

DPF-1858 5/84

PHOTO

0112-404

	Mays Landing HD, Hamilton To	wnship.	NEG. FILE # 015-20
	Atlantic County, NJ	, , , , , , , , , , , , , , , , , , ,	DORDTHY I MAYS LANDING
			CALLO I CAUD
			RT 932
A CONTRACTOR OF THE PARTY OF TH			MAP B'
			ST ST W
			1 1 1 1 1 1 1 1 1 1 1 1 1 1 1 1 1 1 1
			RT.
			MAIN ST ATLANTIC AVE
			MAP'S MAP
Se			MEYMOUTH CA
ITA			RT 40
ER			40
∓			MAP D
SE	: -		
JER			*
	ADDRESS/DESCRIPTION:	m1 .	
, OFFICE OF NE (609) 292 - 2028	one of twelve on this block th	ve This one a	nd a half story house is
OF - 20	one of twelve on this block the were constructed. Large shed	at appear to hav	re been identical when they
ICE 292	gable roof which has its end fa	acing the street	The facade is two bays
FF.	wide and a one story shed roof	ed porch with ne	w posts crosses it. White
<u> </u>	asbestos siding covers the ext	erior of this on	e.
5 S			1
SCT 862			
0.7 0.0			
PR(SE)			
· ~	9		
	· ·		
M. JERSEY 08625 (609) 292 - 2028			
	ORIGINAL USE: Residence	CURREN	r USE: Posidonae
	ORIGINAL USE: Residence CONDITION: Good	CURRENT INTEGR	
ENVIRONME (RENTON, NEW	neo I de lice		tur.
ENVIRONME (RENTON, NEW	CONDITION: Good - SIGNIFICANCE: According to a local	INTEGR:	e and a half story house,
ENVIRONME (RENTON, NEW	CONDITION: Good SIGNIFICANCE: According to a local like the others on the block where the state of the block where the state of the block where the state of the block where	INTEGRE source, this on nich are identic	e and a half story house, al to it, was moved from
ENVIRONME (RENTON, NEW	CONDITION: Good SIGNIFICANCE: According to a local like the others on the block where they were but the control of the contr	source, this on nich are identic	e and a half story house, al to it, was moved from d War I. They were moved
ENVIRONME (RENTON, NEW	CONDITION: Good SIGNIFICANCE: According to a local like the others on the block who belooville, where they were but to this site by the proprietors	source, this on nich are identic	e and a half story house, al to it, was moved from d War I. They were moved
ENVIRONME (RENTON, NEW	CONDITION: Good SIGNIFICANCE: According to a local like the others on the block where they were but the control of the contr	source, this on nich are identic	e and a half story house, al to it, was moved from d War I. They were moved
ENVIRONME (RENTON, NEW	CONDITION: Good SIGNIFICANCE: According to a local like the others on the block who belooville, where they were but to this site by the proprietors	source, this on nich are identic	e and a half story house, al to it, was moved from d War I. They were moved
ENVIRONME (RENTON, NEW	CONDITION: Good SIGNIFICANCE: According to a local like the others on the block who belooville, where they were but to this site by the proprietors the 1931 Sanborn Atlas.	INTEGRE source, this on nich are identic wilt during Worl of the Cotton	e and a half story house, al to it, was moved from d War I. They were moved Mill. This is shown on
ENVIRONME (RENTON, NEW	CONDITION: Good SIGNIFICANCE: According to a local like the others on the block who Belcoeville, where they were but to this site by the proprietors the 1931 Sanborn Atlas. REFERENCES: See general surv	source, this on nich are identic	e and a half story house, al to it, was moved from d War I. They were moved Mill. This is shown on
ENVIRONME (RENTON, NEW	CONDITION: Good SIGNIFICANCE: According to a local like the others on the block who belooville, where they were but to this site by the proprietors the 1931 Sanborn Atlas.	INTEGRE source, this on nich are identic wilt during Worl of the Cotton	e and a half story house, al to it, was moved from d War I. They were moved Mill. This is shown on
ENVIRONME (RENTON, NEW	CONDITION: Good SIGNIFICANCE: According to a local like the others on the block who Belcoeville, where they were but to this site by the proprietors the 1931 Sanborn Atlas. REFERENCES: See general survicitations.	INTEGRE source, this on nich are identic wilt during Worl of the Cotton	e and a half story house, al to it, was moved from d War I. They were moved Mill. This is shown on
ENVIRONME (RENTON, NEW	CONDITION: Good SIGNIFICANCE: According to a local like the others on the block who Belcoeville, where they were but to this site by the proprietors the 1931 Sanborn Atlas. REFERENCES: See general surv	INTEGRE source, this on nich are identic wilt during Worl of the Cotton	e and a half story house, al to it, was moved from d War I. They were moved Mill. This is shown on
ENVIRONME (RENTON, NEW	CONDITION: Good SIGNIFICANCE: According to a local like the others on the block where they were by the to this site by the proprietors the 1931 Sanborn Atlas. REFERENCES: See general survicitations. NATIONAL REGISTER ELIGIBILITY	source, this on nich are identicuilt during Worls of the Cotton	e and a half story house, al to it, was moved from d War I. They were moved Mill. This is shown on
ENVIRONME (RENTON, NEW	CONDITION: Good SIGNIFICANCE: According to a local like the others on the block who Belcoeville, where they were but to this site by the proprietors the 1931 Sanborn Atlas. REFERENCES: See general survicitations. NATIONAL REGISTER ELIGIBILITY Meets NR Criteria as: Object Site Street	source, this on nich are identically during World of the Cotton wey Bibliography	e and a half story house, al to it, was moved from d War I. They were moved Mill. This is shown on
ENVIRONME (RENTON, NEW	CONDITION: Good SIGNIFICANCE: According to a local like the others on the block where they were but to this site by the proprietors the 1931 Sanborn Atlas. REFERENCES: See general survicitations. NATIONAL REGISTER ELIGIBILITY Meets NR Criteria as: Object Site Street	source, this on hich are identically during Worls of the Cotton wey Bibliography Lucture Part of a District Court of a District Court Cou	e and a half story house, al to it, was moved from d war I. They were moved Mill. This is shown on for full
ENVIRONME (RENTON, NEW	CONDITION: Good SIGNIFICANCE: According to a local like the others on the block where they were be to this site by the proprietors the 1931 Sanborn Atlas. REFERENCES: See general survicitations. NATIONAL REGISTER ELIGIBILITY Meets NR Criteria as: Object Site Street Stre	source, this on nich are identically during World of the Cotton wey Bibliography	e and a half story house, al to it, was moved from d war I. They were moved Mill. This is shown on for full
Environme ('Renton, new	CONDITION: Good SIGNIFICANCE: According to a local like the others on the block who Belcoeville, where they were but to this site by the proprietors the 1931 Sanborn Atlas. REFERENCES: See general survicitations. NATIONAL REGISTER ELIGIBILITY Meets NR Criteria as: Object Site Street Already Listed - Date SHPO Opinion - Date	source, this on hich are identically during Worls of the Cotton wey Bibliography ucture Part of a District One of the Cotton D.O.E Date	e and a half story house, al to it, was moved from d war I. They were moved Mill. This is shown on for full
NEW JERSEY DEPARTMENT OF ENVIRONME CN 402, TRENTON, NEW	CONDITION: Good SIGNIFICANCE: According to a local like the others on the block where they were be to this site by the proprietors the 1931 Sanborn Atlas. REFERENCES: See general survicitations. NATIONAL REGISTER ELIGIBILITY Meets NR Criteria as: Object Site Str. Already Listed - Date SHPO Opinion - Date Does Not Meet NR Criteria RSEY DEPARTMENT OF ENVIRONMENTAL PROTECTIO	source, this on hich are identically during Worls of the Cotton Wey Bibliography Lucture Part of a District Discrete Date D.O.E Date	e and a half story house, al to it, was moved from d War I. They were moved Mill. This is shown on for full
NEW JERSEY DEPARTMENT OF ENVIRONME CN 402, TRENTON, NEW	CONDITION: Good SIGNIFICANCE: According to a local like the others on the block where they were be to this site by the proprietors the 1931 Sanborn Atlas. REFERENCES: See general survicitations. NATIONAL REGISTER ELIGIBILITY Meets NR Criteria as: Object Site Str. SHPO Opinion - Date ShPO Opinion - Date Does Not Meet NR Criteria	source, this on hich are identically during Worls of the Cotton Wey Bibliography Lucture Part of a District Discrete Date D.O.E Date	e and a half story house, al to it, was moved from d war I. They were moved Mill. This is shown on for full

INVENTORY # 011 NEG. FILE # 015-20

DFF-185B 5/84 РНОТО

