UNITED STATES DEPARTMENT OF THE INTERIOR NATIONAL PARK SERVICE

## NATIONAL REGISTER OF HISTORIC PLACES **INVENTORY -- NOMINATION FORM**

PA	40	$\mathcal{I}$	6	9	3	1	9	7	
EOF			cr.			•			Ş

FUR NPS USE ONLY

RECEIVED

DEC 1 2 1978 JAN 2 9 1979 DATE ENTERED

### SEE INSTRUCTIONS IN HOW TO COMPLETE NATIONAL REGISTER FORMS **TYPE ALL ENTRIES -- COMPLETE APPLICABLE SECTIONS**

1 NAME				
HISTORIC				
	Strathy Hall			
AND/OR COMMON				· · · · · · · · · · · · · · · · · · ·
		hand Hill		
LOCATION			st of Georgia Highw	aw 100 and
STREET & NUMBER	on the ogeethee		ection of U. S. Hig	-
STREET & NUMBER	Georgia 199.	cast of the inters	-	nway 17 and
CITY, TOWN		,,,,,,,,,,,,,,,,,,,,,,,,,,,,,,,,,	NOT FOR PUBLICATION CONGRESSIONAL DISTR	ІСТ
Rich	nmond Hill X	VICINITY OF	lst - Bo Ginn	
STATE		CODE	COUNTY	CODE
Geor			Bryan	029
CLASSIFIC.	ATION			
CATEGORY	OWNERSHIP	STATUS	PRES	ENT USE
DISTRICT	PUBLIC		AGRICULTURE	MUSEUM
X_BUILDING(S)	<u>X</u> PRIVATE		COMMERCIAL	PARK
STRUCTURE	ВОТН	WORK IN PROGRESS	EDUCATIONAL	X_PRIVATE RESIDEN
SITE	PUBLIC ACQUISITION		ENTERTAINMENT	RELIGIOUS
OBJECT	IN PROCESS	X_YES: RESTRICTED	GOVERNMENT	SCIENTIFIC
	BEING CONSIDERED	YES: UNRESTRICTED	INDUSTRIAL	TRANSPORTATION
		NO	MILITARY	OTHER:
OWNER OF	PROPERTY			
NAME Mr. an	nd Mrs. C. Neill Baylo	or		
STREET & NUMBER P. O. H	Por 1/7			
	BOX 147		STATE	
CITY, TOWN Richmor	nd Hill x	VICINITY OF	Georgia	
	OF LEGAL DESCR			
COURTHOUSE,				
REGISTRY OF DEEDS, E	Bryan County Co	ourthouse		
STREET & NUMBER				
CITY, TOWN			STATE	·····
	Pembroke		Georgia	
6 REPRESEN	TATION IN EXIST	ING SURVEYS		·
TÎTLE				
Bryan	County Survey			
DATE 1975		FEDERAL	STATECOUNTYLOCAL	
DEPOSITORY FOR	Historic Preservatior			
SURVEY RECORDS			STATE Con	orgia
A			Geo	0161a

# 7 DESCRIPTION

\_\_\_FAIR

CONDITION

X excellent	DETERIORATED
G00D	RUINS
FAIR	

### CHECK ONE \_UNALTERED X\_ALTERED

CHECK ONE

X\_ORIGINAL SITE \_\_\_MOVED DATE\_

DESCRIBE THE PRESENT AND ORIGINAL (IF KNOWN) PHYSICAL APPEARANCE

Photographs of Strathy Hall in the early twentieth century show it to be a much larger house than it is at present, the product of a number of additions and alterations. On acquiring the property in the 1920's, Henry Ford removed these additions to reveal the structure which remains today. It is a classic Plantation Plain style: a two-story frame dwelling with a two-overtwo room plan and no central hall. The porch area between the two shed rooms at the rear has become a hall with the addition of an early, detached kitchen which was moved and connected to the house by the present owners.

Raised only slightly on brick piers, the house is presently weatherboarded with the exception of the underporch area and the back "hall", which have wide flush siding. There is a one story, hip-roofed porch, supported by four thin, chamfered posts. As porches were often the most frequently changed items of a house's exterior, there is little doubt that the present porch is a replacement for a shed one. The wide, simple frames around the lower front windows are also more representative of the original treatment than the narrower frames on the upper and end windows. The windows on both upper and lower floors have been replaced: diamond pane over a single pane upstairs and, on the lower floors, two vertical double windows. There are two common-bonded brick end chimneys, with caps, in the main part of the house. The kitchen chimney was rebuilt when it was moved, but the original chimneypiece and the lintel over the fireplace opening were used in the replacement.

 $\sim 7$  to also well as the set of the set of

The four mantelpieces in the main part of the house are similar in design with engaged tuscan columns supporting the vertical endblocks and narrow shelf. A raised center panel is found on the frieze. This design changes slightly on the second floor, where the endblocks feature a bolection molding.

The interior walls are plastered and a concave moulding serves as a cornice throughout the house. The floors are pine. The staircase, located in the northwest room, is a one-quarter turn with a simple but heavy rectangular newel post. It, too, is a replacement because of the heaviness of the newel post and the slow incline of the lower portion of the stair is indicative of a later date.

Three outbuildings of varying ages and functions are located on the grounds including one (illustrated) which may have been a granary since it is raised on brick supports and has under-eave ventilation openings.

An avenue of oaks leads to the river from the north end of the house.

# 8 SIGNIFICANCE

PREHISTORIC	ARCHEOLOGY-PREHISTORIC	COMMUNITY PLANNING	LANDSCAPE ARCHITECTURE	RELIGION
1400-1499	ARCHEOLOGY-HISTORIC	CONSERVATION	LAW	
1500-1599	_XAGRICULTURE	ECONOMICS	LITERATURE	SCULPTURE
1600-1699	_XARCHITECTURE	EDUCATION	MILITARY	SOCIAL/HUMANITARIAN
_X1700-1799	ART	ENGINEERING	MUSIC	THEATER
_X1800-1899	COMMERCE	EXPLORATION/SETTLEMENT	PHILOSOPHY	TRANSPORTATION
<u>X</u> 1900-	COMMUNICATIONS	INDUSTRY	POLITICS/GOVERNMENT	X OTHER (SPECIFY)
		INVENTION		History
		18		
SPECIFIC DAT	ES c. 1840	BUILDER/ARCH	HTECT Unknown	

#### STATEMENT OF SIGNIFICANCE

Strathy Hall is significant as the seat of a large, eighteenth and nineteenth century plantation and as a part of Henry Ford's twentieth century plantation, Richmond Hill. Architecturally, it is an example both of an early Plantation Plain style and of early twentieth century restoration and renovation techniques.

According to later deeds, the original 1,400 acres of land comprising Strathy Hall were granted in 1756 to Captain James MacKay, a British soldier who relinquished his commission the preceeding year and had been sworn in as a member of the Colonial Governor's Council. It was MacKay who gave the plantation its name, which derived from his brother's home, the family estate in Scotland. Another MacKay brother, Hugh, was the leader of the 1736 Scot's settlement at New Inverness, later Darien, Georgia.

When James MacKay died in 1785 in Alexandria, Virginia, his will bequeathed Strathy Hall to his grandson, John Kelsall. As a Loyalist, Kelsall had been mentioned in the 1778 Act of Attainder and the Act of Confiscation and Banishment in 1782, but there is no evidence of his property having been confiscated. On his death in 1804, according to his will, Strathy Hall was his property but as a life estate only and, as he was a resident of the Bahamma Islands, was rented to a Mr. Gillivary. In 1817, the administrator of Captain MacKay's estate, William Gaston, sold Strathy Hall to Colonel George W. McAllister, one of the most prominent citizens of Bryan County and of coastal Georgia. Nearby Fort McAllister, a Civil War fortification constructed as the southernmost of a chain of batteries protecting Savannah from the sea, was named for the family.

McAllister, who married at least three and probably four times, had a large family and was active in community affairs. In 1830, he owned, according to the census of that year, 134 slaves, a large number at that time, even on the coast where the growing of rice made a large labor force essential. McAllister died between 1846, when he took advantage of the Headright and Bounty Grants to obtain an additional 61 acres for his plantation, and 1850, when the census of agriculture lists his estate as consisting of 800 improved acres and 2,000 unimproved acres. Rice was the predominant crop of the plantation, which had yielded 620,000 pounds of that crop the preceeding year. Also produced were 50 bushels of peas and beans, 1,500 bushels of corn and 500 bushels of sweet potatoes, probably raised as foodstuffs for the family and the 194 slaves on the plantation at that time, rather than for sale.

For roughly three decades after his death, McAllister's plantation was administered by his executors. Since the records of the estate were destroyed, a case tried in Chatham County, Georgia, Superior Court in 1878 (Minute Book 36, p. 22ff) tells

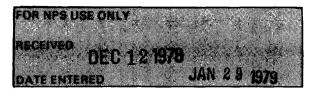
9 MAJOR BIBLIOGRAPHICAL REFERENCES
Personal Inspection, Victoria Reeves Gunn, August 26, 1976 U.S. Population Census Records
U.S. Agriculture Census Records
Bryan County Deed Books Chatham County Superior Court Minute Book 36
Chatham County Will Books, B & D
Georgia Colonial Miscellaneous Bonds, Book 0 (continued)
10 GEOGRAPHICAL DATA
ACREAGE OF NOMINATED PROPERTY 3.637
QUADRANGLE NAME <u>Richmond Hill</u> QUADRANGLE SCALE <u>1:24000</u> UTM REFERENCES
A 1.17 1.4 7.16 1.2.12 1.0 1.1.1
See attached Plat Map from Bryan County Deed Book 4-I, p. 1.
LIST ALL STATES AND COUNTIES FOR PROPERTIES OVERLAPPING STATE OR COUNTY BOUNDARIES
STATE CODE COUNTY CODE
STATE CODE COUNTY CODE
11 FORM PREPARED BY
NAME / TITLE
NAME/TITLE Victoria Reeves Gunn - Historical Consultant/Kenneth H. Thomas, Historian, HPS. ORGANIZATION DATE
NAME/TITLE Victoria Reeves Gunn - Historical Consultant/Kenneth H. Thomas, Historian, HPS
NAME/TITLE   Victoria Reeves Gunn - Historical Consultant/Kenneth H. Thomas, Historian, HPS.   ORGANIZATION   DATE   Historic Preservation Section; Department of Natural Resources April 1978   STREET & NUMBER   270 Washington Street, SW
NAME/TITLE Victoria Reeves Gunn - Historical Consultant/Kenneth H. Thomas, Historian, HPS. ORGANIZATION Historic Preservation Section; Department of Natural Resources April 1978 STREET & NUMBER 270 Washington Street, SW CITY OR TOWN STATE
NAME/TITLE Victoria Reeves Gunn - Historical Consultant/Kenneth H. Thomas, Historian, HPS. ORGANIZATION Historic Preservation Section; Department of Natural Resources April 1978 STREET & NUMBER 270 Washington Street, SW CITY OR TOWN Atlanta, Georgia
NAME/TITLE Victoria Reeves Gunn - Historical Consultant/Kenneth H. Thomas, Historian, HPS. ORGANIZATION Historic Preservation Section; Department of Natural Resources April 1978 STREET & NUMBER 270 Washington Street, SW CITY OR TOWN Atlanta, Georgia 12 STATE HISTORIC PRESERVATION OFFICER CERTIFICATION
NAME/TITLE Victoria Reeves Gunn - Historical Consultant/Kenneth H. Thomas, Historian, HPS. ORGANIZATION Historic Preservation Section; Department of Natural Resources April 1978 STREET & NUMBER 270 Washington Street, SW CITY OR TOWN Atlanta, Georgia 12 STATE HISTORIC PRESERVATION OFFICER CERTIFICATION THE EVALUATED SIGNIFICANCE OF THIS PROPERTY WITHIN THE STATE IS:
NAME / TITLE   Victoria Reeves Gunn - Historical Consultant/Kenneth H. Thomas, Historian, HPS. DATE   ORGANIZATION   DATE   Historic Preservation Section; Department of Natural Resources April 1978   TELEPHONE   STREET & NUMBER   270 Washington Street, SW   404/656-2840   CITY OR TOWN   Atlanta, Georgia   THE EVALUATED SIGNIFICANCE OF THIS PROPERTY WITHIN THE STATE IS:   NATIONAL
NAME / TITLE   Victoria Reeves Gunn - Historical Consultant/Kenneth H. Thomas, Historian, HPS. DATE   DATE   Mistoric Preservation Section; Department of Natural Resources April 1978   STREET & NUMBER   270 Washington Street, SW   CITY OR TOWN   STATE HISTORIC PRESERVATION OFFICER CERTIFICATION   THE EVALUATED SIGNIFICANCE OF THIS PROPERTY WITHIN THE STATE IS:   NATIONAL   STATE LIOCAL X   As the designated State Historic Preservation Officer for the National Historic Preservation Act of 1966 (Public Law 89-665), 1
NAME / TITLE   Victoria Reeves Gunn - Historical Consultant/Kenneth H. Thomas, Historian, HPS. DATE   ORGANIZATION   DATE   Historic Preservation Section; Department of Natural Resources April 1978   TELEPHONE   STREET & NUMBER   270 Washington Street, SW   404/656-2840   CITY OR TOWN   Atlanta, Georgia   THE EVALUATED SIGNIFICANCE OF THIS PROPERTY WITHIN THE STATE IS:   NATIONAL
NAME / TITLE   Victoria Reeves Gunn - Historical Consultant/Kenneth H. Thomas, Historian, HPS. DATE   DATE   Mistoric Preservation Section; Department of Natural Resources April 1978   TELEPHONE   STREET & NUMBER   270 Washington Street, SW   270 Washington Street, SW   CITY OR TOWN   STATE HISTORIC PRESERVATION OFFICER CERTIFICATION   THE EVALUATED SIGNIFICANCE OF THIS PROPERTY WITHIN THE STATE IS:   NATIONAL   STATE LISCORE CERTIFICATION   Attanta, Georgia   LOCAL X   As the designated State Historic Preservation Officer for the National Historic Preservation Act of 1966 (Public Law 89-665), 1   hereby nominate this property for inclusion in the National Register and certify that it has been evaluated according to the
NAME / TITLE   Victoria Reeves Gunn - Historical Consultant/Kenneth H. Thomas, Historian, HPS. DATE   ORGANIZATION   Historic Preservation Section; Department of Natural Resources April 1978   STREET & NUMBER   270 Washington Street, SW   404/656-2840   CITY OR TOWN   Atlanta, Georgia   12 STATE HISTORIC PRESERVATION OFFICER CERTIFICATION   THE EVALUATED SIGNIFICANCE OF THIS PROPERTY WITHIN THE STATE IS:   NATIONAL STATE   LOCAL X   As the designated State Historic Preservation Officer for the National Historic Preservation Act of 1966 (Public Law 89-665).1   hereby nominate this property for inclusion in the National Register and certify that it has been evaluated according to the criteria and procedures set forth by the National Park Service.
NAME / TITLE   Victoria Reeves Gunn - Historical Consultant/Kenneth H. Thomas, Historian, HPS.   DATE   DATE   DATE   NAME / TITLE   Mistoric Preservation Section; Department of Natural Resources April 1978   TELEPHONE   TELEPHONE   270 Washington Street, SW   404/656-2840   CITY OR TOWN   Atlanta, Georgia   THE EVALUATED SIGNIFICANCE OF THIS PROPERTY WITHIN THE STATE IS:   NATIONAL
NAME / TITLE   Victoria Reeves Gunn - Historical Consultant/Kenneth H. Thomas, Historian, HPS. DATE   DATE   DATE   Mistoric Preservation Section; Department of Natural Resources April 1978   TELEPHONE   270 Washington Street, SW   CITY OR TOWN   Atlanta, Georgia   THE EVALUATED SIGNIFICANCE OF THIS PROPERTY WITHIN THE STATE IS:   NATIONAL   STATE HISTORIC PRESERVATION OFFICER CERTIFICATION   THE EVALUATED SIGNIFICANCE OF THIS PROPERTY WITHIN THE STATE IS:   NATIONAL   STATE LOCAL X   As the designated State Historic Preservation Officer for the National Historic Preservation Act of 1966 (Public Law 89-665).1   hereby nominate this property for inclusion in the National Register and certify that it has been evaluated according to the criteria and procedures set forth by the National Park Service.   STATE HISTORIC PRESERVATION OFFICER SIGNATURE   Lizabeth A. Lyon   DATE 1.0/13/78
NAME / TITLE   Victoria Reeves Gunn - Historical Consultant/Kenneth H. Thomas, Historian, HPS. DATE   DATE   DATE   Mistoric Preservation Section; Department of Natural Resources April 1978   TELEPHONE   270 Washington Street, SW   404/656-2840   CITY OR TOWN   Atlanta, Georgia   12 STATE HISTORIC PRESERVATION OFFICER CERTIFICATION   THE EVALUATED SIGNIFICANCE OF THIS PROPERTY WITHIN THE STATE IS:   NATIONAL
NAME / TITLE   Victoria Reeves Gunn - Historical Consultant/Kenneth H. Thomas, Historian, HPS.   ORGANIZATION   DATE   Historic Preservation Section; Department of Natural Resources April 1978   STREET & NUMBER   270 Washington Street, SW   404/656-2840   CITY OR TOWN   STATE   Atlanta, Georgia   12 STATE HISTORIC PRESERVATION OFFICER CERTIFICATION   THE EVALUATED SIGNIFICANCE OF THIS PROPERTY WITHIN THE STATE IS:   NATIONAL STATE   LOCAL X   As the designated State Historic Preservation Officer for the National Historic Preservation Act of 1966 (Public Law 89-665).1   hereby nominate this property for inclusion in the National Register and certify that it has been evaluated according to the criteria and procedures set forth by the National Park Service.   STATE HISTORIC PRESERVATION OFFICER SIGNATURE Lizabeth A. Lyon   DATE / 6 / 13 / 78 Elizabeth A. Lyon   TITLE Acting State Historic Preservation Officer DATE / 6 / 13 / 78   FOR NPS USE ONLY IHEREBY CERTIFY THAT THIS PROPERTY IS INCLUDED IN THE NATIONAL REGISTER

GPO 921-803

1

#### UNITED STATES DEPARTMENT OF THE INTERIOR NATIONAL PARK SERVICE

### NATIONAL REGISTER OF HISTORIC PLACES INVENTORY -- NOMINATION FORM



2

CONTINUATION SHEET

ITEM NUMBER <sup>8</sup> PAGE

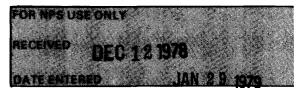
most of what is known about Strathy Hall during that time. McAllister's widow, Charlotte, along with her son, Confederate Lt. Colonel James L. McAllister and Charles Hardee or Henry, was original executor of her husband's estate. After her death in the 1850's and her son's in 1864, Hardee, along with John N. Lewis, continued to administer the estate which consisted of Strathy Hall, some land in Habersham County, Georgia and "a small stock of cattle, mules, and horses and a quantity of rice and other produce on said Strathy Hall plantation". According to the court case, "said stock of cattle, mules and horses were lost to said Estate without fault of said executors on the occupation of said Plantation by the Federal Army during the late War...".

After the death of James McAllister and his sister's marriages, the plantation was apparently rented until 1874 when, according to the Minutes, it could not be rented for the next four years. After this unusually long period of administration, Strathy Hall was turned over to McAllister's heirs, who sold it immediately to R. Habersham Clay. Clay, and later his widow, held the property until 1925, when it became one of the first properties acquired by Henry Ford for his latter-day plantation.

Richmond Hill eventually encompassed nearly 70,000 acres and most of southern Bryan County, which at that time consisted primarily of large run-down plantations or the small tracts into which they had been divided. On acquiring Strathy Hall, Ford proceeded to accomplish a major "restoration", stripping the house of layers of additions to arrive at its simple, Plantation Plain core. According to local tradition, Ford researched the house to produce an accurate restoration, although he never lived in the house. After Ford's death, his entire plantation was purchased by the International Paper Company, from whom the present owners acquired Strathy Hall.

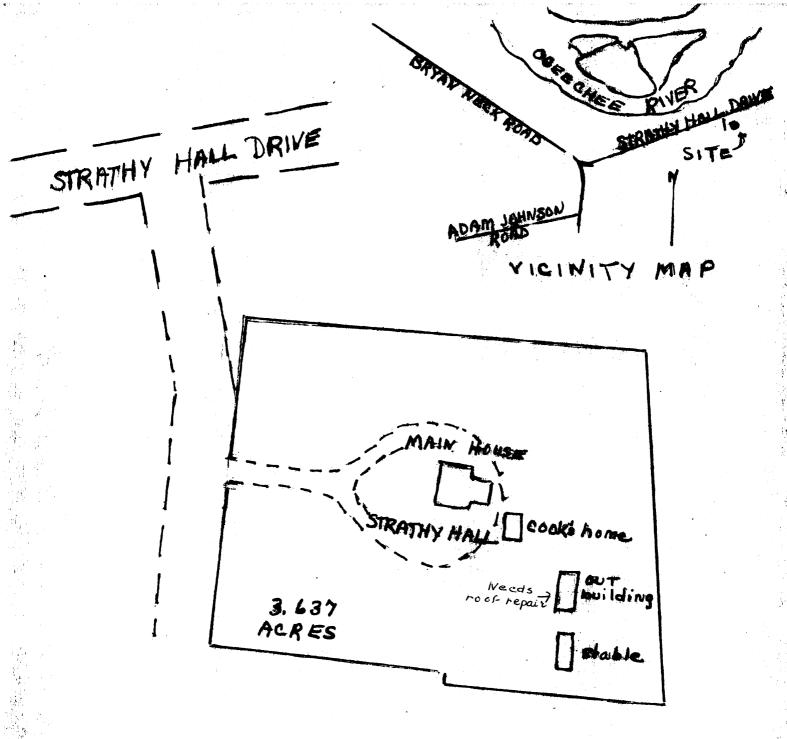
Compared to other, similar plantations, Strathy Hall has changed hands relatively few times in its history. Yet, it has been owned by a Scotch colonist, Southern farmers of Coastal Georgia, and a Northern industrialist, reflecting wide and varied history. UNITED STATES DEPARTMENT OF THE INTERIOR NATIONAL PARK SERVICE

### NATIONAL REGISTER OF HISTORIC PLACES INVENTORY -- NOMINATION FORM



Major Bibliographical CONTINUATION SHEET References ITEM NUMBER 9 PAGE 2

Georgia Headright and Bounty Grants Cooper, Ben Green, <u>History of Bryan County, Georgia</u>, manuscript (unpublished) on microfilm, Georgia Department of Archives and History



Strathy Hall, Richmond Hill vicinity, Bryan County, Georgia

Sketch Map DEC 12 1975 Not to Scale

JAN 2 0 1979

Recurded BRYAN Go.

......

Dans Book 4-I pt