

Location: SW CORNER

Copy Negative:

Heritage Investment Corporation 123 NW Second Avenue #200 Portland, Oregon 97209

Dale Archer Photography 1990



Location: S. ELEVATION

Copy Negative:

Heritage Investment Corporation 123 NW Second Avenue #200 Portland, Oregon 97209

Dale Archer Photography 1990

 $\frac{2}{2}$ of $\frac{24}{2}$



Location: S. ELEVATION DETAIL

Copy Negative:

Heritage Investment Corporation 123 NW Second Avenue #200 Portland, Oregon 97209

Dale Archer Photography 1990

$$\frac{3}{2}$$
 of $\frac{24}{2}$



Location: S.Z. CORNER

Copy Negative:

Heritage Investment Corporation 123 NW Second Avenue #200 Portland, Oregon 97209

Dale Archer Photography 1990

 \underline{y} of $\underline{2y}$



Location: E. ELEVATION

Copy Negative:

Heritage Investment Corporation 123 NW Second Avenue #200 Portland, Oregon 97209

Dale Archer Photography 1990



Location: E. ELEVATION DETAIL

Copy Negative:

Heritage Investment Corporation 123 NW Second Avenue #200 Portland, Oregon 97209

Dale Archer Photography 1990



Location: E. ELEVATION 2ND FLOOR PORCH Copy Negative:

Heritage Investment Corporation 123 NW Second Avenue #200 Portland, Oregon 97209

Dale Archer Photography 1990

 $\frac{7}{2}$ of $\frac{2}{2}$



Location: E, ELEVATION

Copy Negative:

Heritage Investment Corporation 123 NW Second Avenue #200 Portland, Oregon 97209

Dale Archer Photography 1990



Location: N. ELGUATION

Copy Negative:

Heritage Investment Corporation 123 NW Second Avenue #200 Portland, Oregon 97209

Dale Archer Photography 1990

 $\frac{9}{9}$ of $\frac{24}{}$




Location: N. ELEVATION DETAIL

Copy Negative:

Heritage Investment Corporation 123 NW Second Avenue #200 Portland, Oregon 97209

Dale Archer Photography 1990

 $\frac{10}{10}$ of $\frac{24}{10}$



Location: N. ELEVATION DATAL

Copy Negative:

Heritage Investment Corporation 123 NW Second Avenue #200 Portland, Oregon 97209

Dale Archer Photography 1990



Location: W, ELEVATION

Copy Negative:

Heritage Investment Corporation 123 NW Second Avenue #200 Portland, Oregon 97209

Dale Archer Photography 1990



Location: W. ELEVATION FRONT ENTRY

Copy Negative:

Heritage Investment Corporation 123 NW Second Avenue #200 Portland, Oregon 97209

Dale Archer Photography 1990



Location: IST FLOOR DINING ROOM LOOKING E.

Copy Negative:

Heritage Investment Corporation 123 NW Second Avenue #200 Portland, Oregon 97209

Dale Archer Photography 1990



01405 SW Corbett Hill Circle Portland, Multnomah County, Oregon 97219

Location: IST FLOOR PARLOR FIREPLACE

Copy Negative:

Heritage Investment Corporation 123 NW Second Avenue #200 Portland, Oregon 97209

Dale Archer Photography 1990

Henry Ladd Corbett Residence



Location: E. WING STUDY FIREPLACE

Copy Negative:

Heritage Investment Corporation 123 NW Second Avenue #200 Portland, Oregon 97209

Dale Archer Photography 1990




Location: MAIN STAIR DETAIL

Copy Negative:

Heritage Investment Corporation 123 NW Second Avenue #200 Portland, Oregon 97209

Dale Archer Photography 1990



Location: 2ND FLOOR LANDING LOOKING S.W.

Copy Negative:

Heritage Investment Corporation 123 NW Second Avenue #200 Portland, Oregon 97209

Dale Archer Photography 1990



Location: N. WING STAIR DETAIL

Copy Negative:

Heritage Investment Corporation 123 NW Second Avenue #200 Portland, Oregon 97209

Dale Archer Photography 1990



Location: 2ND FLOOR HALL AND STAIRS, N. WING

Copy Negative:

Heritage Investment Corporation 123 NW Second Avenue #200 Portland, Oregon 97209

Dale Archer Photography 1990



Location: 2ND FLOOR STUDY, S. WING

Copy Negative:

Heritage Investment Corporation 123 NW Second Avenue #200 Portland, Oregon 97209

Dale Archer Photography 1990



Location: MASTER BEDROOM EAST ELEVATION

Copy Negative:

Heritage Investment Corporation 123 NW Second Avenue #200 Portland, Oregon 97209

Dale Archer Photography 1990




Location: MASTER BEDROOM FIREPLACE

Copy Negative:

Heritage Investment Corporation 123 NW Second Avenue #200 Portland, Oregon 97209

Dale Archer Photography 1990



Planned by Whitehouse & Fouilhoux, architects, a \$16,000 home for Elliott R. Corbett has just been completed at Rivera. The photograph is the upper one in this picture. A second home, similar in cost and plan but different in finish and appearance, is now under way for H. L. torbett. A feature of the latter house is a long hallway having at the end a window which serves as a frame for Mount Hood. The Elliott Corbett house has a large porch overlooking the river and mountains. The design of both is farmhouse colonial.

Conmart, Hanny LADD, HOUSE -PONTLAND VICINITY MULTNOMAH COUNTY, ONAGON arr

This photoprint is issued for reference use only. It is not to be copied for resale. Permission for use in a publication, film or video production must be requested in writing from the Photographs Librarian.

Photographs Department Oregon Historical Society
1230 SW Park Avenue

Portland, Oregon 97205
NEGATIVE NUMBER ORHI 085189

141STONICVIAN OR

24 OF 24

from Portland Evening Telegram Nov. 27, 1915 p. 17