

Bill Hearn Kentucky Heritage Commission Frankfort, Kentucky August 1976 1/34

Photo l. View of Old Statehouse Historic District from Fort Hill, facing south.



Bill Hearn Kentucky Heritage Commission Frankfort, Kentucky August 1976

Photo 2. Old Governors' Mansion, view from southeast.

AUG 14 12.0



Bill Hearn Kentucky Heritage Commission Frankfort, Kentucky August 1976

Photo 3. Achilles Sneed House, north facade facing Clinton House. AUG 14 1978 3///



Bill Hearn Kentucky Heritage Commission Frankfort, Kentucky August 1976

Photo 4. 406-408 High Street, view from southeast.

BIN 2 2 BUN ⁴/14



Daniel Kidd Kentucky Heritage Commission Frankfort, Kentucky July 1977


Photo 5. Old State House, view from south.



Bill Hearn Kentucky Heritage Commission Frankfort, Kentucky August 1976

Photo 6. S.I.M. Major House, view from northwest.

6/34



Bill Hearn Kentucky Heritage Commission Frankfort, Kentucky August 1976

Photo 7. Ruben Runyon House, view from southeast.

AUG 14 19/0



Bill Hearn Kentucky Heritage Commission Frankfort, Kentucky August 1976

Photo 8. John Rodman House, view from southwest.

AUG 14 19/8



Bill Hearn Kentucky Heritage Commission Frankfort, Kentucky August 1976

Photo 9. Sanford Goin House; view from southwest.

AUG 14 1978 9/34



> Bill Hearn Kentucky Heritage Commission Frankfort, Kentucky August 1976

Photo 10. Sigmund Luscher House; view from southwest.



Bill Hearn Kentucky Heritage Commission Frankfort, Kentucky August 1976

Photo II. Lutkemeier House, detail of porch. View from southwest.

AUG 14 1978 1/34



Bill Hearn Kentucky Heritage Commission Frankfort, Kentucky August 1976

Photo 12. Cannon-Dreyer House, view from east.

AUG 1419/8



Bill Hearn Kentucky Heritage Commission Frankfort, Kentucky August 1976

Photo 12a. Detail main entrance of Cannon-Dreyer House, view from east. AUG 14 19/8



Bill Hearn Kentucky Heritage Commission Frankfort, Kentucky August 1976

Photo 13. Meagher House, view from southwest.

AUL: 1 1 1078



Bill Hearn Kentucky Heritage Commission Frankfort, Kentucky August 1976

Photo 14. Roberts Printing Company, view from west.



Bill Hearn Kentucky Heritage Commission Frankfort, Kentucky August 1976

Photo 15. Joseph Gobber Building, view from southwest.




Daniel Kidd Kentucky Heritage Commission Frankfort, Kentucky July 1977

Photo 16. Old State House Annex (fireproff offices); view from southeast.



Bill Hearn Kentucky Heritage Commission Frankfort, Kentucky August 1976

Photo 17. Cave Restaurant (originally Luscher Brewery); view from southeast.



Bill Hearn Kentucky Heritage Commission Frankfort, Kentucky August 1976


Photo 18. St. John's A.M.E. Church, view from southwest.

AUG 1 4 1978



Bill Hearn Kentucky Heritage Commission Frankfort, Kentucky August 1976

Photo 18a. Lewis Street from south. Note relationship among buildings.





Bill Hearn Kentucky Heritage Commission Frankfort, Kentucky August 1976


Photo 19. Achilles Sneed House-note Richardsonian treatment on left; view from southwest. 22/ AUG 14 1978 /34



Bill Hearn Kentucky Heritage Commission Frankfort, Kentucky August 1976

Photo 20. 505 St. Clair Street, view from west.

AUG 1 4 1978



Bill Hearn Kentucky Heritage Commission Frankfort, Kentucky August 1976

Photo 21. First Baptist Church, view from southeast.

AUG 14 1978



Bill Hearn Kentucky Heritage Commission Frankfort, Kentucky August 1976

Photo 22. South side of Mero Street

AUG 1 4 1978



Name Old Statehouse Historic District

Location Frankfort, Franklin Co., Kentucky

Photographer <u>Charlotte Schneider</u>

Date Taken February 1980

Kentucky Heritage Commission, Negative Location <u>Frankfort, Kentucky</u>



View Photo 23. North side 200 block of Broadway

looking east between Lewis and Ann streets.



Name Old Statehouse Historic District

Location Frankfort, Franklin Co., Kentucky

Photographer <u>Charlotte Schneider</u>

Date Taken <u>February 1980</u> Kentucky Heritage Commission, Negative Location <u>Frankfort, Kentucky</u>

View Photo 24. North side 200 block of Broadway

looking west between Lewis and Ann streets.



1 4 1980



The Kentucky Heritage Commission 1980 APR 1 Name Old Statehouse Historic District Location Frankfort, Franklin Co., Kentucky Photographer Charlotte Schneider Date Taken February 1980 Kentucky Heritage Commission, Negative Location Frankfort, Kentucky View Photo 25. West side 400 block of Ann Street looking north from Broadway



The Kentucky Heritage Commission 1980 Name Old Statehouse Historic District Location Frankfort, Franklin Co., Kentucky Photographer <u>Charlotte Schneider</u> Date Taken _____ February 1980 Kentucky Heritage Commission, Negative Location Frankfort, Kentucky View Photo 26. Northwest corner of Clinton and Ann streets, view from southeast.



Name Old Statehouse Historic District APR 1 4 1980

Location __ Frankfort, Franklin Co., Kentucky

Photographer Charlotte Schneider

Date Taken <u>February 1980</u> Kentucky Heritage Commission, Negative Location <u>Frankfort</u>, Kentucky


View Photo 27. North side 100 block of Mero looking

east between Ann and High streets.





The Kentucky Heritage Commission Name Old Statehouse Historic District Location Frankfort, Franklin Co., Kentucky Photographer Charlotte Schneider Date Taken February 1980 Kentucky Heritage Commission; Negative Location Frankfort, Kentucky View Photo 28. North side 200 block of Mero looking east between St. Clair and Ann streets.



Name Old Statehouse Historic District APR 14 1980

Location Frankfort, Franklin Co., Kentucky

Photographer Charlotte Schneider

Date Taken <u>February 1980</u> Kentucky Heritage Commission, Negative Location <u>frankfort, Kentucky</u>

View Photo 29. East side 600 block of Ann Street looking north.



JUN 1 9 1980



Name Old Statehouse Historic District

Location Frankfort, Franklin Co., Kentucky

Photographer Charlotte Schneider

Date Taken __February 1980

Kentucky Heritage Commission, Negative Location <u>Frankfort, Kentucky</u>



View Photo 30. East side 500 block of St. Clair APR 14 1980 looking north between Clinton and Mero streets.



Name Old Statehouse Historic District

Location Frankfort, Franklin Co., Kentucky

Photographer <u>Charlotte</u> Schneider

Date Taken <u>February 1980</u> Kentucky Heritage Commission, Negative Location <u>Frankfort</u>, Kentucky



View Photo 31. East side 500 block of St. Clair looking north towards Mero Street APR 14 198



Name Old Statehouse Historic' District

Location Frankfort, Franklin Co., Kentucky

Photographer _____ Charlotte Schneider

Date Taken <u>February 1980</u> Kentucky Heritage Commission; Negative Location <u>Frankfort</u>, Kentucky

View Photo 32. East side 600 block of St. Clair looking north.

