city, town

### **United States Department of the Interior National Park Service**

See instructions in How to Complete National Register Forms

# National Register of Historic Places Inventory—Nomination Form

For NPS use only

received()()T

7 1986

date entered

state

NUV 6

Type all entries		ections				
1. Nam	ie .					
historic	Lee Shay Farmhouse					
and or common	Lee Shay Farmstead					
2. Loca	ation					
street & number	Off County Road	P-27	_	not for publication		
city, town	Maloy	XXXvicinity of				
state	Iowa code	onty	Ringgold	code 159		
3. Clas	sification					
Category district  XX_ building(s) structure site object	Ownership public private both Public Acquisition in process being considered N/A	Status  XX occupied  unoccupied  work in progress  Accessible  xx yes: restricted  yes: unrestricted  no	Present Use agriculture commercial educational entertainment government industrial military	museum park xx private residence religious scientific transportation other:		
<del></del>	and Kathi Shay R.R.#1, Box 242					
city, town	Maloy	xx_ vicinity of	state	IA 50852		
5. Loca	ation of Lega	al Description	n			
courthouse, regis	stry of deeds, etc.	County Recorder's (	Office			
street & number		Ringgold County Cou	urthouse			
city, town		Mount Ayr	state	IA 50854		
6. Repi	resentation	in Existing S	urveys			
title N/A		has this prop	erty been determined eli	gible? yes no		
date				e county loca		
depository for su	rvey records		State	, county loca		

### 7. Description

	heck one  (X) unaltered altered	Check one  XX original sit  moved	site date	_
--	---------------------------------	-----------------------------------	--------------	---

#### Describe the present and original (if known) physical appearance

This large and elaborate two story frame house, rectangular on plan, reflects a Tudor Revival influence in its architectural scheme. The Tudor is most evidenced by the use of cantilevered Jacobean dormers or bays, brackets, bargeboard and decorative trim.

The central core of this rectangular plan measures 33' x 25'. The core is elaborated by the presence of a two-story solarium wing which is centered on the west side, a two-story tower centered on the north rear, a shallow two story wing on the rear of the east side, a main floor bay with balcony above on the same side, and a centered front portico with flanking cantilevered second floor bays or wall dormers.

The two story side gabled house is frame with narrow clapboard exterior. The house is painted white. The foundation is of red brick. Broad clapboard belt courses form a water table and carry the frieze line around the the house. Each wall plane is framed by the intersection of these horizontal lines with vertical corner boards. Similarly matching exterior window casings add to this visual scheme. The house exterior is visually very busy with dominant vertical themes which contrast with the horizontal thrust of the narrow clapboard. Upper window sash are four vertical light style. Side lights flank the lower main floor front windows beneath each bay, and the balcony door on the east side. Massive slightly tapered wooden piers, grouped in threes, support the front portico. Cornerboards, brackets, guttering and the recurring broad bargeboards combine to create a sense of vertical thrust. Massive solid scrolled and angled brackets support balcony and bays and a full length pent roof across the front. Butt-flared bargeboards with boxed eaves are found on the steeply pitched main roof gables, the portico, the front wall dormers and the end wings and rear tower. A horizontal thrust, is created by a broadly projecting stair and porch foundation, and window bands, either pairs or triples.

Fenestration is symmetrical on the front and windows are generally vertically alligned. The lower window sets on the facade are more elaborate in terms of sidelights. Two chimney stacks project, both from the plan center, one at the roof ridge and one at the north rear center.

The interior plan consists of a center hall which leads directly back to a dogleg staircase. A living room fills the west half of the main core plan and a fireplace projects into the room from the center east wall. A den is in the west wing. The east half of the plan includes a dining room in the front and a kitchen-pantry in the rear. The rear tower allowed for a wash room/mudroom entrance at ground level, and a sewing room off the landing between floors.

On the second floor the plan provided for a longitudinal central hall, three bedrooms in the central core and a full bath. The east wing housed a fourth bedroom and the solarium a sleeping porch.

#### 8. Significance

Period prehistoric 1400–1499 1500–1599 1600–1699 1700–1799 1800–1899XX 1900–	Areas of Significance—C archeology-prehistoric agricultureXX architecture art commerce communications	conservation economics	landscape architectur   law	e religion science sculpture social/ humanitarian theater transportation other (specify)
Specific dates	1919-20	Builder/Architect Kra	aetsch & Kraetsch. Ar	chitects

#### Statement of Significance (in one paragraph)

The Lee Shay House reflects the prosperity enjoyed by rural lowans at the close of the so called "Golden Age of Agriculture". Farm prices plummeted in 1921. Designed by the prominent Des Moines architectural firm of Kraetsch and Kraetsch and influenced by the popular Tudor Revival style, this type of house is more commonly found in urban areas. This house aptly illustrates both the impact of this prosperity and willingness of its owners to commission the design of an urban house in a rural setting.

Joseph Leo Shay (1882-1961) and Teresa Cecelia Eason Shay (1890-1975) were married in 1911 and constructed this house in 1920. Plans were apparently made the same or the previous year. The surviving original plans, entitled "Residence for Mr. Joseph L. Shay, Benton lowa", drawn up by the Des Moines architectural firm of Kraetsch and Kraetsch, survive.

A construction date is illusive for the house but a farm fire in early August 1920 drew newspaper attention to the on-going construction. The farm scale house burned and nearly took this house with it. The account read as follows:

"...The family, carpenters and other workmen about the place had just gone in for dinner when the outbuilding, used as a wood house and storeroom, was discovered to be in flames. The new house which is almost completed is located directly northwest of the old house, the old and new residences almost coming in contact, while the burning outbuilding was located about twenty or twenty-five feet north of the old residence, and with the wind in the north it called for prompt and efficient action on the part of the carpenters, workmen and neighbors who had gathered in to save the buildings (The Mount Ayr Record News, August 5, 1920).

The explosion of a fifty gallon tank of kerosene enlivened the event and injured several. The kerosene was thrown "...over the new and old house and over a large territory." Three men on top of the two houses were blown to the ground. The tank "pulled off a 'Big Bertha' stunt" and landed against the old garage, damaging the side of same. After detailing damages and injuries, the local writer noted the new house with the following comments:

"The new house which is nearing completion will be modern throughout and will be one of the finest country residences in the county. It will cost when completed several thousand dollars--ten or dozen--we should judge. While the house was blackened and caught on fire at different points it was damaged very little."

Brick Jennings was one of the carpenters who helped build the house. The basement was excavated with mule teams pulling scrapers. The construction took a long time, all of the cutting and assemblage being done on site.

Leo Shay was locally called Lee. He was a long term school board member, and a member of the Farm Debt Advisory Board. The family moved to this farm in 1912. Four daughters were born to them and they spent fifty years together on this farm. Each daughter earned an undergraduate university degree.


## 9. Major Bibliographical References

Refer to Continuation Sheet 9-2

10. Ge	ograpi	nical D	ata					<u></u>
Acreage of nomir Quadrangle name UTM References	nated property	loce th	nan one ac	re	(	Quadrangl	e scale],	′24,000
•		4 5 0 4 7	00	BZor	Easting		Northing	لبنا
C				D				
Verbal boundar 100', that in Beg. at NW co S. 100', W. 1	cludes hourner of SW 50'. The	use and ori Variable of SE2 S last four	ginal gar ec. 14, t lines dem	age only. hence N. 1 ark the re	Refer to 281.1', E ectangle w	Continu. 770', nich is	wation She N. 177', located w	et 10-2.
List all states a state N.A.	ina countie:	coc		county	r county bot	indaries	code	
state		CO	de	county			code	
11. For	m Pre	pared	Bv					
organization	Office of State His	Jacobsen, Historic torical So	Preservat ciety of	ion, Burea	u of Commu date	nity Pr Septe	mber 25,	1986
street & number		Grand Ave	•		telephone		81-4137	
city or town	Des Moine	toric F	)rosor	vation	state	IA 5		ation
The evaluated sig			ithin the state			CI O	Grinic	ation
As the designated 665), I hereby non according to the c	ninate this pre criteria and pr	operty for inclu ocedures set f	usion in the N	lational Regis	ter and certify	vation Act y that it ha	of 1966 (Pu s been evalu	blic Law 89– lated
David E.	Crosson			m 1			0 )	0 1
title State His		ervation O	fficer			date	extour	26, 1986
For NPS use of the last the la	•	property is incl	uded in the N	lational Regis	ter			
/ Stelo	usp	jus!		tional Reg		date	11-6	-86
Keeper of the	National Reg	ister					-/· - <del></del>	
Attest:						date	-	
Chief of Regis	tration							

### **United States Department of the Interior National Park Service**

## National Register of Historic Places Inventory—Nomination Form



Continuation sheet

Description

Item number 7

Page

The basement was excavated only within the main plan. The furnace was centered beneath the hall. A laundry and drying room filled the east half. The basement was built in tile with a brick veneer on the visible foundation. The drain system was linked by underground pipe to a cistern just northeast of the house.

Alterations to the house have been minimal. The window scheme was altered from the architects' plan, with the substitution of single light lower sash and vertically paned upper sash for six over six sash called for in the plan. The original roof cover called for galvanized iron roof ridge caps, these are either covered or gone. The chimney caps were corbelled with projecting tile liners in the plan, the present caps are square cut and capped with cement. The only alteration to plan was the enclosing in 1982 of a wrap-around porch on the northeast corner. This porch connecting the east sidewing and the rear wing is not present in the original plans. The interior is preserved, only the kitchen has been slightly remodeled over time.


Significant interior features include a set of French oak doors, three built in window seats, built in oak book cases, a brick fireplace with tile hearth and oak mantle, oak ceiling beams and brackets, an oak staircase, a built in oak sideboard, oak and maple flooring.

The house is part of a farmstead. The pre-1920 two car hip roofed garage with square plan stands but is generally deteriorated. It retains its original wood shingle roof. A new (1984) three car garage stands north of the house. This nomination includes only the house and immediate frontage between it and the road. A 1922 central throughway corn crib (1922) is the only other standing structure on the four acre farmstead.

The house is the only one of its kind in rural Ringgold County. There are similar stylistic examples in the county seat, Mount Ayr. It is apparently one of a few architect-designed rural homes in the area.

#### **United States Department of the Interior National Park Service**

#### **National Register of Historic Places Inventory—Nomination Form**



Continuation sheet

Bibliography

Item number

**Page** 

Mount Ayr Record News, 5 August 1920, 22 October 1961, 23 July 1975. Kraetsch and Kraetsch Architects, Undated plans for a "Residence for Mr. Joseph L. Shay, Benton, Iowa."

Interviews, Kathi Shay (owner) with Mrs. Maxine Carr and Mrs. Lucinda Taylor, daughters of builder.

Richard Fleig, Land Survey Report, June 17, 1982.

## **United States Department of the Interior**National Park Service

# National Register of Historic Places Inventory—Nomination Form

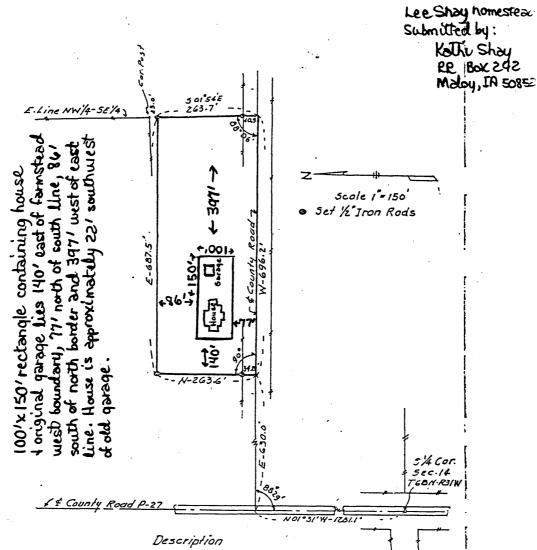
For NPS use only
received
date entered

Continuation sheet

Geographical Data

Item number 10

Page 2



parcel of land in the NWIA-SE/4 of Section 14, TGBN-R31W of the 5th P.M. Pinggold County, Towa, described as follows: Commencing at the 51/4 stner of said Section 14, thence Noi°31'W-1281.1ft, thence cast 630.0ft. along traveled way of County road to point of beginning; thence north 163.6 ft, thence east 687.5 ft. to the east line of said NW14-5E1/4 of 162.6 ft. thence 501°54'E-263.7 ft. to centerline of County road; thence est 696.2 ft. to point of beginning, containing 4.18 acres, Subject to road tasements.

6134

Certification

thereby certify that the above plat is in accord with a stanyey made by me June 17, 1982.

Michael Fleig Registered Land Surveyor.